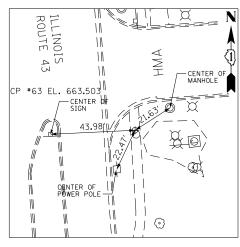


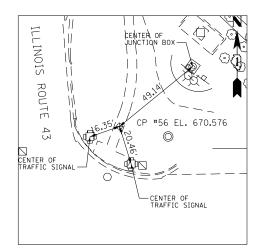
CONTROL POINT #64

CUT "X" AT WEST SIDE OF ILLINOIS ROUTE 43 ± 350' NORTH OF WESTLEIGH DRIVE STA 501+55.2209 66.4101' LT N 1,980,000.9110 E 1,129,288.3870



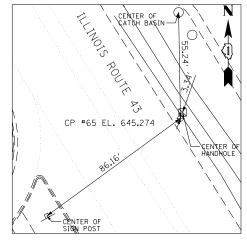
CONTROL POINT #63

CUT "X" AT EAST SIDE OF ILLINOIS ROUTE 43 ± 1050' SOUTH OF WILLOW ROAD STA 505+43.5080 49.2083′ RT N 1,980,395.8360 E 1,129,378.7680



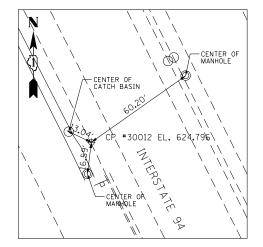
CONTROL POINT #64

CUT "X" AT NORTHEAST CORNER OF ILLINOIS ROUTE 43 AND WILLOW ROAD STA 516+67.0238 56.3811' RT N 1,981,517.4600 E 1,129,306.7700



CONTROL POINT #65

CUT "X" AT EAST SIDE OF ILLINOIS ROUTE 43 ± 470' NORTH OF THREE LAKES DRIVE STA 533+77.8314 30.4183′ RT N 1,983,082.3540 E 1,128,639.8370



CONTROL POINT #64

A SET MAG AT WEST SIDE OF SOUTHBOUND INTERSTATE 94 ± 830' NORTH OF WINNETKA ROAD STA 422+89.5846 56.1800' RT N 1,978,085.1560 E 1,139,665.1610

CENTER OF INLET NO
The second secon
CP #30006 EL. 616.641
CATCH BASIN

CONTROL POINT #64 A SET MAG AT EAST SIDE OF NORTHBOUND INTERSTATE 94 ± 150' SOUTH OF WILLOW ROAD STA 422+74.0980 57.4426' RT N 1,979,917.5150 E 1,137,894.6650

File NAME :: USER NAME :: BAW1:ort DESIGNED :: JLV REVISED :: COUNTY No.							
PLOT SCALE = 500.000 1/ In- CHECKED - RCB REVISED - CONTRACT OF TRANSPORTATION	FILE NAME =	USER NAME = BAWitort	DESIGNED - JLV	REVISED -			F.A.P. SECTION COUNTY TOTAL SHEET
	G:\CH11\0158\Road\Sheets\D160T35-SHT-AT	86.dgn	DRAWN - KAL	REVISED -	STATE OF ILLINOIS	ALIGMENT, TIES AND BENCHMARKS	305 (1920.01,1518,2022&1922.4B)R COOK 919 56
PLOT DATE = 11/1/2012 DATE - 10/31/2012 REVISED - SCALE: 1" = 250" SHEET NO. 56 OF 919 SHEETS		PLOT SCALE = 500.000 '/ in.	CHECKED - RCB	REVISED -	DEPARTMENT OF TRANSPORTATION		CONTRACT NO. 60T35
		PLOT DATE = 11/1/2012	DATE - 10/31/2012	REVISED -		SCALE: 1" = 250' SHEET NO. 56 OF 919 SHEETS	FED. ROAD DIST. NO. 1 ILLINOIS FED. AID PROJECT