

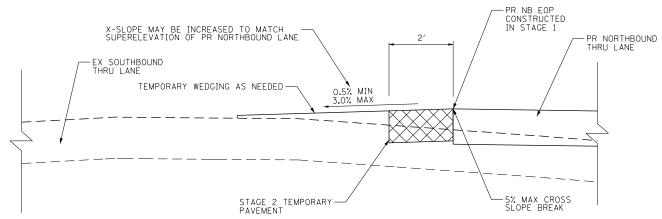
STAGE 1 TEMPORARY PAVEMENT TYPICAL SECTION AT MEDIAN

ILLINOIS ROUTE 43

STATION 503+88 TO STATION 505+53
STATION 506+10 TO STATION 515+46

NOTE:

THE TEMPORARY PAVEMENT SHALL BE SLOPED AT A MINIMUM OF 0.5%. DEPENDING ON THE LOCATION OF THE TEMPORARY PAVEMENT, IT WILL BE SLOPED TO FLOW TOWARDS THE EDGE OF PAVEMENT OR CROWNED IN THE MIDDLE TO ACHIEVE A MINIMUM SLOPE OF 0.5%.

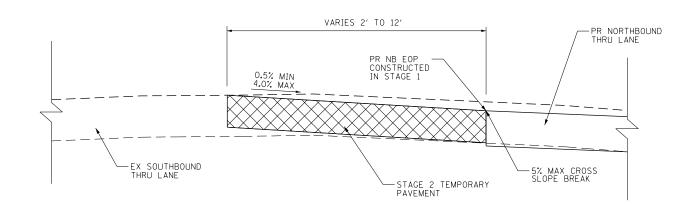


STAGE 2 TEMPORARY PAVEMENT TYPICAL SECTION

ILLINOIS ROUTE 43
STATION 517+60 TO STATION 521+50

NOTE:

THIS CONDITION REPRESENTS THE AREAS WHERE THE NEWLY CONSTRUCTED NB PAVEMENT IS HIGHER THAN THE EXISTING PAVEMENT AND CANNOT BE TIED INTO THE EXISTING PAVEMENT WITH A 3.0% SLOPE OR FLATTER.



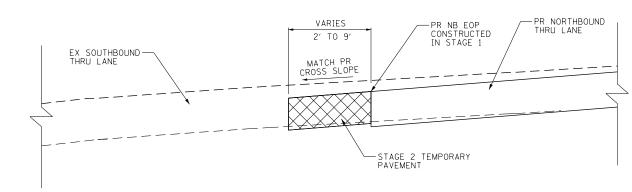
STAGE 2 TEMPORARY PAVEMENT TYPICAL SECTION

ILLINOIS ROUTE 43

STATION 516+00 TO STATION 517+60 STATION 524+50 TO STATION 525+45

NOTE:

THIS CONDITION REPRESENTS THE AREAS WHERE THE NEWLY CONSTRUCTED NB PAVEMENT IS LOWER THAN THE EXISTING PAVEMENT AND CAN BE TIED INTO THE EXISTING PAVEMENT WITH A 4.0% SLOPE OR FLATTER. THE TEMPORARY PAVEMENT SHALL BE SLOPED AT A MINIMUM OF 0.5%.



STAGE 2 TEMPORARY PAVEMENT TYPICAL SECTION

ILLINOIS ROUTE 43 STATION 521+50 TO STATION 524+50

NOTE:

THIS CONDITION REPRESENTS THE AREAS WHERE THE NEWLY CONSTRUCTED NB PAVEMENT IS LOWER THAN THE EXISTING PAVEMENT AND CANNOT BE TIED INTO THE EXISTING PAVEMENT WITH A 3.0% SLOPE OR FLATTER.

GENERAL NOTES:

- 1. THE DROP OFF POLICY (SAFETY 4-08, UPDATED 8/27/10) MUST BE FOLLOWED FOR ALL STAGES.
- 2. IN ALL CONDITIONS, THE MAXIMUM CROSS SLOPE BREAK IS 5% WITHIN THE TRAVELWAY.

FILE NAME =	USER NAME = BAWitort	DESIGNED - DBC	REVISED -		SUGGESTED CONSTRUCTION PROCEDURES AND	F.A.P. SECTION COUNTY SHEET
G:\CHII\0I58\Road\Road-GV\Sheets\DI60T3	S-SHT-STAGING-TYPICALS.dgn	DRAWN - FY	REVISED -	STATE OF ILLINOIS	MAINTENANCE OF TRAFFIC TYPICAL SECTIONS AND NOTES	305 (1920.01,1518,2022&1922.4B)R COOK 919 112
	PLOT SCALE = 100.0000 '/ in.	CHECKED - RCB	REVISED -	DEPARTMENT OF TRANSPORTATION	TEMPORARY PAVEMENT – ILLINOIS ROUTE 43	CONTRACT NO. 60T35
	PLOT DATE = 11/29/2012	DATE - 10/31/2012	REVISED -		SCALE: N.T.S. SHEET NO. 112 OF 919 SHEETS	FED. ROAD DIST. NO. 1 ILLINOIS FED. AID PROJECT