# **CONSTRUCTION PLANS - FOR BID, ISSUED NOVEMBER 17, 2023**

# RECONSTRUCT AIRCRAFT T-HANGAR ACCESS PAVEMENTS

VANDALIA PARK DISTRICT
VANDALIA MUNICIPAL AIRPORT (VLA)
VANDALIA, FAYETTE COUNTY, ILLINOIS

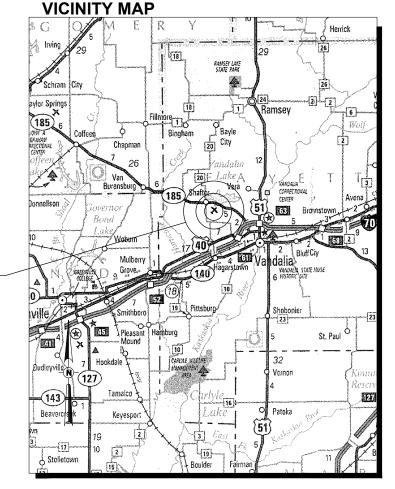
**IL. PROJECT NO.: VLA-5044** 

# SCOPE OF WORK:

THIS PROJECT SHALL CONSIST OF RECONSTRUCTION/REHABILITATION OF THE EXISTING PAVEMENTS SURROUNDING THE WEST T-HANGAR, INCLUDING CONSTRUCTION OF NEW APPROACH PAVEMENTS, AS WELL AS THE TAXIWAY LEADING FROM THE HANGARS TO THE MAIN RAMP, AND THE T-HANGAR ACCESS ROAD ON THE SOUTH SIDE OF THE HANGARS.

# NOTICE TO CONTRACTORS AND BIDDERS

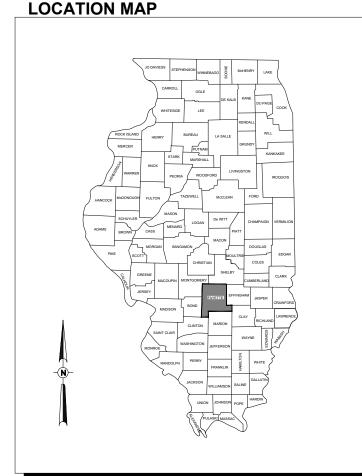
THESE CONSTRUCTION PLANS RELY UPON THE SPECIAL PROVISIONS AND THE SPECIFICATIONS TO PROVIDE FOR A COMPLETE DESCRIPTION OF THE WORK AND CONSTRUCTION REQUIREMENTS. THE PLANS SHALL ONLY BE USED IN COMBINATION WITH ALL CONTRACT DOCUMENTS.





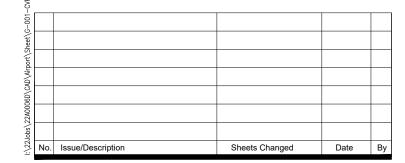
VANDALIA MUNICIPAL


**AIRPORT** 



**LOCATION MAP** 

VANDALIA PARK DISTRICT





900 North Locust Street Vandalia, Illinois 62471	
varidalia, Illinois 6247 i	
9	
- Dal	
1-1000	11/17/2023
Michael R. Radliff	Date
Vandalia Park District	Date
Variation 1 and Blother	

	SUMMARY OF QUANTITIES	- BASE BID		
ITEM NO.	DESCRIPTION	UNIT	TOTAL QUANTITY	AS-BUILT QUANTITY
AR150510	ENGINEER'S FIELD OFFICE	L SUM	1	
AR150520	MOBILIZATION	L SUM	1	
AR152410	UNCLASSIFIED EXCAVATION	CU YD	1,025	
AR152511	SUBGRADE REPAIR	SQ YD	250	
AR156500	TEMPORARY EROSION CONTROL	L SUM	1	
AR156513	SEPARATION FABRIC	SQ YD	2,153	
AR201661	CLEAN & SEAL BITUMINOUS CRACKS	FOOT	2,000	
AR208540	OVERSIZE AGGREGATE	TON	754	
AR209604	CRUSHED AGG. BASE COURSE - 4"	SQ YD	2,153	
AR401613	BIT. SURF. CSEMETHOD I, SUPERPAVE	TON	496	
AR401650	BITUMINOUS PAVEMENT MILLING	SQ YD	4,374	
AR403613	BIT. BASE CSEMETHOD I, SUPERPAVE	TON	547	
AR602510	BITUMINOUS PRIME COAT	GALLON	755	
AR603510	BITUMINOUS TACK COAT	GALLON	1,303	
AR620520	PAVEMENT MARKING-WATERBORNE	SQ FT	2,028	
AR620525	PAVEMENT MARKING-BLACK BORDER	SQ FT	2,028	
AR701900	REMOVE PIPE	FOOT	663	
AR705546	6" NON PERFORATED UNDERDRAIN	FOOT	37	
AR751411	INLET-TYPE A	EACH	1	
AR751900	REMOVE INLET	EACH	10	
AR751940	ADJUST INLET	EACH	2	
AR901510	SEEDING	ACRE	0.25	
AR908514	LIGHT-DUTY HYDRAULIC MULCH	ACRE	0.25	

SUMMARY OF QUANTITIES - ADD. ALT 1				
ITEM NO.	DESCRIPTION	UNIT	TOTAL QUANTITY	AS-BUILT QUANTITY
AS401613	BIT. SURF. CSEMETHOD I, SUPERPAVE	TON	85	
AS401650	BITUMINOUS PAVEMENT MILLING	SQ YD	944	
AS603510	BITUMINOUS TACK COAT	GALLON	142	

	SUMMARY OF QUANTITIES - ADD. ALT 2				
ITEM NO.	ITEM NO. DESCRIPTION		TOTAL QUANTITY	AS-BUILT QUANTITY	
AT152410	UNCLASSIFIED EXCAVATION	CU YD	288		
AT156513	SEPARATION FABRIC	SQ YD	780		
AT209610	CRUSHED AGG, BASE COURSE - 10"	SQ YD	780		
AT401613	BIT. SURF. CSEMETHOD I, SUPERPAVE	TON	164		
AT602510	BITUMINOUS PRIME COAT	GALLON	273		
AT603510	BITUMINOUS TACK COAT	GALLON	117		

# **GENERAL NOTES:**

PAYMENT WILL BE MADE UNDER THE ITEM NUMBERS, DESCRIPTIONS AND UNITS NOTED IN THE ABOVE TABLE IN ACCORDANCE WITH THE BASIS OF PAYMENT FOR EACH RESPECTIVE WORK ITEM COMPLETED AND ACCEPTED BY THE ENGINEER.

CERITIFIED PAYROLLS
THE RESIDENT ENGINEER/TECHNICIAN CANNOT FORWARD CONSTRUCTION REPORTS TO THE ILLINOIS DIVISION OF AERONAUTICS FOR PROCESSING UNTIL ALL CERTIFIED PAYROLLS FOR THE PERIOD HAVE BEEN RECEIVED.

# MATERIAL CERTIFICATIONS

MATERIALS TO BE INCORPORATED INTO THE PROJECT CANNOT BE USED WITHOUT PRIOR APPROVAL. ALL MATERIALS TO BE USED IN THE PROJECT MUST BE SUBMITTED TO THE RESIDENT ENGINEER/TECHNICIAN FOR APPROVAL. USE OF MATERIALS WITHOUT PRIOR APPROVAL AND ULTIMATELY DETERMINED TO BE UNACCEPTABLE BY THE ILLINOIS DIVISION OF AERONAUTICS ARE SUBJECT TO REMOVAL AND/OR NON-PAYMENT.

INDEX TO SHEETS			
SHEET NUMBER	SHEET TITLE		
1	COVER SHEET		
2	SUMMARY OF QUANTITIES AND INDEX OF SHEETS		
3	SCOPE OF WORK		
4	CONSTRUCTION SAFETY PLAN		
5	CONSTRUCTION SAFETY NOTES & DETAILS		
6	TYPICAL SECTIONS		
7	ALIGNMENT DATA SHEET		
8	EXISTING DEMOLITION PLAN		
9	PROPOSED CONSTRUCTION PLAN		
10	PROPOSED CONSTRUCTION DETAILS		
11	PROPOSED PLAN & PROFILE - BASELINE A		
12	PROPOSED PLAN & PROFILE - BASELINE B		
13	PROPOSED PLAN & PROFILE - BASELINE C		
14	PROPOSED PLAN & PROFILE - ACCESS ROAD		
15	PROPOSED MARKING PLAN		

UNCLASSIFIED EXCAVATION QUANTITY SUMMARY				
WORK AREA	CUT (CY)	FILL (CY)	NET (CY)	
T-HANGAR APPROACH	774**	0	774 (EXCESS)	
ACCESS ROAD	288**	0	288 (EXCESS)	
ASPHALT STOCKPILE (EST.)	250**	0	250 (EXCESS)	
TOTAL	1,312**	0	1,312 (EXCESS)	

<sup>\*\*</sup> USED TO CALCULATE 152410 PAY ITEM QUANTITIES

# **UNCLASSIFIED EXCAVATION NOTES:**

- UNCLASSIFIED EXCAVATION QUANTITIES (CUT/FILL VOLUMES) SHOWN ABOVE WERE CALCULATED UTILIZING AUTODESK CIVIL3D SOFTWARE THROUGH AUTOCAD. THE CALCULATION METHOD WAS BY A COMPARISON OF SURFACE MODELS CREATED WITH EXISTING SURVEY DATA AND PROPOSED DESIGN GRADES. THE VOLUMES WERE CALCULATED IN TWO PARTS: THE CUT/FILL VOLUME REQUIRED TO CORE OUT AND FILL FOR THE PROPOSED PAVEMENT SECTION AS COMPARED TO THE EXISTING SUBGRADE DATUM, AND THE CUT/FILL VOLUMES REQUIRED FOR PROPOSED GRADING WORK OUTSIDE OF THE PROPOSED PAVEMENT LIMITS AS COMPARED TO THE EXISTING GROUND SURFACE. THE NUMBERS IN THE SUMMARY TABLES ABOVE REPRESENT A TOTAL OF THESE TWO PARTS ADDED TOGETHER FOR CLARITY.
- FOLLOWING THE PROJECT AWARD, THE ENGINEER CAN PROVIDE THE RELEVANT AUTOCAD AND CIVIL 3D SURFACE MODEL FILES TO THE AWARDED CONTRACTOR UPON REQUEST TO ASSIST WITH CONSTRUCTION
- 3. EXCESS MATERIAL TO BE REMOVED OFFSITE.



1525 S. 6th Street Springfield, IL 62703 phone: 217-788-2450 fax: 217-788-2503

Offices Nationwide www.hanson-inc.com

Professional Service Corporation #184-001084

Vandalia Park District 900 North Locust Street Vandalia, Illinois 62471



RECONSTRUCT AIRCRAFT T-HANGAR

ACCESS PAVEMENTS

IDA No: VLA-5044

NO.	DATE	DES	CRIPT	ION
INO.	DAIL	DES	DWN	REV
ISSUE:	NOVEM	BER 1	7, 202	3
DPO IEC	T NO. 2	24000	6D	

PROJECT NO: 22A0006D

CAD FILE: G-002-FLP.DWG DESIGN BY: JRH 3/10/2023 DRAWN BY: JRH 3/17/2023 REVIEWED BY: BSS 4/21/2023

SHEET TITLE

SUMMARY OF **QUANTITIES AND INDEX OF SHEETS** 

### UTILITY NOTE

THE LOCATION, SIZE, AND TYPE OF MATERIAL OF EXISTING UNDERGROUND AND/OR ABOVEGROUND UTILITIES INDICATED ON THE PLANS ARE NOT REPRESENTED AS BEING ACCURATE, SUFFICIENT OR COMPLETE. NEITHER THE OWNER NOR THE ENGINEER ASSUMES ANY RESPONSIBILITY WHATSOEVER IN RESPECT TO THE ACCURACY, COMPLETENESS, OR SUFFICIENCY OF THE INFORMATION. THERE IS NO GUARANTEE, EITHER EXPRESSED OR IMPLIED, THAT THE LOCATIONS, SIZE AND TYPE OF MATERIAL OF EXISTING UNDERGROUND UTILITIES INDICATED ARE REPRESENTATIVE OF THOSE TO BE ENCOUNTERED IN THE CONSTRUCTION. IT SHALL BE THE CONTRACTOR'S RESPONSIBILITY TO DETERMINE THE ACTUAL LOCATION OF ALL SUCH FACILITIES, INCLUDING SERVICE CONNECTIONS TO UNDERGROUND UTILITIES.

PRIOR TO CONSTRUCTION, THE CONTRACTOR SHALL NOTIFY THE UTILITY COMPANIES OF ITS OPERATIONAL PLANS AND SHALL OBTAIN FROM THE RESPECTIVE UTILITY COMPANIES DETAILED INFORMATION AND ASSISTANCE RELATIVE TO THE LOCATION OF THEIR FACILITIES AND THE WORKING SCHEDULE OF THE COMPANIES FOR REMOVAL OR ADJUSTMENT WHERE REQUIRED. IN THE EVENT AN UNEXPECTED UTILITY INTERFERENCE IS ENCOUNTERED DURING CONSTRUCTION, THE CONTRACTOR SHALL IMMEDIATELY NOTIFY THE UTILITY COMPANY OF JURISDICTION. THE OWNER'S REPRESENTATIVE AND THE RESIDENT ENGINEER/TECHNICIAN SHALL ALSO BE IMMEDIATELY NOTIFIED. ANY DAMAGE TO SUCH MAINS AND SERVICES SHALL BE RESTORED TO SERVICE AT ONCE AND PAID FOR BY THE CONTRACTOR AT NO ADDITIONAL COST TO THE CONTRACT. ALL UTILITY CABLES AND LINES SHALL BE LOCATED BY THE RESPECTIVE UTILITY. CONTACT JULIE (JOINT UTILITY LOCATION INFORMATION FOR EXCAVATORS) FOR UTILITY INFORMATION, PHONE: 1-800-892-0123. CONTACT THE FAA (FEDERAL AVIATION ADMINISTRATION) FOR ASSISTANCE IN LOCATING FAA CABLES AND UTILITIES. LOCATION OF FAA POWER, CONTROL AND COMMUNICATION CABLES SHALL BE COORDINATED WITH AND LOCATED BY THE FAA. ALSO CONTACT AIRPORT MANAGER AND AIRPORT PERSONNEL FOR ASSISTANCE IN LOCATING UNDERGROUND AIRPORT CABLES AND UTILITIES. ALSO COORDINATE WORK WITH ALL ABOVEGROUND UTILITIES.

# J.U.L.I.E. INFORMATION

COUNTY\_\_\_\_FAYETTE
CITY\_\_\_\_\_VANDALIA
TOWNSHIP\_\_\_BEAR GROVE
SECTION NO.\_\_2

NO.\_\_2
S\_\_\_\_VANDALIA MUNICIPAL AIRPORT
CR 1700 N & TANDEM AVE.
VANDALIA, ILLINOIS 62471

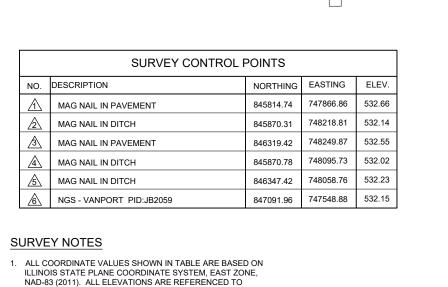
THE CONTRACTOR SHALL BE RESPONSIBLE FOR ALL

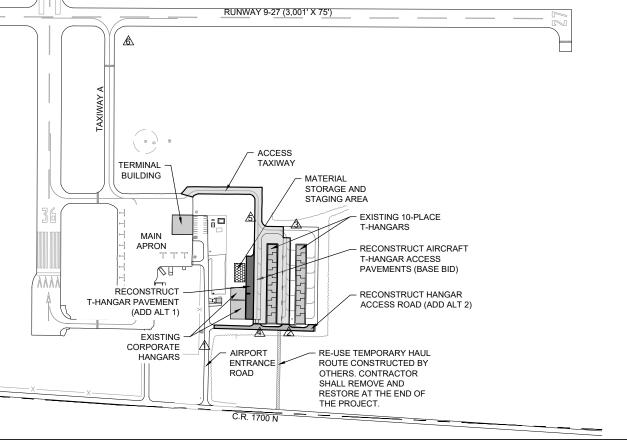
CONSTRUCTION LAYOUT AND ANY EXTENSION OF THE CONTROL NETWORK NEEDED TO PROPERLY COMPLETE

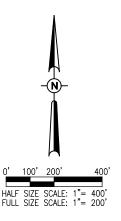


### GENERAL NOTES

- 1. THE SCOPE OF WORK SHEET IS INTENDED ONLY AS A GENERAL DESCRIPTION OF WORK ITEMS AND THEIR APPROXIMATE LOCATIONS AND LIMITS, FOR THE PURPOSE OF UNDERSTANDING THE SCOPE OF THE PROJECT. THIS SHEET SHALL NOT BE USED AS A CONSTRUCTION PLAN. REFER TO THE FOLLOWING PLAN SHEETS FOR DETAILED CONSTRUCTION REQUIREMENTS, LOCATIONS, AND ITEMS OF WORK.
- 2. THIS WORK FOR THIS PROJECT SHALL CONSIST OF REHABILITATING THE ACCESS TAXIWAY, CONNECTING TAXILANES, AND SOUTH ACCESS ROAD. WORK ITEMS INCLUDE MILLING, UNCLASSIFIED EXCAVATION, ASPHALT PAVING AND PAVEMENT MARKING.
- 3. THE CONTRACTOR SHALL FURNISH ALL LABOR, MATERIAL, EQUIPMENT, AND TRANSPORTATION NECESSARY TO CONSTRUCT ALL ELEMENTS OF THE PROJECT AS DESCRIBED IN THE CONSTRUCTION PLANS AND SPECIFICATIONS.
- 4. THE RULES, REGULATIONS, AND SPECIFICATIONS ENUMERATED HEREIN SHALL BE CONSIDERED AS MINIMUM REQUIREMENTS. THEY SHALL NOT PROHIBIT THE CONTRACTOR FROM FURNISHING AND INSTALLING HIGHER GRADES OF MATERIAL THAN ARE SPECIFIED HEREIN.
- 5. IT SHALL BE THE RESPONSIBILITY OF THE CONTRACTOR TO PROTECT, PRESERVE AND REPAIR THE EXISTING AIRFIELD AND ROADWAY PAVEMENTS AT ALL TIMES. THE CONTRACTOR SHALL REPAIR ANY DAMAGE TO EXISTING ELECTRICAL, DRAINAGE, AND PAVEMENT STRUCTURES AT NO ADDITIONAL COST TO THE CONTRACT.
- 6. NO EQUIPMENT SHALL BE PERMITTED TO CROSS OR USE ANY EXISTING PAVEMENT OUTSIDE THE CONSTRUCTION LIMITS, GENERAL PROJECT AREA OR HAUL ROUTE.
- 7. CONTRACTOR IS REQUIRED TO PROVIDE THEIR OWN RESTROOM FACILITIES.
- 8. UNLESS OTHERWISE NOTED, ALL DISTURBED AREAS OUTSIDE OF THE PROPOSED CONSTRUCTION LIMITS SHALL BE GRADED, SEEDED AND/OR HYDROMULCH SEEDED IN ACCORDANCE WITH ITEM 901 AND 908 AT NO ADDITIONAL COST TO THE CONTRACT.
- 9. ALL WASTE MATERIAL SHALL BE HAULED FROM THE AIRPORT AND PROPERLY DISPOSED OF UNLESS OTHERWISE SPECIFIED HEREIN.
- 10. THE CONTRACTOR SHALL BE RESPONSIBLE FOR OBTAINING PERMITS FOR HAULING ON PUBLIC ROADS, AS APPLICABLE. THE CONTRACTOR SHALL BE RESPONSIBLE FOR CORRECTING ANY DAMAGES TO ANY PAVEMENTS (PUBLIC OR PRIVATE) CAUSED BY HIS/HER CONSTRUCTION EQUIPMENT OR PERSONNEL.
- 11. THE OWNER SHALL HAVE THE RIGHT OF FIRST REFUSAL FOR ALL SALVAGEABLE MATERIAL REMOVED ON THE PROJECT.
- 12. THE CONTRACTOR SHALL COORDINATE WITH THE RESIDENT ENGINEER / TECHNICIAN SO THEY MAY DEVELOP ONE SET OF REDLINED AS-BUILT RECORD DRAWINGS AT THE COMPLETION OF THE PROJECT.
- 13. THE CONSTRUCTION LIMITS SHALL BE RESTRICTED TO AREAS THAT ARE ABSOLUTELY NECESSARY TO DISTURB TO COMPLETE THE REQUIRED WORK ITEMS. LIMITS SHALL BE COORDINATED WITH THE RESIDENT ENGINEER PRIOR TO BEGINNING ANY WORK.
- 14. CONTRACTOR SHALL RESTORE TO ORIGINAL CONDITION ALL GRASS, STONE, OR PAVEMENT DISTURBED BY CONTRACTOR'S CONSTRUCTION OPERATIONS, STAGING, AND CONSTRUCTION ACCESS/HAUL ROUTES. DISTURBED AREAS TO BE REPAIRED, GRADED, AND MULCHED SEEDED IN ACCORDANCE WITH ITEMS 901 AND 908, UNLESS OTHERWISE NOTED. STAGING AREA AND SITE ACCESS RESTORATION SHALL BE INCLUDED IN THE COST OF MOBILIZATION.
- 15. THE PROJECT PAY ITEMS ARE INTENDED TO BE INCLUSIVE OF ALL WORK TO BE PERFORMED AS SHOWN IN THESE PLANS. ALL INCIDENTAL WORK REQUIRED TO COMPLETE THE PROJECT TO THE SATISFACTION OF THE RESIDENT ENGINEER/ TECHNICIAN IS TO BE INCLUDED IN THE COSTS OF PERFORMING THESE ITEMS.
- 16. ANY UTILITIES DAMAGED DURING CONSTRUCTION SHALL BE REPAIRED AT THE CONTRACTOR'S EXPENSE. CONTRACTOR SHALL COORDINATE WITH THE PROPER PERSONS FOR THE PURPOSE OF LOCATING AND PROTECTING EXISTING UNDERGROUND UTILITIES.
- 17. THE CONTRACTOR MUST AT ALL TIMES MAINTAIN PROPER DRAINAGE FOR ALL AREAS AFFECTED BY HIS WORK.



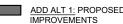




# LEGEND

EXISTING IMPROVEMENTS

BASE BID: PROPOSED IMPROVEMENTS





SURVEY MONUMENT

FOR BID

Engineering | Planning | Allied Services

Engineering | Planning | Allied Services

Hanson Professional Services 1525 S. 6th Street Springfield, IL 62703 phone: 217-788-2450 fax: 217-788-2503

Offices Nationwide www.hanson-inc.com

Illinois Licensed
Professional Service Corporation
#184-001084

Vandalia Park District 900 North Locust Street Vandalia, Illinois 62471



DATE LICENSE
SIGNED: 11/17/2023 EXPIRES: 11/30/202
RECONSTRUCT
AIRCRAFT T-HANGAR

ACCESS PAVEMENTS

IDA No: VLA-5044

NO. DATE DESCRIPTION
DES DWN REV
ISSUE: NOVEMBER 17, 2023
PROJECT NO: 22400060

PROJECT NO: 22A0006D

CAD FILE: G-003-SOW.DWG

DESIGN BY: JRH 3/10/2023
DRAWN BY: JRH 3/17/2023

REVIEWED BY: BSS 4/21/2023

SHEET TITLE

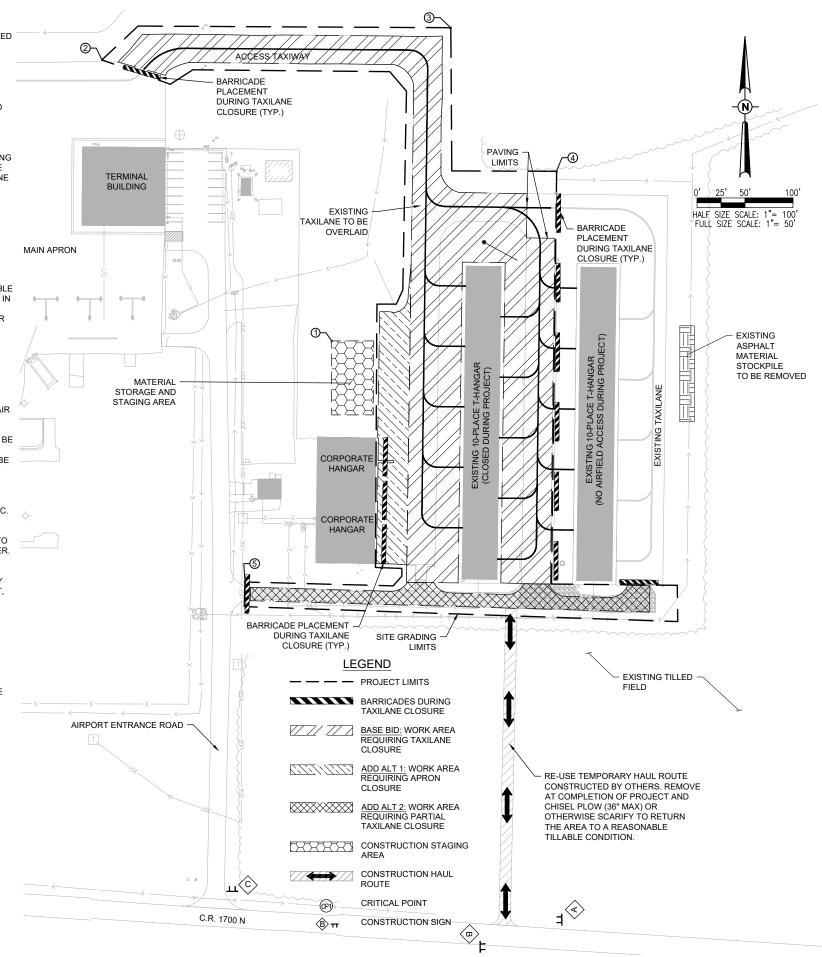
SCOPE OF WORK

v 17, 2023 2:44 PM STOLZ01547

## CONSTRUCTION SAFETY PLAN AND NOTES

- 1. CONSTRUCTION SAFETY PLAN THE VANDALIA MUNICPAL AIRPORT IS COMPRISED OF TWO PAVED RUNWAYS. THE PROPOSED RECONSTRUCT AIRCRAFT T-HANGAR ACCESS PAVEMENTS PROJECT WILL NOT REQUIRE RUNWAY CLOSURE, HOWEVER TEMPORARY CLOSURES OF THE TAXIWAY AND TAXILANES IN THE T-HANGAR AREA, AS WELL AS THE SOUTH ACCESS ROAD WILL BE NECESSARY, SPECIFIC ITEMS REGARDING CLOSURES INCLUDE:
  - THE TAXIWAY AND/OR TAXILANE SHALL BE CLOSED ANYTIME THE CONTRACTOR IS WORKING WITHIN 40 FEET OF THE CENTERLINE, OR HAS SURFACE DROP-OFFS WITHIN 25 FEET OF THE CENTERLINE THAT ARE GREATER THAN 3 INCHES.
  - THE AIRPORT MANAGER AND RESIDENT ENGINEER/TECHNICIAN SHALL BE NOTIFIED A MINIMUM OF 72 HOURS PRIOR TO THE DESIRED TAXIWAY AND TAXILANES CLOSING TIME.
  - THE EXISTING TAXIWAY AND TAXILANES SHALL BE PAVED WITHIN THREE DAYS OF MILLING.
  - BARRICADES SHALL BE PLACED AT THE LOCATION(S) SHOWN ON THE PLANS OR AS DIRECTED BY THE RESIDENT ENGINEER/TE/CHNICIAN
  - THE CONTRACTOR SHALL MAKE EVERY EFFORT TO MINIMIZE CLOSURES AND ACCOMMODATE TENANTS OF THE EXISTING HANGARS. REGARDLESS OF WHETHER THE TAXIWAY AND/OR TAXILANE IS OPEN, THE CONTRACTOR SHALL SWEEP THE TAXIWAY AND/OR TAXILANE DAILY AND KEEP THE AREA WITHIN 40 FEET OF THE TAXIWAY AND/OR TAXILANE CENTERLINE FREE OF EQUIPMENT AND MATERIALS WHEN NOT WORKING.
- 2. ALL PROVISIONS OF FAA ADVISORY CIRCULAR AC 150/5370-2G (CURRENT EDITION), "OPERATIONAL SAFETY ON AIRPORTS DURING CONSTRUCTION" APPLY TO THIS CONTRACT, EXCEPT AS MODIFIED BY THIS SAFETY PLAN. ANY MODIFICATIONS TO THIS PLAN MUST BE RESUBMITTED TO AND REEVALUATED BY THE FAA.
- ALL COSTS ASSOCIATED WITH THE WORK AND MATERIALS INVOLVING CONSTRUCTION SAFETY & PHASING AS SHOWN OR DESCRIBED IN THE CONTRACT DOCUMENTS, OR AS OTHERWISE DIRECTED BY THE RESIDENT ENGINEER/TECHNICIAN OR AIRPORT MANAGER THROUGHOUT THE PROJECT, SHALL BE INCIDENTAL TO THE CONSTRUCTION CONTRACT.
- 4. AIRFIELD SAFETY ASSURANCE AIRFIELD SAFETY SHALL BE HELD PARAMOUNT AT ALL TIMES. ANY INDIVIDUALS RESPONSIBLE FOR INCURSIONS OR POTENTIAL INCURSIONS WITH AIR TRAFFIC DUE TO NON-COMPLIANCE WITH REQUIREMENTS SET FOR IN THESE PLANS, SPECIFICATIONS, SPECIAL PROVISIONS, AND FAA ADVISORY CIRCULAR 150/5370-2G WILL BE SUBJECT TO AN IMMEDIATE SUSPENSION OF DRIVING PRIVILEGES ON THE AIRPORT OR A COMPLETE RESTRICTION FROM ENTERING THE AIR OPERATIONS AREA ALTOGETHER. THE AIRPORT MANAGER OR RESIDENT ENGINEER/TECHNICIAN MAY STOP THE WORK AT ANY TIME THEY BELIEVE AIRFIELD SAFETY IS BEING COMPROMISED.
- ALL CONSTRUCTION EQUIPMENT OPERATING IN THE PRESCRIBED CONSTRUCTION AREA IS REQUIRED TO DISPLAY A
  CHECKERBOARD FLAG PROPERLY LOCATED OR A ROTATING BEACON (STROBE) AS SPECIFIED IN AC 150/5210-5, "PAINTING,
  MARKING, AND LIGHTING OF VEHICLES USED ON AN AIRPORT" (CURRENT EDITION).
- 6. THE MAXIMUM ANTICIPATED HEIGHT OF THE CONSTRUCTION EQUIPMENT IS <u>25 FEET</u> OR AS SHOWN FOR A PARTICULAR LOCATION. EQUIPMENT WITH HEIGHTS GREATER THAN THAT SHOWN WILL NOT BE ALLOWED ONSITE UNLESS ADDITIONAL AIR SPACE APPROVAL IS ACQUIRED.
- 7. CLOSED AIRFIELD PHASING AREAS, OPEN TRENCHES, AND OTHER HAZARDOUS AREAS AT THE CONSTRUCTION SITE SHALL BE PROMINENTLY MARKED WITH LIGHTED BARRICADES WITH STEADY BURNING OR FLASHING RED LIGHTS AS SPECIFIED IN 150/5370-2G, "OPERATIONAL SAFETY ON AIRPORT DURING CONSTRUCTION", LATEST EDITION. LIGHTED BARRICADES MUST BE NO TALLER THAN 18" (EXCLUSIVE OF SUPPLEMENTARY LIGHTS AND FLAGS) ON THE TAXIWAYS. CONTRACTOR SHALL NIGHT CHECK BARRICADES DAILY FOR PROPER OPERATION.
- 8. NO PAVEMENT EDGE DROP-OFFS GREATER THAN 3" ARE ALLOWED TO REMAIN ON ANY ACTIVE AIRFIELD PAVEMENT AREA. TEMPORARY EARTH OR SHOULDERS SHALL BE PLACED IF AN INCOMPLETE AREA IS TO BE REOPENED TO AIRCRAFT TRAFFIC.
- SOIL, DEBRIS, AND LOOSE MATERIAL DROPPED OR TRUCKED ONTO AIRPORT ROADS, TAXIWAYS, AND SOD SURFACES, OR
  WHICH CAN BE BLOWN ONTO SUCH SURFACES, SHALL BE IMMEDIATELY SWEPT, PICKED UP AND REMOVED, OR PLACED INTO
  CLOSED CONTAINERS. ANY DAMAGE TO AIRPORT PROPERTY SHALL BE REPAIRED IMMEDIATELY AT NO COST TO THE OWNER.
- 10. EACH CONTRACTOR SHALL BE RESPONSIBLE FOR LOCATING AND MAINTAINING AIRPORT LIGHTING AND NAVIGATIONAL ELECTRICAL SYSTEMS DURING CONSTRUCTION. A CONTACT PERSON AND TELEPHONE NUMBER FOR 24 HOUR EMERGENCY IMMEDIATE REPAIR SHALL BE SUBMITTED TO THE AIRPORT MANAGER AND ENGINEER. HAUL ROUTES CROSSING PAVEMENT, DRAINAGE, MISCELLANEOUS STRUCTURES AND/OR AIRFIELD CABLES SHALL BE PROTECTED FROM DAMAGE.
- 11. ALL AIRCRAFT AND AIRPORT OPERATIONS HAVE THE RIGHT-OF-WAY. CONTRACTOR TO YIELD TO VEHICLES AND REMAIN CLEAR AT ALL TIMES.
- 12. THE CONTRACTOR SHALL UTILIZE WATER AND/OR CHEMICALS APPROVED BY THE RESIDENT ENGINEER AS NECESSARY TO CONTROL DUST.
- 13. RADIO CONTROL THE CONTRACTOR WILL BE REQUIRED TO PROVIDE AN AIRBAND RADIO AND MAINTAIN TWO-WAY RADIO CONTACT WITH THE VANDALIA MUNICIPAL AIRPORT UNICOM (122.8 MHz) WHILE HE HAS PERSONNEL OR EQUIPMENT ON THE AIRFIELD

CRITICAL POINTS						
POINT #	DESCRIPTION	LATITUDE	LONGITUDE	SE	AGL	AMSL
1	STAGING AREA	038° 59' 14.79"	-089° 09' 52.17"	531'	25'	556'
2	WORK AREA	038° 59' 17.66"	-089° 09' 55.24"	530'	25'	555'
3	WORK AREA	038° 59' 18.02"	-089° 09' 50.64"	531'	25'	556'
4	WORK AREA	038° 59' 16.55"	-089° 09' 49.22"	532'	25'	557'
5	WORK AREA	038° 59' 12.29"	-089° 09' 53.29"	532'	25'	557'





Engineering | Planning | Allied Services

Hanson Professional Service 1525 S. 6th Street Springfield, IL 62703 phone: 217-788-2450 fax: 217-788-2503

Offices Nationwide www.hanson-inc.com

Illinois Licensed
Professional Service Corporation
#184-001084

Vandalia Park District 900 North Locust Street Vandalia, Illinois 62471



DATE LICENSE SIGNED: 11/17/2023 EXPIRES: 11/30/202 RECONSTRUCT AIRCRAFT T-HANGAR

ACCESS PAVEMENTS

IDA No: VLA-5044

NO. DATE DESCRIPTION
DES DWN REV
ISSUE: NOVEMBER 17, 2023
PROJECT NO: 2240006D

DESIGN BY: JRH 3/10/2023

DRAWN BY: JRH 3/17/2023

REVIEWED BY: BSS 4/21/2023

CAD FILE: G-003-SFY.DWG

SHEET TITLE

**FOR BID** 

CONSTRUCTION SAFETY PLAN

323 2:45 PM STOLZ015

CONSTRUCTION-RED WARNING

LIGHT (TYPE A)

'ABOVE THE EDGE OF PAVEMEN (2' NEAR JETBLAST CONDITIONS)

FRONT VIEW

INTENSITY FLASHING MODE (TYPE A).

EXIST WHICH TEND TO OBSCURE VISION.

ITEM AR150540 HAUL ROUTE.

SIGNAGE NOTES

SIGN SHALL BE

WITH METAL FOR

ALL CONSTRUCTION SIGNS AND TRAFFIC CONTROL DEVICES SHALL CONFORM TO THE MANUAL

EDITION) AND THE FAA ADVISORY CIRCULARS (LATEST EDITION) UNLESS NOTED OTHERWISE

UNLESS OTHERWISE SPECIFIED, CONSTRUCTION SIGNS SHALL BE MOUNTED ON PORTABLE OR

NON-PORTABLE SUPPORTS. A PORTABLE SUPPORT IS DEFINED AS A TYPICAL SIGN STANDARD AS SHOWN ON THIS SHEET, OR A SMALL LIGHT WEIGHT TRAILER. A NON-PORTABLE SUPPORT

THE HORIZONTAL PLANE AFTER PLACEMENT. THE COST OF CONSTRUCTION WARNING LIGHTS

IS DEFINED AS DRIVEN METAL OR WOOD POST, ALL SIGNS, REGARDLESS OF THE TYPE OF SUPPORTS USED, SHALL BE MOUNTED SUCH THAT THE MESSAGE ON THE SIGN IS LEVEL IN

CONSTRUCTION RED WARNING LIGHT: THESE ARE PORTABLE, LENS DIRECTED, ENCLOSED LIGHTS. THE COLOR OF THE LIGHT EMITTED SHALL BE RED. THEY ARE TO BE USED IN A LOW

THE LIGHTING SHALL BE MAINTAINED IN OPERATION DURING THE HOURS OF DARKNESS BETWEEN 1/2 HOUR AFTER SUNSET AND 1/2 HOUR BEFORE SUNRISE AND WHEN CONDITIONS

**BARRICADE NOTES** 

SHOWN ON THE PLANS.

COST FOR PROVIDING, PLACING, MAINTAINING, AND REMOVING SIGNS SHALL BE INCLUDED IN

SPECIFICATIONS SHALL GOVERN

ON UNIFORM TRAFFIC CONTROL DEVICES INCLUDING THE ILLINOIS SUPPLEMENT (LATEST

THE FAA OR MORE STRINGENT SPECIFICATIONS SHALL GOVERN

SHALL BE INCLUDED IN THE COST OF THE CONSTRUCTION SIGNS.

ADDITIONAL STABILITY

SECURED

SIDE VIEW

ALL CONSTRUCTION SIGNS AND TRAFFIC CONTROL DEVICES SHALL CONFORM

TO THE MANUAL ON UNIFORM TRAFFIC CONTROL DEVICES INCLUDING THE

BARRICADES SHALL BE "LOW-PROFILE" WITH A MAXIMUM HEIGHT OF 18"

ILLINOIS SUPPLEMENT (LATEST EDITION) AND THE FAA ADVISORY CIRCULARS (LATEST EDITION) UNLESS NOTED OTHERWISE. THE FAA OR MORE STRINGENT

ABOVE GROUND, EXCLUSIVE OF ASSOCIATED WARNING LIGHTS AND FLAGS.

BARRICADES SHALL BE SPACED END TO END THE WIDTH OF THE PAVEMENT,

WITH GAPS BETWEEN BARRICADES NOT TO EXCEED 4' WIDE. BARRICADES ARE TO BE SET BACK 66' FROM THE ACTIVE TAXIWAY CENTERLINE OR AS

4. CONSTRUCTION RED WARNING LIGHT: THESE ARE PORTABLE, LENS DIRECTED.

MAY BE USED IN EITHER A STEADY BURN (TYPE C) OR LOW INTENSITY

DARKNESS BETWEEN 1/2 HOUR BEFORE SUNSET AND 1/2 HOUR AFTER

TO PREVENT MOVEMENT BY PROP WASH, JET BLAST OR OTHER WIND

REFLECTIVE SHEETING AND MUST BE IN ACCEPTABLE CONDITION.

SHALL BE PAID FOR UNDER ITEM AR150520 - MOBILIZATION.

SUNRISE AND WHEN CONDITIONS EXIST WHICH TEND TO OBSCURE VISION

BARRICADES SHALL BE SECURED TO THE GROUND BY APPROVED METHODS

THE ONLY COLOR COMBINATION ON BARRICADES IS ORANGE AND WHITE. THE

ORANGE STRIPES SHALL BE ENCAPSULATED LENS REFLECTIVE SHEETING.

THE WHITE STRIPES SHALL BE EITHER ENCAPSULATED OR ENCLOSED LENS

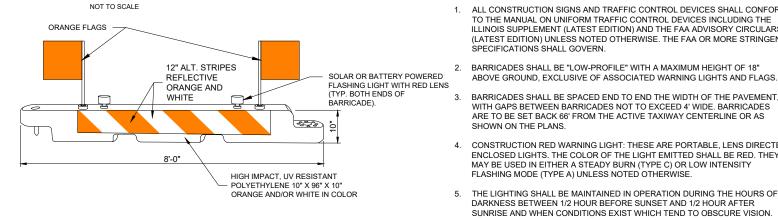
COST FOR PROVIDING, PLACING, MAINTAINING, AND REMOVING BARRICADES

FLASHING MODE (TYPE A) UNLESS NOTED OTHERWISE

ENCLOSED LIGHTS. THE COLOR OF THE LIGHT EMITTED SHALL BE RED. THEY







# LOW-PROFILE BARRICADE DETAIL

DETAIL ABOVE REPRESENTS ONE OPTION FOR LOW-PROFILE BARRICADES. OTHER OPTIONS MAY BE UTILIZED AS LONG AS THEY MEET THE REQUIREMENTS OF THE PROJECT, INCLUDING **BARRICADE NOTE 1** 

- THIS PROJECT, ADDITIONAL REQUIREMENTS ARE SHOWN ON THE CONSTRUCTION SAFETY AND PHASING PLAN SHEET AND THIS
- 2. ALL PROVISIONS OF THE LATEST EDITION OF FAA ADVISORY CIRCULAR AC 150/5370-2G (CURRENT EDITION), "OPERATIONAL
- THE CONTRACTORS SHALL MINIMIZE DISRUPTION OF STANDARD OPERATING PROCEDURES FOR AERONAUTICAL ACTIVITY BY REMAINING WITHIN THE PRESCRIBED STAGING, CONSTRUCTION, AND PHASING AREAS PRESENTED ON THE CONSTRUCTION SAFETY AND PHASING PLAN SHEETS.
- 4. NO UNAUTHORIZED PERSONNEL SHALL ENTER ANY AREA OF THE AIRPORT THAT COULD POTENTIALLY BE HAZARDOUS. THE AIRPORT MANAGER RESERVES THE RIGHT TO SUSPEND OPERATIONS IN ORDER TO MAINTAIN SAFETY AT THE AIRPORT.
- 5. CONTRACTOR EQUIPMENT, VEHICLES, AND PROJECT MATERIALS SHALL BE STORED AT THE STAGING AREA SHOWN ON THE PLAN
- 6. ALL CONSTRUCTION EQUIPMENT OPERATING IN THE PRESCRIBED CONSTRUCTION AREA IS REQUIRED TO DISPLAY A CHECKERBOARD FLAG PROPERLY LOCATED OR A ROTATING BEACON (STROBE) AS SPECIFIED IN AC 150/5210-5D, "PAINTING,
- NO CONSTRUCTION MATERIAL STOCKPILES SHALL BE LOCATED WITHIN 250' OF ANY ACTIVE RUNWAY CENTERLINE, WITHIN 62' OF ANY OTHER ACTIVE AIRPORT OPERATIONS AREA (EX. TAXIWAY), OR PENETRATE A PART 77 IMAGINARY SURFACE (PROVIDED BY
- CLOSED AIRFIELD PHASING AREAS, OPEN TRENCHES, AND STOCKPILED MATERIALS AT THE CONSTRUCTION SITE SHALL BE PROMINENTLY MARKED WITH LIGHTED BARRICADES WITH STEADY BURNING OR FLASHING RED LIGHTS AS SPECIFIED IN 150/5370-2G, "OPERATIONAL SAFETY ON AIRPORT DURING CONSTRUCTION, LATEST EDITION. LIGHTED BARRICADES MUST BE NO TALLER THAN 18" (EXCLUSIVE OF SUPPLEMENTARY LIGHTS AND FLAGS) ON THE TAXIWAYS AND COMPLY WITH ADVISORY CIRCULAR 150/5370-2G. LATEST EDITION. CONTRACTOR SHALL NIGHT CHECK BARRICADES DAILY FOR PROPER OPERATION.
- NO OPEN TRENCHES WITHIN 250' OF AN ACTIVE RUNWAY CENTERLINE OR WITHIN 62' OF ANY TAXIWAY CENTERLINE WILL BE PERMITTED UNLESS APPROPRIATELY BACKFILLED OR COVERED. COVERING FOR OPEN TRENCHES MUST BE DESIGNED TO ALLOW SAFE OPERATIONS OF THE HEAVIEST AIRCRAFT OPERATING ON THE RUNWAY/TAXIWAY ACROSS THE TRENCH WITHOUT DAMAGING THE AIRCRAFT. OTHER TRENCHES SHALL BE MAINTAINED SAFE, I.E., BARRICADED OR COVERED WITH STEEL PLATES IN
- 10. OPEN TRENCHES, EXCAVATIONS, AND STOCKPILED MATERIALS AT THE CONSTRUCTION SITE SHOULD BE PROMINENTLY MARKED WITH ORANGE FLAGS AND LIGHTED WITH FLASHING RED LIGHTS DURING HOURS OF RESTRICTED VISIBILITY AND/OR DARKNESS.
- APPROVAL OF THE AIRPORT MANAGER AND AIRSPACE APPROVAL BY THE FAA.
- CAN BE BLOWN ONTO SUCH SURFACES, SHALL BE IMMEDIATELY SWEPT, PICKED UP AND REMOVED, OR PLACED INTO CLOSED
- 14. EACH CONTRACTOR SHALL BE RESPONSIBLE FOR LOCATING AND MAINTAINING AIRPORT LIGHTING AND NAVIGATIONAL ELECTRICAL SYSTEMS DURING CONSTRUCTION. A CONTACT PERSON AND TELEPHONE NUMBER FOR 24 HOUR EMERGENCY IMMEDIATE REPAIR SHALL BE SUBMITTED TO THE AIRPORT MANAGER AND RESIDENT ENGINEER/TECHNICIAN HALL ROLLES CROSSING PAVEMENT, DRAINAGE, MISCELLANEOUS, STRUCTURES AND/OR AIRFIELD CABLES SHALL BE PROTECTED FROM
- 15. ALL AIRCRAFT AND AIRPORT OPERATIONS HAVE THE RIGHT-OF-WAY. CONTRACTOR TO YIELD TO VEHICLES AND REMAIN CLEAR A
- RUNWAY/TAXIWAY/APRON IS CLOSED OR AS REQUIRED BY THE PLANS AND DESIGNATED BY THE RESIDENT
- 17. CONTRACTOR SHALL MARK HAZARDOUS AREA WITH STEADY-BURNING OR FLASHING RED LIGHTS DURING PERIODS OF LOW
- 18. THE CONTRACTOR SHALL PERIODICALLY PERFORM ONSITE INSPECTIONS THROUGHOUT THE DURATION OF THE PROJECT WITH THE IMMEDIATE REMEDY OF ANY DIFFERENCES. WHETHER CAUSED BY NEGLIGENCE, OVERSIGHT, OR PROJECT SCOPE CHANGE
- 19. CONTRACTOR SHALL MOVE MAINTENANCE OF TRAFFIC COMPONENTS AT THE WRITTEN DIRECTION OF THE RESIDENT ENGINEER/TECHNICIAN AT NO ADDITIONAL COST.
- 20. CONTRACTOR SHALL NOT REMOVE THE BARRICADES WITHOUT THE APPROVAL BY THE RESIDENT ENGINEER/TECHNICIAN.
- 21. CONTRACTOR SHALL MAINTAIN FLASHERS, SIGNS AND/OR BARRICADES AS REQUIRED BY THE PLANS, CITY OR COUNTY REGULATIONS OR CONTRACTOR ACTIVITIES. CONTRACTOR SHALL OBTAIN ANY AND ALL REQUIRED LOCAL PERMITS UNLESS
- 22. THE CONTRACTOR SHALL UTILIZE WATER AND/OR CHEMICALS APPROVED BY THE RESIDENT ENGINEER/TECHNICIAN AS NECESSARY TO CONTROL DUST.
- EQUIPMENT OR CONSTRUCTION ACTIVITY WILL NOT BE PERMITTED WITHIN 250' OF ANY ACTIVE RUNWAY CENTERLINE OR WITHIN 62' OF ANY OTHER ACTIVE AIRPORT TAXIWAY OR APRON. HOWEVER, CONSTRUCTION MAY BE PERMITTED IN THESE AREAS IF THE CONTRACTOR HAS GAINED APPROVAL FROM THE AIRPORT MANAGER AT LEAST 7 DAYS IN ADVANCE OF THE SCHEDULED CONSTRUCTION PERIOD AND THE OPERATIONAL AREA IS CLOSED TO TRAFFIC AND PROPER NOTAMS ARE ISSUED BY THE

## SAFETY NOTES

SIGN SHALL BE BRACED

AND CONSTRUCTED

TOGETHER USING

2" x 4" AND 4" x 4" IN

IDOT DETAILS

ACCORDANCE WITH

- THE FOLLOWING NOTES ARE THE CONSTRUCTION SAFETY PROCEDURES THAT THE CONTRACTOR SHALL FOLLOW THROUGHOUT
- SAFETY ON AIRPORTS DURING CONSTRUCTION", APPLY TO THIS CONTRACT.

- MARKING, AND LIGHTING OF VEHICLES USED ON AN AIRPORT" LATEST EDITION
- THE RESIDENT ENGINEER/TECHNICIAN) EXTENDING OUT AND UPWARDS FROM ALL SIDES OF AN ACTIVE RUNWAY.
- ALL OTHER AREAS
- 11. NO CONSTRUCTION EQUIPMENT GREATER THAN 25' TALL WILL BE PERMITTED ON THE AIRPORT UNLESS PERMITTED WITH THE
- 12. NO OPEN FLAME WELDING OR TORCH CUTTING OPERATION IS PERMITTED UNLESS ADEQUATE FIRE AND SAFETY PRECAUTIONS ARE PROVIDED AND HAVE BEEN APPROVED BY THE AIRPORT MANAGER NO FLARE POTS ARE ALLOWED ON THE PROJECT.
- 13. SOIL, DEBRIS, AND LOOSE MATERIAL DROPPED OR TRACKED ONTO AIRPORT ROADS, TAXIWAYS, AND SOD SURFACES, OR WHICH CONTAINERS. ANY DAMAGE TO AIRPORT PROPERTY SHALL BE REPAIRED IMMEDIATELY AT NO COST TO THE OWNER
- ALL TIMES.
- 16. CONTRACTOR SHALL PLACE, SECURE, AND MAINTAIN LIGHTED BARRICADES AND CLOSURE CROSSES WHEN A

- 23 NO CONSTRUCTION VEHICLES SHALL BE DRIVEN ACROSS ANY ACTIVE RUNWAY INCLUDING TURE RUNWAYS. CONSTRUCTION AIRPORT MANAGER TO THE APPROPRIATE FLIGHT SERVICE STATION.
- 24. UNLESS SPECIFIED OTHERWISE, COST FOR THE ABOVE IS TO BE CONSIDERED INCIDENTAL TO THE PROJECT. SEPARATE PAYMENT SHALL NOT BE MADE



1525 S. 6th Street Springfield, IL 62703 phone: 217-788-2450

fax: 217-788-2503

Offices Nationwide

#184-001084

www.hanson-inc.com

Vandalia Park District

900 North Locust Street

Vandalia, Illinois 62471

Professional Service Corporation

**RECONSTRUCT** AIRCRAFT T-HANGAR

IDA No: VLA-5044

ACCESS PAVEMENTS

DESCRIPTION NO. DATE DES DWN REV ISSUE: NOVEMBER 17, 2023

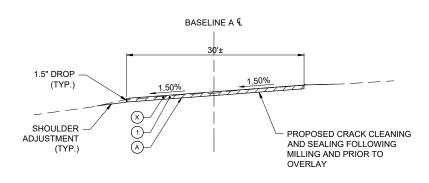
PROJECT NO: 22A0006D

CAD FILE: G-003-SFY.DWG DESIGN BY: JRH 3/10/2023 DRAWN BY: JRH 3/17/2023

REVIEWED BY: BSS 4/21/2023

SHEET TITLE

CONSTRUCTION **SAFETY NOTES & DETAILS** 

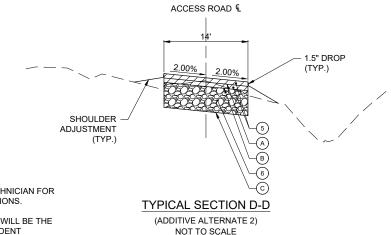


# TYPICAL SECTION A-A

NOT TO SCALE

# CLEAN & SEAL BITUMINOUS CRACKS NOTES

- 1. ALL CRACKS DESIGNATED BY THE RESIDENT ENGINEER/TECHNICIAN FOR REPAIR WILL BE COMPLETED AS STATED IN THE SPECIFICATIONS.
- 2. THE EXACT AMOUNT OF CRACKS TO BE CLEANED & SEALED WILL BE THE NUMBER OF LINEAR FEET OF CRACKS MARKED BY THE RESIDENT ENGINEER/TECHNICIAN AT THE TIME OF CONSTRUCTION.
- 3. THE PROPOSED PAVEMENT MILLING WILL BE ACCOMPLISHED BEFORE THE CRACKS ARE CLEANED & SEALED. THE RESIDENT ENGINEER/TECHNICIAN WILL DETERMINE IF THE CRACKS LOCATED IN A MILLED AREA ARE LARGE ENOUGH TO WARRANT REPAIR.



MATCH EXISTING
CONCRETE APRON
EDGE (TYP.)

PROPOSED CRACK CLEANING
AND SEALING FOLLOWING
MILLING AND PRIOR TO
OVERLAY

BASE BID BASELINE B & CONCRETE APRON EDGE (TYP.) ADDITIVE ALTERNATE 1: 29.8'± SAWCUT AND MATCH EXISTING TRENCH DRAIN **EXISTING EXISTING T-HANGAR** EDGE ELEVATION MATCH VARIES VARIES CORPORATE 1.00% VARIES **EXISTING** HANGAR/ EXISTING BITUMINOUS PAVEMENT EXISTING 8" C.P.V.C. PIPE AND PROPOSED CRACK CLEANING INLETS TO BE REMOVED AND SEALING FOLLOWING MILLING AND PRIOR TO

# TYPICAL SECTION B-B NOT TO SCALE

MATCH EXISTING -CONCRETE BASELINE C € APRON EDGE 22'± 21' 1.5" DROP EXISTING T-HANGAR -VARIES (TYP.) SHOULDER PROPOSED INLET, ADJUSTMENT TYPE A ELEV. 533.15 PROPOSED CRACK CLEANING AND SEALING FOLLOWING MILLING AND PRIOR TO OVERLAY TYPICAL SECTION C-C NOT TO SCALE

# **LEGEND**

- 1 ITEM AR401613 BIT. SURF. CSE.-METHOD I, SUPERPAVE (1.5")
- 2) ITEM AR403613 BIT. BASE CSE.-METHOD I, SUPERPAVE (2 1.75" LIFTS)
- (3) ITEM AR209604 CRUSHED AGG. BASE COURSE 4"
- (4) ITEM AR208540 OVERSIZE AGGREGATE 6"
- (5) ITEM AR401613 BIT. SURF. CSE.-METHOD I, SUPERPAVE (1.5" LIFT ON 2" LIFT)
- (6) ITEM AR209610 CRUSHED AGG. BASE COURSE 10"
- (A) ITEM AR603510 BITUMINOUS TACK COAT (0.15 GAL/SY)
- (B) ITEM AR602510 BITUMINOUS PRIME COAT (0.35 GAL/SY)
- (C) ITEM AR156513 SEPARATION FABRIC
- TITEM AR401650 BITUMINOUS PAVEMENT MILLING, VARIABLE DEPTH



Engineering | Planning | Allied Servi

Hanson Professional Servi 1525 S. 6th Street Springfield, IL 62703 phone: 217-788-2450 fax: 217-788-2503

Offices Nationwide www.hanson-inc.com

Professional Service Corporation #184-001084

Vandalia Park District 900 North Locust Street Vandalia, Illinois 62471



TE LICENSE
NED: 11/17/2023 EXPIRES: 11/30/202

RECONSTRUCT AIRCRAFT T-HANGAR ACCESS PAVEMENTS

IDA No: VLA-5044

NO. DATE DESCRIPTION
DES DWN REV
ISSUE: NOVEMBER 17, 2023
PROJECT NO: 22A0006D

CAD FILE: C-302-TYP.DWG

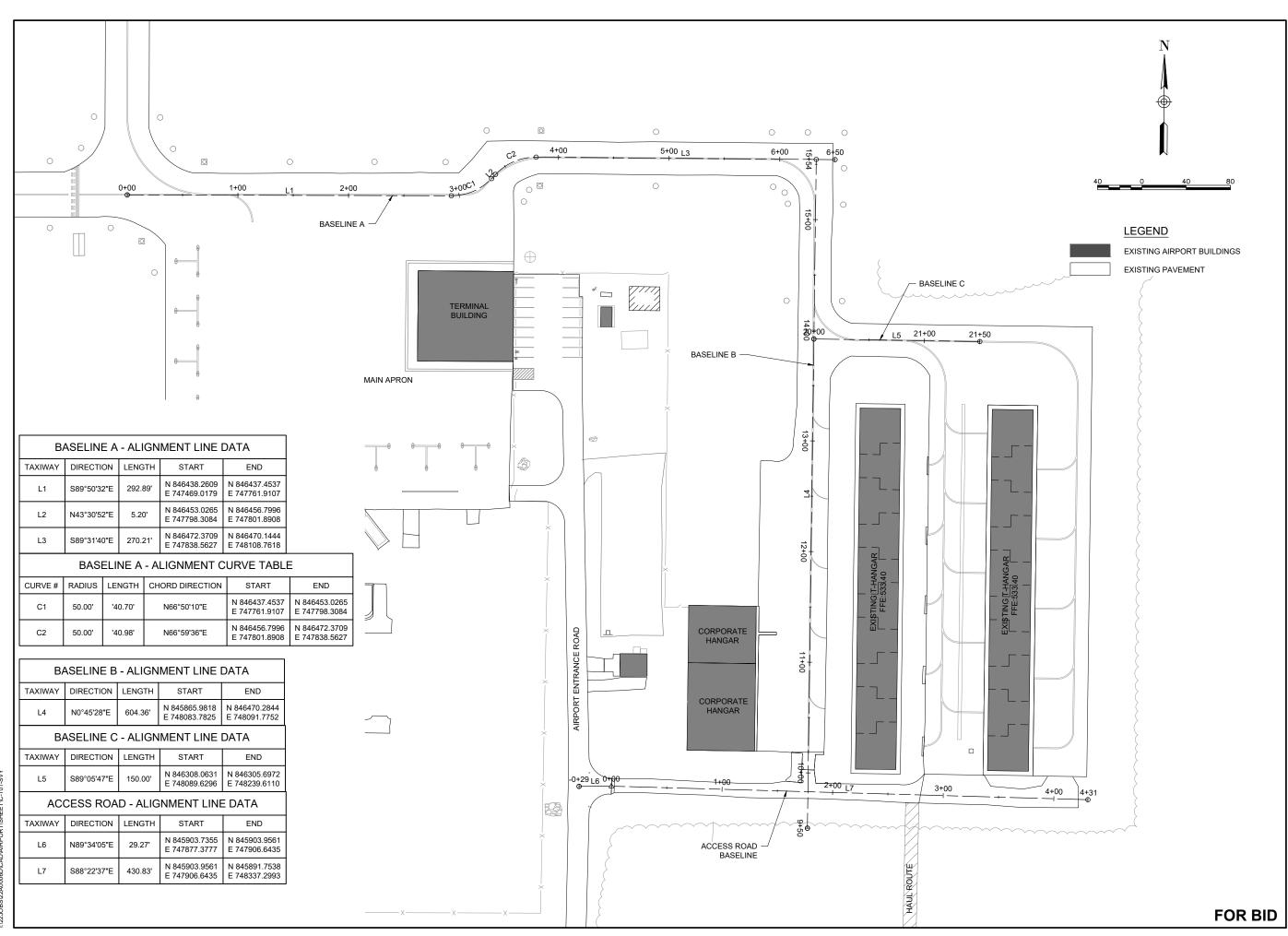
DESIGN BY: JRH 3/10/2023

DRAWN BY: JRH 3/17/2023

REVIEWED BY: BSS 4/21/2023

SHEET TITLE

TYPICAL SECTIONS





Hanson Professional Services Inc. 1525 S. 6th Street Springfield, IL 62703 phone: 217-788-2450 fax: 217-788-2503

Offices Nationwide www.hanson-inc.com

Professional Service Corporation #184-001084

Vandalia Park District 900 North Locust Street Vandalia, Illinois 62471



RECONSTRUCT AIRCRAFT T-HANGAR

ACCESS PAVEMENTS

IDA No: VLA-5044

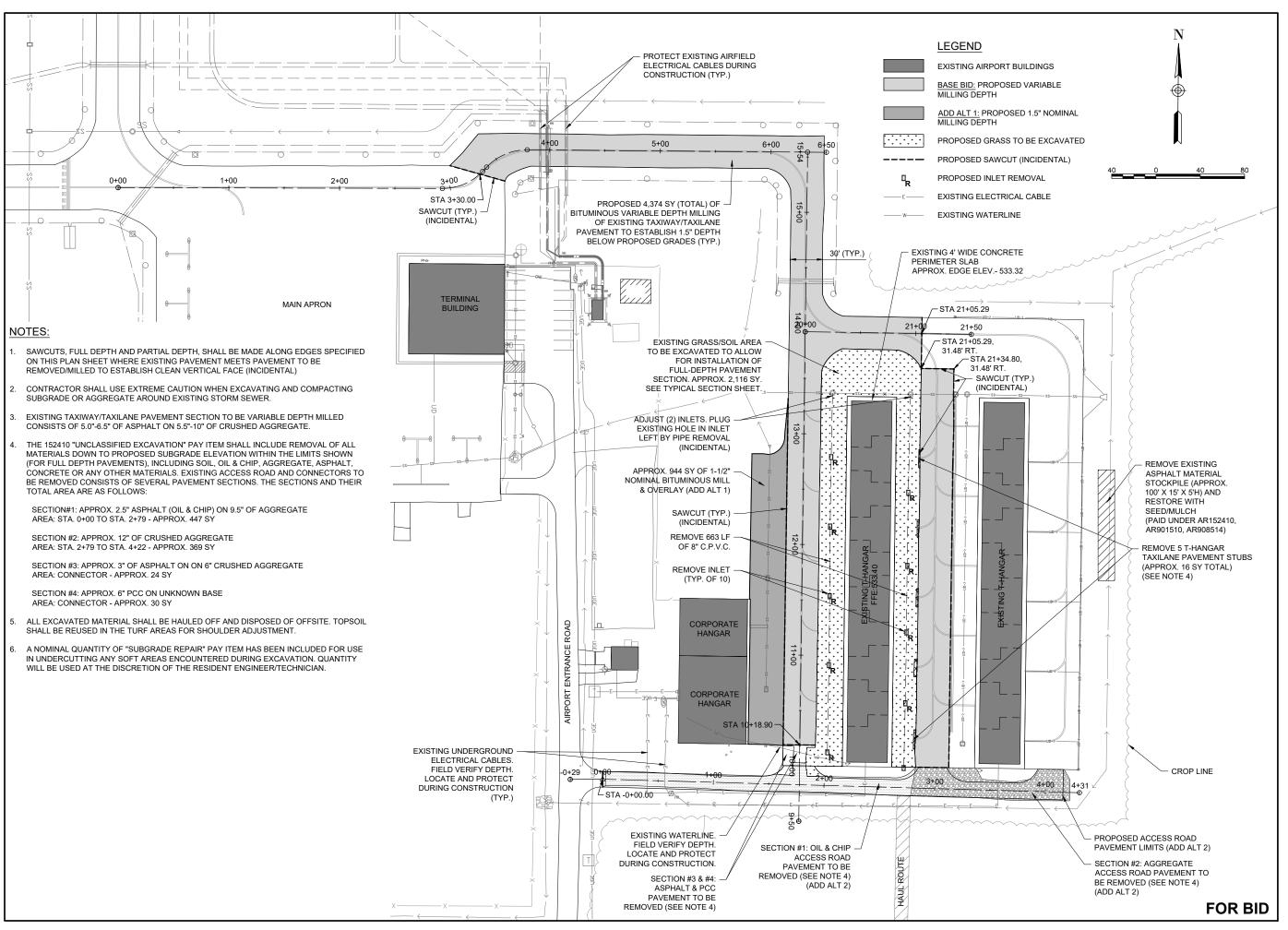
NO. DATE DESCRIPTION REV ISSUE: NOVEMBER 17, 2023 PROJECT NO: 22A0006D

CAD FILE: C-101-SVY.DWG DESIGN BY: JRH 3/10/2023

DRAWN BY: JRH 3/17/2023 REVIEWED BY: BSS 4/21/2023

SHEET TITLE

ALIGNMENT DATA SHEET



**HANSON** 


Engineering | Planning | Allied Serv

Hanson Professional Serv 1525 S. 6th Street Springfield, IL 62703 phone: 217-788-2450 fax: 217-788-2503

Offices Nationwide www.hanson-inc.com

Illinois Licensed
Professional Service Corporation
#184-001084

Vandalia Park District 900 North Locust Street Vandalia, Illinois 62471



ATE LICENSE GNED: 11/17/2023 EXPIRES: 11/30/2

RECONSTRUCT AIRCRAFT T-HANGAR ACCESS PAVEMENTS

IDA No: VLA-5044

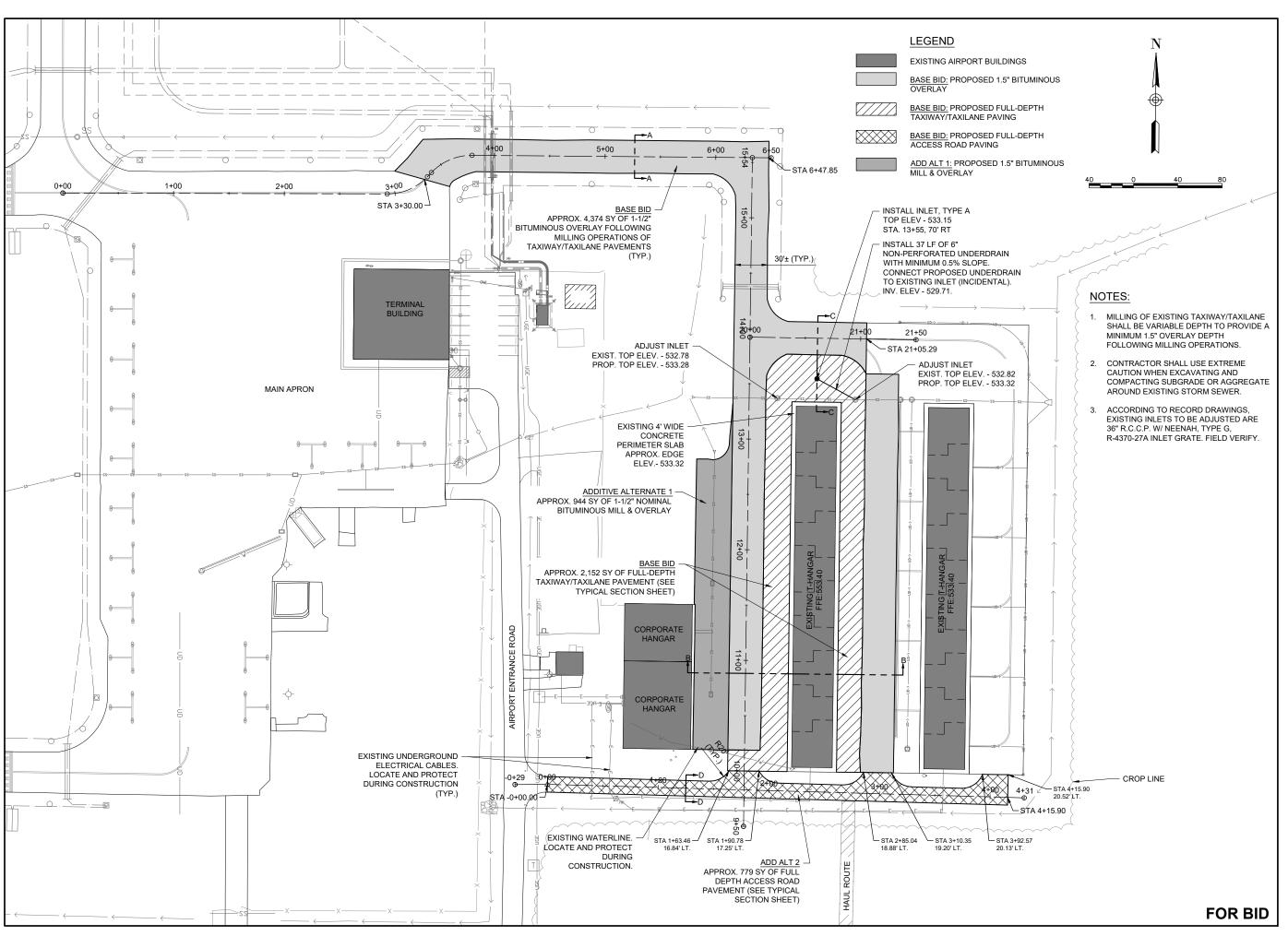
NO. DATE DESCRIPTION
DES DWN REV
ISSUE: NOVEMBER 17, 2023
PROJECT NO: 22A0006D
CAD FILE: C-100-SIT.DWG

EXISTING DEMOLITION PLAN

DESIGN BY: JRH 3/10/2023 DRAWN BY: JRH 3/17/2023

SHEET TITLE

REVIEWED BY: BSS 4/21/2023





Engineering | Planning | Allied Se

Hanson Professional Services Inc. 1525 S. 6th Street Springfield, IL 62703 phone: 217-788-2450 fax: 217-788-2503

Offices Nationwide www.hanson-inc.com

Illinois Licensed
Professional Service Corporation
#184-001084

Vandalia Park District 900 North Locust Street Vandalia, Illinois 62471



DATE LICENSE
SIGNED: 11/17/2023 EXPIRES: 11/30/202
RECONSTRUCT
AIRCRAFT T-HANGAR

ACCESS PAVEMENTS

IDA No: VLA-5044

NO. DATE DESCRIPTION
DES DWN REV

ISSUE: NOVEMBER 17, 2023
PROJECT NO: 22A0006D

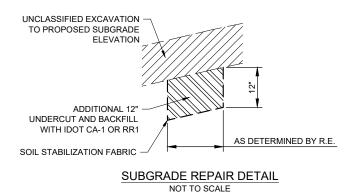
PROJECT NO: 22A0006D

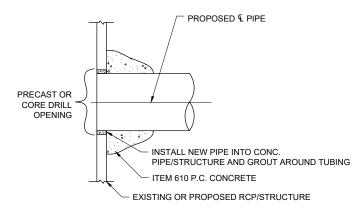
CAD FILE: C-121-CON.DWG

DESIGN BY: JRH 3/10/2023
DRAWN BY: JRH 3/17/2023
REVIEWED BY: BSS 4/21/2023

SHEET TITLE

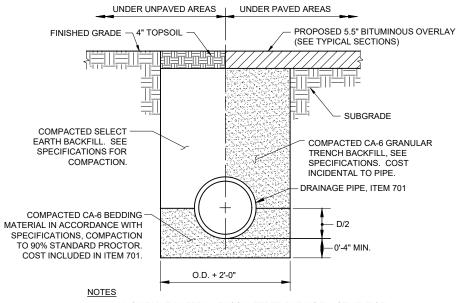
PROPOSED CONSTRUCTION PLAN





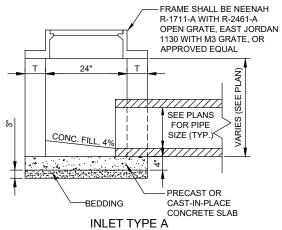
# CONCRETE COLLAR AND GROUT CONNECTION NOT TO SCALE

NOTE: CONNECTION IS INCIDENTAL TO PIPE.



- 1. UNSUITABLE MATERIAL ENCOUNTERED DURING PLACEMENT OF BEDDING SHALL BE REMOVED AND REPLACED.
- 2. WITHIN 3 FEET OF PAVED AREA, GRANULAR BACKFILL IS TO BE USED INSTEAD OF EARTH BACKFILL.
- AT CONTRACTOR'S OPTION IDOT CONTROLLED LOW STRENGTH MATERIAL WITH A HIGH EARLY STRENGTH, "FLASH FILL", MAY BE USED INSTEAD OF GRANULAR TRENCH BACKFILL UNDER PAVEMENTS.

PIPE TRENCH NOT TO SCALE



(IDOT STANDARD 602301) NOT TO SCALE

- SEE PROPOSED CONSTRUCTION PLAN SHEET 9 FOR LOCATION, SIZE AND NUMBER OF PIPE CONNECTIONS.
   INLETS TO BE PRECAST REINFORCED CONCRETE SECTIONS.
- (T = 3").

Hanson Professional Services Inc. 1525 S. 6th Street Springfield, IL 62703 phone: 217-788-2450 fax: 217-788-2503

Offices Nationwide www.hanson-inc.com

Professional Service Corporation #184-001084

Vandalia Park District 900 North Locust Street Vandalia, Illinois 62471



RECONSTRUCT AIRCRAFT T-HANGAR ACCESS PAVEMENTS

IDA No: VLA-5044

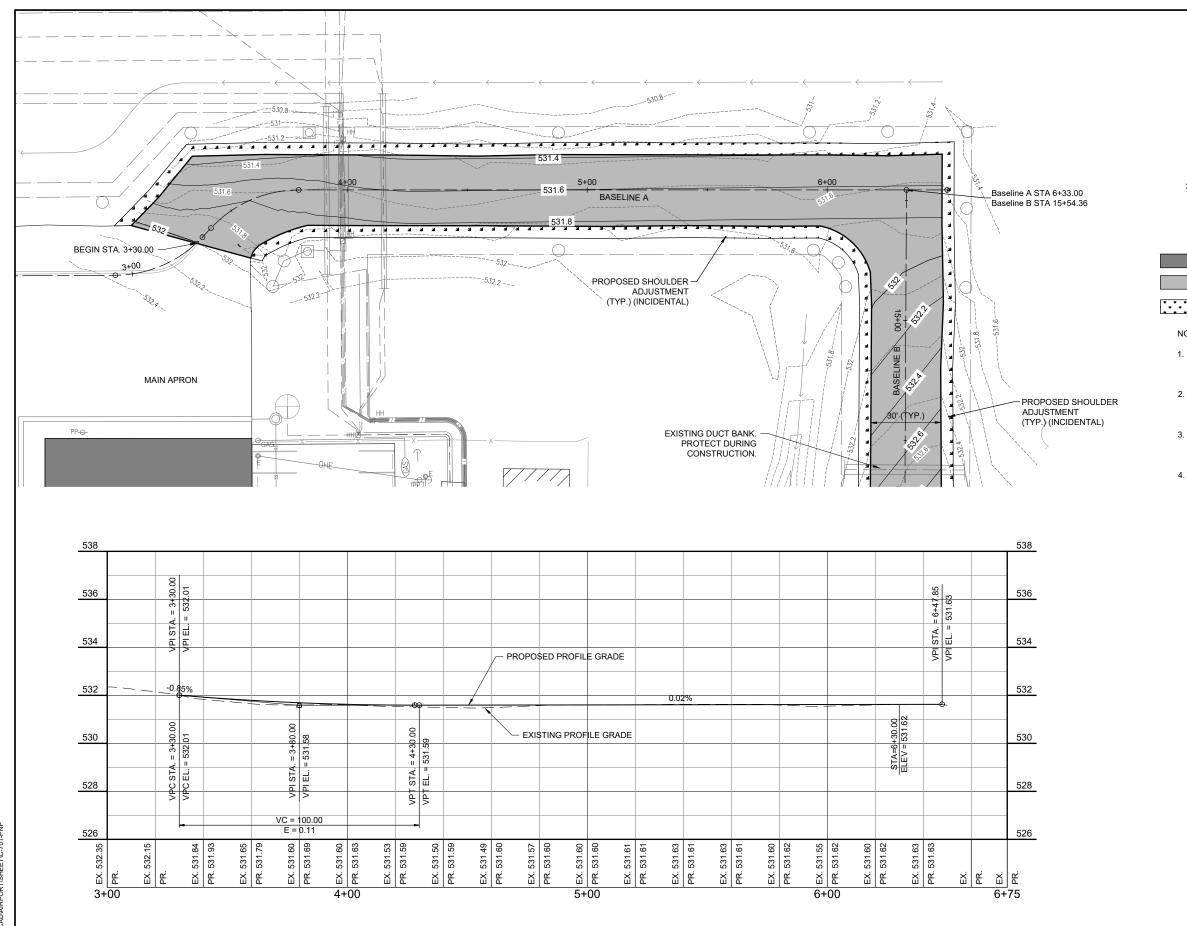
NO. DATE DESCRIT ISSUE: NOVEMBER 17, 2023 PROJECT NO: 22A0006D CAD FILE: C-501-TYP.DWG DESIGN BY: JRH 3/10/2023

SHEET TITLE

**PROPOSED** CONSTRUCTION **DETAILS** 

DRAWN BY: JRH 3/17/2023

REVIEWED BY: BSS 4/21/2023





Engineering | Flamming | Amed Services

Hanson Professional Services Inc. 1525 S. 6th Street Springfield, IL 62703 phone: 217-788-2450 fax: 217-788-2503

Offices Nationwide www.hanson-inc.com

Illinois Licensed Professional Service Corporation #184-001084

Vandalia Park District 900 North Locust Street Vandalia, Illinois 62471

LEGEND

EXISTING AIRPORT BUILDINGS

ADJUSTMENT/SEEDING/MULCHING

AREAS NOTED "SHOULDER ADJUSTMENT" SHALL RECEIVE SEEDING AND MULCHING

PROPOSED IMPROVEMENTS

PROPOSED SHOULDER

AFTER AREA HAS BEEN GRADED.

THE CONTRACTOR SHALL MAINTAIN

CONTRACTOR SHALL USE EXTREME

ANY AREAS DISTURBED BY THE CONTRACTOR OUTSIDE OF THE LIMITS

PER THE SPECIFICATIONS AS AN

INCIDENTAL COST.

CAUTION WHEN EXCAVATING AROUND EXISTING STORM SEWER.

SHOWN SHALL BE SEEDED AND MULCHED

PROPER SITE DRAINAGE CONDITIONS THROUGHOUT THE PROJECT.



DATE LICENSE SIGNED: 11/17/2023 EXPIRES: 11/30/2025 RECONSTRUCT

AIRCRAFT T-HANGAR ACCESS PAVEMENTS

IDA No: VLA-5044

NO. DATE DESCRIPTION
DES DWN REV

ISSUE: NOVEMBER 17, 2023
PROJECT NO: 22A0006D

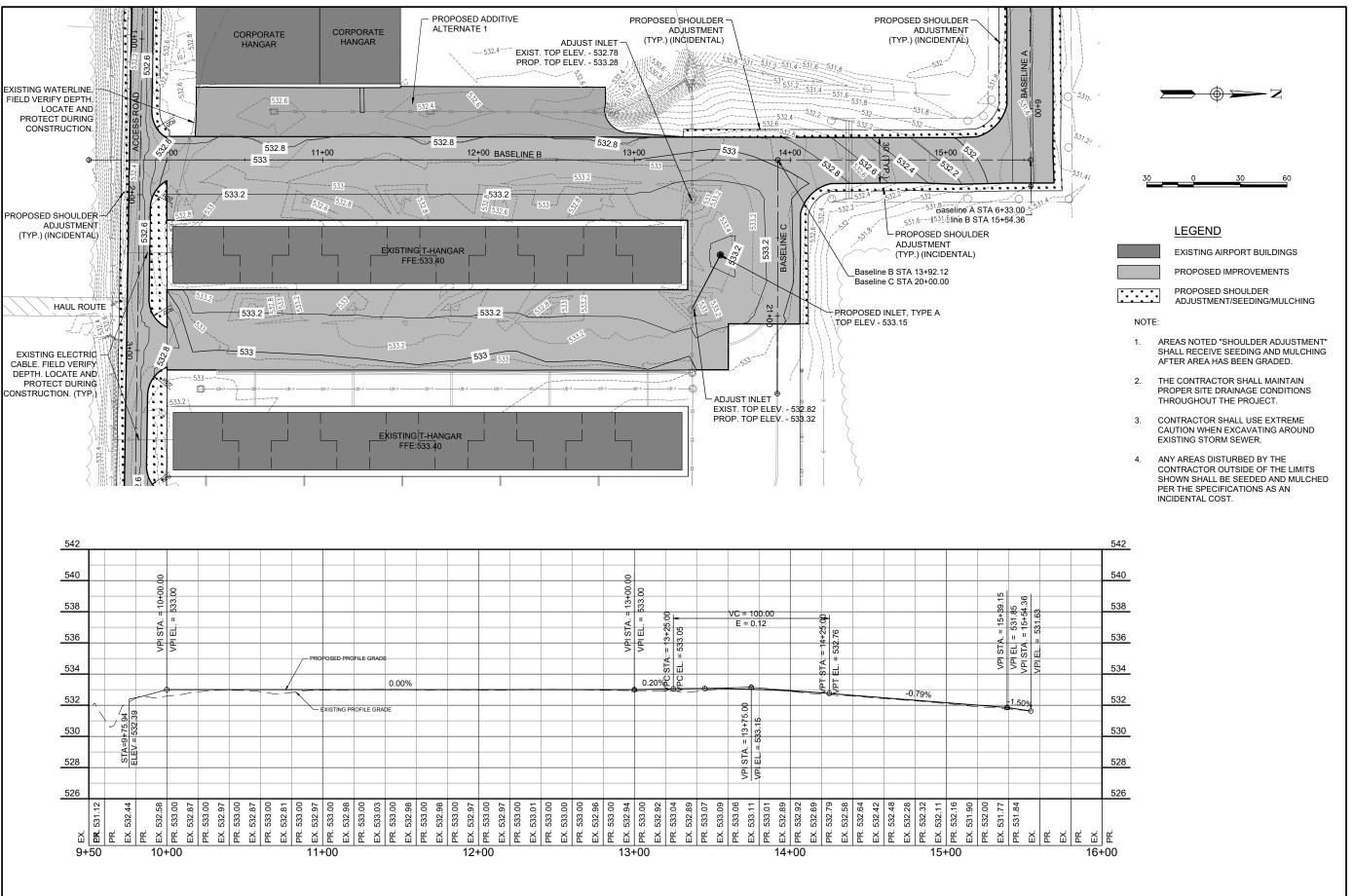
SHEET TITLE

CAD FILE: C-701-PNP.DWG

DESIGN BY: JRH 3/10/2023

DRAWN BY: JRH 3/17/2023 REVIEWED BY: BSS 4/21/2023

PROPOSED PLAN & PROFILE - BASELINE A



**CHANSON** 

Engineering | Planning | Allied Ser

Hanson Professional Services Inc. 1525 S. 6th Street Springfield, IL 62703 phone: 217-788-2450 fax: 217-788-2503

Offices Nationwide www.hanson-inc.com

Illinois Licensed Professional Service Corporation #184-001084

Vandalia Park District 900 North Locust Street Vandalia, Illinois 62471

JAYCEN R. JERNAMAN OF ILLINOS

DATE SIGNED: 11/17/2023 EXPIRES: 11/30/2025
RECONSTRUCT
AIRCRAFT T-HANGAR

IDA No: VLA-5044

ACCESS PAVEMENTS

NO. DATE DESCRIPTION
DES DWN REV
ISSUE: NOVEMBER 17, 2023
PROJECT NO: 2240006D

PROJECT NO: 22A0006D CAD FILE: C-701-PNP.DWG

CAD FILE: C-701-PNP.DWG

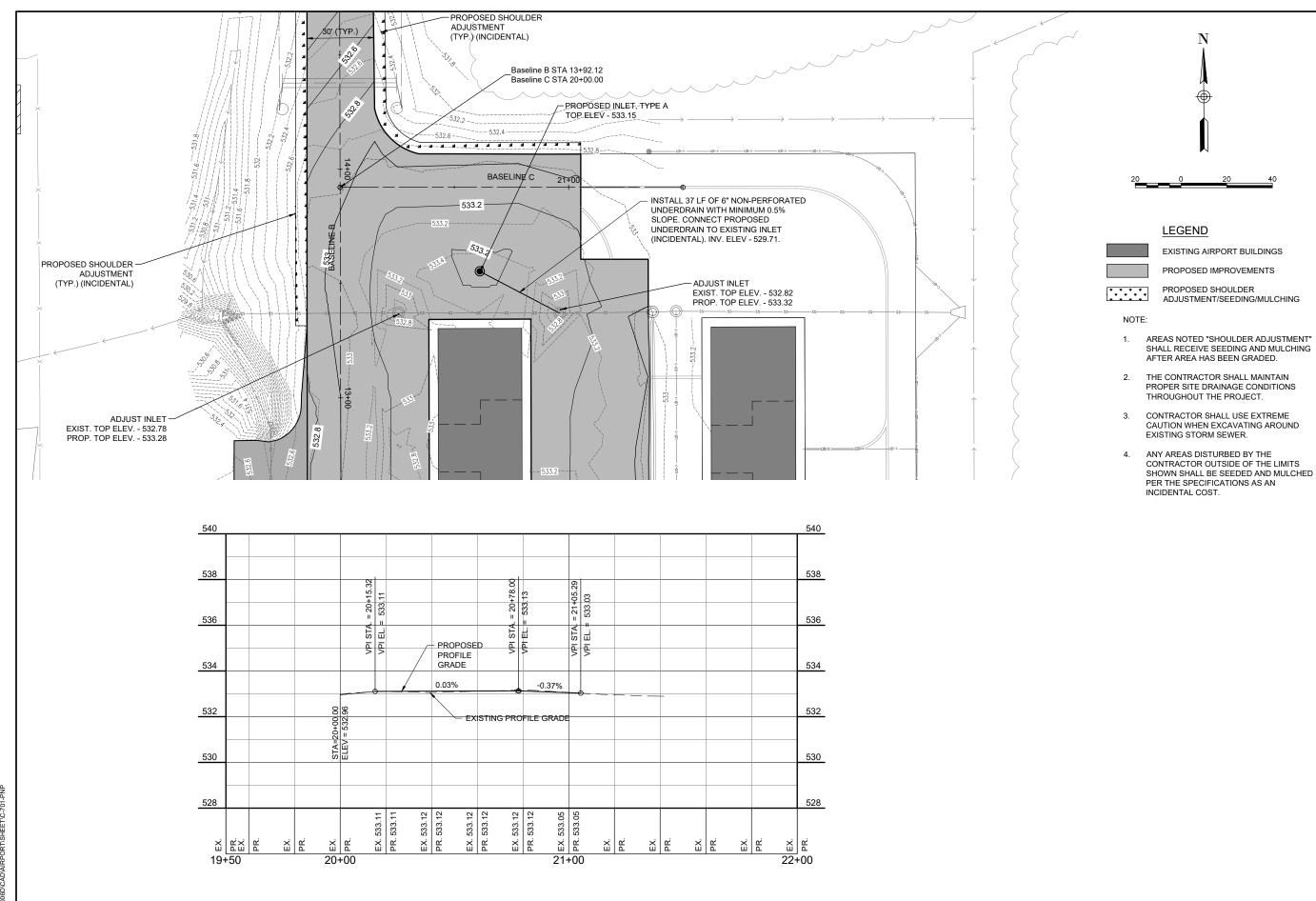
DESIGN BY: JRH 3/10/2023

DRAWN BY: JRH 3/17/2023

REVIEWED BY: BSS 4/21/2023

SHEET TITLE

PROPOSED PLAN & PROFILE - BASELINE B





Hanson Professional Services Inc. 1525 S. 6th Street Springfield, IL 62703 phone: 217-788-2450 fax: 217-788-2503

Offices Nationwide www.hanson-inc.com

Professional Service Corporation #184-001084

Vandalia Park District 900 North Locust Street Vandalia, Illinois 62471

ADJUSTMENT/SEEDING/MULCHING

JAYCEN R. **HERNDON** 062.069664

RECONSTRUCT AIRCRAFT T-HANGAR

IDA No: VLA-5044

ACCESS PAVEMENTS

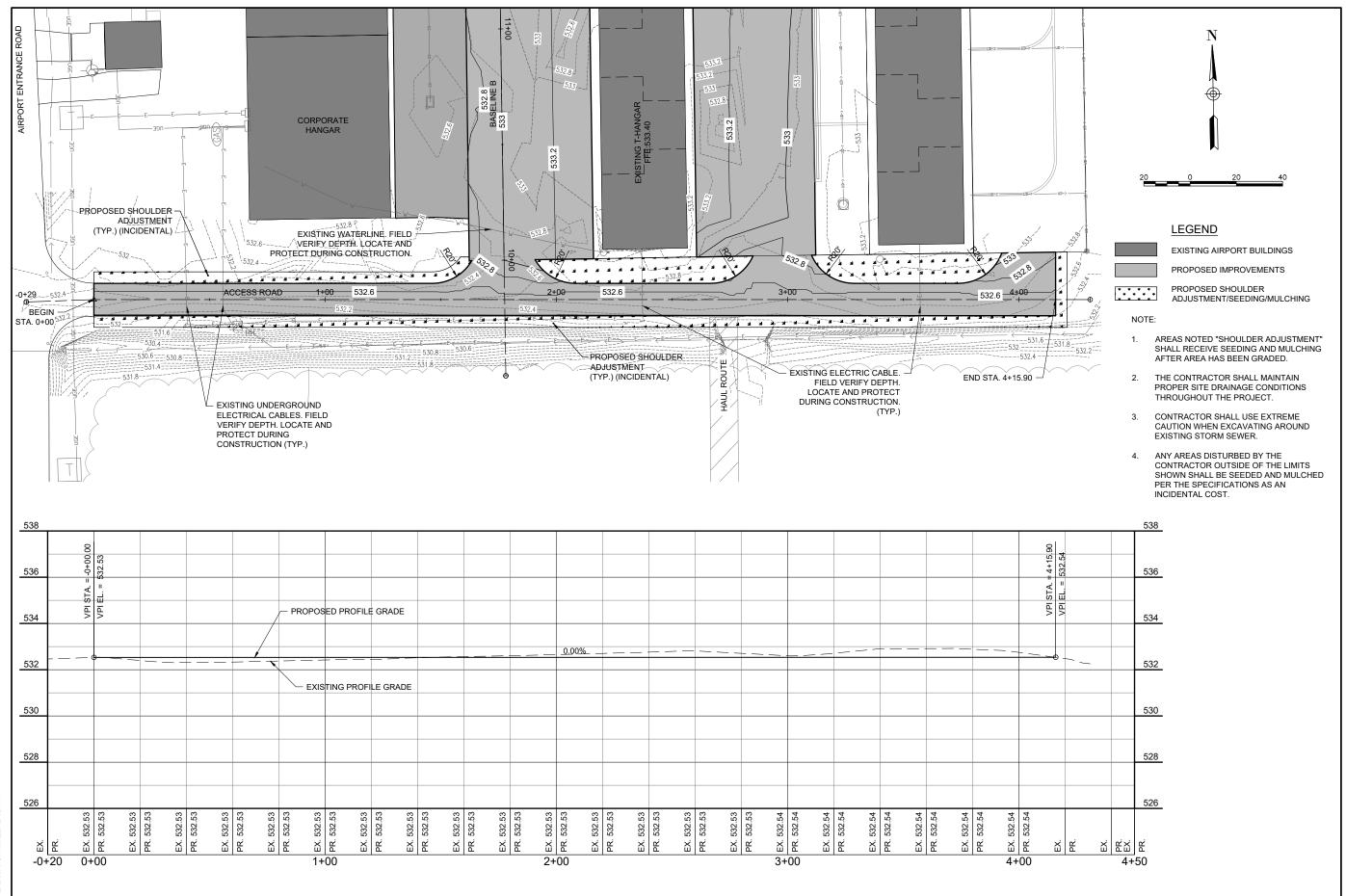
NO. DATE DESCRIPTION REV ISSUE: NOVEMBER 17, 2023

PROJECT NO: 22A0006D CAD FILE: C-701-PNP.DWG

DESIGN BY: JRH 3/10/2023 DRAWN BY: JRH 3/17/2023 REVIEWED BY: BSS 4/21/2023

SHEET TITLE

PROPOSED PLAN & PROFILE - BASELINE



Hanson Professional Services Inc. 1525 S. 6th Street Springfield, IL 62703 phone: 217-788-2450 fax: 217-788-2503

Offices Nationwide www.hanson-inc.com

Professional Service Corporation #184-001084

Vandalia Park District 900 North Locust Street Vandalia, Illinois 62471



RECONSTRUCT AIRCRAFT T-HANGAR

IDA No: VLA-5044

ACCESS PAVEMENTS

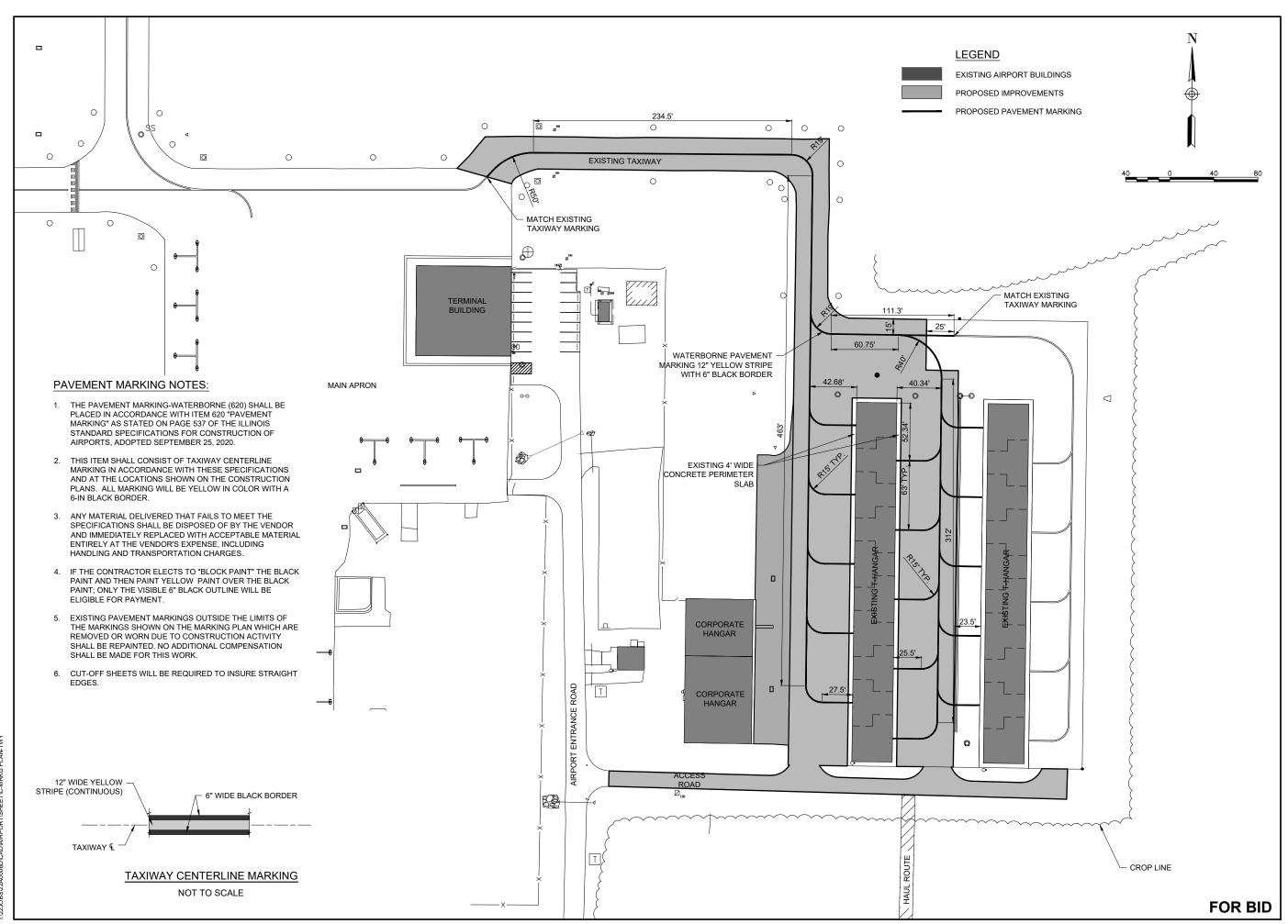
NO. DATE DESCRIPTION OF THE PROPERTY OF THE PR ISSUE: NOVEMBER 17, 2023 PROJECT NO: 22A0006D

CAD FILE: C-701-PNP.DWG

DESIGN BY: JRH 3/10/2023 DRAWN BY: JRH 3/17/2023 REVIEWED BY: BSS 4/21/2023

SHEET TITLE

PROPOSED PLAN & PROFILE - ACCESS ROAD






Engineering | Planning | Allied Servic

Hanson Professional Services Inc. 1525 S. 6th Street Springfield, IL 62703 phone: 217-788-2450 fax: 217-788-2503

Offices Nationwide www.hanson-inc.com

Illinois Licensed Professional Service Corporation #184-001084

Vandalia Park District 900 North Locust Street Vandalia, Illinois 62471



DATE LICENSE SIGNED: 11/17/2023 EXPIRES: 11/30/20

RECONSTRUCT
AIRCRAFT T-HANGAR
ACCESS PAVEMENTS

IDA No: VLA-5044

NO. DATE DESCRIPTION
DES DWN REV
ISSUE: NOVEMBER 17, 2023
PROJECT NO: 22A0006D

CAD FILE: C-MRKG PLAN-TWY.DWG
DESIGN BY: JRH 3/10/2023
DRAWN BY: JRH 3/17/2023

DRAWN BY: JRH 3/17/2023 REVIEWED BY: BSS 4/21/2023

SHEET TITLE

PROPOSED MARKING PLAN