03-04-2016 LETTING ITEM 015

STATE OF ILLINOIS

DEPARTMENT OF TRANSPORTATION

DIVISION OF HIGHWAYS

FOR INDEX OF SHEETS, SEE SHEET NO. 2

0

0

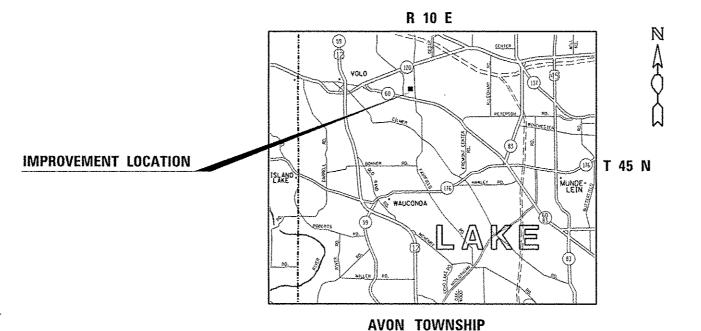
 \circ

PROPOSED HIGHWAY PLANS

ROUTE: FAP 333: IL ROUTE 53
AT OLD CURRAN ROAD
SECTION 2015-065 DM
BUILDING DEMOLITION
LAKE COUNTY

C-91-031-16

THE IMPROVEMENT IS LOCATED IN THE VILLAGE OF ROUND LAKE



FULL SIZE PLANS HAVE BEEN PREPARED USING STANDARD ENGINEERING SCALES. REDUCED SIZED PLANS WILL NOT CONFORM TO STANDARD SCALES. IN MAKING MEASUREMENTS

J.U.L.I.E.
JOINT UTILITY LOCATION INFORMATION FOR EXCAVATION
1-800-892-0123
OR 811

ON REDUCED PLANS, THE ABOVE SCALES MAY BE USED.

PROJECT ENGINEER: KARI SMITH (847) 705–4437 PROJECT MANAGER: KEN ENG (847) 705–4247


CONTRACT NO. 62B42

LOCATION

FOR LOCATION MAP DETAILS, SEE SHEET NO.2

D-91-031-16





PRINTED BY THE AUTHORITY OF THE STATE OF ILLINOIS

INDEX OF SHEETS

SHEET NO. DESCRIPTION

- TITLE SHEET
- INDEX OF SHEETS, STATE STANDARDS, AND GENERAL NOTES
- SUMMARY OF QUANTITIES
- BUILDING DEMOLITION PLAN
- LANDSCAPING AND EROSION CONTROL PLAN
- 6 LANDSCAPING GENERAL NOTES AND SCHEDULE OF QUANTITIES
- PLAT OF HIGHWAYS (FOR INFORMATION ONLY)
- TRAFFIC CONTROL AND PROTECTION FOR SIDE ROADS, INTERSECTIONS, AND DRIVEWAYS (TC-10)

HIGHWAY STANDARDS

STANDARD NO.	DESCRIPTION
000001-06	STANDARD SYMBOLS, ABBREVIATIONS AND PATTERNS
280001-07	TEMPORARY EROSION CONTROL SYSTEMS
701001-02	OFF-ROAD OPERATIONS, 2L, 2W, MORE THAN 15' (4.5 M) AWAY
701006-05	OFF-ROAD OPERATIONS, 2L, 2W, 15' (4.5 M) TO 24" (600 MM) FROM PAVEMENT EDGE
701901-04	TRAFFIC CONTROL DEVICES

Jehovan's Witnesses RALI Equipment & M W Providence Lift Amberz O Waterbury Dr. W Aldridge 131 PROPERTY LOCATION Caybreak Lo

GENERAL NOTES

BEFORE STARTING ANY EXCAVATION, THE CONTRACTOR SHALL CALL "J.U.L.I.E." AT (800) 892-0123 OR 811 FOR FIELD LOCATIONS OF BURIED ELECTRIC, TELEPHONE AND GAS UTILITIES. 48 HOUR NOTIFICATION IS REQUIRED.

THE CONTRACTOR AND THE RESIDENT ENGINEER SHALL CONTACT MIKE CULLIAN OR CHRIS MUELLER AT (847) 705-4294 FROM THE BUREAU OF LAND AQUISITION PRIOR TO CONSTRUCTION ACTIVITIES.

THE CONTRACTOR SHALL COORDINATE CONSTRUCTION ACTIVITIES WITH UTILITY COMPANIES. VILLAGE OF ROUND LAKE, IL.

THE CONTRACTOR WILL NOT BE ALLOWED TO SET UP A YARD OR FIELD OFFICE ON STATE PROPERTY WITHOUT WRITTEN PERMISSION FROM THE DEPARTMENT.

IT SHALL BE THE CONTRACTOR'S RESPONSIBILITY TO VERIFY ALL DIMENSIONS AND CONDITIONS EXISTING IN THE FIELD PRIOR TO CONSTRUCTION AND ORDERING OF MATERIALS.

THE CONTRACTOR IS RESPONSIBLE FOR OBTAINING A DEMOLITION PERMIT FROM THE VILLAGE OR CITY WHERE THE DEMOLITION WILL TAKE PLACE.

THE CONTRACTOR MUST CONTACT THE APPROPRIATE VILLAGE OR CITY FOR CORRESPONDING UTILITY DISCONNECTION REQUIREMENTS.

BACKFILL USED FOR ANY HOLES, SUCH AS BASEMENTS, SHALL BE FILLED WITH SUITABLE GRAVEL MATERIAL AND SHALL BE INCLUDED IN THE UNIT PRICE FOR BUILDING REMOVAL.

ALL TRAFFIC CONTROL SHALL BE INCLUDED IN THE UNIT PRICE FOR BUILDING REMOVAL AND DEBRIS REMOVAL.

DUST CONTROL FOR EACH SITE SHALL BE IN ACCORDANCE TO ARTICLE 107.36 OF THE STANDARD SPECIFICATIONS FOR ROAD AND BRIDGE CONSTRUCTION, AND SHALL BE INCLUDED IN THE UNIT PRICE FOR BUILDING REMOVAL.

ALL PERMIT FEES FOR THE DISCONNECTION OF UTILITIES SHALL BE INCLUDED IN THE UNIT PRICE FOR BUILDING REMOVAL.

LOCATION

ADDRESS: 32324 WILDSPRING RD., ROUND LAKE, IL 60073 (FORMERLY LISTED AS 32324 OLD CURRAN ROAD)

LOCATION MAP

1	FILE NAME :	USER NAME : Josephm	DESIGNED -	REVISED - ·	_
	pws//iL064E8I0INTEG.;Ilizosa.gov;PWI00T\Do	COID/etaecia71 Touristalesculla 1001/etaenum	ngb.nolq-she-@llCBIO/npsepOots@DBIORG1	REVISED -	
		PLOT SCALE * 100.0000 1/ 35.	CHECKED -	REVISED -	
1		PLOT DATE + 12/18/2015	DATE -	REVISED -	

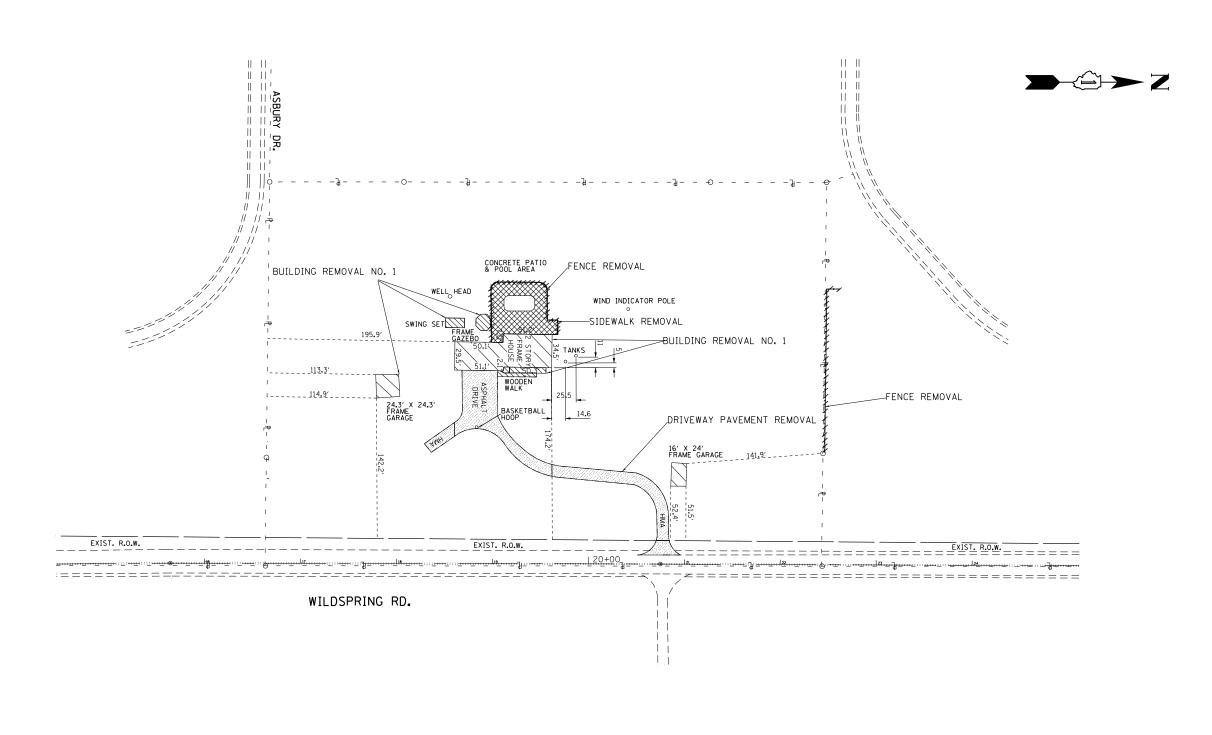
STATE OF ILLINOIS **DEPARTMENT OF TRANSPORTATION**

-	BUILDING DEMOLITION		F.A.P RTE.	SECTION	COUNTY	TOTAL	SHEET
l	INDEX SHEETS, STATE STANDARDS, AND GENER	AL NOTES	333	2015-065-DM	LAKE	8	2
ŀ					CONTRAC1	NO. (62842
1	SCALE: NONE SHEET NO. 1 OF 1 SHEETS STA. TO	STA.	1	HI INOIS FED A	ID PROJECT		

	SUMMARY OF QUANTITIES	· · · · · · · · · · · · · · · · · · ·	URBAN	<u></u>	(CONSTRUCT	ION TYPE	CODE			SUMMARY OF QUANTITIES			<u> </u>	C	ONSTRUCT	ON TYPE	CODE	
			TOTAL	100%	+==+==+==+		***		-				TOTAL	100%					
CODE NO	ITEM	UNIT	QUANTITIES	100% STATE 0044	er en	**************************************	era de un de terramentamente	remande a company of the company of		CODE NO	ITEM	UNIT	QUANTITIES	100% STATE 0044	•				
21101615	TOPSOIL FURNISH AND PLACE, 4"	so yo	1620	1620	The second secon			enthress control spranters							***************************************				***************************************
								-	- Arritmentenment			44444			*				***************************************
25000200	SEEDING. CLASS 2	ACRE	0.4	0.4															
							***	Web West discountry for				of the state of th	durber barrier					arrivement of reverse	
25000400	NITROGEN FERTILIZER NUTRIENT	POUND	36	36			in-the age of the state of the												
25000600	POTASSIUM FERTILIZER NUTRIENT	POUND	36	36		desire desirements and the second sec			***************************************			Madel des Britanis de Parentes							
												And a second sec	<u> </u>						
25100105	MULCH, METHOD 1	ACRE	0.4	0.4			THE REAL PROPERTY OF THE PROPE	WE THE THE THE THE THE THE THE THE THE TH				·							
															·····				
28000400	PERIMETER EROSION BARRIER	FOOT	1903	1903	THE REPORT OF THE PARTY OF THE									And the second s					
44000200	ORIVEWAY PAVEMENT REMOVAL	SO YD	667	667				The second secon				***							
										14 14 14 14 14 14 14 14 14 14 14 14 14 1									
44000600	SIDEWALK REMOVAL	SO FT	2920	2920		1				direction of the state of the s			4 mm	Anna Anna Anna Anna Anna Anna Anna Anna				***************************************	
						And the second s													······································
67000400	ENGINEER'S FIELD OFFICE. TYPE A	CAL MO	6	6															
		1	review and the second			Anti-depth was the same of the							THE PARTY OF THE P		ALL BUILDING AND THE PARTY AND				
67100100	MOBILIZATION	LSUM	1	l															
67201000	SEALING ABANDONED WATER WELLS	EACH	1 -	1						32 p. 2 p.				THE PROPERTY OF THE PROPERTY O					
								<u></u>		1									
Z0007601	BUILDING REMOVAL NO. 1	LSUM	*	l							·								
7,7,7,1																	TO ANGELOW AND ANG		
Z0015500	DEBRIS REMOVAL	LSUM	1												A state of the sta		444		
70022800	SCACE DEMONAL	5007	741	71:			and the state of t	and the second s											
20022800	FENCE REMOVAL	FOOT	341	341				A CALLEGE AND A											
Z0049901	REMOVAL AND DISPOSAL OF NON-FRIABLE	LSUM	1	1			-	L L L L L L L L L L L L L L L L L L L											
	ASBESTOS, BUILDING NO. 1							A second											-
	* SPECIALTY ITEM		The state of the s					-											
FILE NAME :		DESIGNED -		REVISED REVISED				۰	TATE OF	II I IMOIS	BU	ILDING DEMOLIT	ION	·	F.A.P. RTE.	SECT		COUNTY SH	OTAL SHEET HEETS NO. 8 3
and a contract of the	PLOT SCALE + 100,0000 1/ In.	CHECKED -		REVISED	-		ı			TRANSPORTATION	A110.0	MARY OF QUAN			333	2015-0	SS-DM	LAKE CONTRACT NO	8 3
		DATE -	***************************************	REVISED			······································				SCALE: SHEET NO.	OF SHEETS STA.	T	STA.	FED. RC	AD DIST. NO. 1	ILLINOIS FEO. AID	PROJECT N	v. 62542

,

15



<u>LEGEND</u>

BUILDING REMOVAL

+++++ FENCE REMOVAL

DRIVEWAY PAVEMENT REMOVAL

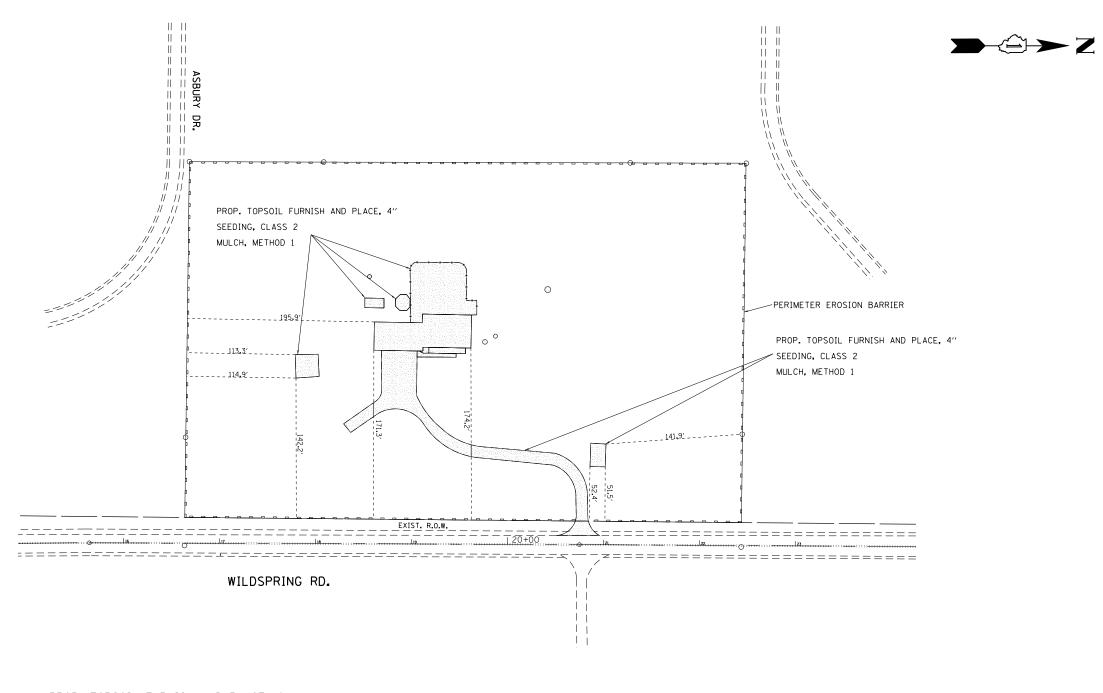
SIDEWALK REMOVAL

NOTES

1.THE REMOVAL AND DISPOSAL OF ALL DEBRIS AND / OR OBJECTS, INCLUDING BASKETABALL HOOP, CAR TIRES, OVER-THE-AIR ANTENNAS, FLAG POLES, FLOWER POTS, CONCRETE BLOCKS AND ANY OTHER STRUCTURES AND ITS FOUNDATIONS THAT ARE NOT PART OF THE BUILDING REMOVAL WITHIN THE CONSTRUCTION LIMITS SHALL BE INCLUDED IN THE UNIT PRICE FOR DEBRIS REMOVAL.

2.THE CONTRACTOR'S VEHICLES, EQUIPMENT, AND OPERATIONS MAY NOT ENCROACH UPON WILDSPRING RD. TRAVELED WAY AT ANY TIME.

FILE NAME =	USER NAME = Josephm	DESIGNED -	REVISED			BUILDING DEMO	NITION	DI AN	F.A.P RTE.	SECTION	COUNTY	TOTAL SHEETS	SHEET NO.
pw:\\ILØ84EBIDINTEG.:111:no1s.gov:PWIDOT\D	.084EBIDINTEG.illinois.gov:PWIDOT\Documents\IDOT Offices\District 1\Projects\D103116R排版to\Design\D103116-sht-p			STATE OF ILLINOIS					333	2015-065-DM	LAKE	8	4
	PLOT SCALE = 100.0000 '/ in.	CHECKED -	REVISED -	DEPARTMENT OF TRANSPORTATION	32324 WILDSPRING RD., ROUND LAKE, IL 60073				CONTRACT	NO. 6	2B42		
	PLOT DATE = 12/18/2015	DATE -	REVISED -		SCALE: NONE	SHEET NO. 1 OF 1 SHEETS	STA.	TO STA.		ILLINOIS FED.	AID PROJECT		



LEGEND



-PROP. TOPSOIL FURNISH AND PLACE, 4"

-SEEDING, CLASS 2

-MULCH, METHOD 1

Г	ILE NAME =	USER NAME = josephm	DESIGNED -	REVISED			BUILDING DEM	OLITION		F.A.P RTF	SECTION	COUNTY	TOTAL SHEET
	ow:\\IL084EBIDINTEG.:111:no:s.gov:PWIDOT\Do	cuments\IDOT Offices\District 1\Projects\D103	11 6RAWN ata\Design\D103116-sht-plan.dgn	REVISED -	STATE OF ILLINOIS	LANDSCAPING AND EROSION CONTROL PLAN		ONTROL DLAN	333	2015-065-DM	LAKE	8 5	
		PLOT SCALE = 100.00000 '/ in.	CHECKED -	REVISED -	DEPARTMENT OF TRANSPORTATION					CONTRACT	T NO. 62B42		
		PLOT DATE = 12/18/2015	DATE -	REVISED -		SCALE: NONE	SHEET NO. 1 OF 1 SHEETS	STA.	TO STA.		ILLINOIS FED. AI	D PROJECT	

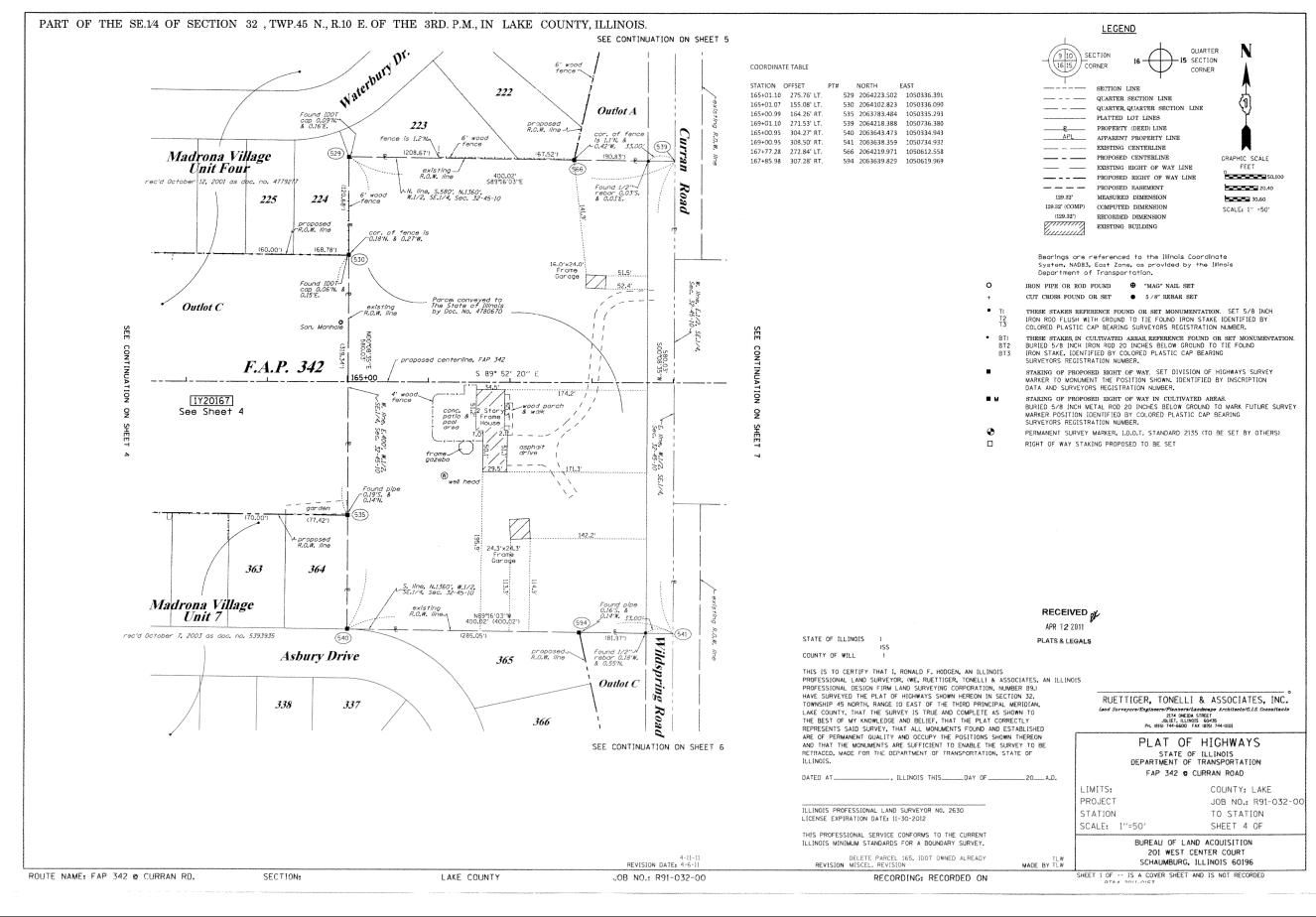
LANDSCAPING AND EROSION CONTROL SCHEDULE OF QUANTITIES

LOCATION	TOPSOIL FURNISH & PLACE, 4" (SQYD)	SEEDING, CLASS 2 (ACRE)	MULCH, METHOD 1 (ACRE)	PERIMETER EROSION BARRIER (LF)
32324 WILDSPRING RD. ROUND LAKE, IL 60073	1612	0.4	0.4	1903
TOTAL	1612	0.4	0.4	1903

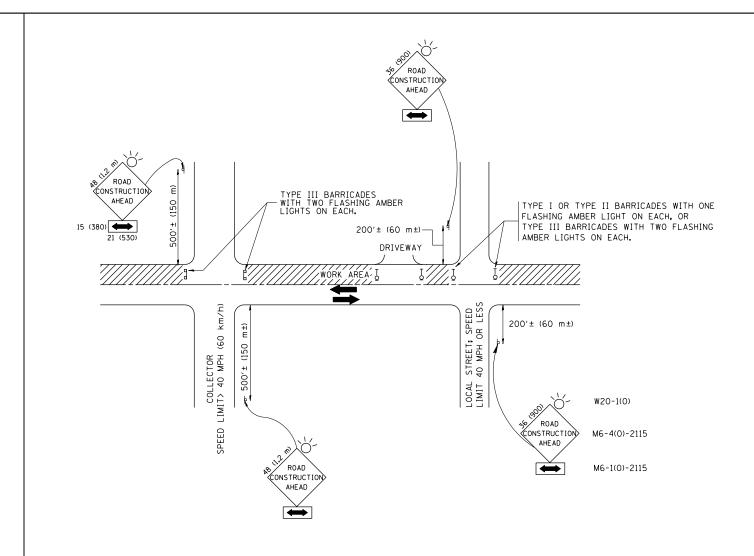
EROSION CONTROL GENERAL NOTES

- 1. ALL EROSION CONTROL MEASURES SHALL BE IN ACCORDANCE WITH THE PROCEDURES AND STANDARDS FOR URBAN SOIL EROSION AND SEDIMENTATION CONTROL MANUAL.
- 2. SOIL DISTURBANCE SHALL BE CONDUCTED IN SUCH A MANNER AS TO MINIMIZE EROSION. SOIL STABILIZATION MEASURES SHALL CONSIDER THE TIME OF YEAR, SITE CONDITIONS, AND THE USE OF TEMPORARY OR PERMANENT MEASURES.
- 3. SOIL EROSION AND SEDIMENTATION CONTROL FEATURES SHALL BE CONSTRUCTED PRIOR TO THE COMMENCEMENT OF UPLAND DISTURBANCE.
- 4. TEMPORARY SOIL STABILIZATION SHALL BE APPLIED TO DISTURBED AREAS WITHIN 14 CALENDAR DAYS OF THE END OF THE ACTIVE HYDRAULIC DISTURBANCE. PERMANENT STABILIZATION SHALL BE DONE WITHIN 14 DAYS AFTER COMPLETION OF THE FINAL GRADING OF THE SOIL.
- 5. ALL TEMPORARY EROSION AND SEDIMENT CONTROL MEASURES SHALL BE REMOVED WITHIN 30 DAYS AFTER FINAL SITE STABILIZATION IS ACHIEVED OR AFTER TEMPORARY MEASURES ARE NO LONGER NEEDED. TRAPPED SEDIMENT AND OTHER DISTURBED SOIL AREAS SHALL BE PERMANENTLY STABILIZED.
- 6. ALL TEMPORARY AND PERMANENT EROSION CONTROL MEASURES MUST BE MAINTAINED AND REPAIRED AS NEEDED. THE GENERAL CONTRACTOR WILL BE RESPONSIBLE FOR INSPECTION AND REPAIR DURING CONSTRUCTION. THE OWNER WILL BE RESPONSIBLE IF EROSION CONTROL IS REQUIRED AFTER THE CONTRACTOR HAS COMPLETED THE PROJECT.
- 7. THE EROSION CONTROL MEASURES INDICATED ON THE PLANS ARE THE MINIMUM REQUIREMENTS. ADDITIONAL MEASURES MAY BE REQUIRED, AS DIRECTED BY THE ENGINEER OR GOVERNING AGENCY.

ı	FILE NAME =	USER NAME = josephm	DESIGNED -	REVISED		BUILDING DEMOLITION GENERAL NOTES AND SCHEDULE OF QUANTITIES		F.A.P RTF	SECTION	COUNTY	TOTAL SHEET		
-	pw:\\IL084EBIDINTEG.:llinois.gov:PWIDOT\Do	numents\IDOT Offices\District 1\Projects\D10	311 6RXWN ata\Design\D103116-sht-plan.dgn	REVISED -	STATE OF ILLINOIS						2015-065-DM	LAKE	8 6
ı		PLOT SCALE = 100.0000 '/ in.	CHECKED -	REVISED -	DEPARTMENT OF TRANSPORTATION					CONTRACT	NO. 62B42		
l		PLOT DATE = 12/18/2015	DATE -	REVISED -		SCALE: NONE	SHEET NO. 1 OF 1 SHEETS	STA.	TO STA.		ILLINOIS FED. A	AID PROJECT	



Г	ILE NAME =	USER NAME = josephm	DESIGNED -	REVISED			BUILDING DEI	MOLITION		F.A.P	SECTION	COUNTY	TOTAL	L SHEET
	w:\\IL084EBIDINTEG.:1ll:no:s.gov:PWIDOT\Do	cuments\IDOT Offices\District 1\Projects\D103	11 67RAWMN ata\Design\D103116-sht-plan.dgn	REVISED -	STATE OF ILLINOIS	PLAT OF HIGHWAYS			333	2015-065-DM	LAKE	8	7	
		PLOT SCALE = 100.0000 '/ 10.	CHECKED -	REVISED -	DEPARTMENT OF TRANSPORTATION						CONTRACT	T NO.	62B42	
		PLOT DATE = 12/18/2015	DATE -	REVISED -		SCALE: NONE	SHEET NO. 1 OF 1 SHEETS	STA.	TO STA.		ILLINOIS FED.	AID PROJECT		
_				•	•	•	•			•				



TRAFFIC CONTROL AND PROTECTION FOR SIDE ROADS, INTERSECTIONS, AND DRIVEWAYS

NOTES:

- A. FOR NO LANE RESTRICTION ON THE SIDE ROAD OR DRIVEWAYS
- 1. SIDE ROAD WITH A SPEED LIMIT OF 40 MPH (60 km/h) OR LESS AS SHOWN ON THE DRAWING AND AS DIRECTED BY THE ENGINEER:
- a) one road construction ahead sign 36 x 36 (900x900) With a flasher AND FLAG MOUNTED ON IT APPROXIMATELY 200' (60 m) IN ADVANCE OF THE MAIN ROUTE.
- b) THE CLOSED PORTION OF THE MAIN ROUTE SHALL BE PROTECTED BY BLOCKING WITH TYPE I, TYPE II OR TYPE III BARRICADES, 1/3 OF THE CROSS SECTION OF THE CLOSED PORTION.
- 2. SIDE ROAD WITH A SPEED LIMIT GREATER THAN 40 MPH (60 km/h) AS SHOWN ON THE DRAWING AND AS DIRECTED BY THE ENGINEER:
- a) ONE road construction ahead SIGN 48 \times 48 (1.2 m \times 1.2 m) WITH A FLASHER MOUNTED ON IT APPROXIMATELY 500' (150 m) IN ADVANCE OF THE MAIN ROLLTE.
- b) THE CLOSED PORTION OF THE MAIN ROUTE SHALL BE PROTECTED BY BLOCKING WITH TYPE III BARRICADES, 1/2 OF THE CROSS SECTION OF THE CLOSED PORTION.
- 3. WHEN THE SIDE ROAD LIES BETWEEN THE BEGINNING OF THE MAINLINE SIGNING AND THE WORK ZONE, A SINGLE HEADED ARROW (M6-1) SHALL BE USED IN LIEU OF THE DOUBLE HEADED ARROW (M6-4).

SCALE: NONE

B. FOR A LANE CLOSURE ON A SIDE ROAD OR DRIVEWAY:

USE APPLICABLE PORTIONS OF THE TYPICAL APPLICATION OF TRAFFIC CONTROL DEVICES (STD. 701501, STD. 701606 OR THE APPROPRIATE STANDARD). THE SPACING OF SIGNS AND BARRICADES SHALL BE ADJUSTED FOR FIELD CONDITIONS AS DIRECTED BY THE ENGINEER. THE DIRECTIONAL ARROW SHALL BE COVERED OR REMOVED WHEN NO LONGER CONSISTENT WITH THE SIDE ROAD LANE CLOSURE.

- C. ADVANCE WARNING SIGNS ARE TO BE OMITTED ON DRIVEWAY UNLESS OTHERWISE NOTED.
- D. THE TRAFFIC CONTROL AND PROTECTION FOR SIDE ROADS, INTERSECTIONS, AND DRIVEWAYS SHALL BE INCIDENTAL TO THE COST OF SPECIFIED TRAFFIC CONTROL STANDARDS OR ITEMS.

All dimensions are in millimeters (inches) unless otherwise shown.

FILE NAME =	USER NAME = josephm	DESIGNED - LHA	REVISED	- J. OBERLE 10-18-95
pw:\\IL084EBIDINTEG.:ll:no:s.gov:PWIDOT\Do	cuments\IDOT Offices\District 1\Projects\D103	11 日RAWN ata\Design\DistStd.dgn	REVISED	- A. HOUSEH 03-06-96
	PLOT SCALE = 100.0000 '/ in.	CHECKED -	REVISED	- A. HOUSEH 10-15-96
	PLOT DATE = 12/18/2015	DATE - 06-89	REVISED	-T. RAMMACHER 01-06-00

STATE	E OF	FILLINOIS
DEPARTMENT	0F	TRANSPORTATION

TRAFFIC CONTR	OL AND P	ROTECTI		F.A.P RTE.	SECTION	COUNTY	TOTAL SHEETS	SHEET NO.			
SIDE ROADS, INTER	SCECTIONS	AND D	BINEWAYS	333	2015-065DM	LAKE	8	8			
 SIDE NUADS, INTER	1320110113	, AND L	THIVLYVAIS	TC-10 CONTRACT NO.							
SHEET NO. 1 OF 1	SHEETS	STA.	TO STA.	FED. RO	DAD DIST. NO. 1 ILLINOIS FED. A	D PROJECT					