

F.A.I. RTE.	SECTION	COUNTY	TOTAL SHEETS	SHEET NO.
90	1213 B-1	COOK	94	1

FED. ROAD DIST. NO. 1 ILLINOIS FED. AID PROJECT
CONTRACT NO. 60640
 94-3-91

FOR INDEX OF SHEETS, SEE SHEET NO. 2

STATE OF ILLINOIS
 DEPARTMENT OF TRANSPORTATION
 DIVISION OF HIGHWAYS

**PROPOSED
 HIGHWAY PLANS**

F.A.I. 90 (KENNEDY EXPRESSWAY) AT CENTRAL AVENUE

SECTION: 1213 B-1

BRIDGE DECK REPLACEMENT

PROJECT: *ESP-090-4(118)050*

C-91-300-98

COOK COUNTY

PROJECT LOCATED WITHIN
 THE CITY OF CHICAGO

DESIGN DESIGNATION


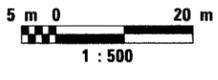
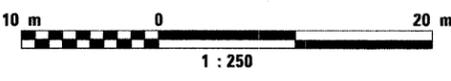
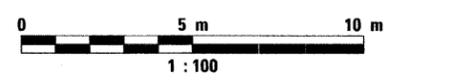
CENTRAL AVENUE : 2,775 (10) MINOR ARTERIAL (PCC-20)

TRAFFIC DATA

CENTRAL AVENUE : 22,200 (1994) ADT
 23,900 (2010) ADT

POSTED SPEED LIMIT : 48 K.P.H. (30 M.P.H.)
 (CENTRAL AVENUE)

METRIC RATIOS



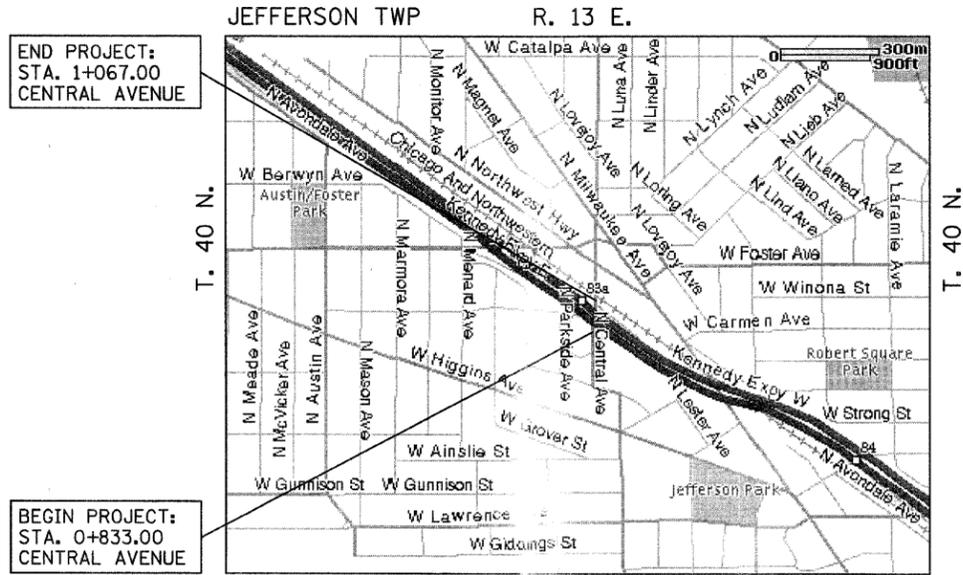
FULL SIZE PLANS HAVE BEEN PREPARED USING STANDARD ENGINEERING SCALES. REDUCED SIZED PLANS WILL NOT CONFORM TO STANDARD SCALES. IN MAKING MEASUREMENTS ON REDUCED PLANS, THE ABOVE SCALES MAY BE USED.

C.U.A.N.
 CHICAGO UTILITY ALERT NETWORK
 1-312-744-7000

CONTRACT NO. 60640



LOCATION OF SECTION INDICATED THUS: - [Red Box] -



END PROJECT:
 STA. 1+067.00
 CENTRAL AVENUE

BEGIN PROJECT:
 STA. 0+833.00
 CENTRAL AVENUE



S.N. 016-0659
 EXISTING THREE SPAN CONTINUOUS
 WIDE FLANGE STEEL BEAM STRUCTURE
 CARRYING CENTRAL AVE. OVER I-90.

THE PROJECT CONSISTS OF THE
 REPLACEMENT OF THE CENTRAL
 AVENUE BRIDGE DECK OVER I-90 AND
 THE REHABILITATION OF CENTRAL
 AVENUE FROM STA. 0+833.00 TO
 STA. 1+067.00. PROPOSED ROADWAY
 LIGHTING AND UNDERPASS LIGHTING
 WILL ALSO BE REPLACED.



Bhadrish N. Shah Jan. 08, 2003
BHADRESH N. SHAH DATE
 EXPIRES : 11/30/2010
 SHEETS 48-76



Birinder S. Sachdeva Jan. 8, 2003
BIRINDER S. SACHDEVA DATE
 EXPIRES : 11/30/2009
 SHEETS 1-38 AND
 SHEETS 77-94

STATE OF ILLINOIS
 DEPARTMENT OF TRANSPORTATION
 DIVISION OF HIGHWAYS

SUBMITTED *JANUARY 8, 2009*

Diana M. O'Keefe
 DEPUTY DIRECTOR OF HIGHWAYS, REGION ONE ENGINEER
March 13, 2009

Charles J. Ingard
 ENGINEER OF DESIGN AND ENVIRONMENT
March 13, 2009

Christine M. Reed
 DIRECTOR OF HIGHWAYS, CHIEF ENGINEER

LOCATION MAP

(NO TO SCALE)

GROSS AND NET LENGTH OF PROJECT = 234.000 METERS = 0.234 KILOMETERS

PRINTED BY THE AUTHORITY
 OF THE STATE OF ILLINOIS

DESIGNED BY:

CHRISTIAN-ROGE & ASSOCIATES, INC.
 ENGINEERS-PLANNERS-SURVEYORS
 211 WEST WACKER DRIVE
 CHICAGO, ILLINOIS 60606
 1-312-372-2023 FAX: 1-312-372-5274

I.D.O.T. DESIGN CONSULTANT PROJECT MANAGER: BRIAN KUTTAB (847) 705-4431