04-24-2015 LETTING ITEM 058 STATE OF ILLINOIS

1. COVER SHEET

0

0

 \circ

- 2. CONSTRUCTION NOTES AND HIGHWAY STANDARDS
- 3. SUMMARY OF QUANTITIES
- 4. OVERHEAD LIGHTING LOCATIONS

INDEX OF SHEETS

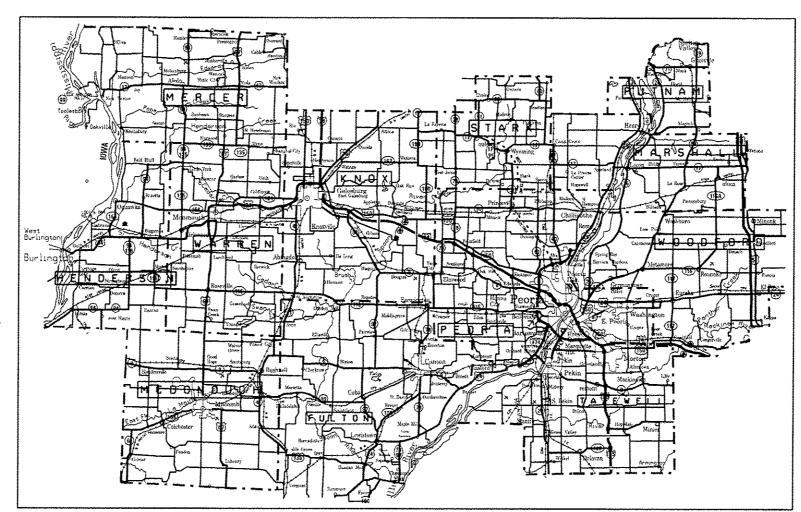
- **5. TRAFFIC SIGNAL LOCATIONS**
- 6. FLASHING BEACON LOCATIONS
- 7. INTELLIGENT TRANSPORATION SYSTEM LOCATIONS

DEPARTMENT OF TRANSPORTATION
DIVISION OF HIGHWAYS

PROPOSED HIGHWAY PLANS

VARIOUS ROUTES
SECTION D4 ELECTRICAL 2015-1
VARIOUS COUNTIES

C-94-059-15



PROJECT DESCRIPTION

REPAIR AND MAINTENANCE OF DISTRICT 4
ELECTRICAL FACILITIES (OVERHEAD LIGHTING,
TRAFFIC SIGNALS, FLASHING BEACONS, AND
INTELLIGENT TRANSPORTATION DEVICES)

J.U.L.LE.
JOINT UTILITY LOCATION INFORMATION FOR EXCAVATION
1-800-892-0123
OR 811

PROJECT ENGINEER: ERIC HOWALD (309) 671-4481
PROJECT MANAGER: RANDY LANINGA (309) 671-4477

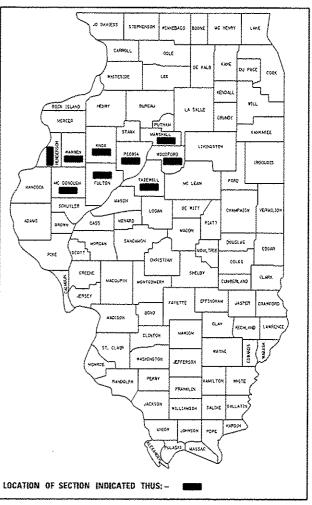
CATALOG NO. 35248-00D CONTRACT NO. 68C47


RTE. SECTION COUNTY TOTAL SHEETS NO.

VARIOUS D4 ELECTRICAL 2015-1 VARIOUS 7 1

ILLINOIS CONTRACT NO. 68C47

D-94-028-15





PRINTED BY THE AUTHORITY OF THE STATE OF ILLINOIS

	CONSTRUCTION NOTES
1.	THE LOCATION OF ALL UTILITIES AND PRIVATELY OWNED FACILITIES SHALL BE FIELD VERIFIED BY THE CONTRACTOR PRIOR TO EXCAVATION.
2.	THE CONTRACTOR SHALL BE RESPONSIBLE FOR LOCATING EXISTING IDOT ELECTRICAL FACILITIES. THE CONTRACTOR SHALL ALSO BE LIABLE FOR ANY DAMAGE TO IDOT FACILITIES RESULTING FROM INACCURATE LOCATING.
3.	NO WORK OF ANY KIND IS TO BE PERFORMED BY THE CONTRACTOR, UNLESS A WORK ORDER AUTHORIZING THE WORK HAS BEEN ISSUED BY THE ENGINEER.
4.	NO SUBCONTRACTORS MAY BE UTILIZED WITHOUT APPROVAL FROM THE DEPARTMENT.
5.	WHEN THE DEPARTMENT AUTHORIZES THE USE OF A SUBCONTRACTOR IN THE EXECUTION OF A WORK ORDER, THE DEPARTMENT WILL PAY THE CONTRACTOR THE ACTUAL AMOUNT OF THE SUBCONTRACTOR INVOICE PLUS A FIVE PERCENT MAXIMUM MARK UP FOR PROCESSING.
6.	THE CONTRACTOR SHALL RECEIVE THE ACTUAL COST FOR PARTS AND MATERIALS SUPPLIED (INCLUDING TRANSPORTATION CHARGES PAID BY THE CONTRACTOR) TO WHICH COST A MAXIMUM OF 15 PERCENT WILL BE ADDED.
7.	ALL OTHER INCIDENTAL EQUIPMENT AND TOOLS SHALL BE PROVIDED BY CONTRACTOR AT PRICES ESTABLISHED IN THE EQUIPMENT WATCH RENTAL RATE BLUE BOOK WHICH CAN BE OBTAINED AT HTTP://WWW.EQUIPMENTWATCH.COM.
8.	EQUIPMENT AND TOOLS THAT ARE NOT LISTED IN THE EQUIPMENT WATCH RENTAL RATE BLUE BOOK SHALL BE CONSIDERED INCIDENTAL TO THE CONTRACT, AND NO ADDITIONAL COMPENSATION WILL BE ALLOWED.
9.	TRAFFIC CONTROL AND PROTECTION WILL NOT BE PAID FOR SEPARATELY BUT SHALL BE INCLUDED IN THE APPLICABLE PAY ITEMS LISTED IN THIS CONTRACT. THE DEPARTMENT WILL PAY THE CONTRACTOR FOR THE ACTUAL TIME AND MATERIALS REQUIRED TO INSTALL AND REMOVE TRAFFIC CONTROL STANDARDS.
10.	WITH THE APPROVAL OF THE DEPARTMENT, THE CONTRACTOR MAY UTILIZE SUBCONTRACTORS TO PROVIDE INTERSTATE LANE CLOSURES AND OTHER COMPLEX TRAFFIC CONTROL INSTALLATIONS. THE DEPARTMENT WILL REIMBURSE THE CONTRACTOR FOR THE ACTUAL AMOUNT OF THE SUBCONTRACTOR INVOICE PLUS A FIVE PERCENT MAXIMUM MARK-UP TO COVER PROCESSING.

	HIGHWAY STANDARDS
STANDARD	APPLICATION
000001-06	STANDARD SYMBOLS, ABBREVIATIONS, AND PATTERNS
001006	DECIMAL OF AN INCH AND OF A FOOT
701001-02	OFF-ROAD OPERATIONS, 2L, 2W, MORE THAN 4.5 M (15') AWAY
701006-05	OFF-ROAD OPERATIONS, 2L, 2W, 4.5 M (15') TO 600 MM (24') FROM PAVEMENT EDGE
701101-04	OFF-ROAD OPERATIONS, MULTILANE, 4.5 M (15') TO 600 MM (24") FROM PAVEMENT EDGE
701106-02	OFF-ROAD OPERATIONS, MULTILANE, MORE THAN 4.5 (15') AWAY
701201-04	LANE CLOSURE, 2L, 2W, DAY ONLY, FOR SPEEDS, ≥ 45 MPH
701206-03	LANE CLOSURE, 2L, 2W, NIGHT ONLY, FOR SPEEDS, ≥ 45 MPH
701301-04	LANE CLOSURE, 2L, 2W, SHORT TIME OPERATIONS
701306-03	LANE CLOSURE, 2L, 2W, SLOW MOVING OPERATIONS DAY ONLY, FOR SPEEDS ≥ 45 MPH
701311-03	LANE CLOSURE, 2L, 2W, MOVING OPERATIONS - DAY ONLY
701400-08	APPROACH TO LANE CLOSURE, FREEWAY/EXPRESSWAY
701401-09	LANE CLOSURE, FREEWAY/EXPRESSWAY
701406-09	LANE CLOSURE, FREEWAY/EXPRESSWAY, DAY OPERATIONS ONLY
701411-09	LANE CLOSURE, MULTILANE AT ENTRANCE OR EXIT RAMP FOR SPEEDS ≥ 45 MPH
701421-07	LANE CLOSURE. MULTILANE, DAY OPERATIONS ONLY, FOR SPEEDS ≥ 45 MPH TO 55 MPH
701422-07	LANE CLOSURE. MULTILANE, FOR SPEEDS ≥ 45 MPH TO 55 MPH
701426-07	LANE CLOSURE, MULTILANE, INTERMITTENT OR MOVING OPERATIONS FOR SPEEDS ≤ 40 MPH
701427-03	LANE CLOSURE, MULTILANE, INTERMITTENT OR MOVING OPERATIONS FOR SPEEDS ≥ 45 MPH
701431-10	LANE CLOSURE, MULTILANE, UNDIVIDED WITH CROSSOVER, FOR SPEEDS ≥ 45 MPH TO 55 MPH
701446-06	TWO LANE CLOSURE, FREEWAY/EXPRESSWAY
701451-03	RAMP CLOSURE, FREEWAY / EXPRESSWAY
701456-03	PARTIAL EXIT RAMP CLOSURE, FREEWAY / EXPRESSWAY
701501-06	URBAN LANE CLOSURE, 2L, 2W, UNDIVIDED
701502-06	URBAN LANE CLOSURE, 2L, 2W, BI-DIRECTIONAL LEFT TURN LANE
701601-09	URBAN LANE CLOSURE, MULTILANE, 1W OR 2W WITH NON TRAVERSABLE MEDIAN
701602-07	URBAN LANE CLOSURE, MULTILANE, 2 WAY WITH BI-DIRECTIONAL LEFT TURN LANE
701606-10	URBAN LANE CLOSURE, MULTILANE, 2 WAY WITH MOUNTABLE MEDIAN
701701-09	URBAN LANE CLOSURE, MULTILANE INTERSECTION
701801-05	SIDEWALK, CORNER OR CROSSWALK CLOSURE
701901-04	TRAFFIC CONTROL DEVICES

THERE ARE NO COMMITMENTS IN CONJUCTION WITH THIS PROJECT.

FILE NAME =	USER NAME = Kesthor	DESIGNED -	REVISED -	
\\Cantra}\d4\common\6EN\AgobaPDFa\680	7\68C47 - D4 Eleptrical Maintenance Contrac	e DFLAWNI -29-15).dgn	REVISED -	
	PLOT SCALE = 95,1470 '/ in.	CHECKED -	REVISED -	
	PLOT DATE . 2/6/2015	DATE -	REVISED -	L

STATE OF ILLINOIS
DEPARTMENT OF TRANSPORTATION

	RAL NOTES AND COMMITME 4 ELECTRICAL MAINTENANCE		F.A.I. RTE, VAR,	D4 ELE
SCALE:	STA.	TO STA,	1	

		······································	VARIOUS COUNTIES	VARIOUS COUNTIES	VARIOUS COUNTIES	
	SUMMARY OF QUANTITIES			VARIOUS ROUTES	VARIOUS ROUTES	VARIOUS ROUTES
		<u> </u>		CONST. TYPE CODE 0021	CONST. TYPE CODE 0021	CONST. TYPE CODE 0021
CODE	ITEM DESCRIPTION	UNIT	TOTAL QTY.	(100% STATE) D4 OPERATIONS FUNDS OVERHEAD LIGHTING AND NON-MUNICIPAL TRAFFIC SIGNAL REPAIR/MAINTENANCE	(100% STATE)	(100% STATE) ITS STATEWIDE MAINTENANCE LINE ITEM ITS REPAIR/MAINTENANCE
					·	***************************************
XP000001	JOURNEYMAN ELECTRICIAN	HOUR	2000.0	800.0	750.0	450.0
NEDOGGGGG		LIOLID	4 4 0 0	45.0	00.0	05.0
XP000002	APPRENTICE ELECTRICIAN	HOUR	140.0	45.0	60.0	35.0
XP000003	JOURNEYMAN ELECTRICIAN (WEEKLY OVERTIME RATE)	HOUR	140.0	60.0	50.0	30.0
XP000005	JOURNEYMAN ELECTRICIAN (SUNDAY AND HOLIDAY OVERTIME RATE)	HOUR	60.0	20.0	30.0	10.0
XP000006	APPRENTICE ELECTRICIAN (WEEKLY OVERTIME RATE)	HOUR	30.0	10.0	15.0	5.0
XP000008	APPRENTICE ELECTRICIAN (SUNDAY AND HOLIDAY OVERTIME RATE)	HOUR	30.0	10.0	15.0	5.0
XP000009	PICK-UP TRUCK	HOUR	1350.0	550.0	500.0	300.0
XP000010	BUCKET TRUCK (LENGTH LESS THAN 35 FEET)	HOUR	520.0	150.0	300.0	70.0
XP000011	BUCKET TRUCK (LENGTH 35 TO 65 FEET)	HOUR	145.0	75.0	60.0	10.0
XP000015	DIGGER DERRICK	HOUR	90.0	40.0	30.0	20.0
<u> </u>		<u> </u>				

10

Ì	FILE NAME :	USER NAME : keithbr	DESIGNED -	REVISED -			SUMMARY (F QUANTITIES		F.A.I.	SECTION	COUNTY	TOTAL SHEET
1	\\Cantral\d4\common\GEN\AdobaPOFs\&&&	7\68C47 - O4 Electrical Maintenance Contrac	t DRAWNI-29-151.dan	REVISED -	STATE OF ILLINOIS	IDAT OF			CONTRACT	VAR.	D4 ELECTRICAL 2015-	1 VARIOUS	7 3
I	komane	PLOT SCALE = 95.1478 '/ 10.	CHECKED -	REVISED -	DEPARTMENT OF TRANSPORTATION	וט וטעו	STRICT 4 ELECTRIC	AL MAINTENANCE	CONTRACT		······································	CONTRA	CT NO. 68C47
1	A	PLOT BATE 4 2/8/2015	DATE -	REVISED -		SCALE:		STA.	TO STA.		HLUTHOIS F	ED. AID PROJECT	

OVERHEAD LIGHTING	G LOCATIONS - US ROUTES	
INTERCHANGE / STREET	EXIT NUMBER	COUNTY
US ROUTE 24		
IL 8 (WASHINGTON SPUR)		TAZEWELL
IL 116 (MCCLUGGAGE BRIDGE)		TAZEWELL
US ROUTE 34		
CAMERON LN.		WARREN
IL 41 (GALESBURG)	2.3	KNOX
EB AND WB RAMPS (GULFPORT)	0.5	HENDERSON
IL 116/IL 94 (UNION JUNCTION)		HENDERSON
SEMINARY ST.		KNOX
US 150 (HENDERSON ST.)		KNOX
US ROUTE 67		
US 34 (RAMPS A,B,C,D)		WARREN
IL 116 (ROSEVILLE BYPASS)		WARREN
US ROUTE 136		
HAVANA BRIDGE		FULTON
US 24 (DUNCAN MILLS)		FULTON
US 24 (CAL BROWN JUNCTION)		FULTON
IL 336 (EAST JUNCTION)		MCDONOUGH
IL 336 (WEST JUNCTION)		MCDONOUGH
US 67		MCDONOUGH
IL 41		MCDONOUGH
US ROUTE 150		
US 34	12	KNOX

INTERCHANGE / STREET	EXIT NUMBER	COUNTY
ILLINOIS ROUTE 6	EXIT NOMBER	COONTI
I-74/I-474	0	PEORIA
US 150	2	PEORIA
ALLEN RD.	5	PEORIA
IL 40	6	PEORIA
IL 29	9	PEORIA
ILLINOIS ROUTE 9	<u> </u>	1 LONA
GROVELAND RD.		TAZEWELL
PEKIN BRIDGE		TAZEWELL
ILLINOIS ROUTE 29		17 22 4 4 2 2 2
CEDAR ST. BRIDGE		PEORIA/TAZEWELI
OLD GALENA RD.		PEORIA
IL 98		TAZEWELL
ILLINOIS ROUTE 40		IAZLVVLLL
BOB MICHEL BRIDGE		TAZEWELL
ILLINOIS ROUTE 41		IAZLVVLLL
OLD 34 & IL 4 INTERCHANGE [GALESBURG]	16	KNOX
ILLINOIS ROUTE 78	10	KINOA
		ELII TON
IL 100 (SKYROCKET JUNCTION) ILLINOIS ROUTE 90		FULTON
IL 91		PEORIA
		PEORIA
ILLINOIS ROUTE 91		DEODIA
GRANGE RD.		PEORIA
ILLINOIS ROUTE 97 IL 100		FULTON
ILLINOIS ROUTE 116		FOLTON
IL 97		ELII TON
		FULTON
IL 94 (STRONGHURST) FARMINGTON RD.		HENDERSON PEORIA
US 150		TAZEWELL
IL 117 (PARSONS)		WOODFORD
		VVOODFORD
ILLINOIS ROUTE 122 SPRINGFIELD RD.		TAZEWELL
ILLINOIS ROUTE 251		TAZLVVLLL
IL 17 (WENONA SOUTH)		MARSHALL
,		MARSHALL
IL 17 (WENONA NORTH) IL 116 (SOUTH)		WOODFORD
IL 116 (SOCITI)		
, ,		WOODFORD
KAPPA RD. CURVE		WOODFORD
ILLINOIS ROUTE 336		MCDONOLICLI
COUNTY HIGHWAY (COLCHESTER)		MCDONOUGH
IL 61		MCDONOUGH
US 136 - WEST JUNCTION		MCDONOUGH
US 136 - EAST RAMP		MCDONOUGH
US 136 - WEST RAMP		MCDONOUGH

OVERHEAD LIGHTING LOCATION	NS - INTERSTATE	
INTERCHANGE / STREET	EXIT NUMBER	COUNTY
INTERSTATE 39		
US 24 (EL PASO)	14	WOODFORD
IL 116	22	WOODFORD
MINONK RD.	27	WOODFORD
IL 17 (WENONA)	35	MARSHALL
INTERSTATE 74		
IL 17 (WOODHULL)	32	HENRY
US 34	44 A-B	KNOX
GALESBURG	46	KNOX
MAIN ST. (GALESBURG)	48	KNOX
CH 9 [KNOXVILLE]	51	KNOX
US 150 / IL 97	54	KNOX
SPOON RIVER REST AREA	62	KNOX
IL 78	71	PEORIA
MAHER RD (BRIMFIELD)	75	PEORIA
KICKAPOO/EDWARDS BLACKTOP (KICKAPOO)	82	PEORIA
PEORIA: STERLING AVENUE, US 150 (WAR		
MEMORIAL DRIVE), GALE AVENUE, UNIVERSITY		
STREET, IL 40 (KNOXVILLE AVENUE), FAYETTE		PEORIA
STREET, GREENLEAF STREET, US 24 (WASHINGTON		
STREET)		
EAST PEORIA: RIVERFRONT DRIVE, IL 116 (MAIN)		TAZEWELL
STREET), IL 8 (CAMP STREET), WASHINGTON STREET		TAZEVVELL
PINECREST	98	TAZEWELL
1-474	99	TAZEWELL
I-155	101	TAZEWELL
MORTON	102	TAZEWELL
IL 117 (GOODFIELD)	112	WOODFORD
MACKINEW DELLS REST AREA	114	WOODFORD
INTERSTATE 155		
IL 98 (BIRCHWOOD)	31	TAZEWELL
QUEENWOOD (MORTON)	30	TAZEWELL
BROADWAY / MAIN (MORTON)	28	TAZEWELL
IL 9 (TREMONT)	25	TAZEWELL
TOWNLINE RD.	22	TAZEWELL
IL 122 NORTH	18	TAZEWELL
IL 122 SOUTH	15	TAZEWELL
INTERSTATE 474		
1-74	15	TAZEWELL
CREVE COEUR	9	TAZEWELL
BARTONVILLE (US 24)	6	PEORIA
AIRPORT ROAD	5	PEORIA
MAXWELL RD	3	PEORIA
I-74/IL 6	0	PEORIA

FILE NAME =	USER NAME = keithbr	DESIGNED -	REVISED -	
\\Central\d4\common\GEN\AdobePDFs\68C4	7\68C47 - D4 Electrical Maintenance Contrac	t DRAWN I-29-15).dgn	REVISED -	
	PLOT SCALE = 95.1470 '/ in.	CHECKED -	REVISED -	
	PLOT DATE = 2/6/2015	DATE -	REVISED -	

STATE OF ILLINOIS
DEPARTMENT OF TRANSPORTATION

	OVERHEAD	LIGHTING	LOCATIONS			
IDOT DISTRICT 4 ELECTRICAL MAINTENANCE CONTRACT						
			STA.	TO STA.		

SCALE:

F.A.I. RTE.	SECTION	COUNTY	TOTAL SHEETS	SHEE NO.
VAR.	D4 ELECTRICAL 2015-1	VARIOUS	7	4
		CONTRACT	NO. 6	8C47
	ILLINOIS FED	. AID PROJECT		

REF NO.	ROUTES	TRAFFIC SIGNAL LOCAT	CROSS RT.	CROSS STREET
			CRUSS RT.	CROSS STREET
	E (PEORIA COUNT	<u>r)</u>	1 474	la.us
SM-106	US 24	MOLCINII EV	I-474	RAMP
SM-02	US 24	MCKINLEY		ADAMS/WASHINGTON
SM-01	US 24	MCKINLEY		MC CLURE
SM-03	US 24	ADAMS		PFEIFFER RD
	E (PEORIA COUNT		1	
SM-04	IL 29	FOURTH ST.		WALNUT ST.
SM-05	IL 29	FOURTH ST.		CLOVERDALE
SM-109	IL 29	FOURTH ST.		TRUITT LN.
CREVE COEL	JR (TAZEWELL CO	1	1	
SM-08	IL 29	MAIN ST.		HIGHLAND & RUSCHE
SM-10	IL 29	MAIN ST.	I-474	RAMPS A & D
SM-06	IL 29	MAIN ST.	I-474	RAMPS B & C
SM-07	IL 29	MAIN ST.		WESLEY RD
SM-09	IL 29	MAIN ST.		FISCHER RD
EAST PEORI	A (TAZEWELL COU	NTY)		
SM-21	US 150 & IL116	MAIN ST		CENTENNIAL DR
SM-16	IL 8 & IL 116	S. MAIN		MALL ENTR.
SM-14	IL 8 & IL 116	MAIN ST.		WASHINGTON
SM-22	IL 8 & IL 116	MAIN ST.		SPRINGFIELD RD./WALMART
SM-28	IL 8	E. WASHINGTON		ROSEDALE/PUTNAM
SM-26	IL 8	E. WASHINGTON		ILINI DR.
SM-24	IL 8	E. WASHINGTON		DOLANS LN
SM-23	IL. 40	W. WASHINGTON		RIVER RD.
SM-27	US 150 & IL116	MAIN ST		HIGHVIEW RD.
SM-18		E. WASHINGTON		MALL ENTR
SM-110	US 150 & IL116	MAIN ST.	l-74	EB RAMP
SM-111	US 150 & IL116	MAIN ST.	l-74	WB RAMP
SM-25	US 150 & IL116	MAIN ST.		BLACKJACK BLVD.
SM-29	US 150 & IL116	MAIN ST.		ACCESS RD. 7
SM-15	IL 116	MAIN ST.		ACCESS RD. 6
SM-11	US 150 & IL 8	CAMP	IL 116	N. MAIN ST.
SM-20	US 150 & IL 8	E. CAMP		E. WASHINGTON
SM-19	US 150	MEADOWS AVE	IL 8	E. WASHINGTON
SM-13	US 24	MC CLUGAGE RD	IL 0	IL. CENTRAL COLLEGE
SM-12	IL 8	E. WASHINGTON		CARVER LN/JAY ST.
SM-93	IL 116	MAIN		ACCESS RD 8
	UNMARKED	E. WASHINGTON		
SM-17	OINIVIARNED	CAMP	L74	VETERANS DR. RAMP I-3, I-4
SM-112	IL 116	MAIN	I-74	WB RAMP
SM-111			+	
SM-110	IL 116	MAIN	l-74	EB RAMP
•	ODFORD COUNTY		11 447	MAINLOT
SM-115	US 24	CENTER ST.	IL 117	MAIN ST.
SM-116	IL 117	MAIN ST.		LAKE ST,
	MN HILLS (WOODF	UND COUNTY)	T	EANDEL DD
SM-30	IL 116			FANDEL RD.
SM-31	IL 116			WOODLAND KNOLLS
SM-32	IL 116			SCHMITT LN
	(WOODFORD COU	NTY)		
SM-113	US 150		IL 117	
MARQUETTE	HEIGHTS (TAZEW	ELL COUNTY)		
SM-33	IL 29			LA SALLE BLVD
LACON (MAR	SHALL COUNTY)			
SM-117	IL 26	PRAIRIE ST	IL 17	FIFTH ST.
SM-118	IL 17	FIFTH ST.		HIGH ST.
METAMORA	(WOODFORD COU	NTY)		
				NILES

DEE NO	ROUTES	IC SIGNAL LOCATIONS -	CROSS RT.	CROSS STREET
REF NO.			CRUSS KI.	L CKUSS SIKEE!
	ZEWELL COUNTY	,	I	A CLUL AND
SM-99		N. MORTON		ASHLAND
SM-100		N. MORTON		COURTLAND
SM-35		MAIN		BIRCHWOOD
SM-34	US 150	JACKSON		DETROIT
SM-40	US 150	JACKSON		MORTON AVE
SM-105	US 150	JACKSON		VETERANS
SM-37	IL 98	BIRCHWOOD		DETROIT
SM-39	IL 98	MAIN ST.		JEFFERSON
SM-38	I-155	RAMPS A&B	IL 98	BIRCHWOOD
SM-36	UNMARKED	MORTON AVE		BOND
SM-107		N. MORTON		WALMART ENTRANCE
SM-108		COURTLAND		WALMART ENTRANCE
SM-119		COURTLAND		N. MAIN ST.
MOSSVILLE (I	PEORIA COUNTY			
SM-78	IL 6		IL 29	
SM-114	IL 6			STATE ST.
NORTH PEKI	N (TAZEWELL CO	UNTY)		
SM-95	IL 29		IL 98	EDGEWATER DR.
SM-96	IL 98			MAIN ST.
SM-42	IL 29			MAIN ST./WESLEY RD.
PEKIN (TAZEV	WELL COUNTY)			
SM-59	IL 9	ANN ELIZA	IL 29	FIFTH ST
SM-58	IL 9 & IL 29	ANN ELIZA	IL 29	SECOND ST.
SM-57	IL 9 & IL 29	ANN ELIZA	IL 29	THIRD ST.
SM-62	IL 9	BROADWAY		EIGHTH ST
SM-69	IL 9	COURT		ALLENTOWN RD
SM-66	IL 9	COURT		BARNEY
SM-63	IL 9	COURT		EIGHTH ST.
SM-56	IL 9	COURT		FOURTEENTH ST
SM-55	IL 9	COURT		MALL ENT
SM-54	IL 9	COURT		PKWY/SUNSET
SM-67	IL 9	COURT		TENTH
SM-53	IL 9	COURT		VALLE VISTA
SM-101	IL 9	COURT		VETERANS
SM-52	IL 9	MARGARET		BRDWAY/CT
SM-45	IL 9	MARGARET	IL 29	FIFTH ST
SM-50	IL 9	MARGARET	IL 29	SECOND ST
SM-61	IL 9	MARGARET	IL 29	THIRD ST.
SM-43	IL 9 & IL 29	MARGARET	20	CAPITOL
SM-46	IL 9 & IL 29	MARGARET		FOURTH ST.
SM-44	IL 29	EIGHTH ST.		SHERIDAN
SM-64	IL 29	SECOND		DERBY
SM-51	IL 29	SECOND	MANITO DD	MANITO DD /EED DDISON
SM-65	IL 29	SECOND	MANITO RD	MANITO RD./FED. PRISON
SM-70		BROADWAY		ELEVENTH
SM-47		CAPITOL		COURT
SM-48		FIFTH ST		COURT
SM-49		FOURTH ST.		COURT
SM-60		PARKWAY		BROADWAY
SM-97	IL 98			PARKWAY
SM-98		BROADWAY		FOURTEENTH
SM-102		BROADWAY		VETERANS
SM-68		PARKWAY		U.A.W.
SM-103		MALL RD		COMMERCIAL DR.

	TRAFFIC SIGNAL LOCATIONS - EAST AREA (CONTINUED)							
REF NO.	ROUTES	MAIN STREET	CROSS RT.	CROSS STREET				
PEORIA COU	INTY							
SM-73	US 24		IL 9	ORCHARD MINES				
SM-76	US 24			TERMINAL RD				
SM-83	IL 29			RENCHVILLE RD/CAT ENTR.				
TAZEWELL C	OUNTY							
SM-84	US 24			GRANGE RD.				
WASHINGTO	N (TAZEWELL COU	NTY)						
SM-91	US 24 BYPASS	BOYD PKWY		CUMMINS LN				
SM-85	IL 8	WASHINGTON RD		SUMMIT				
SM-89	IL 8	WASHINGTON RD		SCHOOL ST				
SM-104	IL 8			FREEDOM PARKWAY				
SM-90	BUSINESS 24	WASHINGTON RD		WILMOR RD				
SM-86	BUSINESS 24	WASHINGTON RD		WALMART ENTR.				
SM-87	BUSINESS 24	MC CLUGAGE RD	IL8	WASHINGTON RD				
SM-92	US 24 BYPASS	BOYD PKWY	MAIN ST.					
SM-88	BUSINESS 24	WASHINGTON RD		CUMMINGS LN				

DEE NO		RAFFIC SIGNAL LOCA		
REF NO.	ROUTES	MAIN STREET	CROSS RT.	CROSS STREET
•	KNOX COUNTY)	MONDOE		LATE 455
SMW-01	IL 41	MONROE		LATIMER
,	CER COUNTY)		" 47	T
SMW-02	IL 94		IL 17	WALMART ENT.
SMW-29	IL 94	COLLEGE	IL 17	
•	LTON COUNTY)	I		T
SMW-09	IL 9	FIFTH ST.		CHESTNUT
SMW-08	IL 78	MAIN ST.		VINE
SMW-05	IL 78	MAIN ST.		LINCOLN
SMW-06	IL 78	MAIN ST.		ASH
SMW-04	IL 9	LOCUST	IL 78	MAIN ST.
SMW-26	IL 78	MAIN ST.		SYCAMORE TERRACE
SMW-03	IL 9	LOCUST		FIRST
GOOD HOPE	(MCDONOUGH CO	DUNTY)		
SMW-10	U.S. 67			MAIN ST.
HENDERSON	NCOUNTY			
SMW-28	US 34			CARMAN RD
LEWISTOWN	(FULTON COUNTY	7)		
SMW-11	US 24	MAIN ST.	IL 97 & IL 100	AVE. E
МАСОМВ (М	CDONOUGH COUN	ITY)		
SMW-14	US 67 & US 136	EAST JACKSON		DUDLEY
SMW-18	US 67	LA FAYETTE	US 136	CALHOUN
SMW-16	US 67	LA FAYETTE		PIERCE
SMW-13	US 67 & US 136	EAST JACKSON		CAMPBELL
SMW-17	US 67 & US 136	EAST JACKSON		PRAIRIE
SMW-30	US 67 & US 136	EAST JACKSON		WALMART ENTRANCE
SMW-12	US 136	WEST JACKSON		JOHNSON
SMW-15	US 136	WEST JACKSON		WARD
SMW-20	US 67 & US 136	CALHOUN	US 67 & US 136	CAMPBELL
SMW-27	US 136	JACKSON		WIGWAM HOLLOW
SMW-19	US 67	LA FAYETTE		UNIVERSITY
SMW-31	US 136	EAST JACKSON		BOWER
MCDONOUG				2011211
SMW-21	US 67		IL 9	
	(WARREN COUNT	Y)		
SMW-23	US 34 & IL 164		US 67	N. MAIN ST.
SMW-24	US 34 & IL 164		300,	SIXTH ST.
SMW-22	US 34 & US 67		IL 164	BRDWAY AVE
SMW-25	US 34		12 104	ELEVENTH ST.
SIVIVV-ZU	1 00 04	1		LLL VEINI II 31.

FILE NAME =	USER NAME = keithbr	DESIGNED -	REVISED -
\\Central\d4\common\GEN\AdobePDFs\68C4	7\68C47 - D4 Electrical Maintenance Contrac	t DRAWN I-29-15).dgn	REVISED -
	PLOT SCALE = 95.1470 ' / in.	CHECKED -	REVISED -
	PLOT DATE = 2/6/2015	DATE -	REVISED -

SCALE:

	TRAFFIC SIGNAL L	OCATIONS		F.A.I. RTE.	SECTION	COUNTY	TOTAL SHEET
IDOT D	DISTRICT 4 ELECTRICAL MA	AINTENANC	F CONTRACT	VAR.	D4 ELECTRICAL 2015-1	VARIOUS	7
IDU1 L	HOTHICI 4 ELECTRICAL INI	AINTENANO	L CONTINACT			CONTRACT	Γ NO.
		I STA.	TO STA.		TILL INDIS EED	ATD PROJECT	

FLASHING BEACON LOCATIONS						
ROUTE	LOCATION	TYPE				
BENSON (WOOD	FORD COUNTY)					
IL 116 / IL 117		POST MOUNTED - YELLOW				
BRIMFIELD (PEO	RIA COUNTY)					
US 150	MAHER ROAD	MAST ARM OVERHEAD - RED (4 WAY)				
DELEVAN (TAZE	WELL COUNTY)					
IL 122	SPRINGFIELD RD.	POST MOUNTED - RED (4 WAY)				
DUNLAP (PEORIA	A COUNTY)					
IL 91 / IL 17	LEGION HALL RD.	SPAN WIRE OVERHEAD - RED (4 WAY)				
EDELSTEIN (PEC	PRIA COUNTY)					
IL 40 / IL 90	JUNCTION SOUTH OF EDELSTEIN	POST MOUNTED - RED & YELLOW				
EDWARDS (PEO	RIA COUNTY)					
IL 8	COTTONWOOD RD.	POST MOUNTED - YELLOW				
IL 8	TAYLOR RD. / KICKAPOO EDWARDS BLACKTOP	SPAN WIRE OVERHEAD - RED (4 WAY)				
FARMINGTON (P	EORIA COUNTY)					
IL 116 / IL 78	MAIN & FORT	SPAN WIRE OVERHEAD - RED				
IL 116 / IL 78	HIGH SCHOOL	SPAN WIRE OVERHEAD - RED				
FULTON COUNT	Y					
US 24/US 136	CAL BROWN JUNCTION	POST MOUNTED - RED (SOLAR)				
US 24/US 136	DUNCAN MILLS	POST MOUNTED - RED (SOLAR)				
GERMANTOWN I	HILLS (WOODFORD COUNTY)					
IL 116	EAST OF FANDEL RD.	POST MOUNTED - YELLOW				
IL 116	WEST OF FANDEL RD.	POST MOUNTED - YELLOW				
GREEN VALLEY	(TAZEWELL COUNTY)					
IL 29	TOBOGGAN AVENUE	POST MOUNTED - RED & YELLOW				
GROVELAND (TA	ZEWELL COUNTY)					
IL 98	SPRINGFIELD RD.	SPAN WIRE OVERHEAD - RED (4 WAY)				
HENRY (MARSHA	ALL COUNTY)	,				
IL 18 / IL 29	JUNCTION IN HENRY	SPAN WIRE OVERHEAD - RED (4 WAY)				
GALESBURG (KI	NOX COUNTY)	`				
US 150	HENDERSON RD.	POST MOUNTED - RED & YELLOW				
US 150	CH 10 (THIRWELL ROAD)	SPAN WIRE OVERHEAD - RED (4 WAY)				
KNOXVILLE (KNO		, , ,				
US 150	WEST OF GATES RUBBER	POST MOUNTED - YELLOW				
US 150	EAST OF GATES RUBBER	POST MOUNTED - YELLOW				
UNMARKED	CH 10	POST MOUNTED - RED (SOLAR)				
MACOMB (MCDO	NOUGH COUNTY)					
US 67 / US 136	JUNCTION EAST OF MACOMB	POST MOUNTED - RED				
US 67 / US 136	SOUTH OF UNIVERSITY ST	POST MOUNTED - RED (SOLAR)				

	FLASHING BEACON LOCATION	NS
ROUTE	LOCATION	TYPE
MACKINAW (TA	AZEWELL COUNTY)	
IL 9	ORCHARD ST (MINIER BLACKTOP)	MAST ARM OVERHEAD - RED (4 WAY)
MAGNOLIA (PU	ITNAM COUNTY)	
IL 18 / IL 89		SPAN WIRE OVERHEAD - RED (4 WAY)
MCDONOUGH (COUNTY	
US 136	IL 41 (NORTH OF ADAIR)	SPAN WIRE OVERHEAD - RED (4 WAY)
MONMOUTH (W	VARREN COUNTY)	
US 34	EAST OF 11TH ST.	POST MOUNTED - YELLOW
PEKIN (TAZEW	ELL COUNTY)	
IL 9	ADVANCE OF ALLENTOWN RD.	POST MOUNTED - YELLOW
PEORIA COUN	TY	
UNMARKED	FARMINGTON RD (1000' EAST OF IL 116 JUNCTION)	POST MOUNTED - YELLOW
PRINCEVILLE (PEORIA COUNTY)	
IL 90 / IL 91	PRINCEVILLE WEST JUNCTION	POST MOUNTED - RED & YELLOW
IL 90 / IL 91	IN PRINCEVILLE	SPAN WIRE OVERHEAD - RED (4 WAY)
RAPATEE (KNC	OX COUNTY)	
IL 116	IL 97	POST MOUNTED - RED & YELLOW
ROANOKE (WO	DODFORD COUNTY)	
IL 117	PARSONS MANUFACTURING	POST MOUNTED - RED & YELLOW
ROSEVILLE (W	ARREN COUNTY)	
US 67 / US 136	IL 116 (WEST OF ROSEVILLE)	POST MOUNTED - RED & YELLOW
SPARLAND (MA	ARSHALL COUNTY)	
IL 17 / IL 29	SOUTH JUNCTION	SPAN WIRE OVERHEAD - RED (4 WAY)
ST. AUGUSTINI	E (KNOX COUNTY)	
IL 116 / IL 41		POST MOUNTED - RED (4 WAY) (SOLAR
SMITHFIELD (F	ULTON COUNTY)	'
IL 95	SMITHFIELD BLACKTOP	POST MOUNTED - RED
TAZEWELL CO	UNTY	
US 150	DEE-MACK BLACKTOP	POST MOUNTED - RED
US 150	WASHINGTON BLACKTOP	SPAN WIRE OVERHEAD - RED (4 WAY)
VARNA (MARSI	HALL COUNTY)	
IL 17 & IL 89	,	SPAN WIRE OVERHEAD - RED (4 WAY)
WYOMING (STA	ARK COUNTY)	
IL 91 / IL 17	,	MAST ARM OVERHEAD - RED

L											
- [FILE NAME =	USER NAME = keithbr	DESIGNED -	REVISED -		FLASHING BEACON	LOCATIONS	F.A.I.	SECTION	COUNTY	TOTAL SHEE
	\\Central\d4\common\GEN\AdobePDFs\68C4	7\68C47 - D4 Electrical Maintenance Contrac	t DRAMNI-29-15).dgn	REVISED -	STATE OF ILLINOIS		AINTENANCE CONTRACT	VAR.	D4 ELECTRICAL 2015-1	VARIOUS	7 6
		PLOT SCALE = 95.1470 ' / in.	CHECKED -	REVISED -	DEPARTMENT OF TRANSPORTATION	IDUI DISTRICI 4 ELECTRICAL IVI	AINTENANCE CUNTRACT			CONTRACT	T NO. 68C47
		PLOT DATE = 2/6/2015	DATE -	REVISED -		SCALE:	STA. TO STA.		ILLINOIS FED.	AID PROJECT	

CONTION	NS	
LOCATION	LATITUDE	LONGITUDI
BARTONVILLE (PEORIA COUNTY)	10.0005	00.50400
-474 @ US 24 (ADAMS) CAMERA	40.6935	-89.59169
JS 24 (MCKINLEY) & ADAMS/WASHINGTON	40.653538	-89.648714
JS 24 @ PFIEFFER ROAD CAMERA	40.639177	-89.652067
CANTON (FULTON COUNTY)	40.550000	00.005404
L 9 (MAIN) & IL 78 (LOCUST) CAMERA	40.558329	-90.035121
CREVE COEUR (TAZEWELL COUNTY)	10.00.150	00,000007
-474 SHADE LOHMAN EB EAST BRIDGE CAMERA	40.63456	-89.622207
-474 SHADE LOHMAN EB WEST BRIDGE CAMERA	40.635315	-89.623021
-474 SHADE LOHMAN TAZEWELL COUNTY CAMERA	40.632287	-89.619161
-474 SHADE LOHMAN WB EAST BRIDGE CAMERA	40.634335	-89.621455
-474 SHADE LOHMAN WB WEST BRIDGE CAMERA	40.635891	-89.623161
-474 SHADE LOHMAN THERMAL CAMERA	40.634902	-89.622584
-474 EB RIVER CHANNEL CAMERA	40.634914	-89.622600
-474 WB RIVER CHANNEL CAMERA	40.635139	-89.622183
L 29 & HIGHLAND/RUSCHE CAMERA	40.646979	-89.597957
L 29 & WESLEY ROAD CAMERA	40.658156	-89.593921
L 29 @ FISCHER ROAD CAMERA	40.634906	-89.609321
L 29 @ N. MAIN / WESLEY ROAD CAMERA	40.625843	-89.618922
VESLEY RD. UNDER I-474 CAMERA	40.633015	-89.619939
AST PEORIA (TAZEWELL COUNTY)		
CAMP & CLOCKTOWER CAMERA	40.674308	-89.583004
EAST PEORIA RIVERFRONT PARK CAMERA	40.685078	-89.583163
EAST PEORIA ROUNDABOUT CAMERA	40.672991	-89.585805
WASHINGTON & ALTORFER CAMERA	40.668768	-89.58402
-74 @ FONDULAC BRIDGE CAMERA	40.668776	-89.572542
-74 @ RIVERFRONT DRIVE CAMERA	40.67822	-89.58802
-74 EAST PEORIA FLYOVER RAMP CAMERA	40.679802	-89.580505
-74 MURRAY BAKER BRIDGE EAST END CAMERA	40.68696	-89.58302
L 116 (MAIN) & IL 8 (CAMP) CAMERA	40.668284	-89.577088
L 116 (MAIN) & MARINERS WAY CAMERA	40.695	-89.54105
L 116 (MAIN) & US 24 CAMERA	40.71508	-89.52929
L 116 (MAIN) & WASHINGTON CAMERA	40.666488	-89.580041
L 29 @ CEDAR STREET BRIDGE CAMERA	40.664302	-89.5841
L 40 @ BOB MICHAEL BRIDGE RIVER CAMERA	40.684285	-89.59198
L 40 (WASHINGTON) AND RIVER ROAD CAMERA	40.68111	-89.590183
L 8 (CAMP) & WASHINGTON CAMERA	40.66627	-89.56658
L 8 (WASHINGTON) @ FIRE STATION 3 CAMERA	40.673854	-89.542421
JS 24 & COLLEGE/VILLAGE CAMERA	40.71516	-89.50834
GALESBURG (KNOX COUNTY)		
JS 150 (HENDERSON) & CARL SANDBURG CAMERA	40.973748	-90.382877
JS 150 (HENDERSON) & FREMONT CAMERA	40.962243	-90.383081
JS 150 (HENDERSON) & MAIN CAMERA	40.94751	-90.38336
SERMANTOWN HILLS (WOODFORD COUNTY)		
L 116 & WOODLAND KNOLLS/TEN MILE CREEK CAMERA	40.764984	-89.472256
GOODFIELD (WOODFORD COUNTY)		
-74 @ IL 117 GOODFIELD EXIT 112	40.622856	-89.274724
HENDERSON COUNTY		
OQUAWKA COVERED BRIDGE NEAR CAMERA	40.894229	-90.949319
DQUAWKA COVERED BRIDGE FAR CAMERA	40.893976	-90.949034
ACOMB (MCDONOUGH COUNTY)		•
JS 67 (LAFAYETTE) & US 136 (CALHOUN)	40.461085	-90.671698
MORTON (TAZEWELL COUNTY)		
-155 @ IL 98 (BIRCHWOOD) CAMERA	40.608862	-89.477688
-74 @ NORTH MORTON AVE CAMERA	40.621543	-89.464554
JS 150 (JACKSON) & VETERANS	40.619616	-89.47105
MOSSVILLE (PEORIA COUNTY)	10.010010	33.47 100
L 29 & IL 6 CAMERA	40.822261	-89.564218
PEORIA (PEORIA COUNTY)	70.022201	-03.004210
•	40 690605	90 F0F0 11
DOT ROOF CAMERA (ON BECKER BUILDING ROOF)	40.689695	-89.595841
74 @ DDIEC I ANE TOWED CAMEDA	40.73239	-89.620056
	40.7431	-89.6729
-74 @ DRIES LANE TOWER CAMERA -74 @ I-474/IL 6 CAMERA	40 COECOE	
-74 @ I-474/IL 6 CAMERA -74 @ IL 29 (JEFFERSON) CAMERA	40.695025	
-74 @ I-474/IL 6 CAMERA	40.695025 40.704894 40.75657	-89.587259 -89.594532 -89.708803

CCTV CAMERA LOCATIONS (CONTINUED)						
LOCATION	LATITUDE	LONGITUDE				
PEORIA (CONTINUED)						
I-74 @ UNIVERSITY CAMERA	40.706663	-89.613397				
I-74 MURRAY BAKER BRIDGE WEST END CAMERA	40.68969	-89.58408				
I-74 MURRAY BAKER BRIDGE RIVER CAMERA	40.687862	-89.583391				
IL 29 (JEFFERSON) & IL 40 (KUMPF) CAMERA	40.689695	-89.595841				
IL 40 (KNOXVILLE) & CEDAR HILLS CAMERA IL 40 (KNOXVILLE) & FORREST HILL CAMERA	40.842509 40.72501	-89.622538 -89.59362				
IL 40 (KNOXVILLE) & GLEN CAMERA	40.74679	-89.59332				
IL 40 (KNOXVILLE) & IL 6 CAMERA	40.80585	-89.61298				
IL 40 (KNOXVILLE) & LAKE CAMERA	40.73953	-89.5934				
IL 40 (KNOXVILLE) & LINDBERGH CAMERA	40.79962	-89.60923				
IL 40 (KNOXVILLE) & LINDBERGH CAMERA	40.79962	-89.60923				
IL 40 (KNOXVILLE) & MCCLURE CAMERA	40.71775	-89.5938				
IL 40 (KNOXVILLE) & NEBRASKA CAMERA	40.71051	-89.59398				
IL 40 (KNOXVILLE) & PIONEER PKWY CAMERA	40.783291	-89.602486				
IL 40 (KNOXVILLE) & SHERIDAN/GILES CAMERA	40.768594	-89.602022				
MAIN & GLENDALE CAMERA MAIN & PERRY CAMERA	40.696893 40.695277	-89.594716 -89.59443				
MAIN & UNIVERSITY CAMERA	40.699934	-89.613144				
PEORIA RIVERPLEX CAMERA	40.691221	-89.583124				
US 150 (WAR DR.) & ALLEN RD. CAMERA	40.759968	-89.638653				
US 150 (WAR DR.) & BIG HOLLOW RD. CAMERA	40.771099	-89.656645				
US 150 (WAR DR.) & GLEN/STERLING CAMERA	40.747064	-89.631175				
US 150 (WAR DR.) & IL 29 (ADAMS) CAMERA	40.722854	-89.555083				
US 150 (WAR DR.) & IL 40 (KNOXVILLE) CAMERA	40.731937	-89.593722				
US 150 (WAR DR.) & IL 6 CAMERA	40.775342	-89.67007				
US 150 (WAR DR.) & PROSPECT CAMERA	40.73183	-89.574433				
US 150 (WAR DR.) & SHERIDAN CAMERA US 150 (WAR DR.) & UNIVERSITY CAMERA	40.73233 40.73261	-89.603 -89.61285				
US 24 (WASHINGTON) & ADAMS/KRAUSE CAMERA	40.66688	-89.62687				
US 24 (WASHINGTON) & I-74 WB RAMP CAMERA	40.692695	-89.584709				
US 24 (WASHINGTON) & MACARTHUR CAMERA	40.68099	-89.60427				
US 24 (WASHINGTON) & STATE CAMERA	40.68629	-89.59596				
PEORIA COUNTY						
I-474 SHADE LOHMAN PEORIA COUNTY CAMERA	40.639553	-89.627688				
IL 9 @ PEKIN BRIDGE (PEORIA COUNTY)	40.574632	-89.65671				
US 24 & IL 9 (ORCHARD MINES)	40.589554	-89.678038				
FARMINGTON & STERLING PEKIN (TAZEWELL COUNTY)	40.703916	-89.63267				
IL 9 @ PEKIN BRIDGE (TAZEWELL COUNTY)	40.572263	-89.651828				
IL 9 (COURT) & VETERANS CAMERA	40.541505	-89.595215				
IL 9 (COURT) & VALLE VISTA CAMERA	40.55111	-89.608476				
IL 9 (COURT) & PARKWAY/SUNSET CAMERA	40.558835	-89.616987				
IL 9 (COURT) & FOURTEENTH CAMERA	40.563136	-89.631242				
IL 9 (COURT) & EIGHTH CAMERA	40.566917	-89.640812				
IL 29 (SECOND) & KOCH/DISTILLERY CAMERA	40.553135	-89.663195				
IL 29 & MANITO BLACKTOP CAMERA	40.538138	-89.664552				
IL 29 & IL 98 CAMERA	40.604194	-89.637015				
IL 29 & SHERIDAN CAMERA IL 29 (FIFTH) & IL 9 (ANN ELIZA) CAMERA	40.582184 40.570098	-89.641288 -89.644628				
TAZEWELL COUNTY	40.070000	00.044020				
I-474 @ SPRINGFIELD ROAD CAMERA	40.631185	-89.547687				
I-74 @ I-474 EAST TOWER CAMERA	40.63436	-89.5192				
I-74 @ MULLER ROAD CAMERA	40.625831	-89.498502				
I-74 @ PINECREST CAMERA	40.648638	-89.553989				
I-74 @ WASHINGTON BLACKTOP DMS CAMERA	40.622204	-89.40294				
WASHINGTON (TAZEWELL COUNTY)	40.70.000	00.11=21				
BUSINESS 24 & CUMMINS CAMERA	40.704953	-89.44561				
IL 8 @ EAST PEORIA CONVENTION CENTER CAMERA	40.685074	-89.508494				
IL 8 & SUMMIT CAMERA IL 8 & SCHOOL CAMERA	40.692896 40.69507	-89.483375 -89.474275				
IL 8 & BUSINESS 24 CAMERA	40.69507	-89.474275				
US 24 (BOYD PARKWAY) & CUMMINS CAMERA	40.719844	-89.44586				
US 24 (BOYD PARKWAY) & N. MAIN CAMERA	40.727587	-89.407504				
WOODFORD COUNTY	46.5.5	00.010-1-				
I-74 @ MACKINAW DELLS EB REST AREA CAMERA	40.612331	-89.243840				
I-74 @ MACKINAW DELLS WB REST AREA CAMERA	40.610926	-89.232898				

DYNAMIC MESSAGE SIGN LOCATIONS						
LOCATION	LATITUDE	LONGITUDE				
PEORIA COUNTY						
I-74 EB @ HEINZ LANE DMS	40.75639	-89.708885				
TAZEWELL COUNTY						
I-74 EB @ MULLER ROAD DMS	40.62583	-89.498886				
I-74 WB @ WASHINGTON BLACKTOP DMS	40.622117	-89.402962				
IL 116 WB @ ACCESS ROAD 9 DMS	40.729	-89.5213				
US 24 WB @ COLLEGE DRIVE DMS	40.71538	-89.511819				

TRAFFIC COUNTER LOCATIONS				
LOCATION	LATITUDE	LONGITUDE		
PEORIA COUNTY				
I-474 @ I-74/IL 6 TRAFFIC SENSOR STATION	40.7419	-89.6677		
I-474 @ US 24 (ADAMS ST.) TRAFFIC SENSOR STATION	40.656387	-89.64306		
I-474 SHADE LOHMAN WEST TRAFFIC SENSOR STATION	40.640017	-89.627807		
I-74 @ FOREST HILL LN. TRAFFIC SENSOR STATION	40.725277	-89.61972		
I-74 @ I-474 TRAFFIC SENSOR STATION	40.631165	-89.511525		
I-74 @ IL 29 (ADAMS ST.) TRAFFIC SENSOR STATION	40.69389	-89.585556		
I-74 @ IL 40 (GLENDALE AVE) TRAFFIC SENSOR STATION	40.699165	-89.59111		
I-74 @ NEBRASKA AVE. TRAFFIC SENSOR STATION	40.710556	-89.62111		
I-74 @ SHERIDAN RD. TRAFFIC SENSOR STATION	40.705833	-89.603056		
I-74 @ STERLING AVE. TRAFFIC SENSOR STATION	40.736942	-89.62722		
TAZEWELL COUNTY				
I-474 @ SHADE LOHMAN EAST TRAFFIC SENSOR STATION	40.631762	-89.618758		
I-474 @ SPRINGFIELD ROAD TRAFFIC SENSOR STATION	40.631143	-89.547787		
I-74 @ MULLER ROAD TRAFFIC SENSOR STATION	40.62324	-89.49245		
I-74 @ PINECREST TRAFFIC SENSOR STATION	40.648699	-89.554006		
I-74 @ RIVERFRONT DR. TRAFFIC SENSOR STATION	40.681598	-89.581119		
I-74 EB @ IL 116 (MAIN ST.) TRAFFIC SENSOR STATION	40.6725	-89.575836		
I-74 WB @ IL 116 (MAIN ST.) TRAFFIC SENSOR STATION	40.673058	-89.57528		

ITS FIBER OPTIC CABLE LOCATIONS				
LOCATION				
PEORIA COUNTY				
I-74 FROM STERLING AVE THROUGH MURRAY BAKER BRIDGE				
I-474 FROM US 24 EXIT TO SHADE LOHMAN BRIDGE				
IL 40 (KNOXVILLE) FROM CEDAR HILLS DRIVE TO GLEN OAK				
JEFFERSON STREET FROM MAIN TO KUMPH				
MACARTHUR HIGHWAY FROM ROMEO B. GARRETT TO MAIN STREET				
MADISON FROM KUMPH TO FULTON				
MAIN STREET FROM GLENDALE TO MADISON				
PERRY STREET FROM KUMPH TO JEFFERSON				
ROMEO B. GARRETT FROM TO MACARTHUR HIGHWAY				
US 150 (WAR MEMORIAL) FROM IL 29 (ADAMS) TO ORANGE PRAIRIE				
TAZEWELL COUNTY				
I-74 FROM MURRAY BAKER BRIDGE TO I-474 EAST TOWER				
I-474 FROM I-74 INTERCHANGE TO COLE STREET OVERPASS				
I-74 FROM N. MORTON AVE. TO IL 117 (GOODFIELD EXIT 112)				
IL 116 FROM ISP IN GERMANTOWN HILLS TO IL 8/IL 29 CEDAR STREET BRIDGE				
IL 29 FROM IL 8/1L 116 CEDAR STREET BRIDGE TO IL 9/IL 29 (MARGARET & 2ND) PEKIN				
IL 8 FROM IL 116 IN EAST PEORIA TO BUSINESS 24 IN WASHINGTON				
IL 9 ACROSS PEKIN BRIDGE				
WOODFORD COUNTY				
I-74 FROM IL 117 (GOODFIELD EXIT 112) TO EXIT 120 (CARLOCK)				

FILE NAME =	USER NAME = keithbr	DESIGNED -	REVISED -
\\Central\d4\common\GEN\AdobePDFs\68C4	7\68C47 - D4 Electrical Maintenance Contrac	t DRAWN I-29-15).dgn	REVISED -
	PLOT SCALE = 95.1470 ' / in.	CHECKED -	REVISED -
	PLOT DATE = 2/6/2015	DATE -	REVISED -