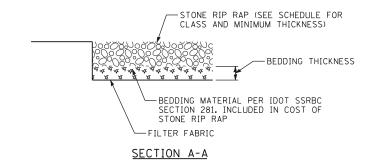
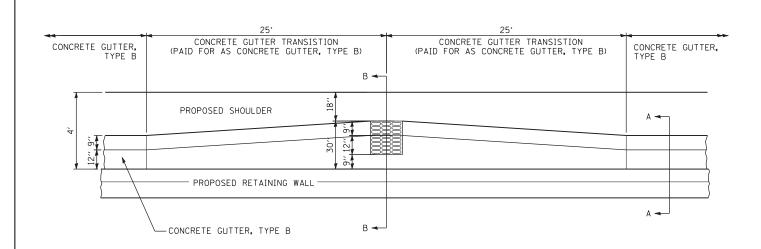
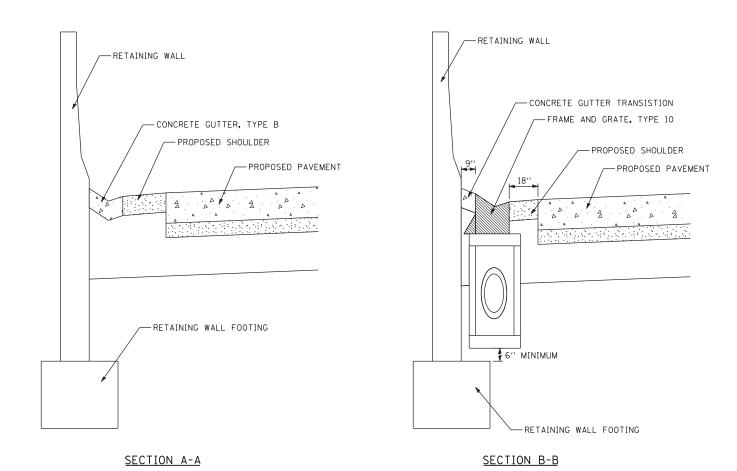
RIP RAP APRON



STONE RIPRAP DETAIL

28100107 - STONE RIPRAP, CLASS A4										
SHEET	LOCATION			PIPE	3D		w	MINIMUM	BEDDING	QUANTITY
	STATION	OFFSET	RT/LT	SIZE	(FT.)	(FT.)	(FT.)	THICKNESS	THICKNESS	(SQ. YD.)
	EX. CUMBERLAND AVE.			(IN.)	`` '.,	()	(· ··)	(IN.)	(IN.)	(54.15.)
DU-06	112+58	145'	RT	36"	9 FT	12 FT	17 FT	16"	6"	17
DU-06	114+70	435'	RT	15"	4 FT	8 FT	9 FT	16"	6"	6
DU-07	121+65	160'	RT	24"	6 FT	8 FT	11 FT	16"	6"	8
DU-08	121+73	157'	LT	12"	3 FT	6 FT	7 FT	16"	6"	3
TOTAL					•					34





CONCRETE GUTTER, TYPE B DETAIL

USER NAME = cgutowsk1 DESIGNED - GR REVISED DRAWN GR REVISED PLOT SCALE = 1:100 CHECKED - DT REVISED PLOT DATE = 2/18/2013 DATE - 2/18/2013 REVISED

EJM ENGINEERING, INC. 411 South Wells Street Suite 1000 Chicago, Illinois 60607

STATE OF ILLINOIS **DEPARTMENT OF TRANSPORTATION**

DRAINAGE DETAILS CUMBERLAND AVENUE AT I-90 SCALE: 1"=50" SHEET NO. OF SHEETS STA. TO STA.

DU-16 COUNTY TOTAL SHEET NO.

COOK 404 124 COUNTY SECTION 2746 1616B CONTRACT NO. 60J14