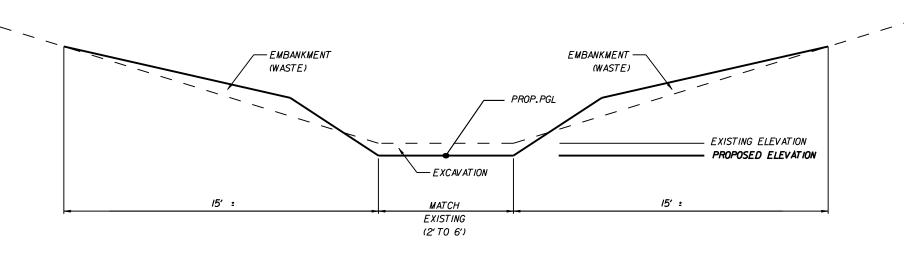
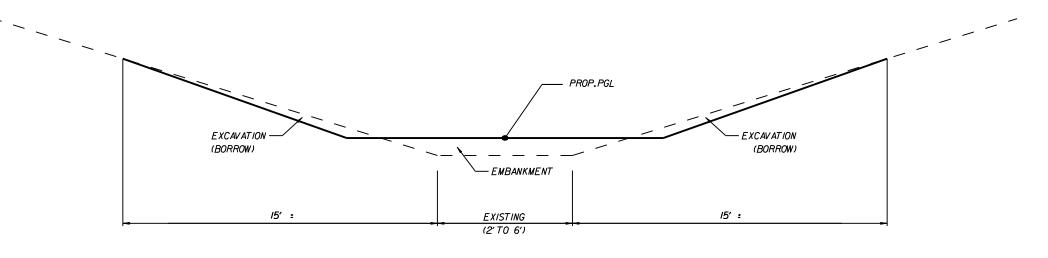
F.A.I. RTE.	SECTION	С		COUNTY		TOTAL	SHEET NO.	
72	(86-10)R	5-2	SCOTT		52	47		
STA.		TO STA.						
FEO. RO	ND DIST, NO.	ILLIN	OIS	FED.	AID	PROJECT	1	




CROSS SECTION VIEW
(CUT AREAS)

GRADE AND SHAPE DITCH TO THE PROPOSED PROFILE INCLUDED IN THE PLANS



<u>CROSS SECTION VIEW</u> (<u>FILL AREAS)</u>



ILLINOIS DEPARTMENT OF TRANSPORTATION

MISCELLANEOUS DETAILS

FAI 72 SECTION (86-10)RS-2 SCOTT COUNTY

SCALE: VERT, HORIZ, 1 NOT TO SCALE DATE: FEBURARY 26, 2003

DRAWN BY JJB
CHECKED BY V.IM