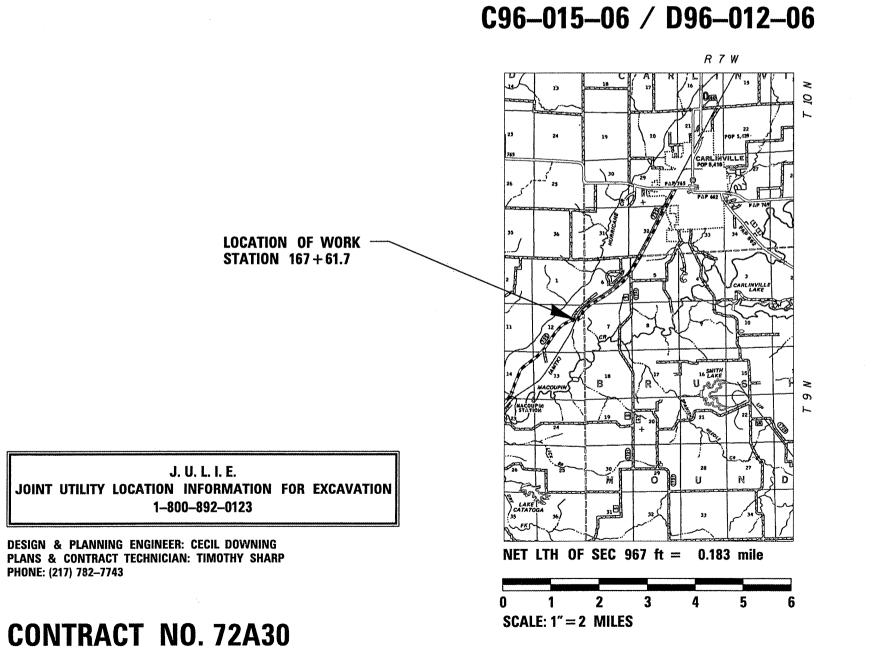
FOR INDEX OF SHEETS AND HIGHWAY STANDARDS, SEE SHEET 2.

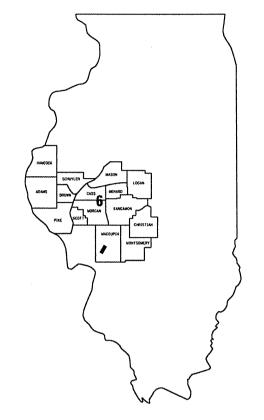
PHONE: (217) 782-7743

STATE OF ILLINOIS **DEPARTMENT OF TRANSPORTATION DIVISION OF HIGHWAYS**

PLANS FOR PROPOSED **CONTRACT MAINTENANCE** FAS ROUTE 735 (SHIPMAN BLACKTOP) SECTION 7RS-5 **MACOUPIN COUNTY**



CONTRACT: 72A30 SHEET 1 OF 10



LOCATION OF SECTION INDICATED THUS:

STATE OF ILLINOIS **DEPARTMENT OF TRANSPORTATION DIVISION OF HIGHWAYS**

PRINTED BY AUTHORITY OF THE STATE OF ILLINOIS

INDEX

- 1 COVER
- 2 INDEX/STANDARDS/SIGNATURES
- 3-4 QUANTITIES
 - 5 TYPICAL SECTIONS
 - 6 SCHEDULES
- 7 BUTT JOINT DETAILS
- 8-9 EXISTING STORM SEWER LAYOUT
- 10 WIDTH RESTRICTION SIGNAGE

STANDARDS

420601-04

420701-01

442101-05

606001 - 02

701001-01

701006-02

701011-01

701201-02

701306-01

701311-02

701316-03

702001 - 06

780001 - 01

781001-02

NOTES:

SIZE AND LOCATION OF PATCHES TO BE DETERMINED IN THE FIELD BY THE RESIDENT ENGINEER.

STATE OF ILLINOIS
DEPARTMENT OF TRANSPORTATION
DIVISION OF HIGHWAYS
DISTRICT 6

EXAMINED FROM 10 20 06
ENGINEER OF OPERATION

EXAMINED FEB 14 20 DCC

ENGINEER OF PROGRAM (IMPLEMENTATION

Wallis E Monte

INDEX/STANDARDS/SIGNATURES
FAS 735 (SHIPMAN BLACKTOP)
SECTION 7RS-5
MACOUPIN CONTY

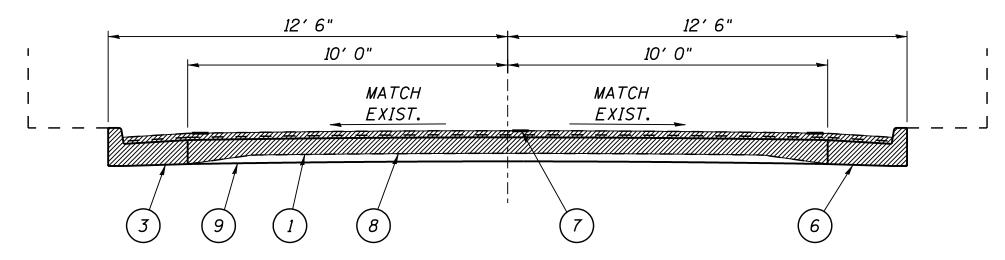
SUMMARY OF QUANTITIES			
0.055 110		// A T T	100% STATE
CODE NO.	ITEM	UNIT	JOOO TOTAL QTY
40600200	BITUMINOUS MATERIALS (PRIME COAT)	TON	0.7
40600300	AGGREGATE (PRIME COAT)	TON	3.6
40600895	CONSTRUCTING TEST STRIP	EACH	1
40600990	TEMPORARY RAMP	SQ YD	56
42001200	PAVEMENT FABRIC	SQ YD	356
44000030	BITUMINOUS SURFACE REMOVAL (VARIABLE DEPTH)	SQ YD	1,794
44001900	COMBINATION CURB AND GUTTER REMOVAL (SPECIAL)	FOOT	1,722
44004400	PAVEMENT REMOVAL (SPECIAL)	SQ YD	356
44200956	CLASS B PATCHES, TYPE II, 9 INCH	SQ YD	40
44213200	SAW CUTS	FOOT	252
60255500	MANHOLES TO BE ADJUSTED	EACH	1
60605000	COMBINATION CURB AND GUTTER, TYPE B-6.24	FOOT	1,722
67100100	MOBILIZATION	L SUM	1
70100100	TRAFFIC CONTROL AND PROTECTION STANDARD 701316	EACH	1
70100450	TRAFFIC CONTROL AND PROTECTION STANDARD 701201	L SUM	1

QUANTITIES FAS 735 (SHIPMAN BLACKTOP) SECTION 7RS-5 MACOUPIN COUNTY

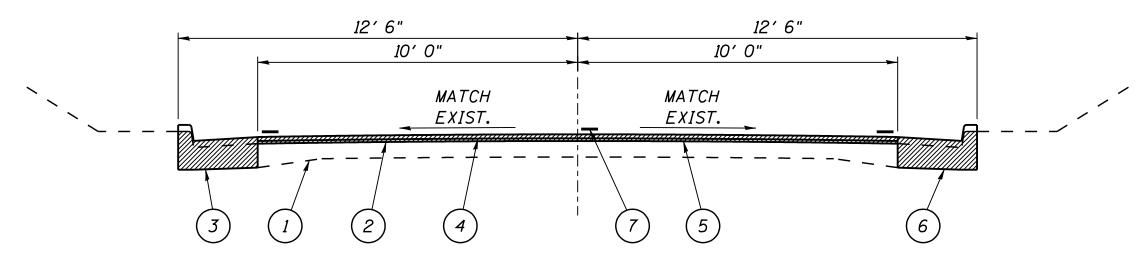
	SUMMARY OF QUANTITIES			
		ITEM	UNIT	100% STATE
CODE NO	CODE NO.			J 000
	70400460	TDA5510 00WTD04 AWD DD0750T10W CTAWDADD 70470C	1 6444	TOTAL QTY
	70100460	TRAFFIC CONTROL AND PROTECTION STANDARD 701306	L SUM	
	70103815	TRAFFIC CONTROL SURVEILLANCE	CAL DA	6
	70106500	TEMPORARY BRIDGE TRAFFIC SIGNALS	EACH	1
	70300100	SHORT-TERM PAVEMENT MARKING	FOOT	194
	70300230	TEMPORARY PAVEMENT MARKING - LINE 5"	FOOT	3,868
	70301000	WORK ZONE PAVEMENT MARKING REMOVAL	SQ FT	33
*	78001120	PAINT PAVEMENT MARKING - LINE 5"	FOOT	3,868
×	78100100	RAISED REFLECTIVE PAVEMENT MARKER	EACH	12
	78300100	PAVEMENT MARKING REMOVAL	SQ FT	283.4
	X4066414	BITUMINOUS CONCRETE SURFACE COURSE, SUPERPAVE, MIX C, N50	TON	151
	X4066765	LEVELING BINDER (MACHINE METHOD), SUPERPAVE N50	TON	98
	X7200201	WIDTH RESTRICTION SINGING	L SUM	1
	Z0017100	DOWEL BARS	EACH	136
	Z0075300	TIE BARS	EACH	64
	X0325250	PORTLAND CEMENT CONCRETE PAVEMENT 9" (SPECIAL)	SQ YD	356

QUANTITIES FAS 735 (SHIPMAN BLACKTOP) SECTION 7RS-5 MACOUPIN COUNTY

* SPECIALTY ITEMS



STA. 166+81.7 TO 168+41.7



STA. EQ. - 171+86.7bk = 173+60.0ah

STA. 162+20.7 TO 166+81.7 STA. 168+41.7 TO 171+86.7 STA. 173+60.0 TO 173+61.0

LEGEND

- 1 EXIST. P.C.C. PAVEMENT 9-6-9
- 2 EXIST. BITUMINOUS SURFACE REMOVAL VARIABLE DEPTH
- 3 EXIST. BARRIER CURB AND GUTTER (T.B.R.)
- 4 PROP. BITUMINOUS SURFACE COURSE, SUPERPAVE, MIX C, N50 1 1/2"
- 5 PROP. LEVELING BINDER (MACHINE METHOD), SUPERPAVE N50 1"
- 6 PROP. COMBINATION CURB AND GUTTER (B6.24)
- 7 PROP. PAINT PAVEMENT STRIPING LINE 5"
- 8 PROP. PAVEMENT REMOVAL (SPECIAL)
- 9 PROP. PORTLAND CEMENT CONCRETE PAVEMENT 9" (SPECIAL)

TYPICAL SECTIONS

FAS 735 (SHIPMAN BLACKTOP)

SECTION 7RS-5

MACOUPIN COUNTY

PAVEMENT MARKING SCHEDULE				
STATION	TYPE	PAINT PVT MK LINE 5 WHITE YELLOW		
STATION	TIFE			
LT & RT 162+20.7 TO 173+61.0	EDGE LINE	1,934 FT		
LT & RT 162+20.7 TO 173+61.0	NO PASS		1,934 FT	
TOTALS	1,934 FT	1,934 FT		

PORTLAND CEMENT CONCRETE PAVEMENT 9" (SPECIAL)			
STATION			
LT & RT 166+81.7 TO 168+41.7	356	SQ	ΥD
TOTALS	356	SQ	ΥD

CURB AND GUTTER REMOVAL	
STATION	
LT 164+33.2 TO 173+61.0	754 . 5 FT
RT 162+20.7 TO 173+61.0	967 FT
TOTALS	1,721.5

MANHOLES TO BE ADJUSTED		
STATION		
RT 5'-0" - STA. 168+30.0	1 EACH	
TOTALS	1 EACH	

COMBINATION CURB AND GUTTER . TYPE B-6.24	
STATION	
LT 164+33.2 TO 173+61.0	754.5 FT
RT 162+20.7 TO 173+61.0	967 FT
TOTALS	1,721.5 FT

PAVEMENT MARKING REMOVAL		
STATION		
LT & RT STA. 165+11.7 TO 166+71.7	141.7 SQ FT	
LT & RT STA. 168+41.7 TO 170+11.7	141.7 SQ FT	
TOTALS	283.4 SQ FT	

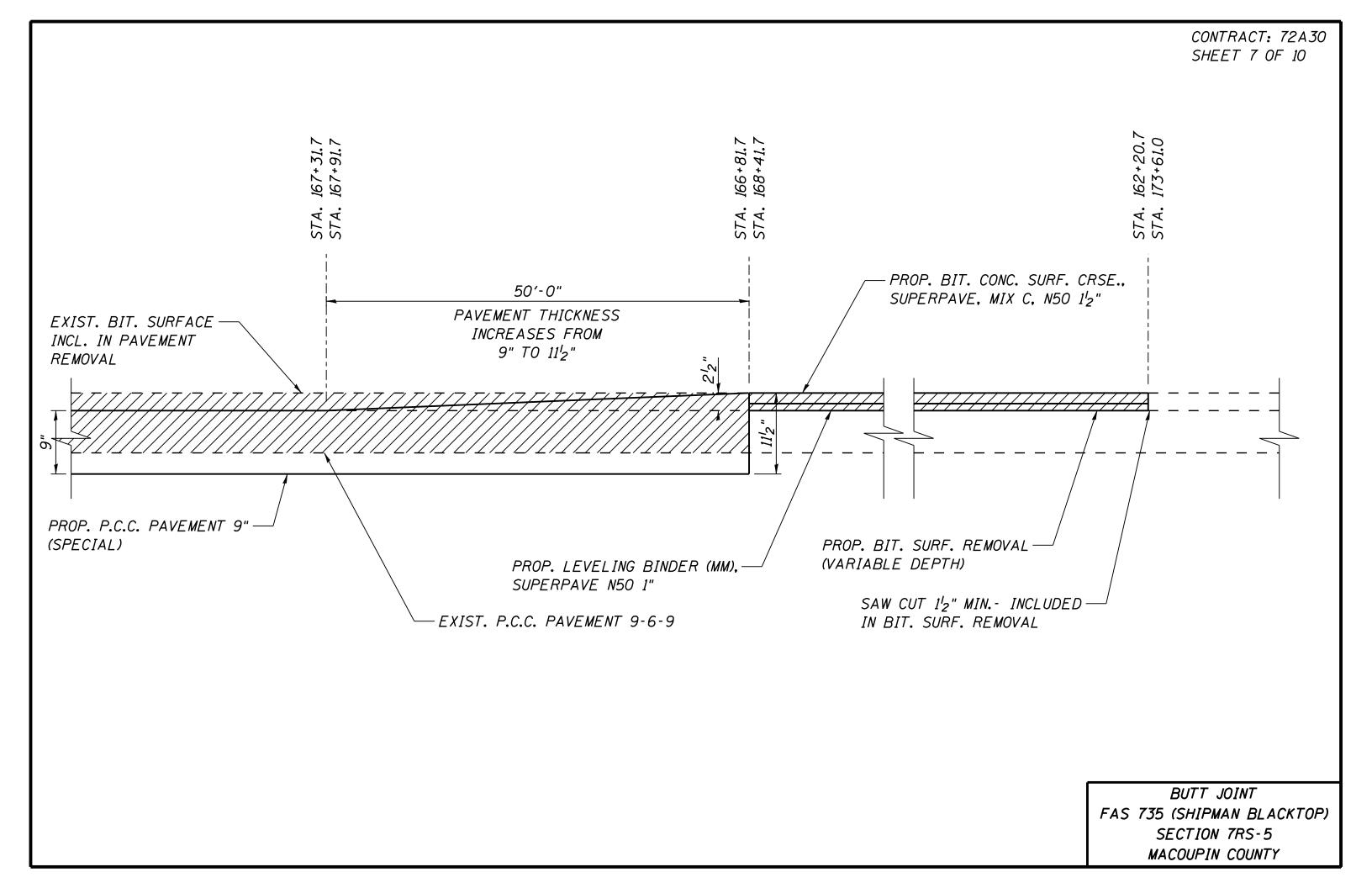
STA. EQ. 171+86.7bk = 173+60.0ah

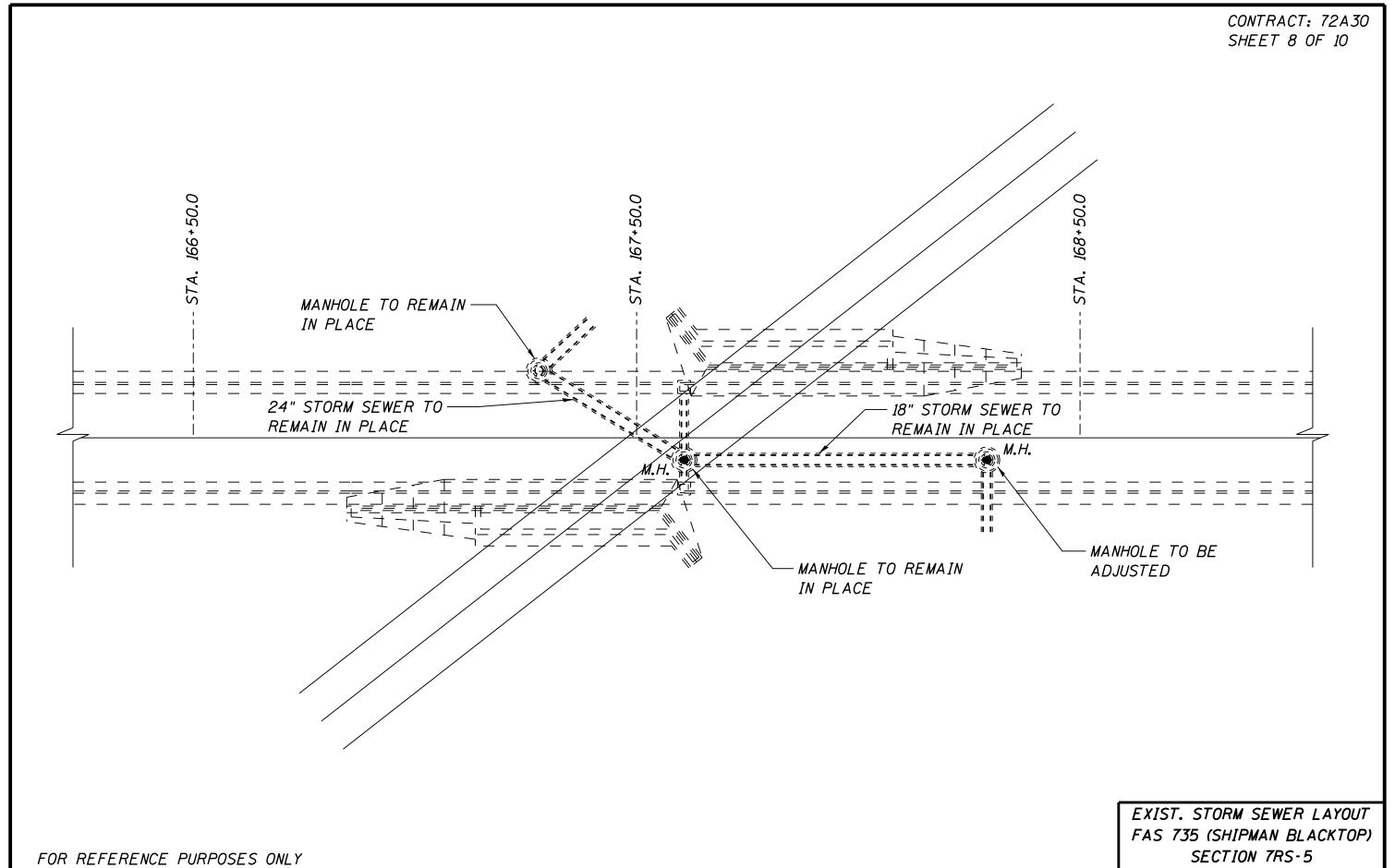
MIXTURE REQUIREMENTS			
THE FOLLOWING MIXTURE REQUIREMENTS ARE APPLICABLE FOR THIS PROJECT			
MIXTURE USE(S):	B.C. S.C., SUPER, MIX C, N50	LEV. BIND. (M.M), SUPER, N50	
AC/PG	PG 64-22	PG 64-22	
RAP %: (MAX)	15%	20%	
DESIGN AIR VOIDS:	4.0% 🛭 N DESIGN = 50	4.0% @ N DESIGN = 50	
MIXTURE COMP:	IL 9.5 OR 12.5	IL 9.5	
FRICTION AGG:	MIX "C"	N/A	

NOTES:

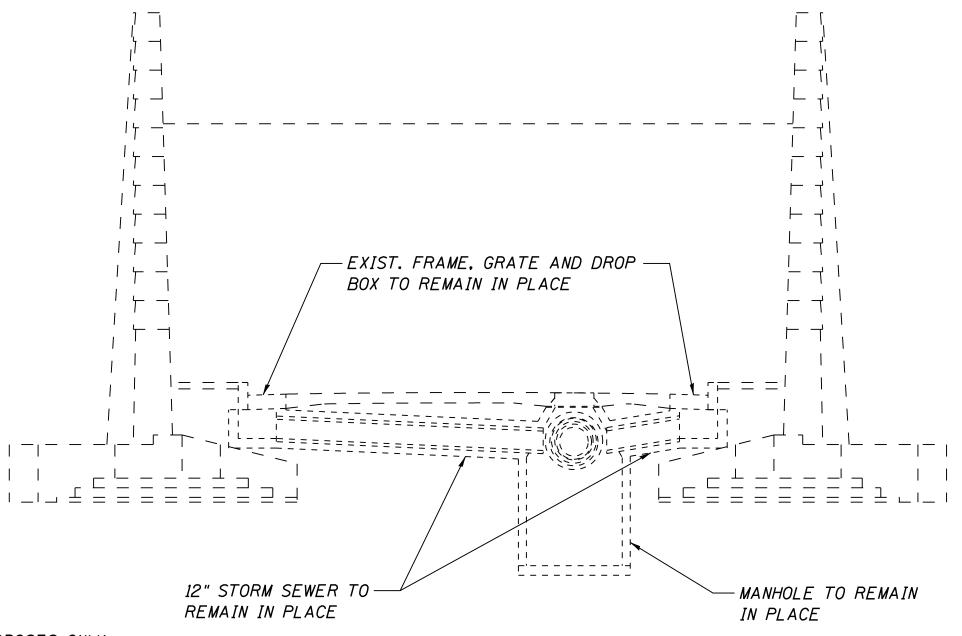
1. STATIONS ARE APPROXIMATE.

SCHEDULES
FAS 735 (SHIPMAN BLACKTOP)
SECTION 7RS-5
MACOUPIN COUNTY





SECTION 7RS-5 MACOUPIN COUNTY



EXIST. STORM SEWER LAYOUT
FAS 735 (SHIPMAN BLACKTOP)
SECTION 7RS-5
MACOUPIN COUNTY

FOR REFERENCE PURPOSES ONLY

CONTRACT: 72A30 SHEET 10 OF 10 48" **MAX WIDTH** 10'-6" 3.6 MILES MAX WIDTH AHEAD WHITE- *8D* ORANGE 6D _ MILES 24" WHITE AHEAD - 6D 2 REQUIRED PROJECT LOCATION STATION 167+61.7 MAX WIDTH X' - X" MILES AHEAD 7'-0" MIN. W12-2(0)-48 2 REQUIRED SEE TRAFFIC CONTROL PLAN IN THE SPECIAL PROVISION FOR LOCATIONS MAX WIDTH 10'-6" 11.3 MILES MAX WIDTH SIGNAGE AHEAD FAS 735 (SHIPMAN BLACKTOP)

SECTION 7RS-5 MACOUPIN COUNTY