FOR INDEX OF SHEETS, SEE SHEET NO. 2

STATE OF ILLINOIS

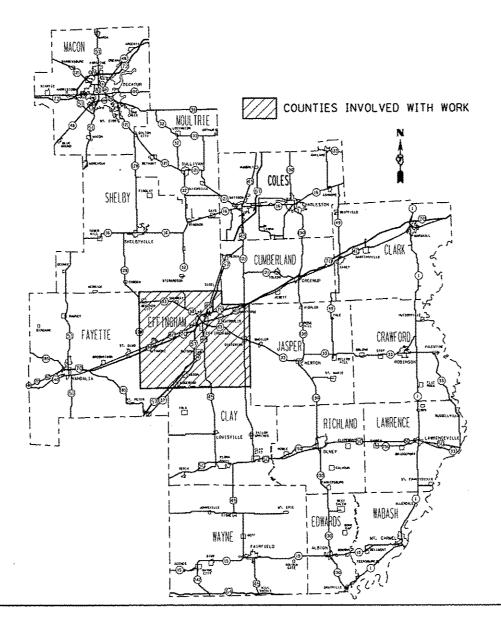
DEPARTMENT OF TRANSPORTATION

D-97-037-16

PROPOSED HIGHWAY PLANS

F.A.I. 57/70 (1-57/1-70)

SECTION D7 BRIDGE PAINTING 2017–4
BRIDGE PAINTING
EFFINGHAM COUNTY
C-97-068-16



ACATION OF SECTION INDICATED THUS:

STATE OF ILLINOIS
DEPARTMENT OF TRANSPORTATION

SUBMITTED FERUARY 3 20 17

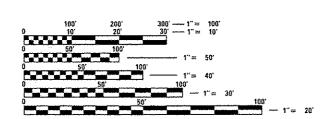
FREGIONAL ENGINEER

ENGINEER OF DESIGN AND ENVIRONMENT

MANY 24 20 17

DIRECTOR OF PROGRAM DEVELOPMENT

PRINTED BY THE AUTHORITY OF THE STATE OF ILLINOIS



FULL SIZE PLANS HAVE BEEN PREPARED USING STANDARD ENGINEERING SCALES. REDUCED SIZED PLANS WILL NOT CONFORM TO STANDARD SCALES. IN MAKING MEASUREMENTS ON REDUCED PLANS, THE ABOVE SCALES MAY BE USED.

J.U.L.I.E.
JOINT UTILITY LOCATION INFORMATION FOR EXCAVATION
1-800-892-0123
OR 811

PROJECT ENGINEER: TOM RONAN PROJECT MANAGER: BEN DETERS

PHONE: (217)-342-8361 CONTRACT NO. 74773

INDEX OF SHEETS

SHEET NO.	<u>ITEM</u>
1	COVER SHEET
2	INDEX OF SHEETS, GENERAL NOTES &, LOCATION DESCRIPTIONS
3	SUMMARY OF QUANTITIES
4-29	STRIPING AND TEMPORARY CONCRETE BARRIER DETAILS - LOCATION 1
¥ 30-42	EXISTING STRUCTURE PLANS

THE FOLLOWING STANDARDS ARE A PART OF THESE PLANS AND ARE INCLUDED AFTER SHEET NO. 37:

STD. NO.	DESCRIPTION
000001-06	STANDARD SYMBOLS, ABBREVIATIONS AND PATTERNS
701101-05	OFF-ROAD OPERATIONS, MULTILANE, 15' TO 24" FROM PAVEMENT EDGE
701106-02	OFF-RD OPERATIONS, MULTILANE, MORE THAN 15' AWAY
701400-09	APPROACH TO LANE CLOSURE, FREEWAY/EXPRESSWAY
701401-10	LANE CLOSURE, FREEWAY/EXPRESSWAY
701402-12	LANE CLOSURE, FREEWAY/EXPRESSWAY, WITH BARRIER
701411-09	LANE CLOSURE, MULTILANE, AT ENTRANCE OR EXIT RAMP, FOR SPEEDS >= 45MPH
701428-01	TRAFFIC CONTROL SETUP REMOVAL FREEWAY/EXPRESSWAY
701446-08	TWO LANE CLOSURE, FREEWAY/EXPRESSWAY
701456-04	PARTIAL EXIT RAMP CLOSURE FREEWAY/EXPRESSWAY
701901-06	TRAFFIC CONTROL DEVICES
704001-08	TEMPORARY CONCRETE BARRIER

* INCLUDES SHEET 34A.

BRIDGE LOCATION DESCRIPTIONS

LOCATION *1

ROUTE: FAP 174 MARKED: ILL 32/33 SECTION: 25-3HBY-21 STATION: 2200+72.84 & 2201+40.43 STRUCTURE NUMBERS: 025-0034 & 025-6007

TYPE OF BRIDGE: S.N. 025-0034: Wide Flange I Beams-4 Spans (13 Beams) S.N. 025-6007: Wide Flange I Beams-2 Spans (2 Beams) LOCATION: Illinois Routes 32/33 Interchange in Effingham FEATURE CARRIED/SPANNED: ILL 32/33 over I-57/70

COLOR OF THE FINISH COAT SHALL BE GRAY, MUNSELL 58 7/1.

Cleaning and painting of the existing structural steel shall be as specified in the special provision for "Cleaning and Painting Existing Steel Structures". All structural steel, including beams, bearings, seismic restraints, and diaphragms, shall be cleaned by SSPC-SP10- Near White Metal Blast Cleaning.

The designated areas cleaned per Near White Metal Blast Cleaning - SSPC-SP10 shall be painted according to the requirements of Point System 1 - 0Z/E/U.

Four air monitors will be required at this location.

THE "STANDARD SPECIFICATIONS FOR ROAD AND BRIDGE CONSTRUCTION" ADOPTED APRIL 1, 2016: THE SUPPLEMENTAL SPECIFICATIONS THE RECURRING SPECIAL PROVISIONS, AND THE SPECIAL PROVISIONS INCLUDED IN THE PROPOSAL.

THE PROPOSED PROJECT IS LOCATED AT 2 LOCATIONS IN EFFINGHAM COUNTY IN DISTRICT 7.

GENERAL NOTES

THIS SECTION SHALL BE CONSTRUCTED IN ACCORDANCE WITH THE PLANS.

THE WORK INCLUDED IN THIS SECTION CONSISTS OF CLEANING AND PAINTING THE BRIDGES AS SPECIFIED IN THE PLANS AND SPECIAL PROVISIONS.

THE STRUCTURAL STEEL SHALL BE CLEANED AND PAINTED AS SPECIFIED IN THE SPECIAL PROVISIONS.

ALL DECK DRAINS SHALL BE PAINTED ACCORDING TO THE REQUIREMENTS OF PAINT SYSTEM I - OZ/E/U, ANY DAMAGE CAUSED BY THE CONTRACTOR SHALL BE REPAIRED AT THEIR OWN EXPENSE AND NO ADDITIONAL COMPENSATION WILL BE ALLOWED.

ONLY STRUCTURAL STEEL IS TO BE PAINTED. ALL OTHER SURFACES WILL BE PROTECTED FROM BEING PAINTED. ALL PAINT AND OVERSPRAY WILL BE REMOVED AT THE CONTRACTOR'S EXPENSE.

THE SSPC OPI AND OPZ PAINTING CONTRACTOR CERTIFICATION WILL BE REQUIRED FOR THIS PROJECT.

REMOVAL OF TEMPORARY CONCRETE BARRIER FROM THE PROJECT SITE SHALL BE CONSIDERED INCLUDED IN THE PAY ITEM TEMPORARY CONCRETE BARRIER AND NO ADDITIONAL COMPENSATION WILL BE ALLOWED.

LOCATION #2

ROUTE: TR 157 MARKED: TR 157 SECTION: 25-7HB-2 STATION: 4889+51.30 STRUCTURE NUMBERS: 025-0060

TYPE OF BRIDGES: Wide Flange I Beams-4 Spans (5 Beams) LOCATION: 2 miles south of the southwest tri-level FEATURE CARRIED/SPANNED: TR 157 over I-67

COLOR OF THE FINISH COAT SHALL BE GRAY, MUNSELL 5B 7/1.

Cleaning and painting of the existing structural steel shall be as specified in the special provision for "Cleaning and Painting Existing Steel Structures". All structural steel, including beams, bearings and diaphragms, shall be cleaned by SSPC-SP10- Near White Metal Blast Cleaning.

The designated areas cleaned per Near White Metal Blast Cleaning - SSPC-SP10 shall be painted according to the requirements of Point System 1 - 0Z/E/U.

No air manitors will be required at this location.

STATE OF ILLINOIS
DEPARTMENT OF TRANSPORTATION

INDEX OF SHEETS, GENERAL NOTES
AND BRIDGE LOCATIONS

SCALE: N/A SHEET 1 OF 1 SHEETS STA. TO STA. | ILLINOIS FED. AID PROJECT

	SUMMARY OF QUANTITIES				TRUCTION TYP	E CODE	 	SUMMARY OF QUANTITIES				CONSTRUCTION TYPE CODE		
ODE NO	ITEM UP QUANTITIES	UNIT	TOTAL OUANTITIES	URBAN 0014	RURAL 0014		CODE NO	ITEM	UNIT	TOTAL OUANTITIES	URBAN 0014	RURAL 0014	· · · · · ·	
7100100	MOBILIZATION	LSUM	1	0.75	0.2	University of the second	X7010410	SPEED DISPLAY TRAILER	CAL MO	3	2	1		
***************************************										-				
0100207	TRAFFIC CONTROL AND PROTECTION, STANDARD	EACH	2	1	1		x7015005	CHANGEABLE MESSAGE SIGN	CAL DA	28	28		······································	
	701402						X7040125	PINNING TEMPORARY CONCRETE BARRIER	EACH	324	204	120		
0100420	TRAFFIC CONTROL AND PROTECTION, STANDARD	EACH	3	3										
	701411					district Annual	Z0007112	CONTAINMENT AND DISPOSAL OF LEAD PAINT	LSUM	1	0.75	0.25		
0100800	TRAFFIC CONTROL AND PROTECTION, STANDARD	LSUM	1		1	Action 1-1-1-1-1-1-1-1-1-1-1-1-1-1-1-1-1-1-1-		CLEANING RESIDUES						
	701401						Z0010501	CLEANING AND PAINTING STEEL BRIDGE NO. 1	LSUM	1	1			
70100925	TRAFFIC CONTROL AND PROTECTION, STANDARD	LSUM	· ·	1			70010502	CLEANING AND PAINTING STEEL BRIDGE NO. 2	LSUM	1	-			
0100825	701456	2.30%	<u> </u>	*	****									
							Z0010503	CLEANING AND PAINTING STEEL BRIDGE NO. 3	LSUM	1		1		
70107007	PAVEMENT MARKING BLACKOUT TAPE, 7"	FOOT	20455	20455		Table Control of the								
70300150	SHORT TERM PAVEMENT MARKING REMOVAL	SO FT	11933	11933		100 mm m m m m m m m m m m m m m m m m m								
70400100	TEMPORARY CONCRETE BARRIER	FOOT	1012.5	737.5	275									
70400200	RELOCATE TEMPORARY CONCRETE BARRIER	FOOT	2087.5	1262.5	825									
	,													
0600250	IMPACT ATTENUATORS, TEMPORARY (NON- REDIRECTIVE), TEST LEVEL 3	EACH	3	2	1	At 100 100 100 100 100 100 100 100 100 10	Variation and design a						ense verhand die deuerhaden fer	
	NEW AND LATERY LEGIT BETHE	г елина-Македон-Мakedon-Make					And and Andreas are series							
70600350	IMPACT ATTENUATORS, RELOCATE (NON-	EACH	7	4	3									
	REDIRECTIVE), TEST LEVEL 3			en.	Arminath Arm								······································	

1/

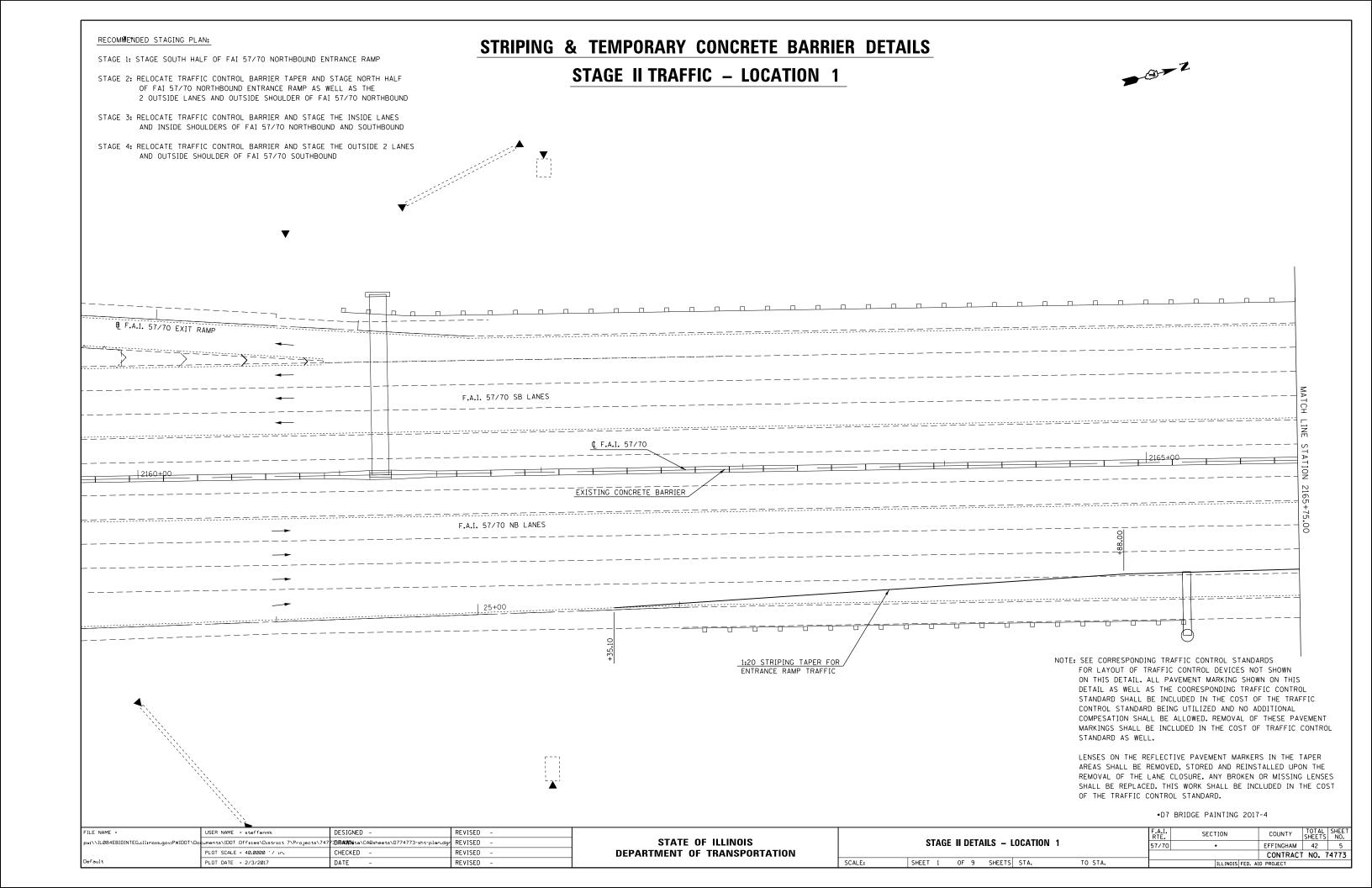
. D7 BRIDGE PAINTING 2017-4 COUNTY TOTAL SHEET NO.

FINE SHEETS NO.

FINE SHEETS NO.

CONTRACT NO. 74773 F.A. RTE. 57/70 SECTION FILE NAME . STATE OF ILLINOIS SUMMARY OF QUANTITIES DEPARTMENT OF TRANSPORTATION PLOT SCALE * 188.8888 '/ in. PLOT DATE * 2/3/2817 REVISED -CHECKED ~ SCALE: N/A SHEET 1 OF 1 SHEETS STA. TO STA. REVISED -DATE

RECOMMENDED STAGING PLAN: STRIPING & TEMPORARY CONCRETE BARRIER DETAILS STAGE 1: STAGE SOUTH HALF OF FAI 57/70 NORTHBOUND ENTRANCE RAMP STAGE I TRAFFIC - LOCATION 1 STAGE 2: RELOCATE TRAFFIC CONTROL BARRIER TAPER AND STAGE NORTH HALF OF FAI 57/70 NORTHBOUND ENTRANCE RAMP AS WELL AS THE 2 OUTSIDE LANES AND OUTSIDE SHOULDER OF FAI 57/70 NORTHBOUND STAGE 3: RELOCATE TRAFFIC CONTROL BARRIER AND STAGE THE INSIDE LANES AND INSIDE SHOULDERS OF FAI 57/70 NORTHBOUND AND SOUTHBOUND STAGE 4: RELOCATE TRAFFIC CONTROL BARRIER AND STAGE THE OUTSIDE 2 LANES AND OUTSIDE SHOULDER OF FAI 57/70 SOUTHBOUND STA. 2200+73.51 F.A.I. 57/70 = STA. 177+72.95 ¢ KELLER DRIVE F.A.I. 57/70 SB LANES ¢ F.A.I. 57/70 EXISTING CONCRETE BARRIER F.A.I. 57/70 NB LANES EXISTING CONCRETE BARRIER ANCHORED TEMPORARY CONCRETE BARRIER TEMPORARY CONCRETE BARRIER TO BE PINNED 610+00 TEMPORARY CONCRETE BARRIER PINNING TRANSITION (2 SEGMENTS) ANCHORED TEMPORARY STRIPING TAPER ENDS CONCRETE BARRIER STATION 613+77.70 NOTE: SEE CORRESPONDING TRAFFIC CONTROL STANDARDS FOR LAYOUT OF TRAFFIC CONTROL DEVICES NOT SHOWN ON THIS DETAIL. ALL PAVEMENT MARKING SHOWN ON THIS DETAIL AS WELL AS THE COORESPONDING TRAFFIC CONTROL STANDARD SHALL BE INCLUDED IN THE COST OF THE TRAFFIC CONTROL STANDARD BEING UTILIZED AND NO ADDITIONAL COMPESATION SHALL BE ALLOWED. REMOVAL OF THESE PAVEMENT MARKINGS SHALL BE INCLUDED IN THE COST OF TRAFFIC CONTROL STANDARD AS WELL. LENSES ON THE REFLECTIVE PAVEMENT MARKERS IN THE TAPER AREAS SHALL BE REMOVED, STORED AND REINSTALLED UPON THE REMOVAL OF THE LANE CLOSURE. ANY BROKEN OR MISSING LENSES TEMPORARY CONCRETE BARRIER SHALL BE REPLACED. THIS WORK SHALL BE INCLUDED IN THE COST OF THE TRAFFIC CONTROL STANDARD. IMPACT ATTENUATORS, TEMPORARY (NON-REDIRECTIVE) TEST LEVEL 3 *D7 BRIDGE PAINTING 2017-4 FILE NAME USER NAME = steffenmk DESIGNED -REVISED STATE OF ILLINOIS STAGE I DETAILS - LOCATION 1 w:\\ILØ84EBIDINTEG.illino ments\IDOT Offices\District 7\Projects\747 3NRANNita\CADsheets\D774773-sht-plan. REVISED EFFINGHAM 42 4 CHECKED REVISED **DEPARTMENT OF TRANSPORTATION** CONTRACT NO. 74773 SHEET 1 OF 1 SHEETS STA. TO STA. PLOT DATE = 2/3/2017 REVISED DATE



STAGE 1: STAGE SOUTH HALF OF FAI 57/70 NORTHBOUND ENTRANCE RAMP

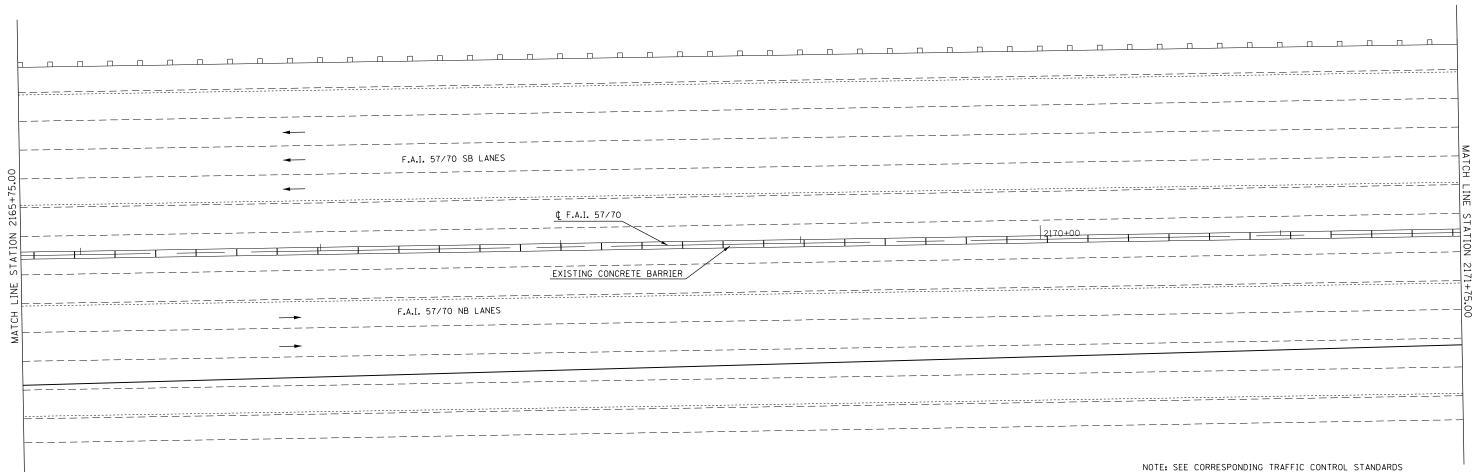
- STAGE 2: RELOCATE TRAFFIC CONTROL BARRIER TAPER AND STAGE NORTH HALF OF FAI 57/70 NORTHBOUND ENTRANCE RAMP AS WELL AS THE 2 OUTSIDE LANES AND OUTSIDE SHOULDER OF FAI 57/70 NORTHBOUND
- STAGE 3: RELOCATE TRAFFIC CONTROL BARRIER AND STAGE THE INSIDE LANES AND INSIDE SHOULDERS OF FAI 57/70 NORTHBOUND AND SOUTHBOUND
- STAGE 4: RELOCATE TRAFFIC CONTROL BARRIER AND STAGE THE OUTSIDE 2 LANES AND OUTSIDE SHOULDER OF FAI 57/70 SOUTHBOUND

STRIPING & TEMPORARY CONCRETE BARRIER DETAILS STAGE II TRAFFIC - LOCATION 1





x -- x — x — x — x — x



FOR LAYOUT OF TRAFFIC CONTROL DEVICES NOT SHOWN ON THIS DETAIL. ALL PAVEMENT MARKING SHOWN ON THIS DETAIL AS WELL AS THE COORESPONDING TRAFFIC CONTROL STANDARD SHALL BE INCLUDED IN THE COST OF THE TRAFFIC CONTROL STANDARD BEING UTILIZED AND NO ADDITIONAL COMPESATION SHALL BE ALLOWED. REMOVAL OF THESE PAVEMENT MARKINGS SHALL BE INCLUDED IN THE COST OF TRAFFIC CONTROL STANDARD AS WELL.

LENSES ON THE REFLECTIVE PAVEMENT MARKERS IN THE TAPER AREAS SHALL BE REMOVED, STORED AND REINSTALLED UPON THE REMOVAL OF THE LANE CLOSURE. ANY BROKEN OR MISSING LENSES SHALL BE REPLACED. THIS WORK SHALL BE INCLUDED IN THE COST OF THE TRAFFIC CONTROL STANDARD.

*D7 BRIDGE PAINTING 2017-4

Default	PLOT DATE = 2/3/2017	DATE -	REVISED -	1
	PLOT SCALE = 40.0000 '/ in.	CHECKED -	REVISED -	
pw:\\IL084EBIDINTEG.:1ll:nois.gov:PWIDOT\Do	cuments\IDOT Offices\District 7\Projects\747	3DRAMN ta\CAÐsheets\D774773-sht-plan.dgr	REVISED -	
FILE NAME =	USER NAME = steffenmk	DESIGNED -	REVISED -	

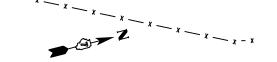
STATE ()F ILLINOIS
DEPARTMENT OF	TRANSPORTATION

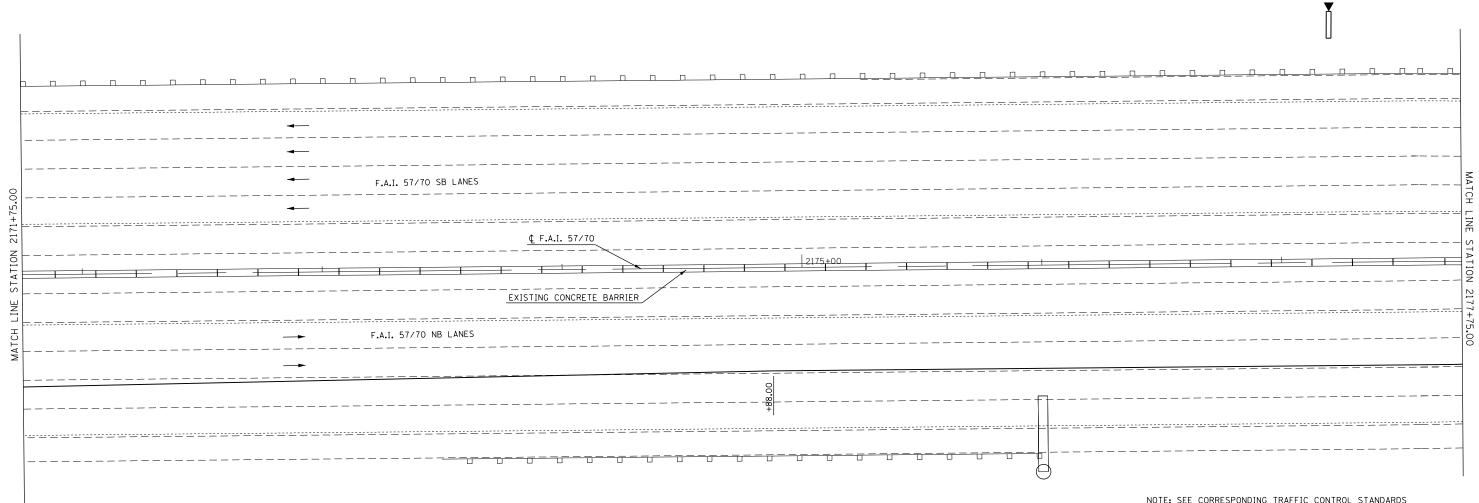
SCALE:

	F.A.I. RTE.	SECTION	COUNTY	TOTAL SHEETS	SHEET NO.
STAGE II DETAILS – LOCATION 1	57/70	•	EFFINGHAM	42	6
			CONTRACT	NO. 7	4773
SHEET 2 OF 9 SHEETS STA. TO STA.		TILINOIS EED A	n ppn iect		-

- STAGE 1: STAGE SOUTH HALF OF FAI 57/70 NORTHBOUND ENTRANCE RAMP
- STAGE 2: RELOCATE TRAFFIC CONTROL BARRIER TAPER AND STAGE NORTH HALF
 OF FAI 57/70 NORTHBOUND ENTRANCE RAMP AS WELL AS THE
 2 OUTSIDE LANES AND OUTSIDE SHOULDER OF FAI 57/70 NORTHBOUND
- STAGE 3: RELOCATE TRAFFIC CONTROL BARRIER AND STAGE THE INSIDE LANES
 AND INSIDE SHOULDERS OF FAI 57/70 NORTHBOUND AND SOUTHBOUND
- STAGE 4: RELOCATE TRAFFIC CONTROL BARRIER AND STAGE THE OUTSIDE 2 LANES AND OUTSIDE SHOULDER OF FAI 57/70 SOUTHBOUND

STRIPING & TEMPORARY CONCRETE BARRIER DETAILS STAGE II TRAFFIC – LOCATION 1





NOTE: SEE CORRESPONDING TRAFFIC CONTROL STANDARDS
FOR LAYOUT OF TRAFFIC CONTROL DEVICES NOT SHOWN
ON THIS DETAIL. ALL PAVEMENT MARKING SHOWN ON THIS
DETAIL AS WELL AS THE COORESPONDING TRAFFIC CONTROL
STANDARD SHALL BE INCLUDED IN THE COST OF THE TRAFFIC
CONTROL STANDARD BEING UTILIZED AND NO ADDITIONAL
COMPESATION SHALL BE ALLOWED. REMOVAL OF THESE PAVEMENT
MARKINGS SHALL BE INCLUDED IN THE COST OF TRAFFIC CONTROL
STANDARD AS WELL.

LENSES ON THE REFLECTIVE PAVEMENT MARKERS IN THE TAPER AREAS SHALL BE REMOVED, STORED AND REINSTALLED UPON THE REMOVAL OF THE LANE CLOSURE. ANY BROKEN OR MISSING LENSES SHALL BE REPLACED. THIS WORK SHALL BE INCLUDED IN THE COST OF THE TRAFFIC CONTROL STANDARD.

TO STA.

*D7 BRIDGE PAINTING 2017-4

Default	PLOT DATE = 2/3/2017	DATE -	REVISED	=	
	PLOT SCALE = 40.0000 '/ in.	CHECKED -	REVISED	=	1
pw:\\IL084EBIDINTEG.:1l1:no:s.gov:PWIDOT\Do	cuments\IDOT Offices\District 7\Projects\747	3DRAMN ta\CAÐsheets\D774773-sht-plan.dgr	REVISED	=	1
FILE NAME =	USER NAME = steffenmk	DESIGNED -	REVISED	=	

STATE OF ILLINOIS DEPARTMENT OF TRANSPORTATION

		STA	GE II	DE	TAILS –	LOCATION	1
SCALE:	SHEET	3	OF	9	SHEETS	STA.	

	ILLINOIS F	ED. AI	D PROJECT		
			CONTRACT	NO. 7	477
57/70	•	EFFINGHAM	42	7	
F.A.I. RTE.	SECTION	COUNTY	TOTAL SHEETS	SHE	

FILE NAME =

w:\\ILØ84EBIDINTEG.ıllıno

STAGE 1: STAGE SOUTH HALF OF FAI 57/70 NORTHBOUND ENTRANCE RAMP

- STAGE 2: RELOCATE TRAFFIC CONTROL BARRIER TAPER AND STAGE NORTH HALF
 OF FAI 57/70 NORTHBOUND ENTRANCE RAMP AS WELL AS THE
 2 OUTSIDE LANES AND OUTSIDE SHOULDER OF FAI 57/70 NORTHBOUND
- STAGE 3: RELOCATE TRAFFIC CONTROL BARRIER AND STAGE THE INSIDE LANES
 AND INSIDE SHOULDERS OF FAI 57/70 NORTHBOUND AND SOUTHBOUND
- STAGE 4: RELOCATE TRAFFIC CONTROL BARRIER AND STAGE THE OUTSIDE 2 LANES AND OUTSIDE SHOULDER OF FAI 57/70 SOUTHBOUND

DESIGNED -

CHECKED

DATE

73NRADWDsta\CADsheets\D774773-sht-plan.

USER NAME = steffenmk

PLOT DATE = 2/3/2017

ments\IDOT Offices\District 7\Projects\747

REVISED

REVISED

REVISED

REVISED

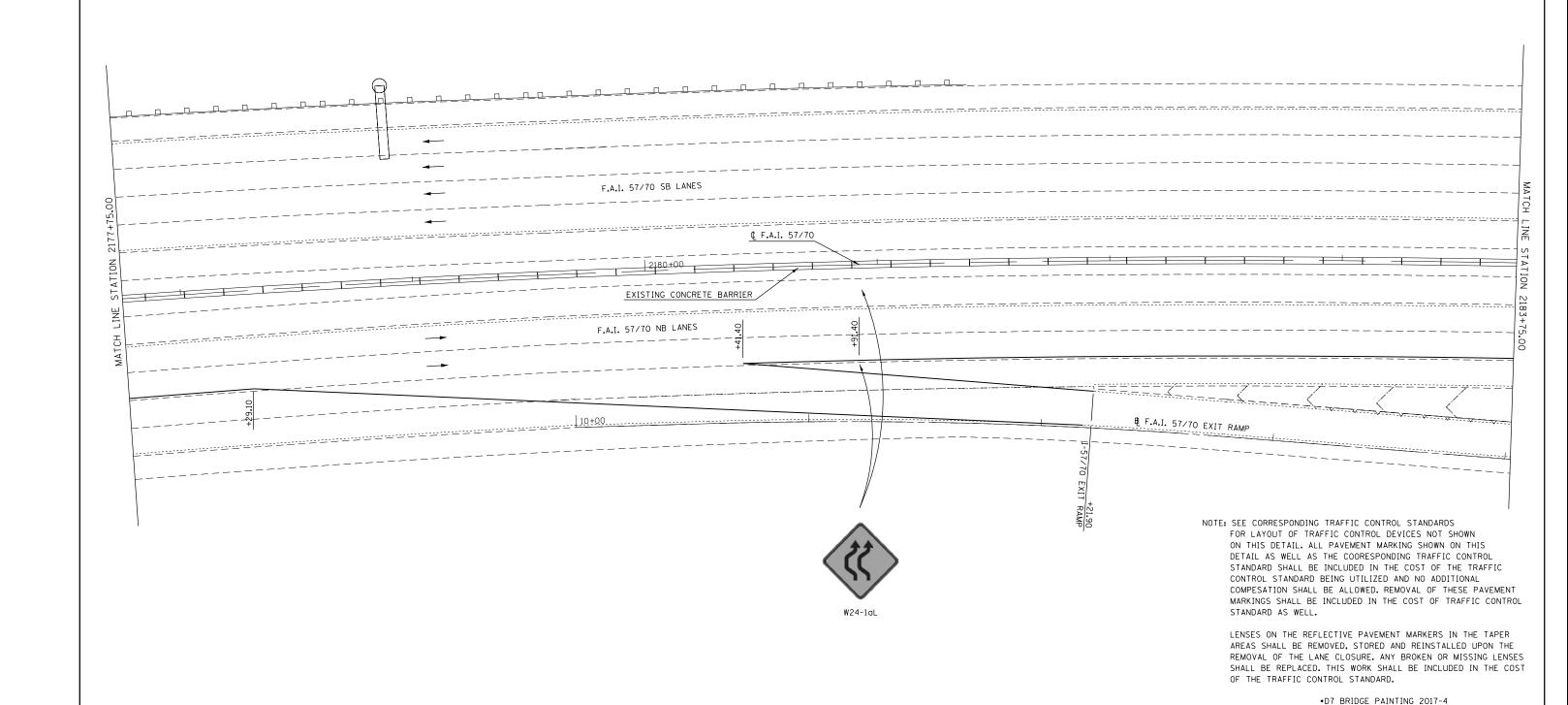
STRIPING & TEMPORARY CONCRETE BARRIER DETAILS STAGE II TRAFFIC – LOCATION 1



COUNTY SHEETS NO.

EFFINGHAM 42 8

CONTRACT NO. 74773



STATE OF ILLINOIS

DEPARTMENT OF TRANSPORTATION

STAGE II DETAILS - LOCATION 1

TO STA.

SHEET 4 OF 9 SHEETS STA.

SCALE:

FILE NAME =

w:\\IL084EBIDINTEG.illin

- STAGE 1: STAGE SOUTH HALF OF FAI 57/70 NORTHBOUND ENTRANCE RAMP
- STAGE 2: RELOCATE TRAFFIC CONTROL BARRIER TAPER AND STAGE NORTH HALF
 OF FAI 57/70 NORTHBOUND ENTRANCE RAMP AS WELL AS THE
 2 OUTSIDE LANES AND OUTSIDE SHOULDER OF FAI 57/70 NORTHBOUND
- STAGE 3: RELOCATE TRAFFIC CONTROL BARRIER AND STAGE THE INSIDE LANES
 AND INSIDE SHOULDERS OF FAI 57/70 NORTHBOUND AND SOUTHBOUND
- STAGE 4: RELOCATE TRAFFIC CONTROL BARRIER AND STAGE THE OUTSIDE 2 LANES AND OUTSIDE SHOULDER OF FAI 57/70 SOUTHBOUND

DESIGNED -

CHECKED

DATE

3NRANNita\CADsheets\D774773-sht-plan.

USER NAME = steffenmk

PLOT DATE = 2/3/2017

ments\IDOT Offices\District 7\Projects\747

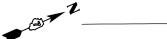
REVISED

REVISED

REVISED

REVISED

STRIPING & TEMPORARY CONCRETE BARRIER DETAILS STAGE II TRAFFIC – LOCATION 1



OF THE TRAFFIC CONTROL STANDARD.

TO STA.

STAGE II DETAILS - LOCATION 1

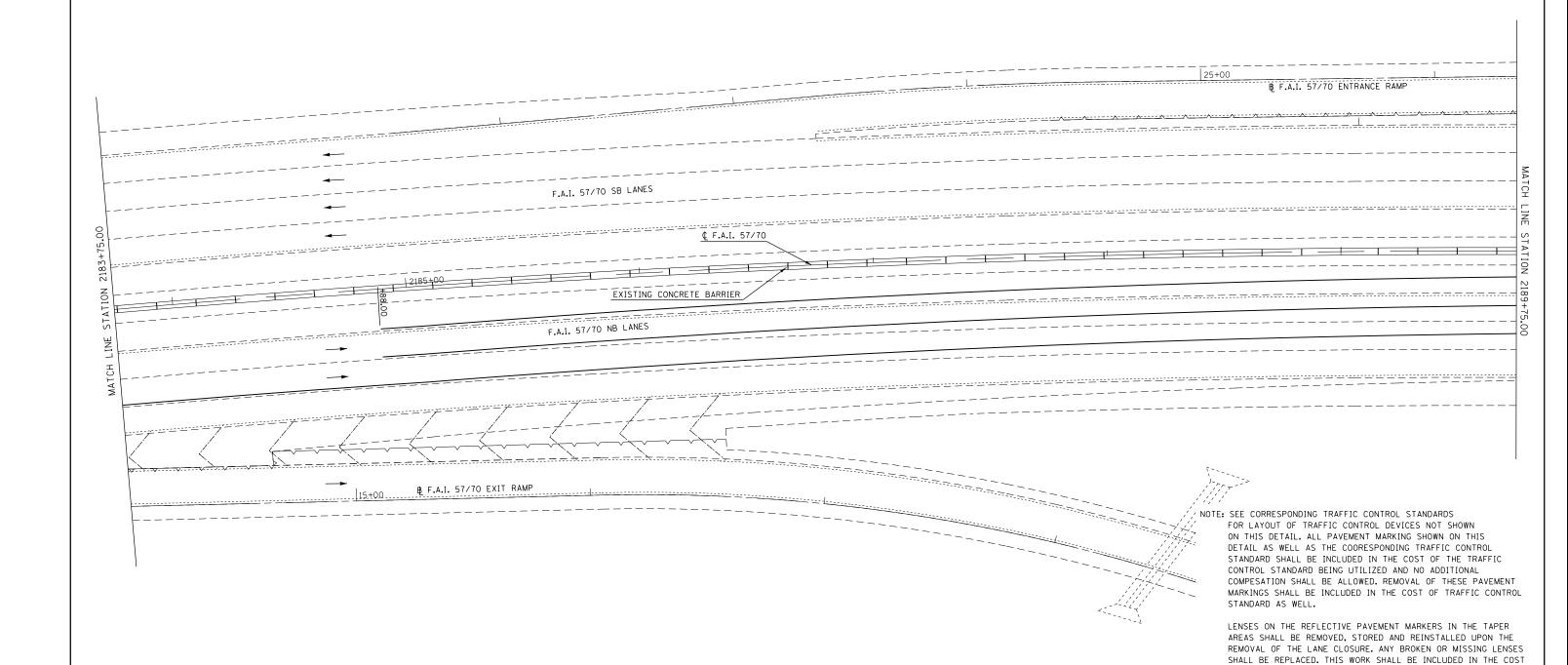
SHEET 5 OF 9 SHEETS STA.

SCALE:

*D7 BRIDGE PAINTING 2017-4

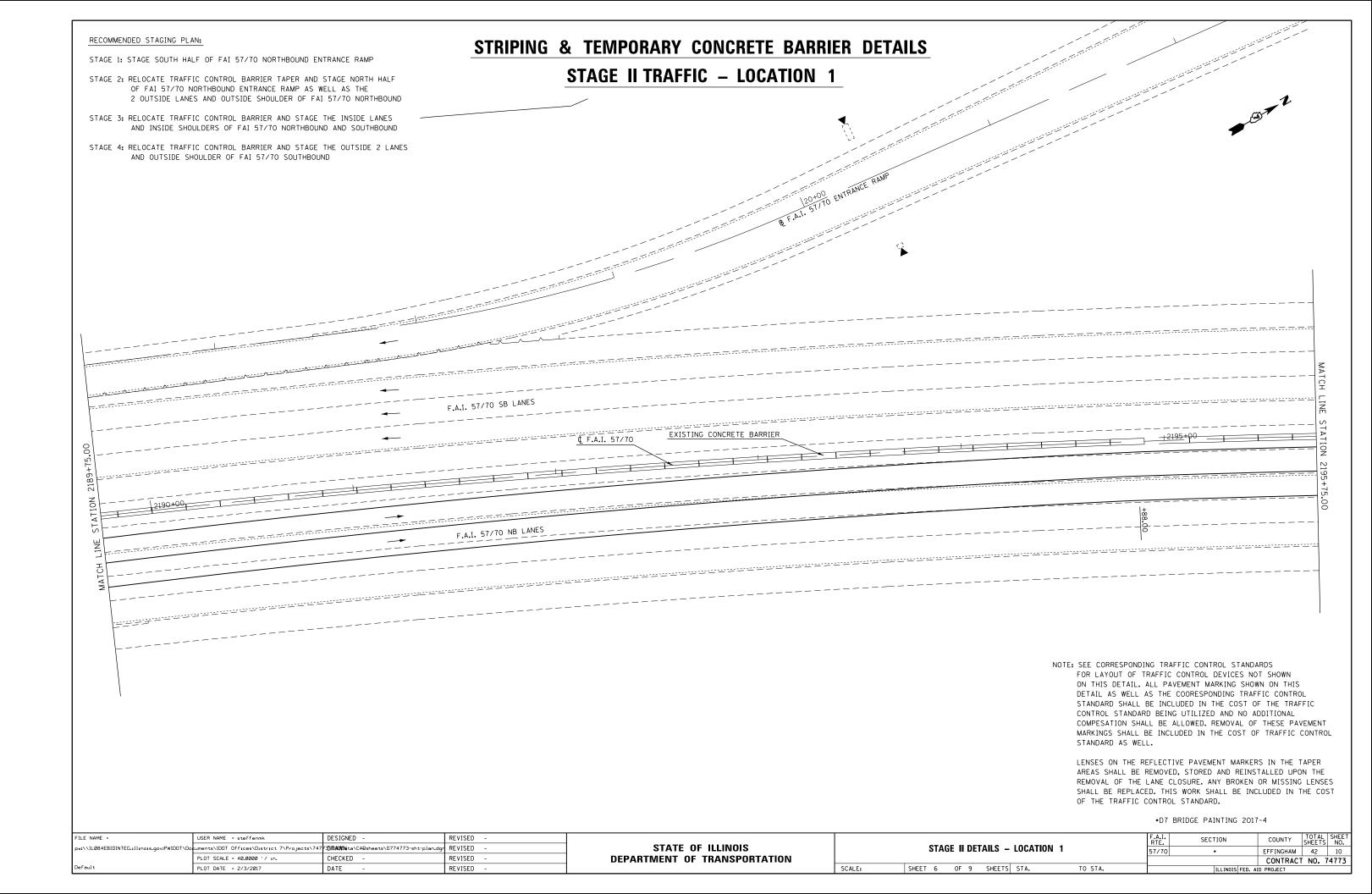
EFFINGHAM 42 9

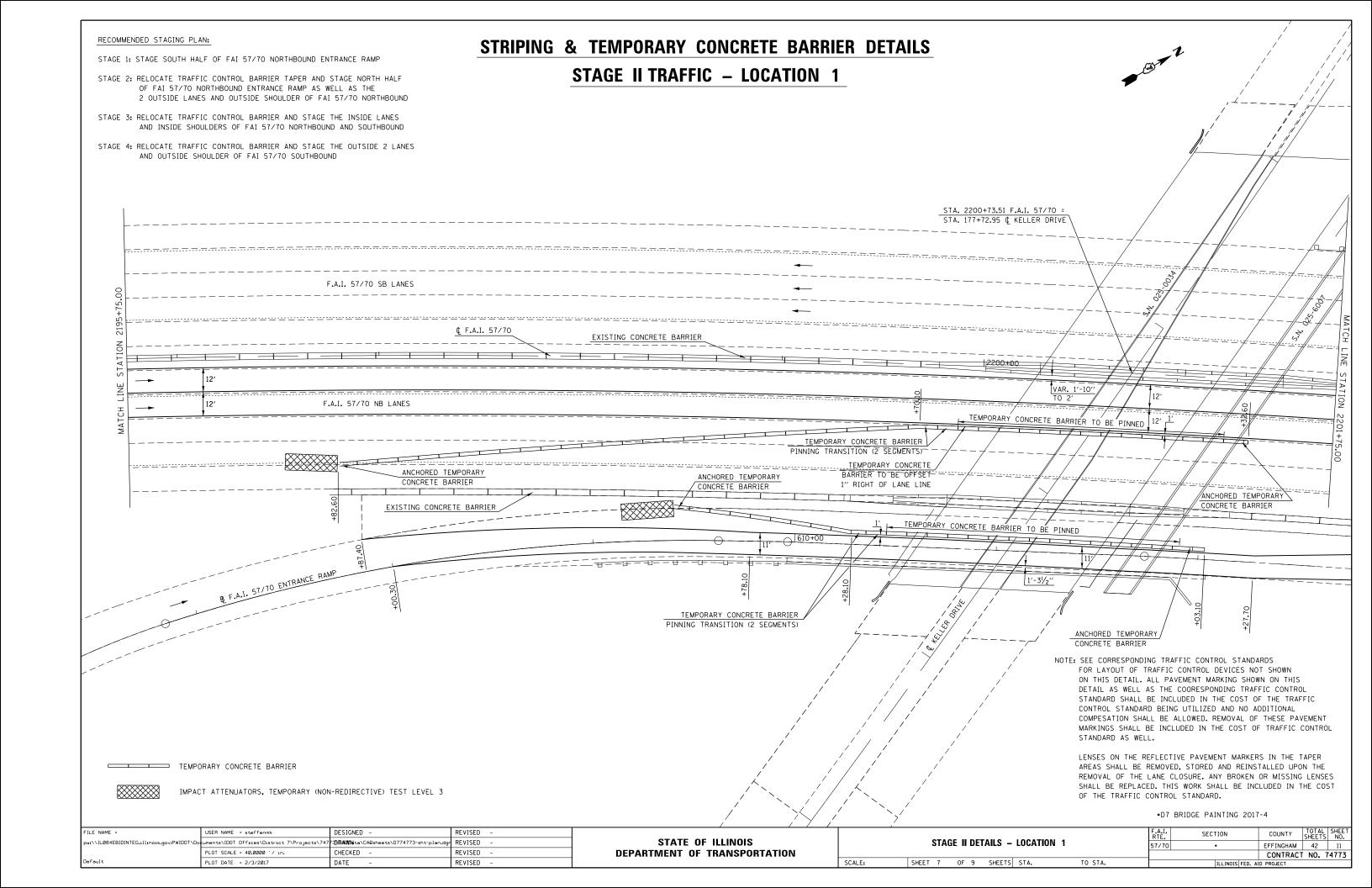
CONTRACT NO. 74773



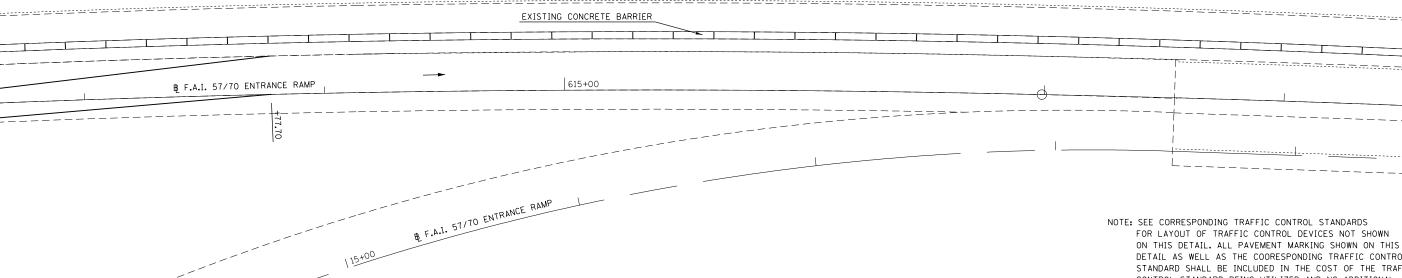
STATE OF ILLINOIS

DEPARTMENT OF TRANSPORTATION





RECOMMENDED STAGING PLAN: **STRIPING & TEMPORARY CONCRETE BARRIER DETAILS** STAGE 1: STAGE SOUTH HALF OF FAI 57/70 NORTHBOUND ENTRANCE RAMP STAGE II TRAFFIC - LOCATION 1 STAGE 2: RELOCATE TRAFFIC CONTROL BARRIER TAPER AND STAGE NORTH HALF OF FAI 57/70 NORTHBOUND ENTRANCE RAMP AS WELL AS THE 2 OUTSIDE LANES AND OUTSIDE SHOULDER OF FAI 57/70 NORTHBOUND STAGE 3: RELOCATE TRAFFIC CONTROL BARRIER AND STAGE THE INSIDE LANES AND INSIDE SHOULDERS OF FAI 57/70 NORTHBOUND AND SOUTHBOUND STAGE 4: RELOCATE TRAFFIC CONTROL BARRIER AND STAGE THE OUTSIDE 2 LANES AND OUTSIDE SHOULDER OF FAI 57/70 SOUTHBOUND F.A.I. 57/70 SB LANES <u>¢</u> F.A.I. 57/70 EXISTING CONCRETE BARRIER



ON THIS DETAIL. ALL PAVEMENT MARKING SHOWN ON THIS DETAIL AS WELL AS THE COORESPONDING TRAFFIC CONTROL STANDARD SHALL BE INCLUDED IN THE COST OF THE TRAFFIC CONTROL STANDARD BEING UTILIZED AND NO ADDITIONAL COMPESATION SHALL BE ALLOWED. REMOVAL OF THESE PAVEMENT MARKINGS SHALL BE INCLUDED IN THE COST OF TRAFFIC CONTROL STANDARD AS WELL. LENSES ON THE REFLECTIVE PAVEMENT MARKERS IN THE TAPER

FOR LAYOUT OF TRAFFIC CONTROL DEVICES NOT SHOWN

NOTE: SEE CORRESPONDING TRAFFIC CONTROL STANDARDS

AREAS SHALL BE REMOVED, STORED AND REINSTALLED UPON THE REMOVAL OF THE LANE CLOSURE. ANY BROKEN OR MISSING LENSES SHALL BE REPLACED. THIS WORK SHALL BE INCLUDED IN THE COST OF THE TRAFFIC CONTROL STANDARD.

*D7 BRIDGE PAINTING 2017-4

DESIGNED -REVISED USER NAME = steffenmk w:\\ILØ84EBIDINTEG.illino ments\IDOT Offices\District 7\Projects\747 3NRANNita\CADsheets\D774773-sht-plan. REVISED CHECKED REVISED PLOT DATE = 2/3/2017 DATE REVISED

STATE OF ILLINOIS **DEPARTMENT OF TRANSPORTATION**

STAGE II DETAILS - LOCATION 1 SHEET 8 OF 9 SHEETS STA.

TO STA.

SCALE:

COUNTY EFFINGHAM 42 12 CONTRACT NO. 74773

RECOMMENDED STAGING PLAN: STRIPING & TEMPORARY CONCRETE BARRIER DETAILS STAGE 1: STAGE SOUTH HALF OF FAI 57/70 NORTHBOUND ENTRANCE RAMP STAGE II TRAFFIC - LOCATION 1 STAGE 2: RELOCATE TRAFFIC CONTROL BARRIER TAPER AND STAGE NORTH HALF OF FAI 57/70 NORTHBOUND ENTRANCE RAMP AS WELL AS THE 2 OUTSIDE LANES AND OUTSIDE SHOULDER OF FAI 57/70 NORTHBOUND STAGE 3: RELOCATE TRAFFIC CONTROL BARRIER AND STAGE THE INSIDE LANES AND INSIDE SHOULDERS OF FAI 57/70 NORTHBOUND AND SOUTHBOUND STAGE 4: RELOCATE TRAFFIC CONTROL BARRIER AND STAGE THE OUTSIDE 2 LANES AND OUTSIDE SHOULDER OF FAI 57/70 SOUTHBOUND F.A.I. 57/70 SB LANES F.A.I. 57/70 NB LANES EXISTING CONCRETE BARRIER 620+00 B F.A.I. 57/70 ENTRANCE RAMP B F.A.I. 57/70 ENTRANCE RAMP NOTE: SEE CORRESPONDING TRAFFIC CONTROL STANDARDS FOR LAYOUT OF TRAFFIC CONTROL DEVICES NOT SHOWN ON THIS DETAIL. ALL PAVEMENT MARKING SHOWN ON THIS DETAIL AS WELL AS THE COORESPONDING TRAFFIC CONTROL STANDARD SHALL BE INCLUDED IN THE COST OF THE TRAFFIC CONTROL STANDARD BEING UTILIZED AND NO ADDITIONAL COMPESATION SHALL BE ALLOWED. REMOVAL OF THESE PAVEMENT MARKINGS SHALL BE INCLUDED IN THE COST OF TRAFFIC CONTROL STANDARD AS WELL. LENSES ON THE REFLECTIVE PAVEMENT MARKERS IN THE TAPER AREAS SHALL BE REMOVED, STORED AND REINSTALLED UPON THE REMOVAL OF THE LANE CLOSURE. ANY BROKEN OR MISSING LENSES SHALL BE REPLACED. THIS WORK SHALL BE INCLUDED IN THE COST OF THE TRAFFIC CONTROL STANDARD. *D7 BRIDGE PAINTING 2017-4 FILE NAME = DESIGNED -REVISED USER NAME = steffenmk STATE OF ILLINOIS STAGE II DETAILS - LOCATION 1 w:\\ILØ84EBIDINTEG.1111 ments\IDOT Offices\District 7\Projects\747 3NRANNita\CADsheets\D774773-sht-plan. REVISED EFFINGHAM 42 13 CHECKED REVISED **DEPARTMENT OF TRANSPORTATION** CONTRACT NO. 74773 SCALE: SHEET 9 OF 9 SHEETS STA. TO STA. PLOT DATE = 2/3/2017 DATE REVISED

FILE NAME =

w:\\ILØ84EBIDINTEG.ıllır

STAGE 1: STAGE SOUTH HALF OF FAI 57/70 NORTHBOUND ENTRANCE RAMP

- STAGE 2: RELOCATE TRAFFIC CONTROL BARRIER TAPER AND STAGE NORTH HALF
 OF FAI 57/70 NORTHBOUND ENTRANCE RAMP AS WELL AS THE
 2 OUTSIDE LANES AND OUTSIDE SHOULDER OF FAI 57/70 NORTHBOUND
- STAGE 3: RELOCATE TRAFFIC CONTROL BARRIER AND STAGE THE INSIDE LANES
 AND INSIDE SHOULDERS OF FAI 57/70 NORTHBOUND AND SOUTHBOUND
- STAGE 4: RELOCATE TRAFFIC CONTROL BARRIER AND STAGE THE OUTSIDE 2 LANES AND OUTSIDE SHOULDER OF FAI 57/70 SOUTHBOUND

DESIGNED -

CHECKED

DATE

3NRANNita\CADsheets\D774773-sht-plan.

USER NAME = steffenmk

PLOT DATE = 2/3/2017

ments\IDOT Offices\District 7\Projects\747

REVISED

REVISED

REVISED

REVISED

STRIPING & TEMPORARY CONCRETE BARRIER DETAILS STAGE III TRAFFIC – LOCATION 1



STANDARD SHALL BE INCLUDED IN THE COST OF THE TRAFFIC CONTROL STANDARD BEING UTILIZED AND NO ADDITIONAL COMPESATION SHALL BE ALLOWED. REMOVAL OF THESE PAVEMENT MARKINGS SHALL BE INCLUDED IN THE COST OF TRAFFIC CONTROL

LENSES ON THE REFLECTIVE PAVEMENT MARKERS IN THE TAPER AREAS SHALL BE REMOVED, STORED AND REINSTALLED UPON THE REMOVAL OF THE LANE CLOSURE. ANY BROKEN OR MISSING LENSES SHALL BE REPLACED. THIS WORK SHALL BE INCLUDED IN THE COST

*D7 BRIDGE PAINTING 2017-4

COUNTY

EFFINGHAM 42 14

CONTRACT NO. 74773

STANDARD AS WELL.

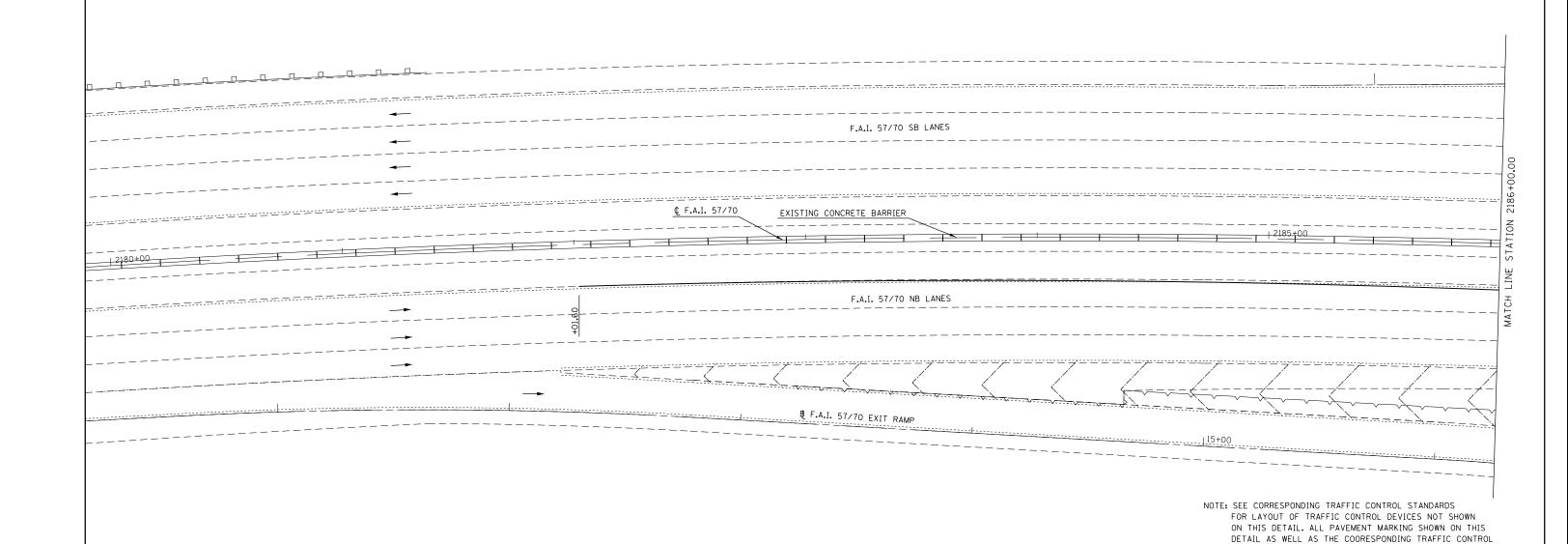
TO STA.

STAGE III DETAILS - LOCATION 1

SHEET 1 OF 7 SHEETS STA.

SCALE:

OF THE TRAFFIC CONTROL STANDARD.



STATE OF ILLINOIS

DEPARTMENT OF TRANSPORTATION

STAGE 1: STAGE SOUTH HALF OF FAI 57/70 NORTHBOUND ENTRANCE RAMP

- STAGE 2: RELOCATE TRAFFIC CONTROL BARRIER TAPER AND STAGE NORTH HALF OF FAI 57/70 NORTHBOUND ENTRANCE RAMP AS WELL AS THE 2 OUTSIDE LANES AND OUTSIDE SHOULDER OF FAI 57/70 NORTHBOUND
- STAGE 3: RELOCATE TRAFFIC CONTROL BARRIER AND STAGE THE INSIDE LANES AND INSIDE SHOULDERS OF FAI 57/70 NORTHBOUND AND SOUTHBOUND
- STAGE 4: RELOCATE TRAFFIC CONTROL BARRIER AND STAGE THE OUTSIDE 2 LANES AND OUTSIDE SHOULDER OF FAI 57/70 SOUTHBOUND

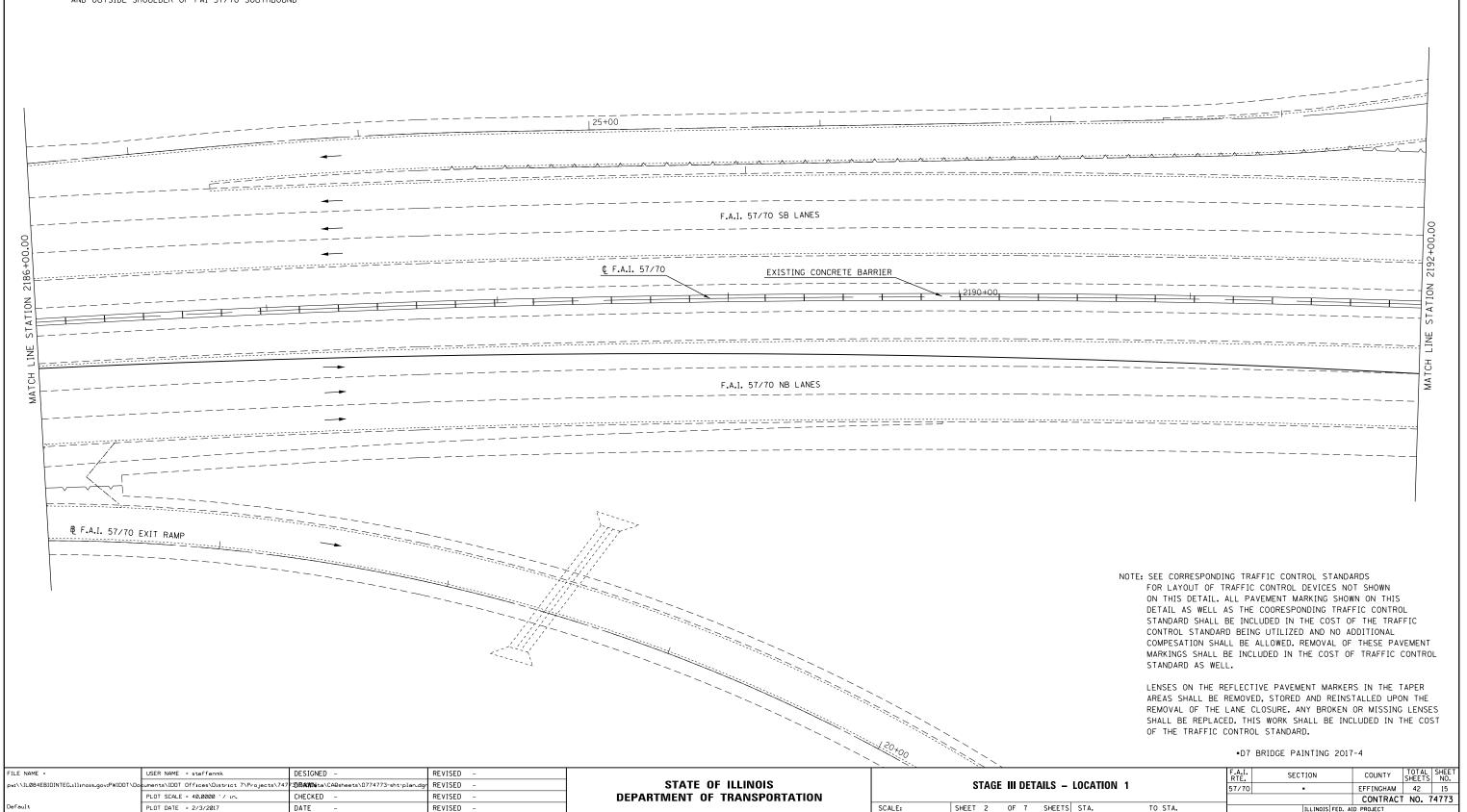
PLOT DATE = 2/3/2017

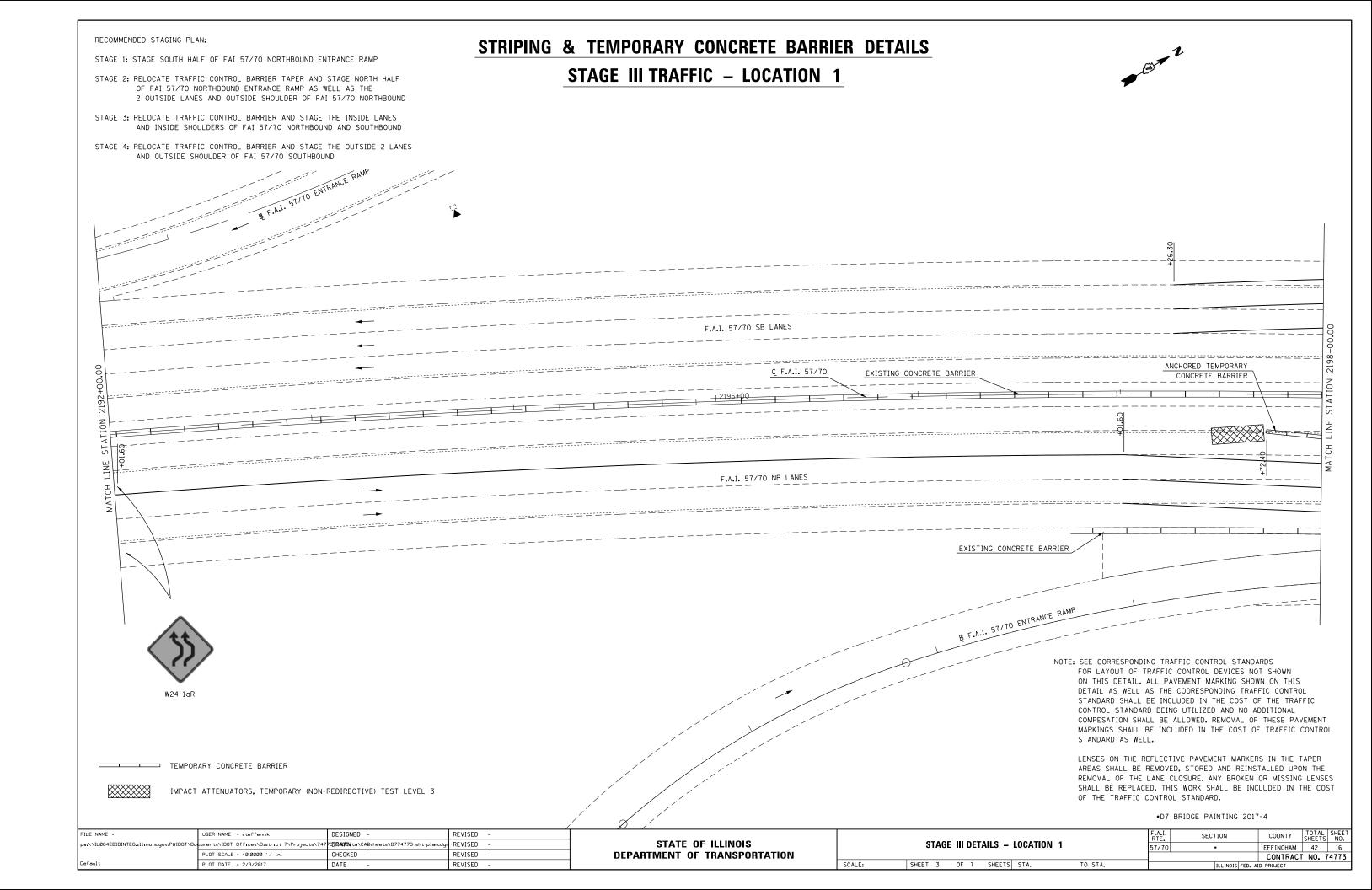
DATE

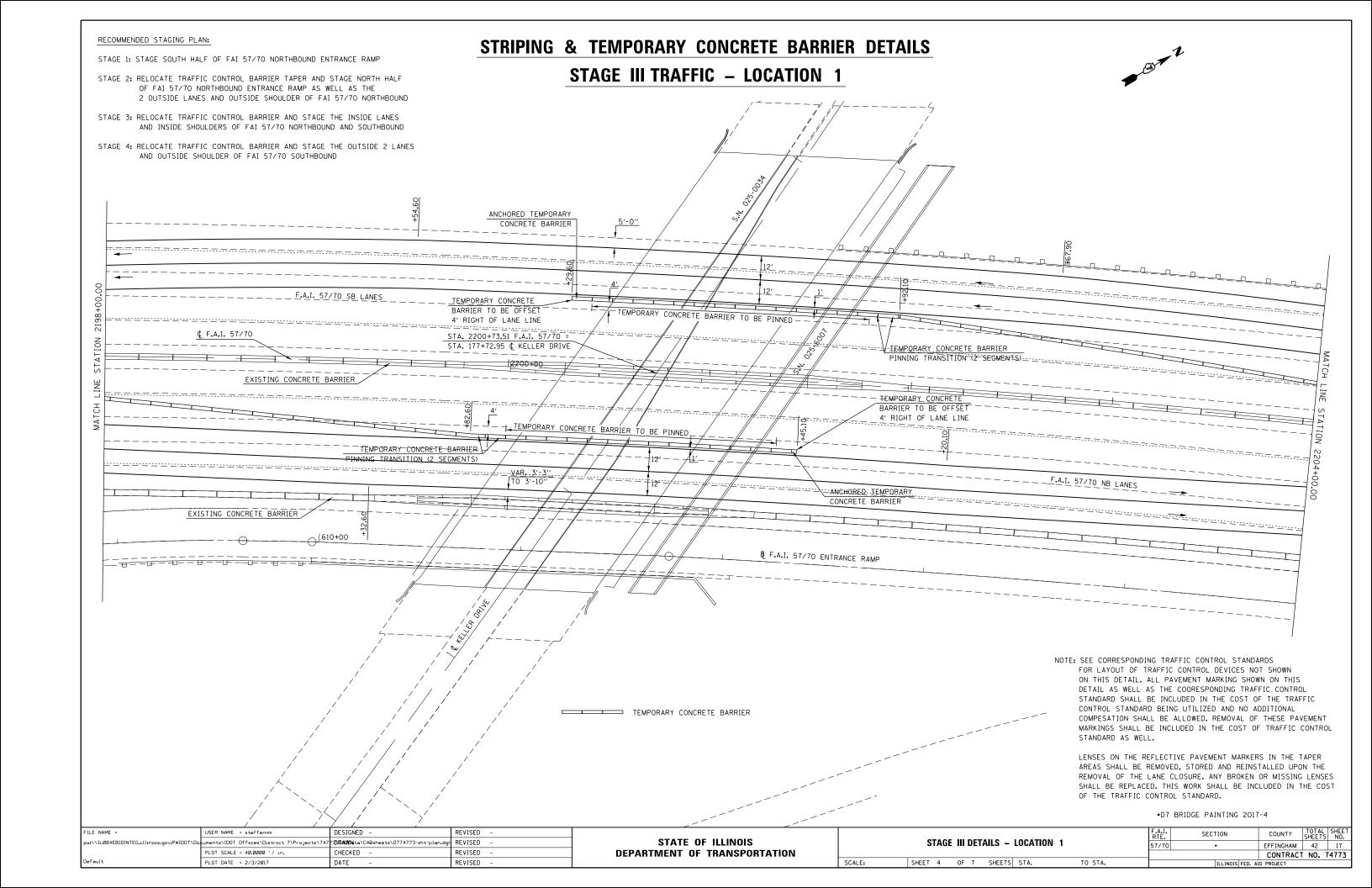
REVISED

STRIPING & TEMPORARY CONCRETE BARRIER DETAILS STAGE III TRAFFIC - LOCATION 1









STRIPING & TEMPORARY CONCRETE BARRIER DETAILS STAGE III TRAFFIC – LOCATION 1

STAGE 1: STAGE SOUTH HALF OF FAI 57/70 NORTHBOUND ENTRANCE RAMP

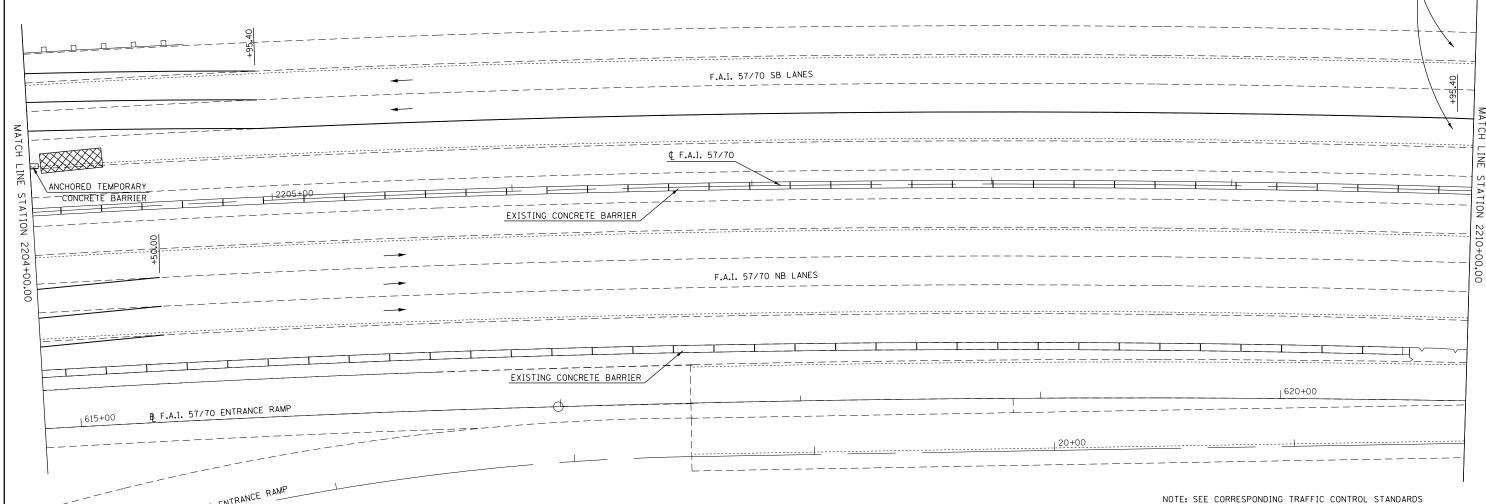
TEMPORARY CONCRETE BARRIER

IMPACT ATTENUATORS, TEMPORARY (NON-REDIRECTIVE) TEST LEVEL 3

- STAGE 2: RELOCATE TRAFFIC CONTROL BARRIER TAPER AND STAGE NORTH HALF
 OF FAI 57/70 NORTHBOUND ENTRANCE RAMP AS WELL AS THE
 2 OUTSIDE LANES AND OUTSIDE SHOULDER OF FAI 57/70 NORTHBOUND
- STAGE 3: RELOCATE TRAFFIC CONTROL BARRIER AND STAGE THE INSIDE LANES
 AND INSIDE SHOULDERS OF FAI 57/70 NORTHBOUND AND SOUTHBOUND
- STAGE 4: RELOCATE TRAFFIC CONTROL BARRIER AND STAGE THE OUTSIDE 2 LANES AND OUTSIDE SHOULDER OF FAI 57/70 SOUTHBOUND





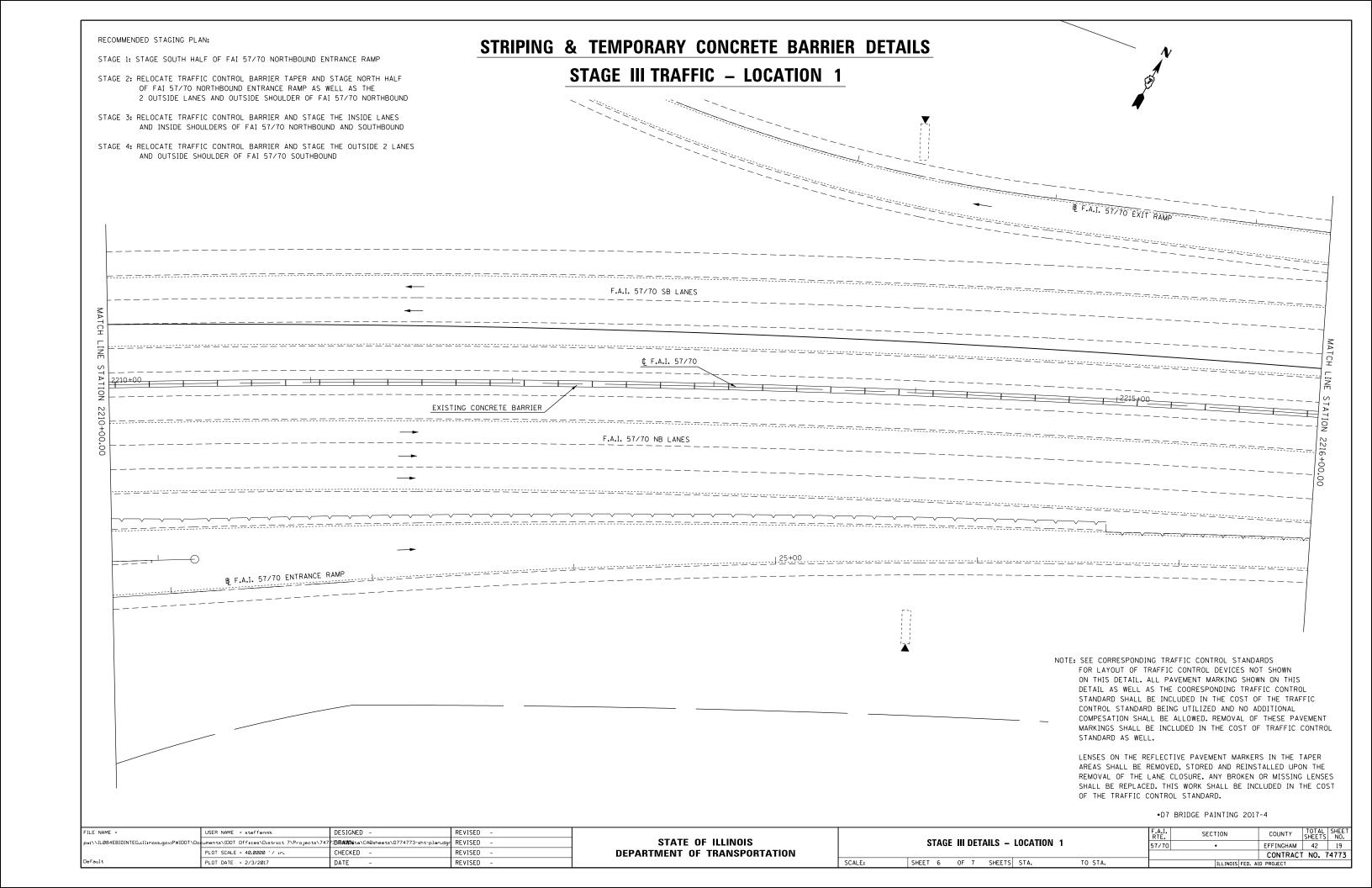


FOR LAYOUT OF TRAFFIC CONTROL DEVICES NOT SHOWN
ON THIS DETAIL. ALL PAVEMENT MARKING SHOWN ON THIS
DETAIL AS WELL AS THE COORESPONDING TRAFFIC CONTROL
STANDARD SHALL BE INCLUDED IN THE COST OF THE TRAFFIC
CONTROL STANDARD BEING UTILIZED AND NO ADDITIONAL
COMPESATION SHALL BE ALLOWED. REMOVAL OF THESE PAVEMENT
MARKINGS SHALL BE INCLUDED IN THE COST OF TRAFFIC CONTROL
STANDARD AS WELL.

LENSES ON THE REFLECTIVE PAVEMENT MARKERS IN THE TAPER AREAS SHALL BE REMOVED, STORED AND REINSTALLED UPON THE REMOVAL OF THE LANE CLOSURE. ANY BROKEN OR MISSING LENSES SHALL BE REPLACED. THIS WORK SHALL BE INCLUDED IN THE COST OF THE TRAFFIC CONTROL STANDARD.

*D7 BRIDGE PAINTING 2017-4

FILE NAME =	USER NAME = steffenmk	DESIGNED -	REVISED -	F. C.		F.A.I.	SECTION	COUNTY	TOTAL	SHEET		
pw:\\ILØ84EBIDINTEG.:ll:nois.gov:PWIDOT\Do	cuments\IDOT Offices\District 7\Projects\747	/3DRAMMh ta\CA D sheets\D774773-sht-plan.dg	r REVISED -	STATE OF ILLINOIS	STAGE III DETAILS - LOCATION 1		57/70	•	EFFINGHAM	42	18	
	PLOT SCALE = 40.0000 '/ in.	CHECKED -	REVISED -	DEPARTMENT OF TRANSPORTATION				_		CONTRACT	T NO. 7	4773
Default	PLOT DATE = 2/3/2017	DATE -	REVISED -		SCALE:	SHEET 5 OF 7 SHEETS STA.	TO STA.		ILLINOIS FED. A	ID PROJECT		



FILE NAME =

w:\\ILØ84EBIDINTEG.illing

STRIPING & TEMPORARY CONCRETE BARRIER DETAILS STAGE III TRAFFIC - LOCATION 1

OF THE TRAFFIC CONTROL STANDARD.

TO STA.

STAGE III DETAILS - LOCATION 1

SHEET 7 OF 7 SHEETS STA.

SCALE:

*D7 BRIDGE PAINTING 2017-4

EFFINGHAM 42 20

CONTRACT NO. 74773

STAGE 2: RELOCATE TRAFFIC CONTROL BARRIER TAPER AND STAGE NORTH HALF

STAGE 1: STAGE SOUTH HALF OF FAI 57/70 NORTHBOUND ENTRANCE RAMP

OF FAI 57/70 NORTHBOUND ENTRANCE RAMP AS WELL AS THE 2 OUTSIDE LANES AND OUTSIDE SHOULDER OF FAI 57/70 NORTHBOUND

STAGE 3: RELOCATE TRAFFIC CONTROL BARRIER AND STAGE THE INSIDE LANES AND INSIDE SHOULDERS OF FAI 57/70 NORTHBOUND AND SOUTHBOUND

STAGE 4: RELOCATE TRAFFIC CONTROL BARRIER AND STAGE THE OUTSIDE 2 LANES AND OUTSIDE SHOULDER OF FAI 57/70 SOUTHBOUND

DESIGNED -

CHECKED

DATE

3NRANNita\CADsheets\D774773-sht-plan.

USER NAME = steffenmk

PLOT DATE = 2/3/2017

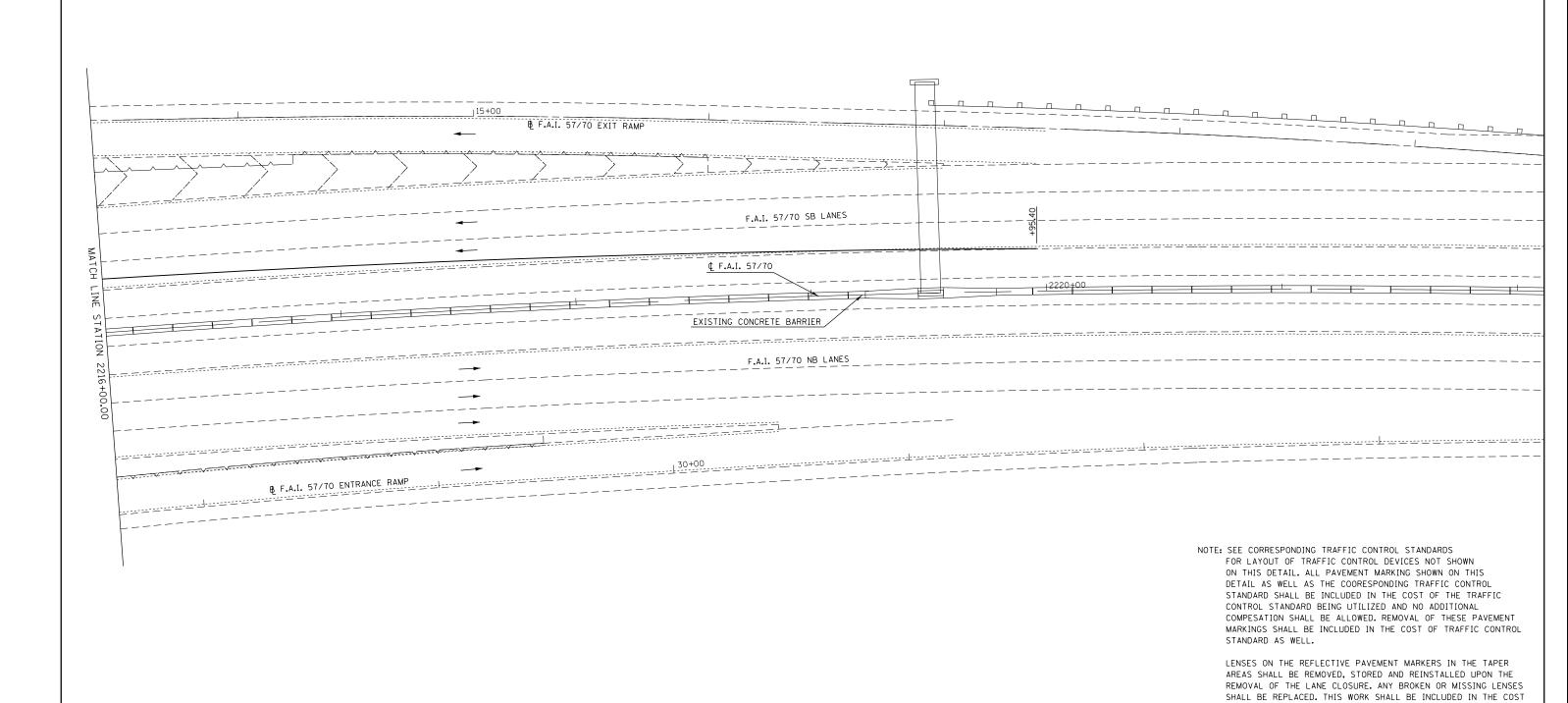
ments\IDOT Offices\District 7\Projects\747

REVISED

REVISED

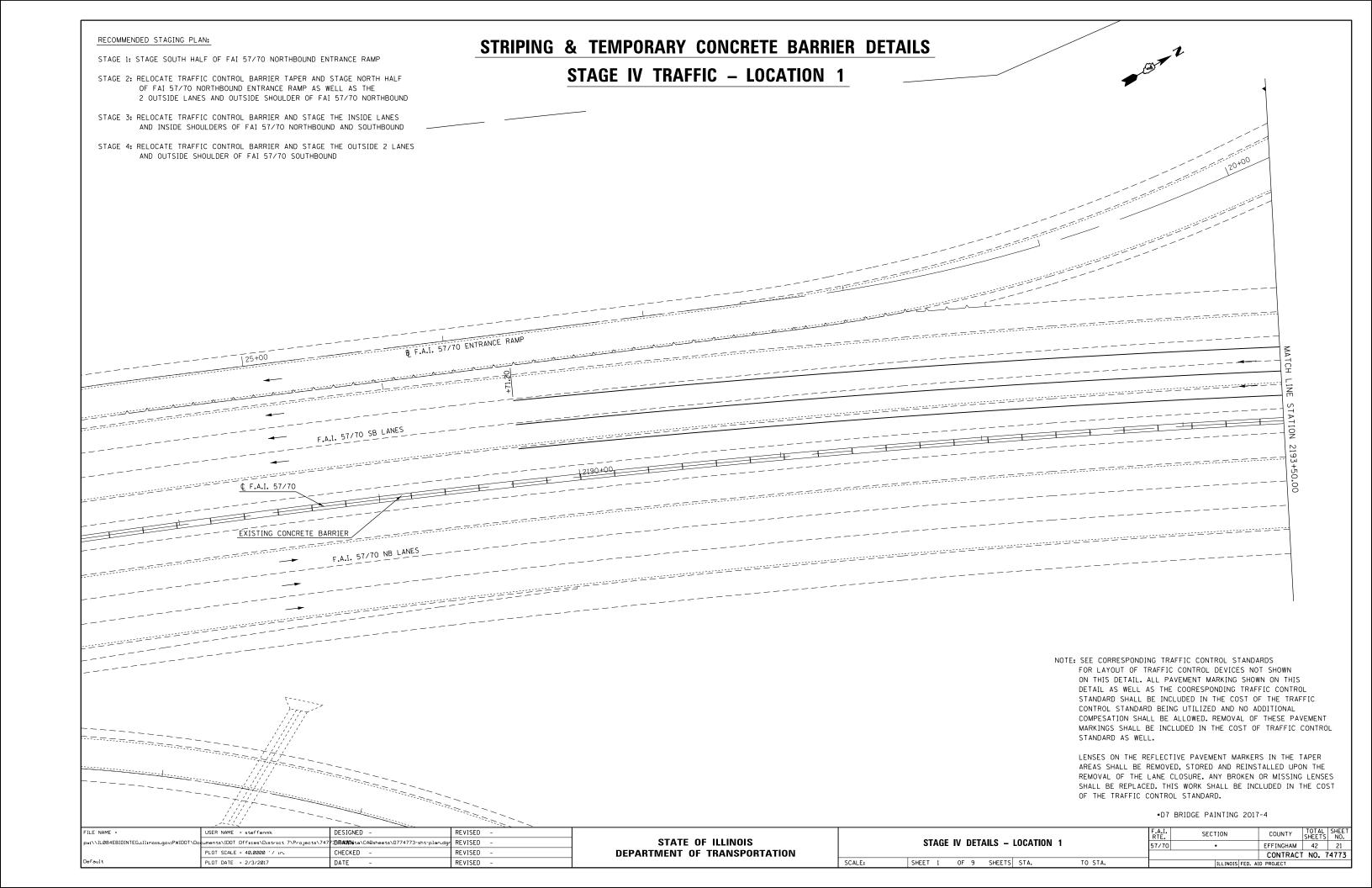
REVISED

REVISED



STATE OF ILLINOIS

DEPARTMENT OF TRANSPORTATION



STRIPING & TEMPORARY CONCRETE BARRIER DETAILS

STAGE IV TRAFFIC – LOCATION 1

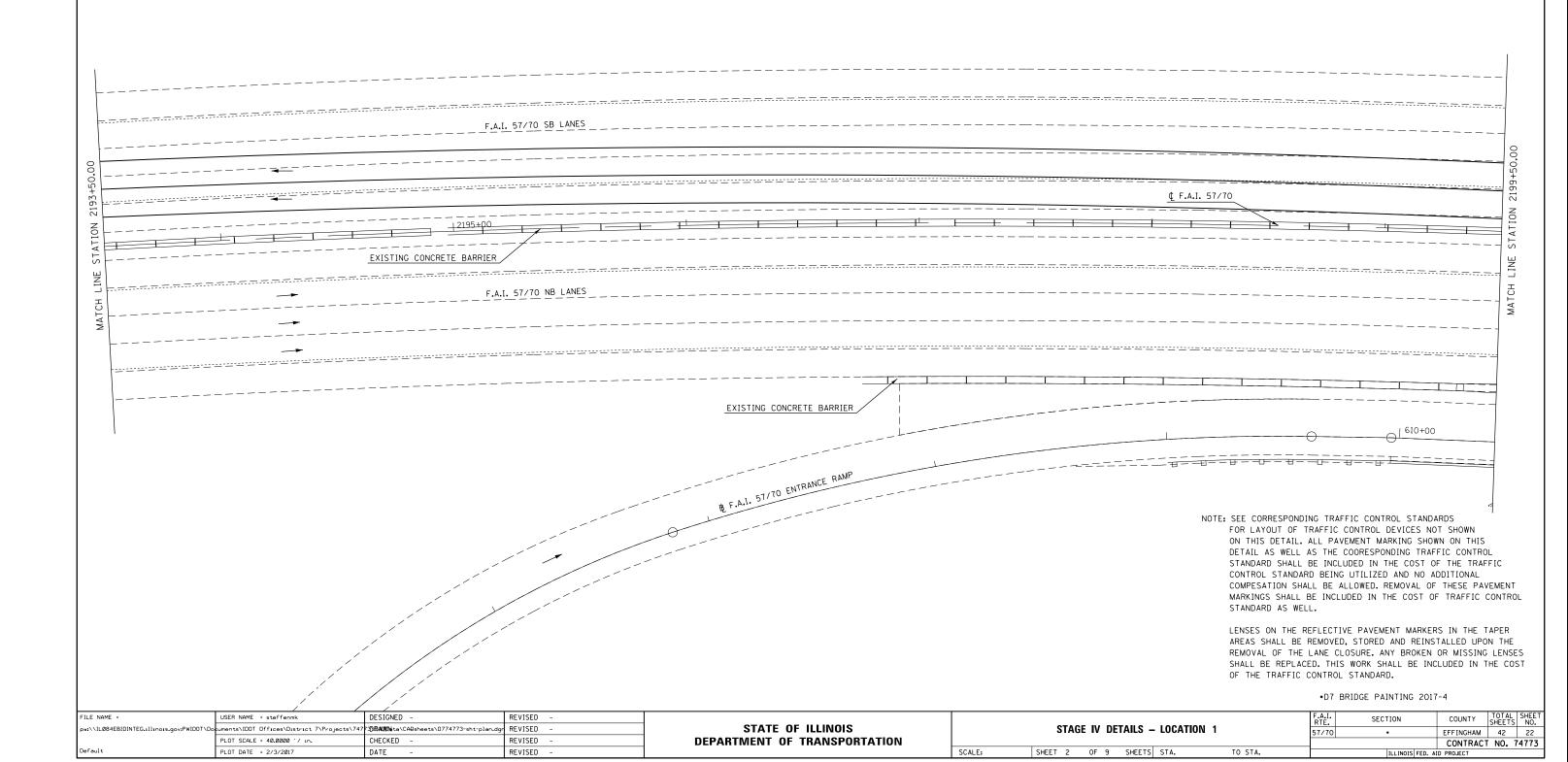


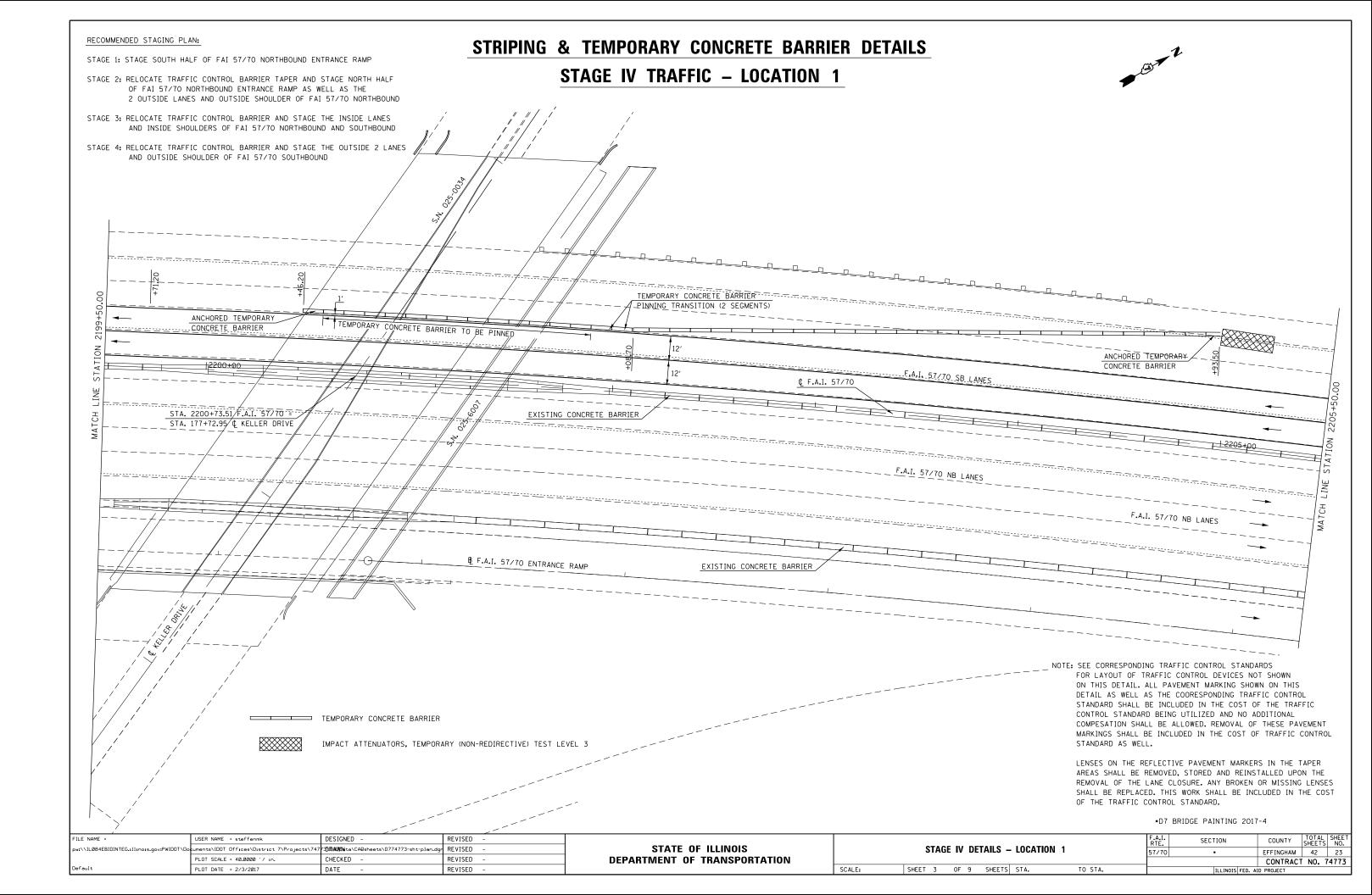
STAGE 3: RELOCATE TRAFFIC CONTROL BARRIER AND STAGE THE INSIDE LANES
AND INSIDE SHOULDERS OF FAI 57/70 NORTHBOUND AND SOUTHBOUND

STAGE 2: RELOCATE TRAFFIC CONTROL BARRIER TAPER AND STAGE NORTH HALF
OF FAI 57/70 NORTHBOUND ENTRANCE RAMP AS WELL AS THE
2 OUTSIDE LANES AND OUTSIDE SHOULDER OF FAI 57/70 NORTHBOUND

STAGE 1: STAGE SOUTH HALF OF FAI 57/70 NORTHBOUND ENTRANCE RAMP

STAGE 4: RELOCATE TRAFFIC CONTROL BARRIER AND STAGE THE OUTSIDE 2 LANES AND OUTSIDE SHOULDER OF FAI 57/70 SOUTHBOUND

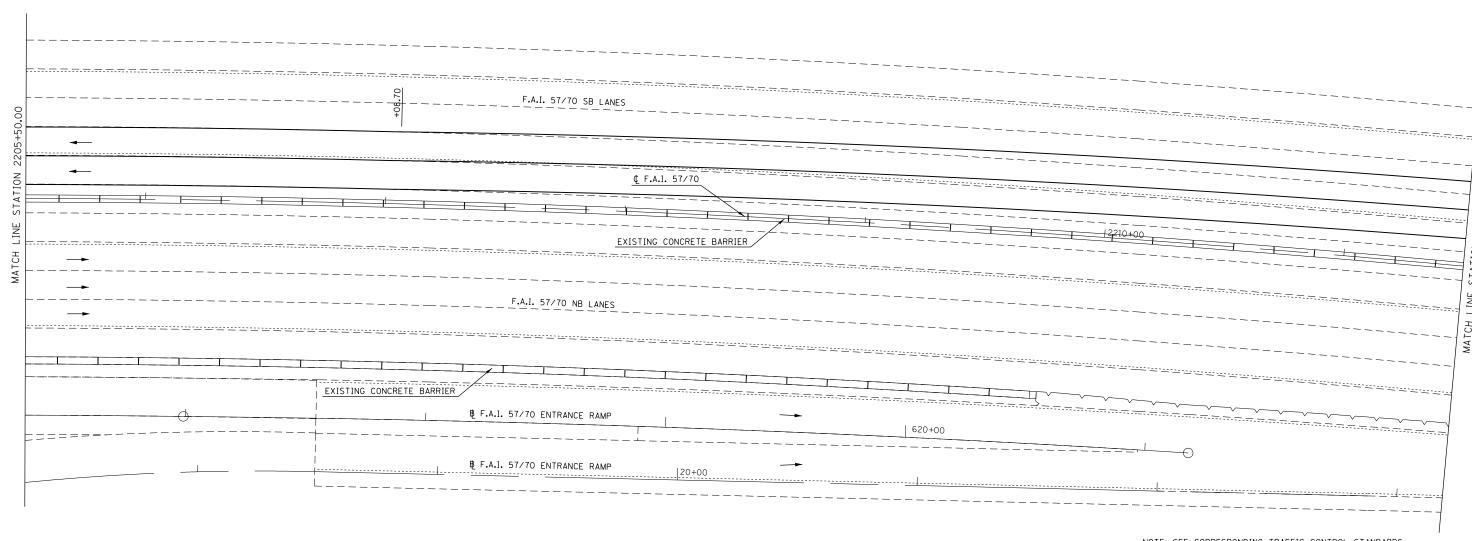




STRIPING & TEMPORARY CONCRETE BARRIER DETAILS STAGE IV TRAFFIC – LOCATION 1

STAGE 1: STAGE SOUTH HALF OF FAI 57/70 NORTHBOUND ENTRANCE RAMP

- STAGE 2: RELOCATE TRAFFIC CONTROL BARRIER TAPER AND STAGE NORTH HALF
 OF FAI 57/70 NORTHBOUND ENTRANCE RAMP AS WELL AS THE
 2 OUTSIDE LANES AND OUTSIDE SHOULDER OF FAI 57/70 NORTHBOUND
- STAGE 3: RELOCATE TRAFFIC CONTROL BARRIER AND STAGE THE INSIDE LANES
 AND INSIDE SHOULDERS OF FAI 57/70 NORTHBOUND AND SOUTHBOUND
- STAGE 4: RELOCATE TRAFFIC CONTROL BARRIER AND STAGE THE OUTSIDE 2 LANES
 AND OUTSIDE SHOULDER OF FAI 57/70 SOUTHBOUND



NOTE: SEE CORRESPONDING TRAFFIC CONTROL STANDARDS
FOR LAYOUT OF TRAFFIC CONTROL DEVICES NOT SHOWN
ON THIS DETAIL. ALL PAVEMENT MARKING SHOWN ON THIS
DETAIL AS WELL AS THE COORESPONDING TRAFFIC CONTROL
STANDARD SHALL BE INCLUDED IN THE COST OF THE TRAFFIC
CONTROL STANDARD BEING UTILIZED AND NO ADDITIONAL
COMPESATION SHALL BE ALLOWED. REMOVAL OF THESE PAVEMENT
MARKINGS SHALL BE INCLUDED IN THE COST OF TRAFFIC CONTROL
STANDARD AS WELL.

LENSES ON THE REFLECTIVE PAVEMENT MARKERS IN THE TAPER AREAS SHALL BE REMOVED, STORED AND REINSTALLED UPON THE REMOVAL OF THE LANE CLOSURE. ANY BROKEN OR MISSING LENSES SHALL BE REPLACED. THIS WORK SHALL BE INCLUDED IN THE COST OF THE TRAFFIC CONTROL STANDARD.

*D7 BRIDGE PAINTING 2017-4

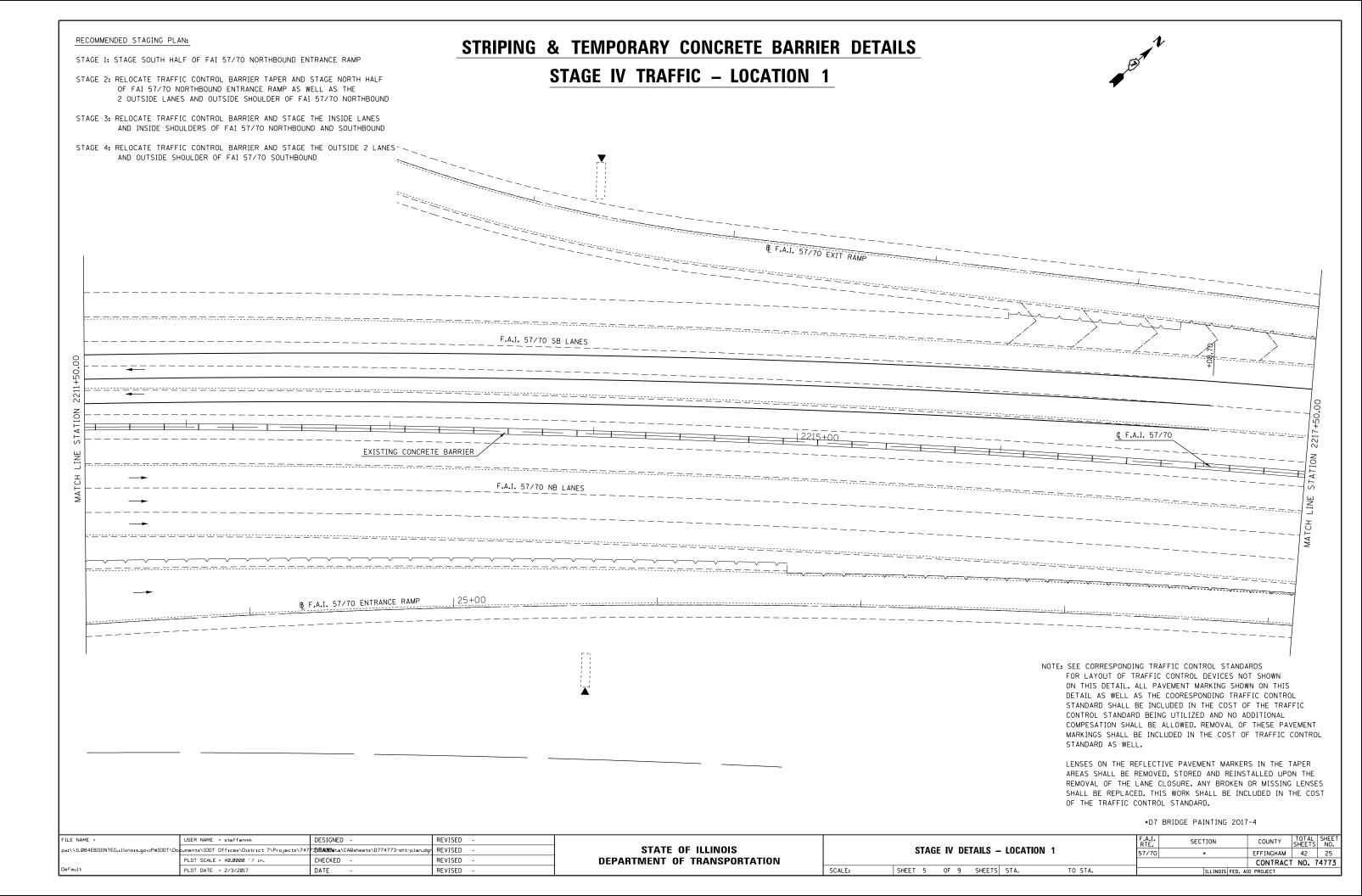
FILE NAME =	USER NAME = steffenmk	DESIGNED -	REVISED -							
pw:\\ILØ84EBIDINTEG.:ll:no:s.gov:PWIDOT\Do	cuments\IDOT Offices\District 7\Projects\747	73) RAUVIN ta \CAÐsheets\D774773-sht-plan.dgr	REVISED -							
	PLOT SCALE = 40.0000 '/ in.	CHECKED -	REVISED -							
Default	PLOT DATE = 2/3/2017	DATE -	REVISED -							

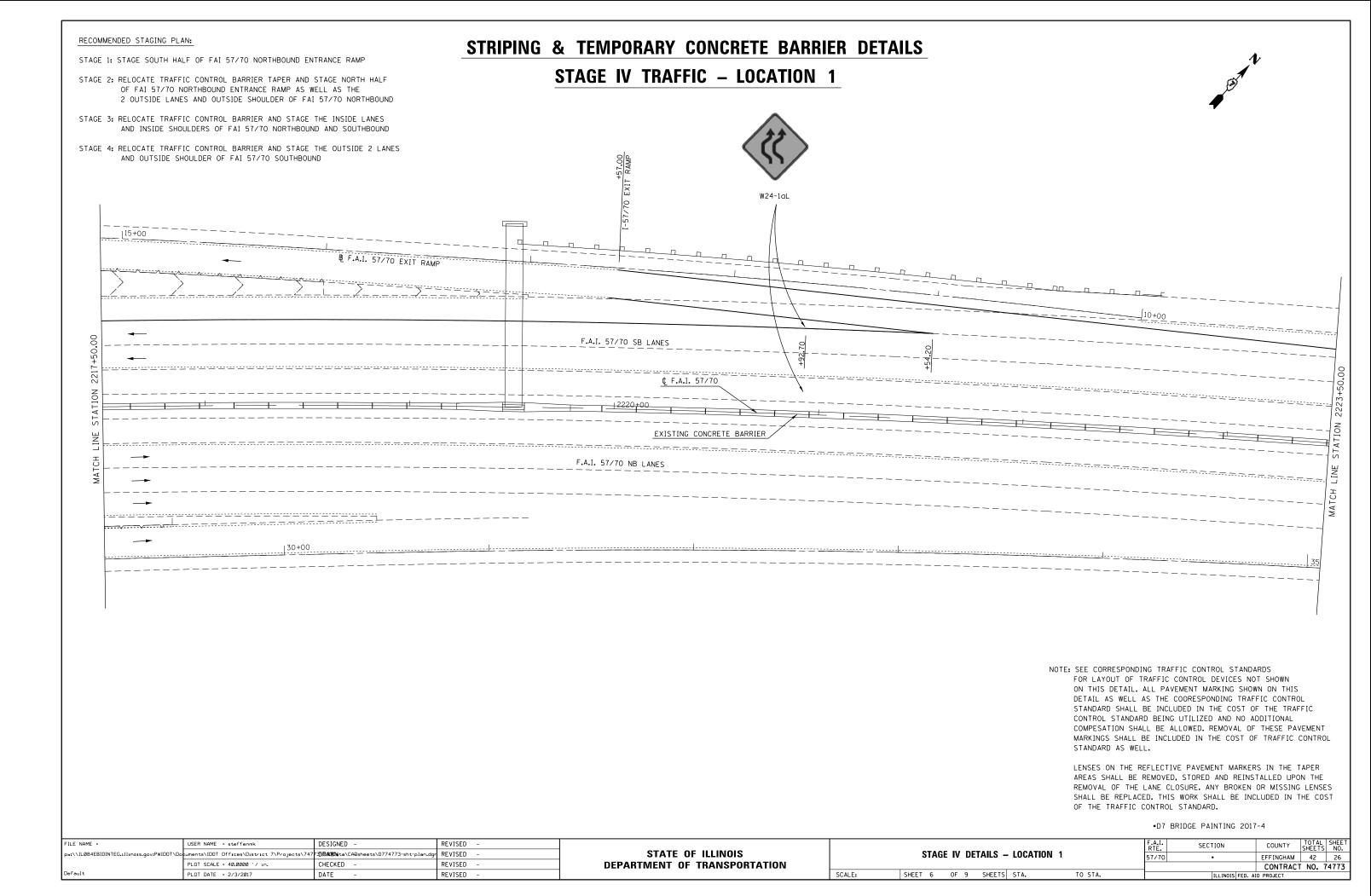
STATE OF ILLINOIS
DEPARTMENT OF TRANSPORTATION

\$	STAG	E IV	D	ETAILS –	LOCATION	1	
SHEET	4	OF	9	SHEETS	STA.		TO STA.

SCALE:

F.A.I. RTE.	SECTION	COUNTY	TOTAL SHEETS	SHEE NO.
57/70	•	EFFINGHAM	42	24
		CONTRACT	NO. 7	74773
	TILLINOIS FED. A	D PROJECT		



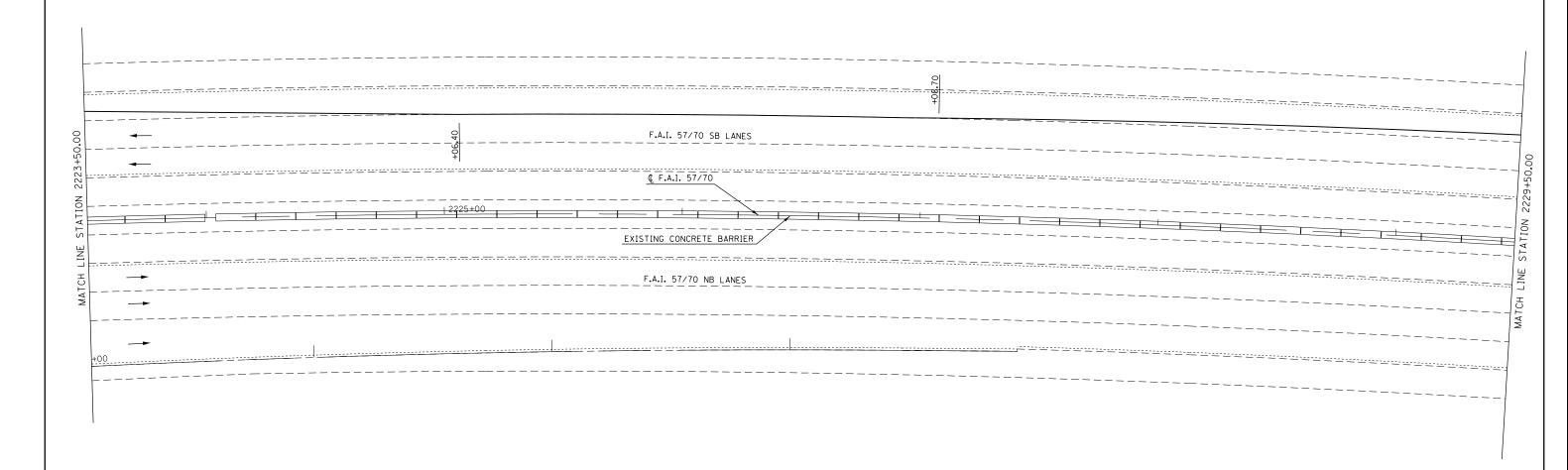


STAGE 1: STAGE SOUTH HALF OF FAI 57/70 NORTHBOUND ENTRANCE RAMP

- STAGE 2: RELOCATE TRAFFIC CONTROL BARRIER TAPER AND STAGE NORTH HALF
 OF FAI 57/70 NORTHBOUND ENTRANCE RAMP AS WELL AS THE
 2 OUTSIDE LANES AND OUTSIDE SHOULDER OF FAI 57/70 NORTHBOUND
- STAGE 3: RELOCATE TRAFFIC CONTROL BARRIER AND STAGE THE INSIDE LANES
 AND INSIDE SHOULDERS OF FAI 57/70 NORTHBOUND AND SOUTHBOUND
- STAGE 4: RELOCATE TRAFFIC CONTROL BARRIER AND STAGE THE OUTSIDE 2 LANES AND OUTSIDE SHOULDER OF FAI 57/70 SOUTHBOUND

STRIPING & TEMPORARY CONCRETE BARRIER DETAILS STAGE IV TRAFFIC – LOCATION 1





NOTE: SEE CORRESPONDING TRAFFIC CONTROL STANDARDS
FOR LAYOUT OF TRAFFIC CONTROL DEVICES NOT SHOWN
ON THIS DETAIL. ALL PAVEMENT MARKING SHOWN ON THIS
DETAIL AS WELL AS THE COORESPONDING TRAFFIC CONTROL
STANDARD SHALL BE INCLUDED IN THE COST OF THE TRAFFIC
CONTROL STANDARD BEING UTILIZED AND NO ADDITIONAL
COMPESATION SHALL BE ALLOWED. REMOVAL OF THESE PAVEMENT
MARKINGS SHALL BE INCLUDED IN THE COST OF TRAFFIC CONTROL
STANDARD AS WELL.

LENSES ON THE REFLECTIVE PAVEMENT MARKERS IN THE TAPER AREAS SHALL BE REMOVED, STORED AND REINSTALLED UPON THE REMOVAL OF THE LANE CLOSURE. ANY BROKEN OR MISSING LENSES SHALL BE REPLACED. THIS WORK SHALL BE INCLUDED IN THE COST OF THE TRAFFIC CONTROL STANDARD.

•D7 BRIDGE PAINTING 2017-4

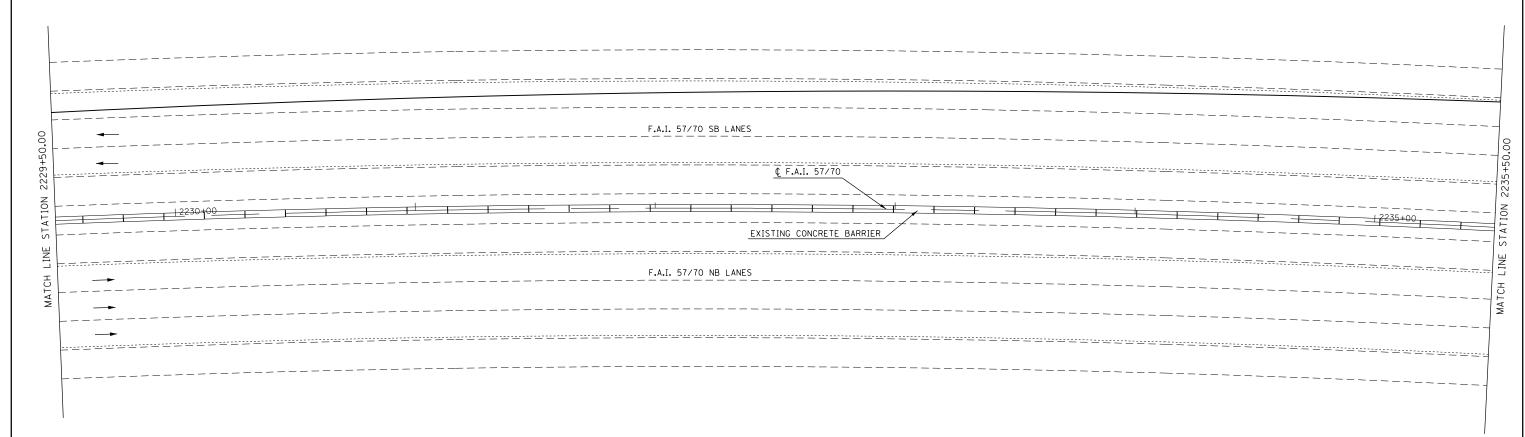
FILE NAME =	USER NAME = steffenmk	DESIGNED -	REVISED -				F.A.I. RTE.	SECTION	COUNTY TOTAL SHEET NO.
pw:\\IL084EBIDINTEG.:ll:nois.gov:PWIDOT\Do	cuments\IDOT Offices\District 7\Project	\747 73).RAMUN ita\CAÐsheets\D77477		STATE OF ILLINOIS		STAGE IV DETAILS — LOCATION 1	57/70	•	EFFINGHAM 42 27
	PLOT SCALE = 40.00000 '/ in.	CHECKED -	REVISED -	DEPARTMENT OF TRANSPORTATION					CONTRACT NO. 74773
Default	PLOT DATE = 2/3/2017	DATE -	REVISED -		SCALE:	SHEET 7 OF 9 SHEETS STA. TO STA.		ILLINOIS FED.	AID PROJECT

STAGE 1: STAGE SOUTH HALF OF FAI 57/70 NORTHBOUND ENTRANCE RAMP

- STAGE 2: RELOCATE TRAFFIC CONTROL BARRIER TAPER AND STAGE NORTH HALF
 OF FAI 57/70 NORTHBOUND ENTRANCE RAMP AS WELL AS THE
 2 OUTSIDE LANES AND OUTSIDE SHOULDER OF FAI 57/70 NORTHBOUND
- STAGE 3: RELOCATE TRAFFIC CONTROL BARRIER AND STAGE THE INSIDE LANES
 AND INSIDE SHOULDERS OF FAI 57/70 NORTHBOUND AND SOUTHBOUND
- STAGE 4: RELOCATE TRAFFIC CONTROL BARRIER AND STAGE THE OUTSIDE 2 LANES AND OUTSIDE SHOULDER OF FAI 57/70 SOUTHBOUND

STRIPING & TEMPORARY CONCRETE BARRIER DETAILS STAGE IV TRAFFIC – LOCATION 1





NOTE: SEE CORRESPONDING TRAFFIC CONTROL STANDARDS
FOR LAYOUT OF TRAFFIC CONTROL DEVICES NOT SHOWN
ON THIS DETAIL. ALL PAVEMENT MARKING SHOWN ON THIS
DETAIL AS WELL AS THE COORESPONDING TRAFFIC CONTROL
STANDARD SHALL BE INCLUDED IN THE COST OF THE TRAFFIC
CONTROL STANDARD BEING UTILIZED AND NO ADDITIONAL
COMPESATION SHALL BE ALLOWED. REMOVAL OF THESE PAVEMENT
MARKINGS SHALL BE INCLUDED IN THE COST OF TRAFFIC CONTROL
STANDARD AS WELL.

LENSES ON THE REFLECTIVE PAVEMENT MARKERS IN THE TAPER AREAS SHALL BE REMOVED, STORED AND REINSTALLED UPON THE REMOVAL OF THE LANE CLOSURE. ANY BROKEN OR MISSING LENSES SHALL BE REPLACED. THIS WORK SHALL BE INCLUDED IN THE COST OF THE TRAFFIC CONTROL STANDARD.

*D7 BRIDGE PAINTING 2017-4

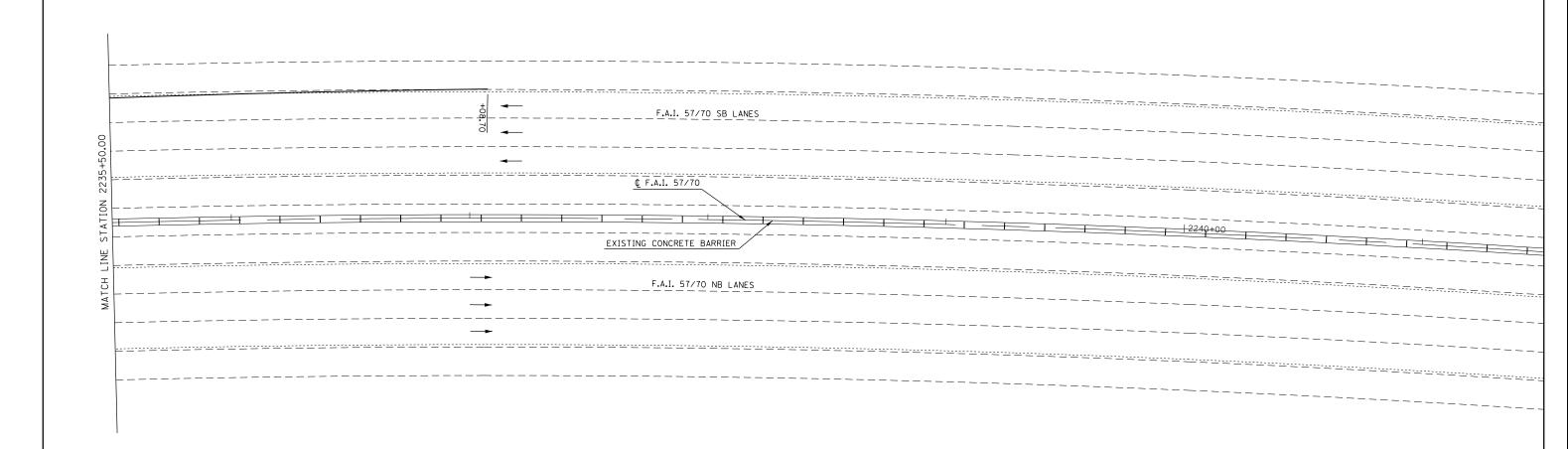
FILE NAME =	USER NAME = steffenmk	DESIGNED -	REVISED -				F.A.I.	SECTION	COUNTY TOTAL SI
pw:\\IL084EBIDINTEG.:111:nois.gov:PWIDOT\Do	cuments\IDOT Offices\District 7\Projects\747	73)RAMN ta\CAÐsheets\D774773-sht-plan.dg		STATE OF ILLINOIS		STAGE IV DETAILS — LOCATION 1	57/70	•	EFFINGHAM 42
	PLOT SCALE = 40.0000 '/ in.	CHECKED -	REVISED -	DEPARTMENT OF TRANSPORTATION					CONTRACT NO. 74
Default	PLOT DATE = 2/3/2017	DATE -	REVISED -		SCALE:	SHEET 8 OF 9 SHEETS STA. TO STA.		ILLINOIS FED. A	ID PROJECT

STAGE 1: STAGE SOUTH HALF OF FAI 57/70 NORTHBOUND ENTRANCE RAMP

- STAGE 2: RELOCATE TRAFFIC CONTROL BARRIER TAPER AND STAGE NORTH HALF
 OF FAI 57/70 NORTHBOUND ENTRANCE RAMP AS WELL AS THE
 2 OUTSIDE LANES AND OUTSIDE SHOULDER OF FAI 57/70 NORTHBOUND
- STAGE 3: RELOCATE TRAFFIC CONTROL BARRIER AND STAGE THE INSIDE LANES
 AND INSIDE SHOULDERS OF FAI 57/70 NORTHBOUND AND SOUTHBOUND
- STAGE 4: RELOCATE TRAFFIC CONTROL BARRIER AND STAGE THE OUTSIDE 2 LANES AND OUTSIDE SHOULDER OF FAI 57/70 SOUTHBOUND

STRIPING & TEMPORARY CONCRETE BARRIER DETAILS STAGE IV TRAFFIC – LOCATION 1



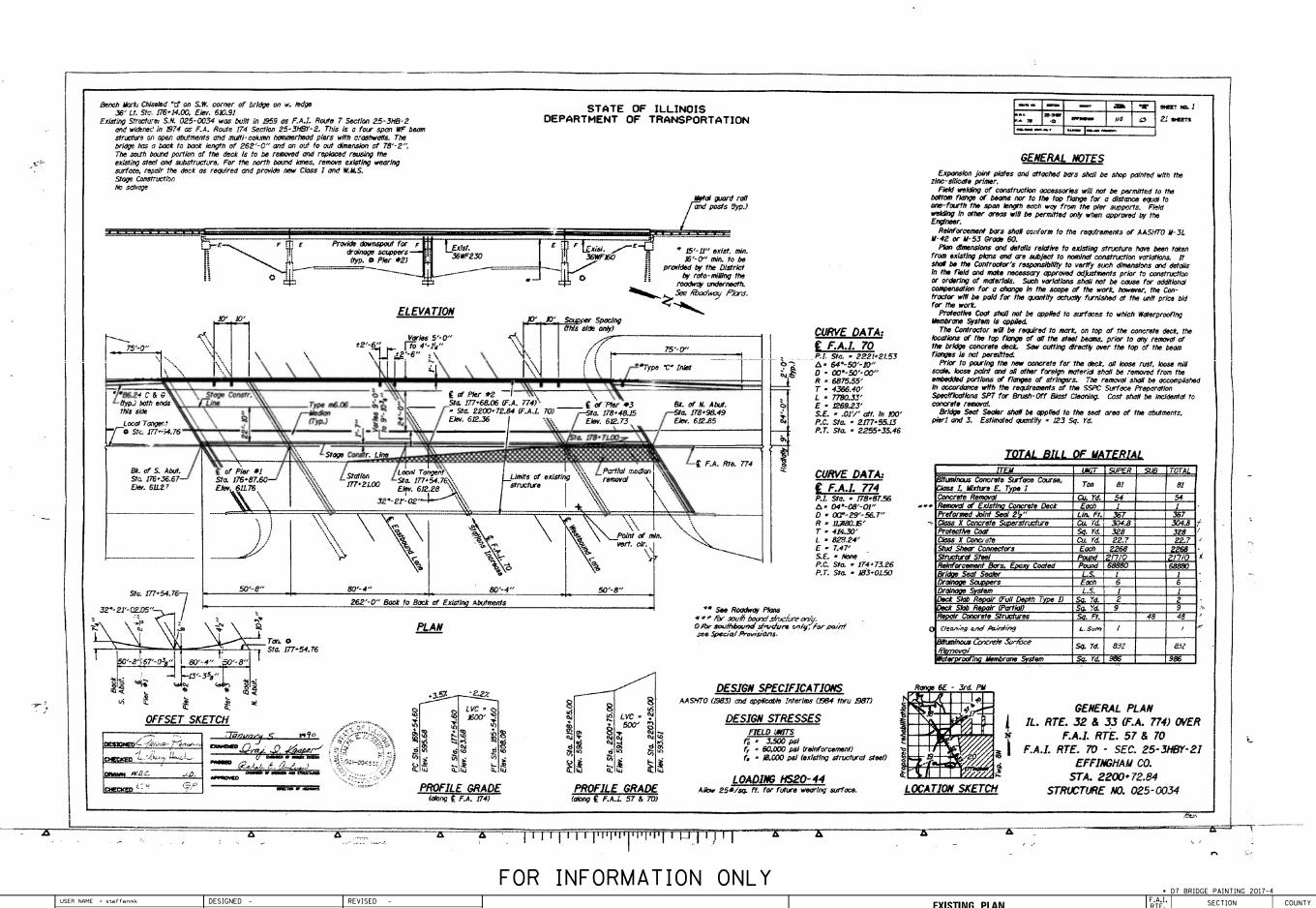


NOTE: SEE CORRESPONDING TRAFFIC CONTROL STANDARDS
FOR LAYOUT OF TRAFFIC CONTROL DEVICES NOT SHOWN
ON THIS DETAIL. ALL PAVEMENT MARKING SHOWN ON THIS
DETAIL AS WELL AS THE COORESPONDING TRAFFIC CONTROL
STANDARD SHALL BE INCLUDED IN THE COST OF THE TRAFFIC
CONTROL STANDARD BEING UTILIZED AND NO ADDITIONAL
COMPESATION SHALL BE ALLOWED. REMOVAL OF THESE PAVEMENT
MARKINGS SHALL BE INCLUDED IN THE COST OF TRAFFIC CONTROL
STANDARD AS WELL.

LENSES ON THE REFLECTIVE PAVEMENT MARKERS IN THE TAPER AREAS SHALL BE REMOVED, STORED AND REINSTALLED UPON THE REMOVAL OF THE LANE CLOSURE. ANY BROKEN OR MISSING LENSES SHALL BE REPLACED. THIS WORK SHALL BE INCLUDED IN THE COST OF THE TRAFFIC CONTROL STANDARD.

*D7 BRIDGE PAINTING 2017-4

FILE NAME =	USER NAME = steffenmk	DESIGNED -	REVISED -				F.A.I. RTE.	SECTION	COUNTY TOTAL SHEET NO.
pw:\\IL084EBIDINTEG.:ll:nois.gov:PWIDOT\Do	cuments\IDOT Offices\District 7\Project	s\747 730.R4WtN sta\CABsheets\D7747:	Pre-meg METTOES	STATE OF ILLINOIS		STAGE IV DETAILS — LOCATION 1	57/70	•	EFFINGHAM 42 29
	PLOT SCALE = 40.00000 '/ in.	CHECKED -	REVISED -	DEPARTMENT OF TRANSPORTATION					CONTRACT NO. 74773
Default	PLOT DATE = 2/3/2017	DATE -	REVISED -		SCALE:	SHEET 9 OF 9 SHEETS STA. TO STA.		ILLINOIS FED.	AID PROJECT



STATE OF ILLINOIS

DEPARTMENT OF TRANSPORTATION

EXISTING PLAN

STRUCTURE 025-0034

OF 5 SHEETS STA.

SCALE: N/A

SHEET 1

57/70

EFFINGHAM 42 30

CONTRACT NO. 74773

FILE NAME :

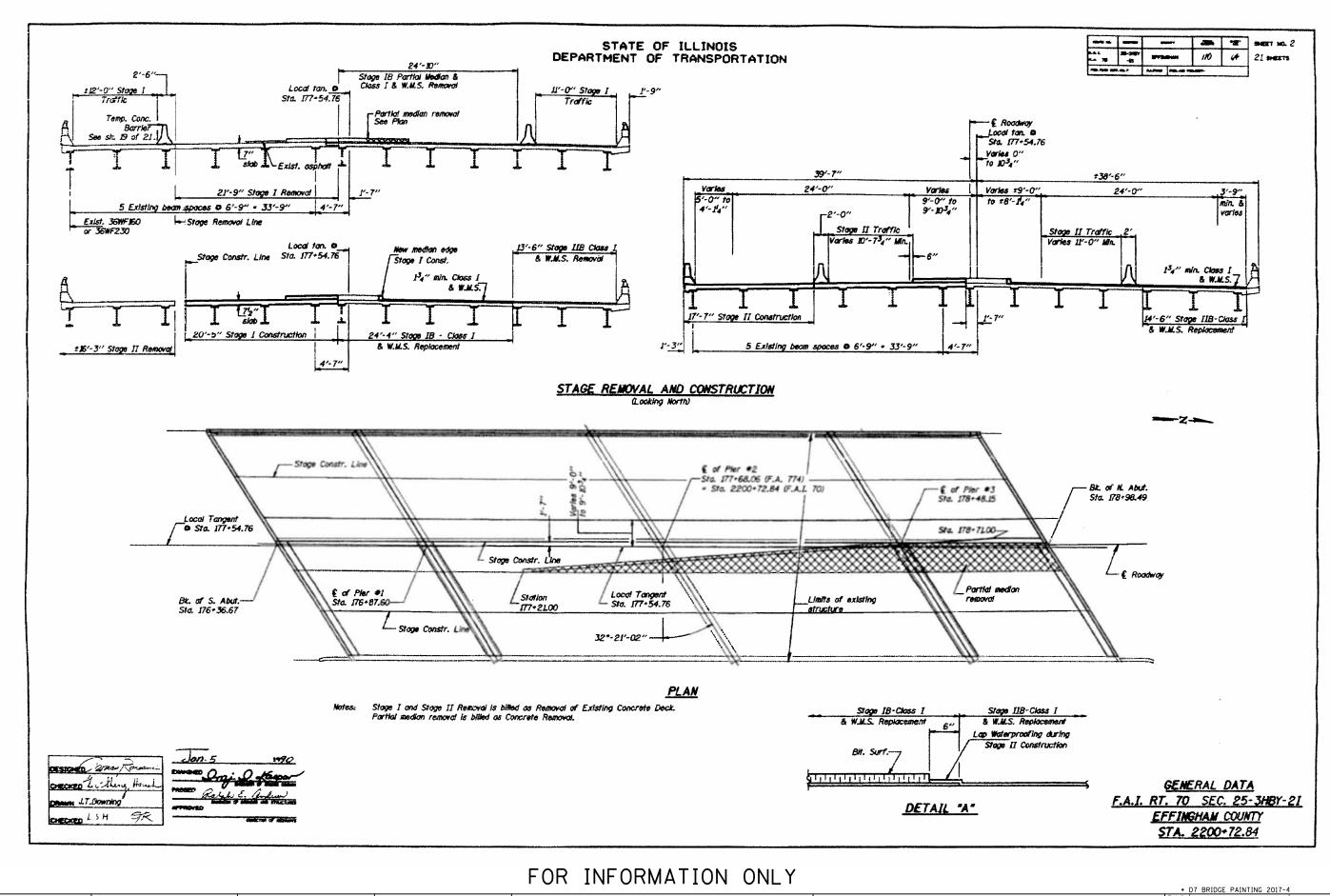
w:\\IL084EBIDINTEG.:111:nois.gov:PWIDOT\Documents\IDOT Offices\District 7\Projects\74

3NRANNata\CADsheets\D774773-sht-detail

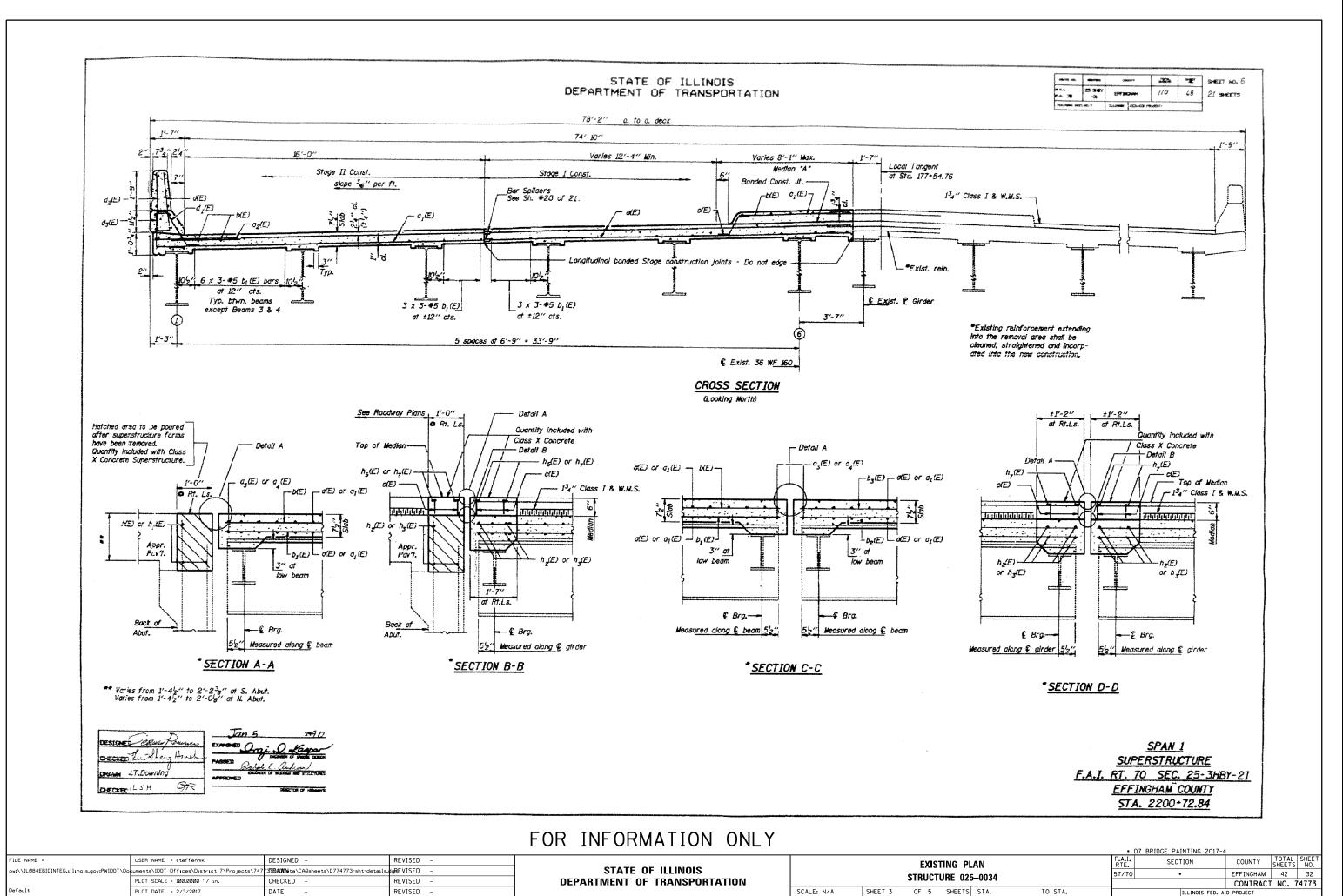
CHECKED

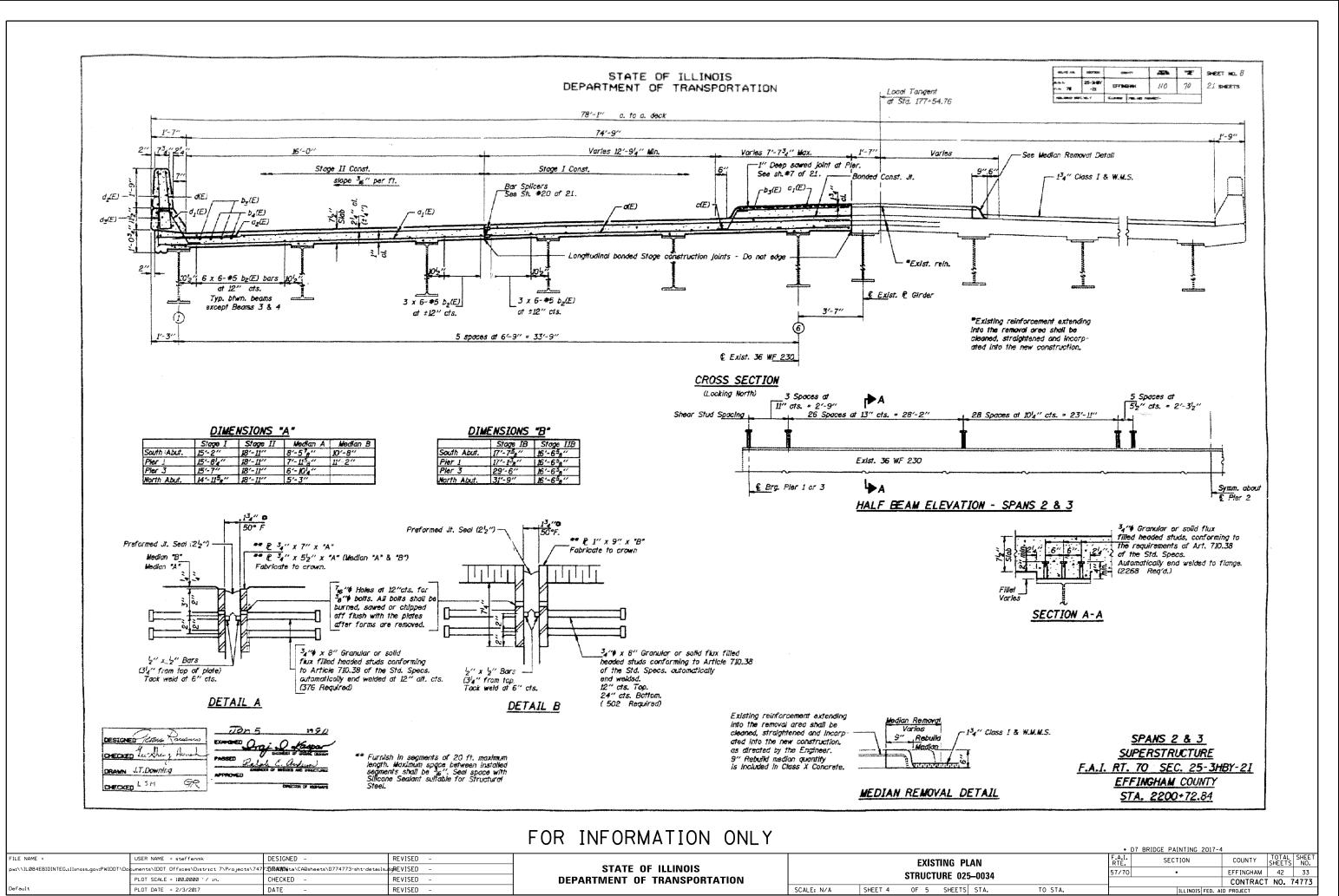
-REVISED

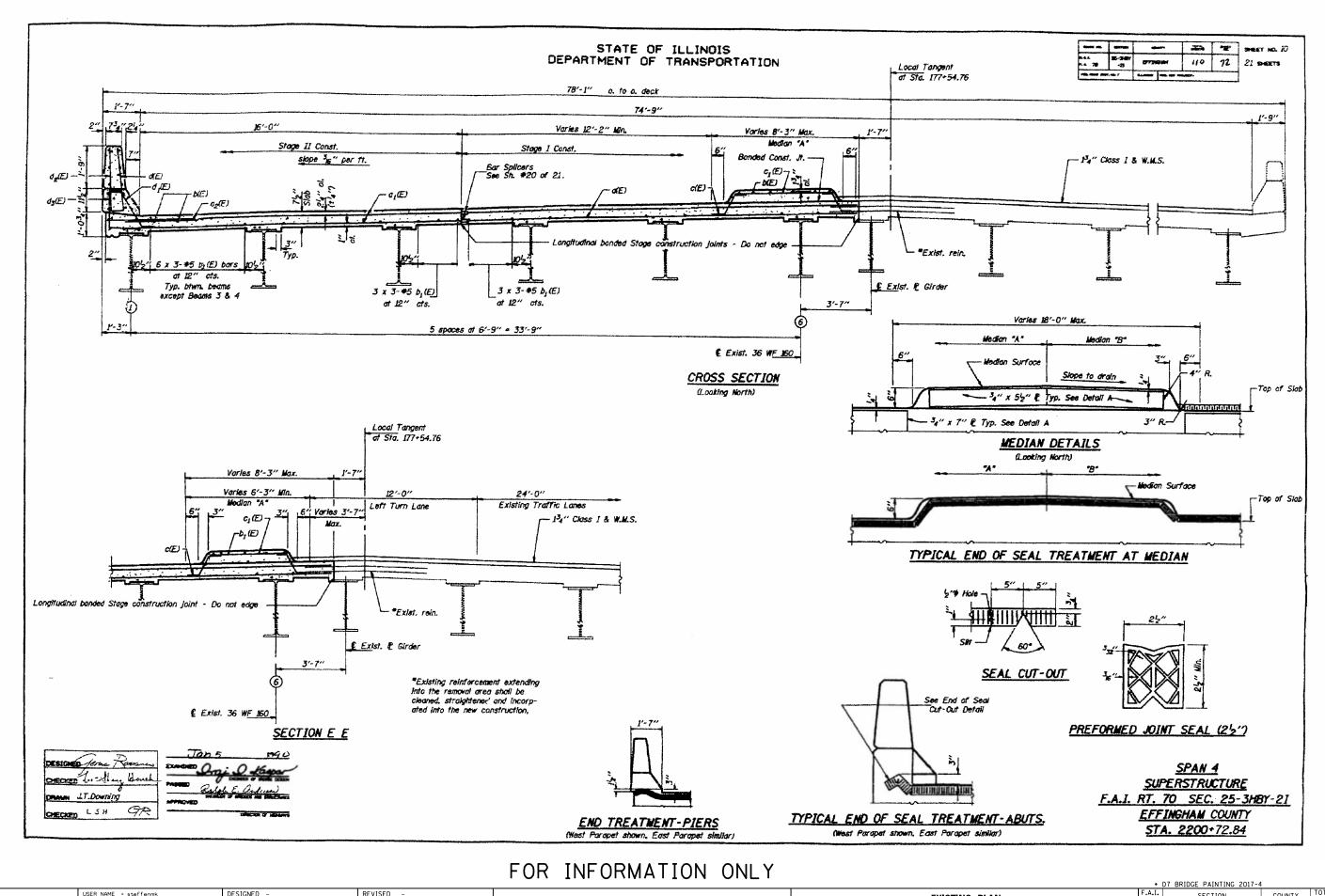
REVISED



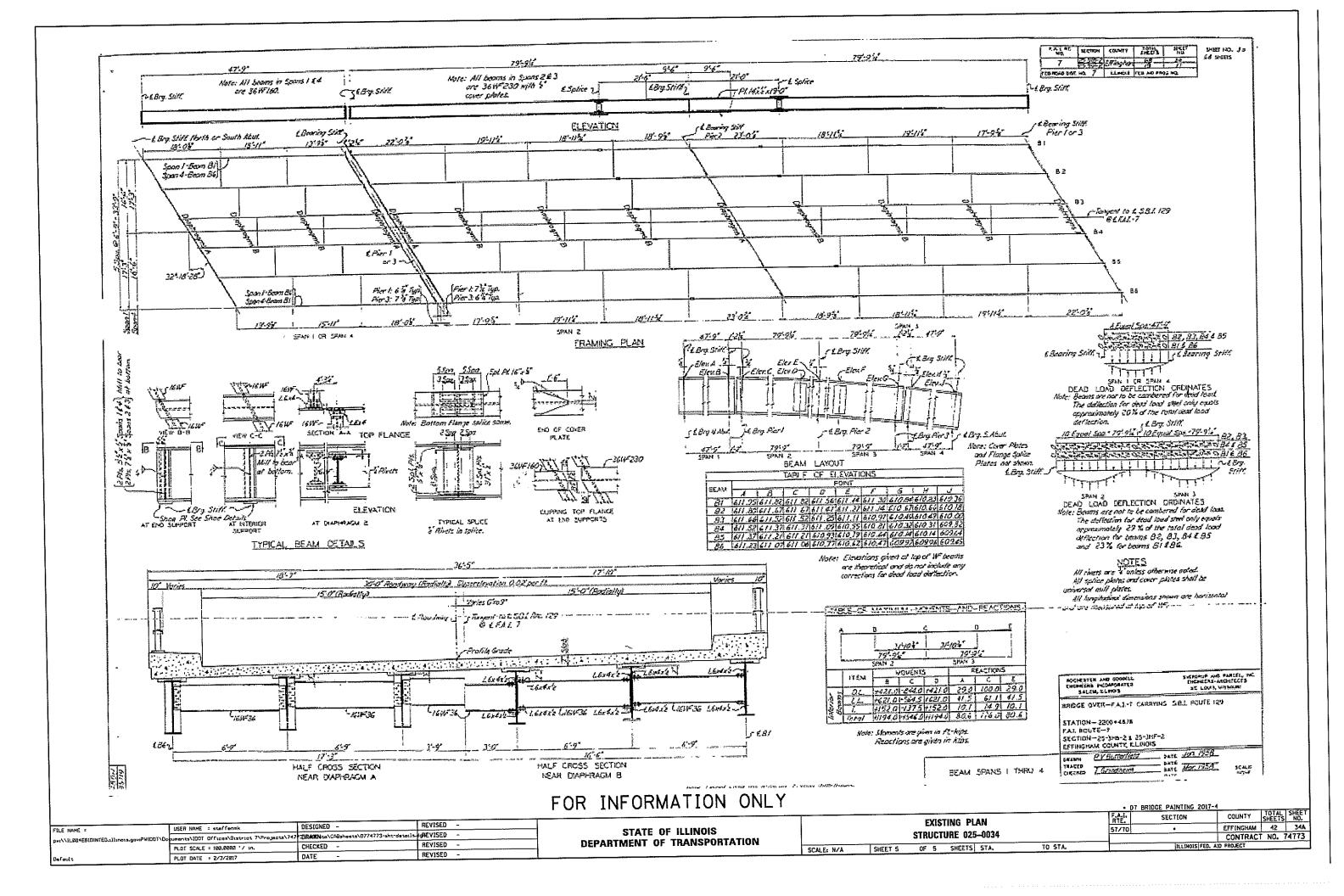
FILE NAME =	USER NAME = steffenmk	DESIGNED -	REVISED -				FXI	STING	ΡΙ ΔΝ			F.A.I.	SECTION	۱	COUNTY	SHEFTS	SHEET NO.
pw:\\ILØ84EBIDINTEG.1ll1no1s.gov:PWIDOT\Do	:uments\IDOT Offices\District 7\Projects\747	3DRAMMita\CAÐsheets\D774773-sht-details.	dgREVISED −	STATE OF ILLINOIS							•	57/70	•		FFFINGHAM	42	31
	PLOT SCALE = 100.0000 '/ in.	CHECKED -	REVISED -	DEPARTMENT OF TRANSPORTATION			SIKUU	CTURE (U25 – U	034	•				CONTRAC	T NO. 7	4773
Default	PLOT DATE = 2/3/2017	DATE -	REVISED -		SCALE: N/A	SHEET 2	0F 5	SHEE	TS ST	A. TO	STA.		ILLI	NOIS FED. AII			

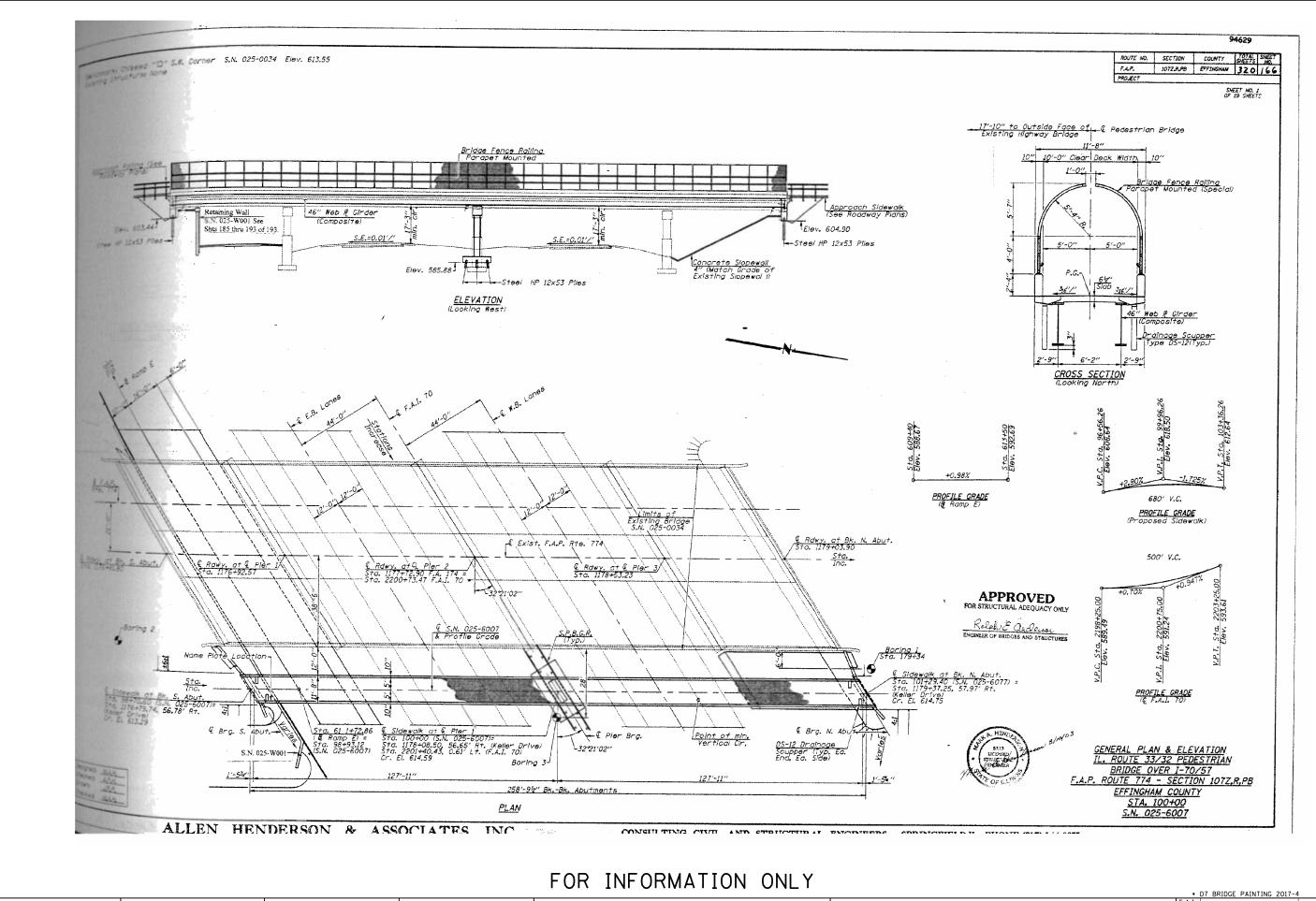




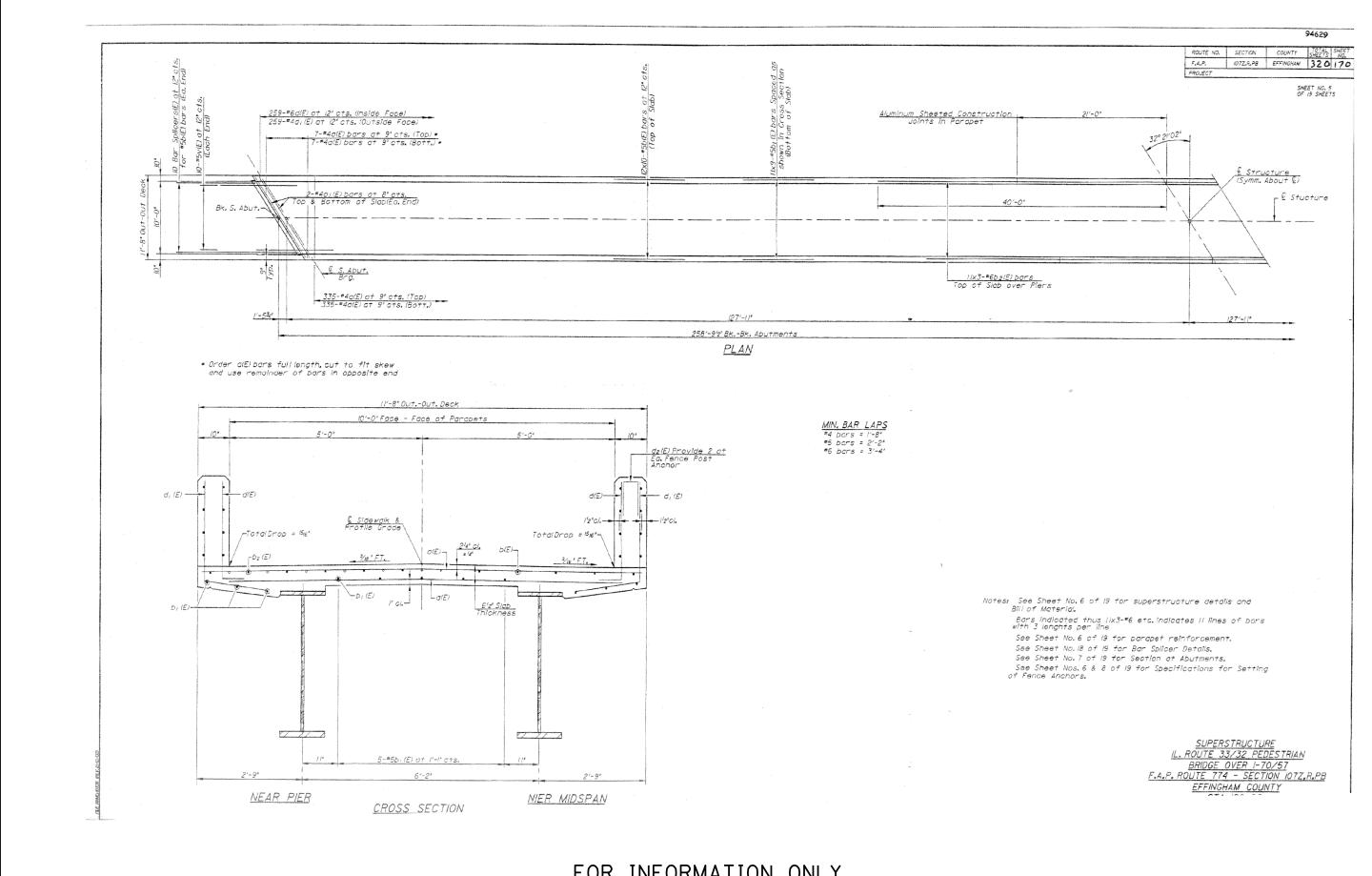


	FILE NAME =	USER NAME = steffenmk	DESIGNED -	REVISED -				FXIS	STING	PIΔN		RTF	SECTION		COUNTY	SHEETS 3	NO.
	pw:\\ILØ84EBIDINTEG.1ll1no1s.gov:PWIDOT\Do	cuments\IDOT Offices\District 7\Projects\747	3DRANNita\CAÐsheets\D774773-sht-details.	dgREVISED −	STATE OF ILLINOIS							57/70	•		FFFINGHAM	42	34
		PLOT SCALE = 100.00000 ' / in.	CHECKED -	REVISED -	DEPARTMENT OF TRANSPORTATION		÷	SIKUUI	IUKE U	025-0034		0			CONTRACT	T NO. 74	4773
L	Default	PLOT DATE = 2/3/2017	DATE -	REVISED -		SCALE: N/A	SHEET 5	0F 5	SHEE.	TS STA.	TO STA.		ILLINO	IS FED. AID			





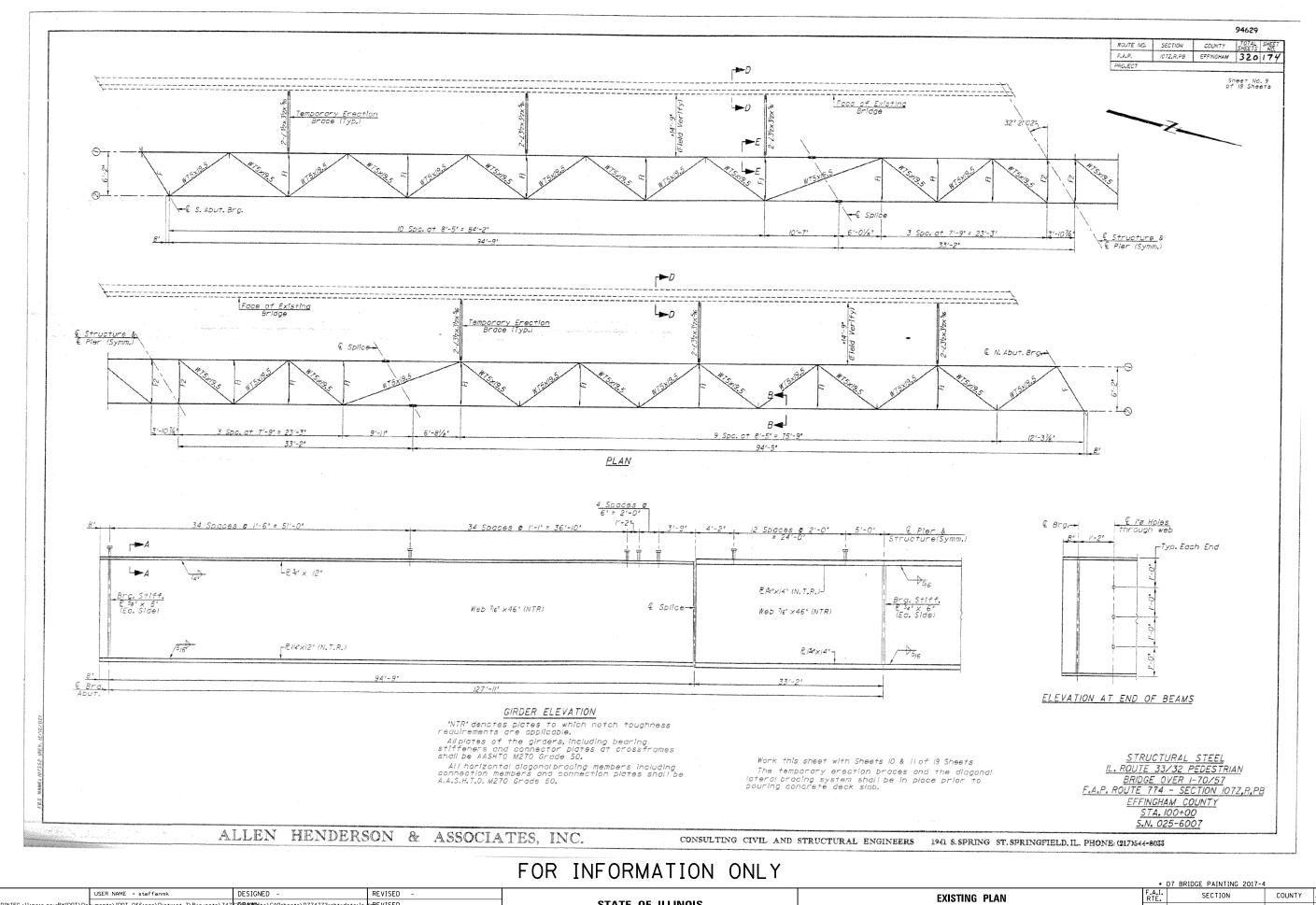
FILE NAME =	USER NAME = steffenmk	DESIGNED -	REVISED -				EXISTING	G PLAN		RTE.	SECTION	COUNTY	SHEETS SH	NO.
pw:\\ILØ84EBIDINTEG.:ll:no:s.gov:PWIDOT\Do	cuments\IDOT Offices\District 7\Projects\747	73 DRADKh ita\CAÐsheets\D774773-sht-details.	dgREVISED −	STATE OF ILLINOIS						57/70	•	EFFINGHAM	42	35
	PLOT SCALE = 100.0000 ' / in.	CHECKED -	REVISED -	DEPARTMENT OF TRANSPORTATION			STRUCTURE	: UZ5-6UU <i>1</i>				CONTRAC	T NO. 747	73
Default	PLOT DATE = 2/3/2017	DATE -	REVISED -		SCALE: N/A	SHEET 1		EETS STA.	TO STA.		ILLINOIS FED. A	ID PROJECT		



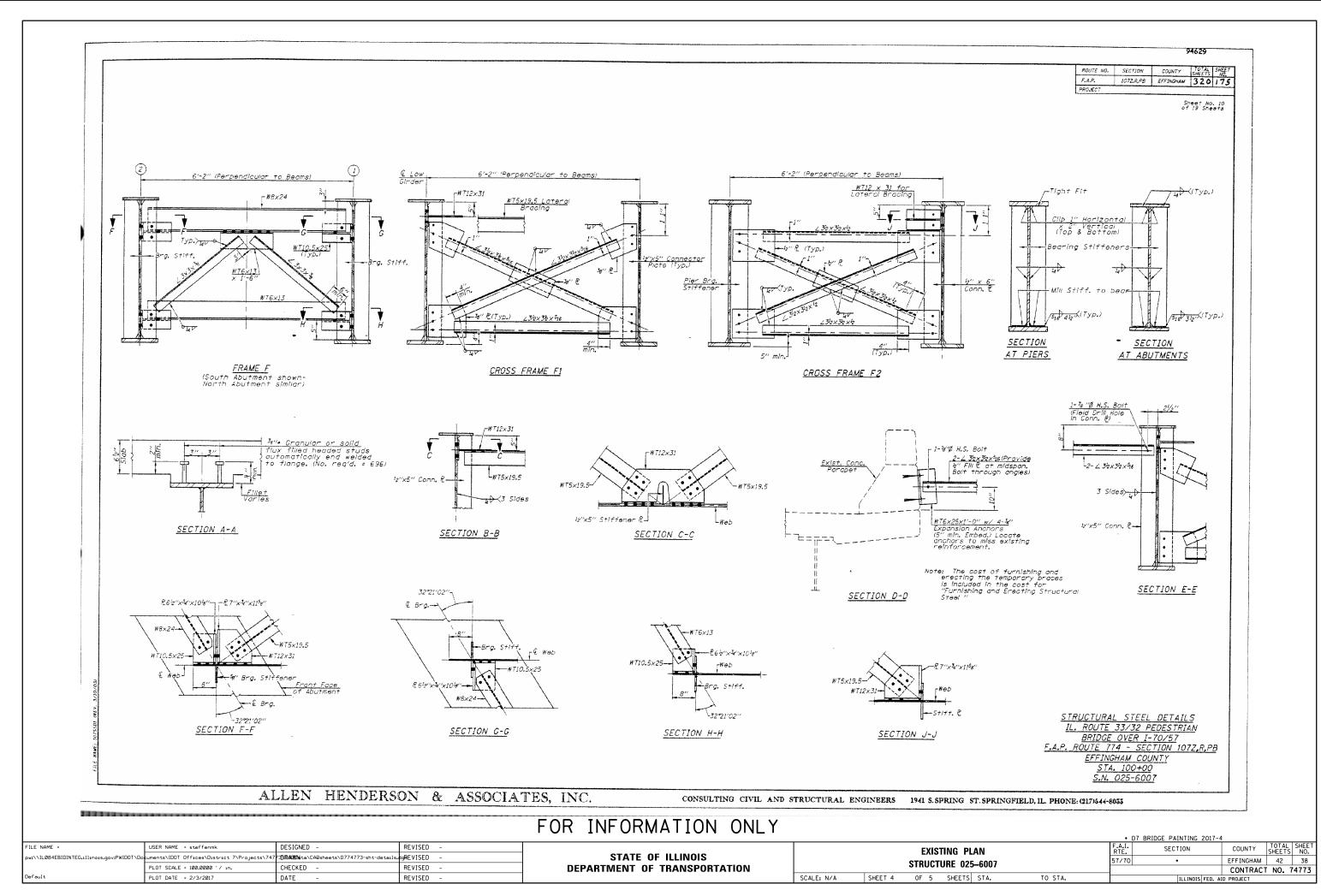
FOR INFORMATION ONLY

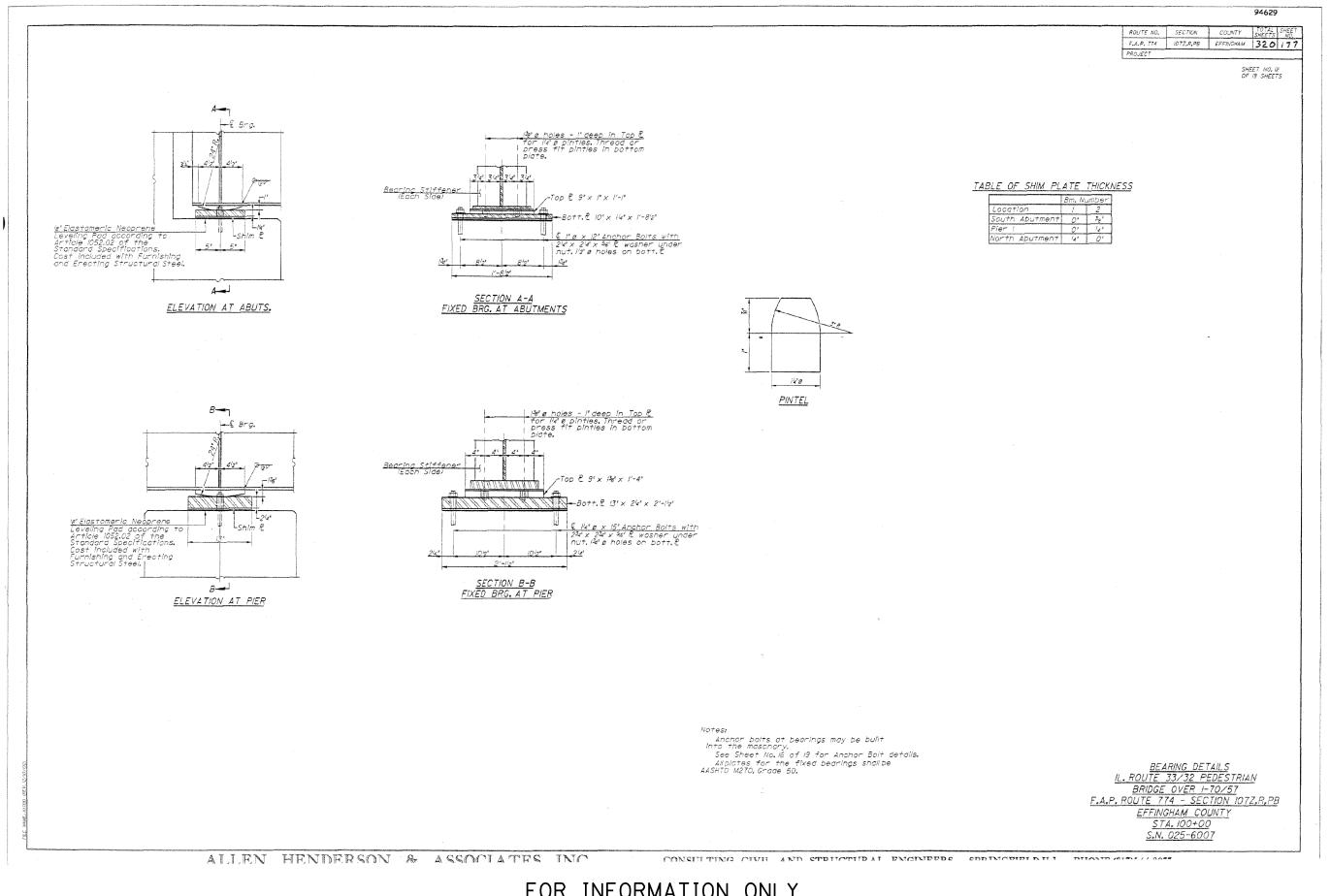
	FILE NAME =	USER NAME = steffenmk	DESIGNED -	REVISED -				F	XISTII	NG P	NΔI		RTF.	S	SECTION	COUNTY	SHEET	TS NO.
	pw:\\ILØ84EBIDINTEG.:ll:no:s.gov:PWIDOT\Do	cuments\IDOT Offices\District 7\Projects\747	3DRANNita\CAÐsheets\D774773-sht-details.	dgREVISED −	STATE OF ILLINOIS								57/70		•	FFFINGHA	M 42	36
		PLOT SCALE = 100.00000 ' / in.	CHECKED -	REVISED -	DEPARTMENT OF TRANSPORTATION			SIK	UCTU	KE UZ	25–6007					CONTRA	CT NO.	. 74773
L	Default	PLOT DATE = 2/3/2017	DATE -	REVISED -		SCALE: N/A	SHEET 2	OF	5 5	SHEETS	S STA.	TO STA.			ILLINOIS FED. A	ID PROJECT		

• D7 BRIDGE PAINTING 2017-4



1	FILE NAME =	USER NAME = steffenmk	DESIGNED -	REVISED -				FXIST	ING PLAN		F.A.I.	SECTION	COUNTY	TOTAL SHEET
,	pw:\\IL084EBIDINTEG.:1l1:no1s.gov:PWIDOT\Do	cuments\IDOT Offices\District 7\Projects\747	73DRADNN ta\CAÐsheets\D774773-sht-details.	dgREVISED −	STATE OF ILLINOIS						57/70	•	EFFINGHAM	42 37
		PLOT SCALE = 100.0000 ' / in.	CHECKED -	REVISED -	DEPARTMENT OF TRANSPORTATION			SIKUUIU	JRE 025–6007				CONTRACT	T NO. 74773
ľ	Default	PLOT DATE = 2/3/2017	DATE -	REVISED -		SCALE: N/A	SHEET 3	0F 5	SHEETS STA.	TO STA.		ILLINOIS FED. A	ID PROJECT	





FOR INFORMATION ONLY

FILE NAME =	USER NAME = steffenmk	DESIGNED -	REVISED -				FXIS	STING PLAN		F.A.I.	SECTION	COUNTY	SHEET NO.
pw:\\ILØ84EBIDINTEG.:111:no:s.gov:PWIDOT\Do	cuments\IDOT Offices\District 7\Projects\747	3DRAMMita\CAÐsheets\D774773-sht-details.	dgREVISED -	STATE OF ILLINOIS						57/70	•	EFFINGHAM	42 39
	PLOT SCALE = 100.0000 '/ in.	CHECKED -	REVISED -	DEPARTMENT OF TRANSPORTATION			STRUC	TURE 025–6007		0.1.10			T NO. 74773
Default	PLOT DATE = 2/3/2017	DATE -	REVISED -		SCALE: N/A	SHEET 5	0F 5	SHEETS STA.	TO STA.		ILLINOIS FED.	ID PROJECT	

• D7 BRIDGE PAINTING 2017-4

