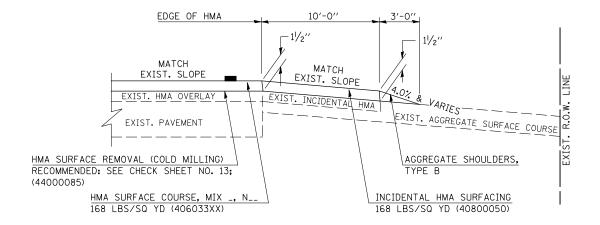
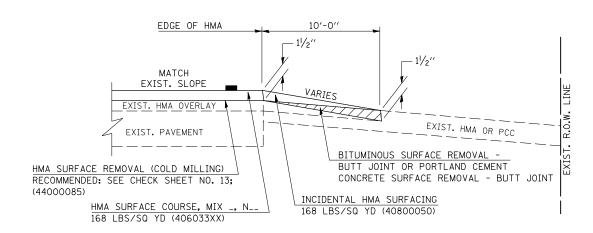
PROJECTS WITHOUT RECONSTRUCTION

S.M.A.R.T. IMPROVEMENTS (POLICY RESURFACING; BDE 53-4.03; 1/2")

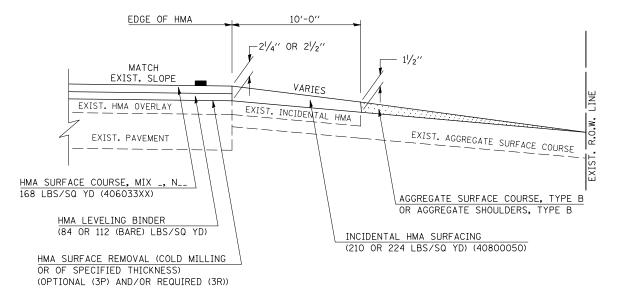


EXISTING AGGREGATE ENTRANCE

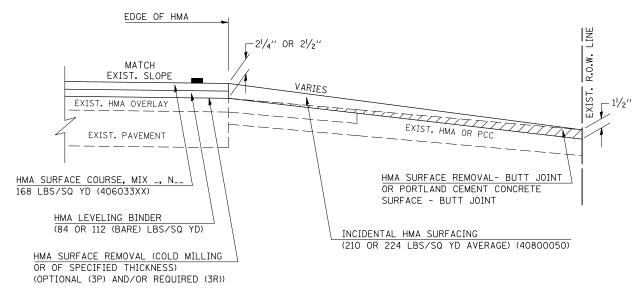


EXISTING HMA OR PCC ENTRANCE

"3P" OR "3R" IMPROVEMENTS (POLICY RESURFACING; BDE 53-4.02; $2^{1}/4^{"}$ OR $2^{1}/2^{"}$ ON BARE CONCRETE)



EXISTING AGGREGATE ENTRANCE



EXISTING HMA OR PCC ENTRANCE

Note: All dimensions are in INCHES (millimeters) unless otherwise shown.

DISTRICT 5 DETAIL NO. 40800050C

F.A.P. RTE.	SECTION	COUNTY	TOTAL SHEETS	SHI
676	(9-1,9)RS	MCLEAN	81	7
		CONTRACT	NO. 7	070

_	l
G	
IT	DEP

STATE OF ILLINOIS PARTMENT OF TRANSPORTATION

PRIVATE AND COMMERCIAL ENTRANCES (NONCOMMERCIAL AND COMMERCIAL RURAL) SCALE: NA

SHEET NO. 1 OF 2 SHEETS STA. FED. ROAD DIST. NO. | ILLINOIS | FED. AID PROJECT

DESIGNED FILE NAME = REVISED - 12/08/06 TJB USER NAME = sherer.jm c:\pw_work\PWIDOT\SHERERJM\dØ109813\d570768-sht-details.dqr DRAWN REVISED 09/21/07 KAG CHECKED REVISED 05/02/08 KJ PLOT DATE = 2/24/2010 DATE REVISED