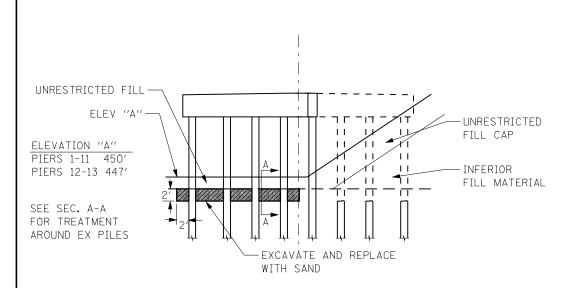


CAPPING RESTRICTED FILL

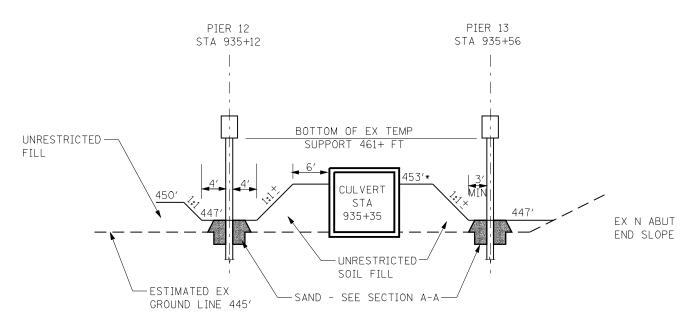
NOTE: IF NO RIPRAP IS PROPOSED, THE 8' UNRESTRICTED SOIL CAP SHOULD BE MEASURED FROM THE PROPOSED SLOPE FACE.



STAGE I FILL STA 929+89 TO STA 936+01

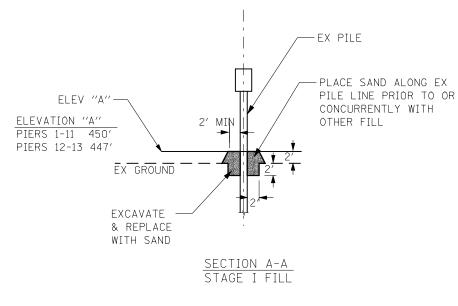
NOTE: THE MAXIMUM FILL ELEVATION "A" BENEATH
STAGE I TRAFFIC IS REQUIRED TO PREVENT DOWNDRAG INDUCED
FAILURE OF THE EXISTING PILES.

EXISTING PILES SHALL BE REMOVED TO 2 FT BELOW THE EXISTING GROUND LINE.

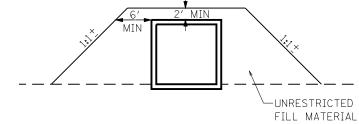


STAGE I FILL SECTION AT PIERS 12 & 13 & AT NEW CULVERT

* FILL HEIGHT MAY BE INCREASED AS HEADROOM ALLOWS TOP OF SLOPE LINES SHOWN ON THE STAGE I SECTIONS AT PIERS 12 & 13 STILL APPLY.



SCALE:



SECTION THROUGH CULVERT FILL -- STA 935+35

FILE NAME =	USER NAME = laughlinrl	DESIGNED -	REVISED -	Г
c:\pw_work\PWIDOT\LAUGHLINRL\dØ134498\B	ig Lake Fill Details.dgn	DRAWN -	REVISED -	
	PLOT SCALE = 16.0000 '/ IN.	CHECKED -	REVISED -	
	PLOT DATE = Mar-31-2009 07:57:12AM	DATE -	REVISED -	

STATE OF	ILLINOIS
DEPARTMENT OF T	RANSPORTATION

BIG LAKE FILL DETAILS			F.A.P RTE. SECTION		COUNTY	TOTAL SHEETS	SHEET NO.		
			614	144(B-	1, B-2)	CASS, MASON	351	104	
							CONTRACT	NO. 7	2A76
	SHEET NO. 1 OF 1 SHEETS	STA.	TO STA.	FED. RO	DAD DIST. NO.	ILLINOIS FED. A	ID PROJECT		