06-12-2020 LETTING ITEM 006

STATE OF ILLINOIS
DEPARTMENT OF TRANSPORTATION

**DIVISION OF HIGHWAYS** 

## PROPOSED HIGHWAY PLANS

VARIOUS LOCATIONS
SECTION 19-00999-69-TL
PROJECT EEWM(998)
SNOW PROOF TRAFFIC SIGNAL HEAD RETROFIT
LAKE COUNTY

C-91-149-20

FOR LOCATION MAP
SEE SHEET 3



Plans Prepared By: LakeCounty Division of Transportation			
Signature:	18/	5020	
Ittinais License No:		062-057174	
Expiration Date:		11/30/2021	
Fields		CIVIL	



19-00999-69-TL

LAKE

CONTRACT NO. 61G49

STATE OF ILLINOIS
DEPARTMENT OF TRANSPORTATION

Approved

Approved

LAKE COUNTY, COUNTY ENGINEER

Passed

T-1/-2020

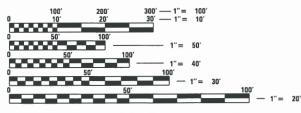
C-1/-2020

C-1/

PRINTED BY THE AUTHORITY OF THE STATE OF ILLINOIS

FOR INDEX OF SHEETS, SEE SHEET NO. 2

FOR LIST OF HIGHWAY STANDARDS, SEE SHEET NO. 2



FULL SIZE PLANS HAVE BEEN PREPARED USING STANDARD ENGINEERING SCALES. REDUCED SIZED PLANS WILL NOT CONFORM TO STANDARD SCALES. IN MAKING MEASUREMENTS ON REDUCED PLANS, THE ABOVE SCALES MAY BE USED.

J.U.L.I.E.
JOINT UTILITY LOCATION INFORMATION FOR EXCAVATION
1-800-892-0123
OR 811

PROJECT ENGINEER PROJECT MANAGER

**CONTRACT NO. 61G49** 

AID PROGRAM ENGINEER: CARMEN E. RAMOS, P.E., SCHAUMBURG, IL

0

### INDEX OF SHEETS

- COVER SHEET
- 2 INDEX OF SHEETS, HIGHWAY STANDARDS & SUMMARY OF QUANTITIES
- S LOCATION MAP
- SCHEDULE OF QUANTITIES
- 5 LCDOT DETAILS

### **HIGHWAY STANDARDS**

N/A NO APPLICABLE IDOT HIGHWAY STANDARDS

### SUMMARY OF QUANTITIES

	CODE NO.	ITEM	UNIT	TOTAL QUANTITY
	67100100	MOBILIZATION	L SUM	1.0
*	85000200	MAINTENANCE OF EXISTING TRAFFIC SIGNAL INSTALLATION	EACH	177.0
*	X7010216	TRAFFIC CONTROL AND PROTECTION, (SPECIAL)	L SUM	1.0
*	X8809005	LED SIGNAL FACE, LENS COVER	EACH	1,419.0

\* DENOTES SPECIAL PROVISION

oult U:\001\Traffic\2019 Heated LED-SnowProc

LakeCounty
Division of Transportation

USER NAME = HD24330	DESIGNED -	REVISED -	
	DRAWN -	REVISED -	
PLOT SCALE :	CHECKED -	REVISED -	
PLOT DATE = 2/17/2020	DATE -	REVISED -	

SCALE:

INDEX OF SHEETS, HIGHWAY STANDARDS & SUMMARY OF QUANTITIES		
		19
& SUMMANT OF COANTITIES		
CHEET OF CHEET CTA TO CTA		

# LOCATION MAP



PROJECT LOCATION (LCDOT OWNED SIGNAL)
 SEE SHEET 4 FOR INTERSECTION LIST

SCALE:

LakeCounty
Division of Transportation

 USER NAME = HD24330
 DESIGNED REVISED 

 DRAWN REVISED 

 PLOT SCALE =
 CHECKED REVISED 

 PLOT DATE = 2/17/2020
 DATE REVISED

STATE OF ILLINOIS
DEPARTMENT OF TRANSPORTATION

LOCATION	Quantity (EACH)
Alleghany Rd & Peterson Rd	10
Almond Rd & Gages Lake Rd	8
Almond Rd & Julie Ln/Warren HS	8
Almond Rd & Washington St	8
Aptakisic Rd & Barday Blvd	8
Aptakisic Rd & Bond St	6
Aptakisic Rd & Brandywyn Ln	8
Aptakisic Rd & Buffalo Grove Rd	8
Aptakisic Rd & Leider Ln/Schelter Rd	8
Aptakisic Rd & Parkway Dr	8
Aptakisic Rd & Prairie Rd	6
Aptakisic Rd & Weiland Rd	6
Arlington Heights Rd & Checker Dr	8
Big Hollow Rd & Frontage Rd	8
Bonner Rd & Darrell Rd	6
Bonner Rd & Fairfield Rd	6
Bonner Rd & Old Rand Rd	8
Buffalo Grove Rd & Deerfield Pkwy	8
Buffalo Grove Rd & Old Checker Rd	8
Buffalo Grove Rd & Port Clinton Rd	6
Buffalo Grove Rd & Thompson Rd	8
Butterfield Rd & Allanson Rd	12
Butterfield Rd & Crane Blvd	8
Butterfield Rd & Golf Rd	8
Butterfield Rd & Hawthorn Pkwy	8
Butterfield Rd & Huntington Dr	8
Butterfield Rd & Virginia Ave/St William Dr	8
Butterfield Rd & Winchester Rd	8
Cedar Lake Rd & Amarias Dr	6
Cedar Lake Rd & Clarendon Rd	10
Cedar Lake Rd & Hart Rd	6
Cedar Lake Rd & Rollins Rd	8
Cedar Lake Rd & Rosedale Rd	8
Cedar Lake Rd & Washington St	13
Center St & Atkinson Rd	8
Cuba Rd & Ela Rd	8
Darrell Rd & Roberts Rd	8
Deep Lake Rd & Grass Lake Rd	8
Deerfield Pkwy & Buffalo Grove Fire Station	6
Deerfield Pkwy & Busch Pkwy	7
Deerfield Pkwy & Commerce Ct	8
Deerfield Pkwy & Highland Grove Dr	8
Deerfield Pkwy & Weiland Rd	8
Deerfield Pkwy & Woodmans	14
Deerfield Rd & Carlisle Ave-Heather Rd	11
Deerfield Rd & Deerfield Square Deerfield Rd & Jewel Entrance	8
Deerfield Rd & Kenton Rd-Kipling Pl	10
Deerfield Rd & Castlewood Ln	8
Deerfield Rd & Parkway North	8

LOCATION	Quantity (EACH)
Deerfield Rd & Portwine Rd	8
Deerfield Rd & Richfield Rd	10
Deerfield Rd & Ridge Rd	10
Deerfield Rd & Robert York Ave	9
Deerfield Rd & Rosemary Ter	10
Deerfield Rd & Saunders Rd/Riverwoods Rd	8
Deerfield Rd & Wilmot Rd	8
Delany Rd & Continental Dr	
Delany Rd & Gent Dr	
Delany Rd & Grove Ave	
Delany Rd & Porett Dr	
Delany Rd & Ryan Rd	
Delany Rd & St Paul Ave	
Delany Rd & Sunset Ave	
Delany Rd & Wadsworth Rd	
Delany Rd & York House Rd	
Diamond Lake Rd & Gilmer Rd	
Dilley's Rd & Pinewood Rd/Nations Dr	10
Dilley's Rd & Stearns School Rd	
Fairfield Rd & Gossell Rd	
Fairfield Rd & Lake Shore Dr	
Fairfield Rd & Nippersink Rd	
Fairfield Rd & Old McHenry Rd	
Fairfield Rd & Rollins Rd	
Fremont Center Rd & Fremont Schools	
Fremont Center Rd & Gilmer Rd	
Gages Lake Rd & Hunt Club Rd	
Gages Lake Rd & Mill Rd	
Gilmer Rd & Ellis Dr	
Gilmer Rd & Hawley St	
Gilmer Rd & Liberty Lakes Blvd	
Gilmer Rd & Schwerman Rd	
Golf Rd & Jackson St	
Golf Rd & Yeoman St	
Grass Lake Rd & Beck Rd (South)	
Grass Lake Rd & Eagle Way (Lakes High School)	
Grass Lake Rd & State Park Rd	
Greenleaf St & Washington St	
Hainesville Rd & Rollins Rd	1
Hainesville Rd & Shorewood Dr	
Hainesville Rd & Washington St	
Hart Rd & Barrington H.S	
Hawley St & California Ave	1
Hawley St & Chevy Chase Rd	
Hawley St & Seymour St	1
Hunt Club Rd & Dada Dr	
Hunt Club Rd & Grand Hunt Dr	1
Hunt Club Rd & Orchard Valley Dr	1
Hunt Club Rd & Stearns School Rd	
Hunt Club Rd & Washington St	

LOCATION	Quantity (EACH)
Hunt Club Rd & Westbrook Ln (Wal-Mart)	8
Hutchins Rd & Stearns School Rd	6
I-94 & Deerfield Rd OFF RAMP	8
I-94 & Deerfield Rd ON RAMP	4
Kelsey Rd & River Rd	8
Lewis Ave & 10th St	8
Lewis Ave & 14th St	8
Lewis Ave & 21st St	8
Lewis Ave & 27th St	10
Lewis Ave & 29th St	10
Lewis Ave & 33rd St	10
Lewis Ave & 9th St	8
Lewis Ave & Argonne Dr	8
Lewis Ave & Ballentine St	6
Lewis Ave & Beach Rd	8
Lewis Ave & Dugdale Rd	10
	4
Lewis Ave & Lyons Bike Path	
Lewis Ave & MLK Jr. Dr	8
Lewis Ave & Sunset Ave/Golf Rd	8
Lewis Ave & Wadsworth Rd	8
Lewis Ave & York House Rd	8
Long Grove Rd & Quentin Rd	8
Midlothian Rd & Mundelein Park District (Keith Mione)	6
Midlothian Rd & Old McHenry Rd	8
Midlothian Rd & Peterson Rd	14
Midlothian Rd & Winchester Rd	8
MLK Jr. Dr & Abbott Dr	6
MLK Jr. Dr & Commonwealth Ave	8
Old McHenry Rd & Abbey Glenn Dr	8
Old Mchenry Rd & Quentin Rd	8
O'Plaine Rd & Brookhaven Rd	8
O'Plaine Rd & McGaw Rd	6
O'Plaine Rd & Washington St	12
Peterson Rd & Behm Ln	6
Quentin Rd & E Cuba Rd	8
Quentin Rd & Ensell Rd	8
Quentin Rd & Rue Royale (Field Pkwy)	8
Quentin Rd & W Cuba Rd	8
Quentin Rd & White Pine Rd	13
Riverwoods Rd & Yorkshire Rd	6
Rollins Rd & Civic Center Way (fmr Mallard Creek Dr)	8
Rollins Rd & Clarendon Dr/East End Rd	8
Rollins Rd & Drury Ln	6
Rollins Rd & Grand Ave	8
Rollins Rd & Hook Dr	6
Rollins Rd & Lotus Dr	8
Rollins Rd & Nicole Ln	8
Rollins Rd & Orchard Ln	6
Rollins Rd & Orchard En Rollins Rd & Plaza Dr	12
Rollins Rd & Washington Ave	8

SCALE:

SHEET

LOCATION	
	(EACH)
Rollins Rd & Wilson Rd	8
Russell Rd & Trumpet Dr	(
Sand Lake Rd & Beck Rd	E
Saunders Rd & Baxter Pkwy	8
Saunders Rd & Discover Way	14
Saunders Rd & Parkway North	6
St. Mary's Rd & Atkinson Rd	8
St. Mary's Rd & Oak Spring Rd	(
St. Mary's Rd & Old Rockland Rd	3
Stearns School Rd & North Creek Dr	(
Sunset Ave & McAree Rd	8
Sunset Ave & Northwestern Ave	8
Wadsworth Rd & Cambridge Blvd	(
Washington St & Atkinson Rd	3
Washington St & Cemetery Rd	3
Washington St & Lake St	3
Washington St & Lancer Ln (CLC)	12
Washington St & Mainsail Dr	3
Washington St & Six Flags Dr	6
Washington St & Teske Blvd	(
Washington St & Tri-State Pkwy	9
Washington St & White Oak I n	
Weiland Rd & Aptakisic Tripp School	
Weiland Rd & Pauline Ave	8
Wilson Rd & Nippersink Rd	3
Winchester Rd & Technology Way	
York House Rd & McAree Rd	8

4 existing neads have been retrojitted at Midiothian/Peters

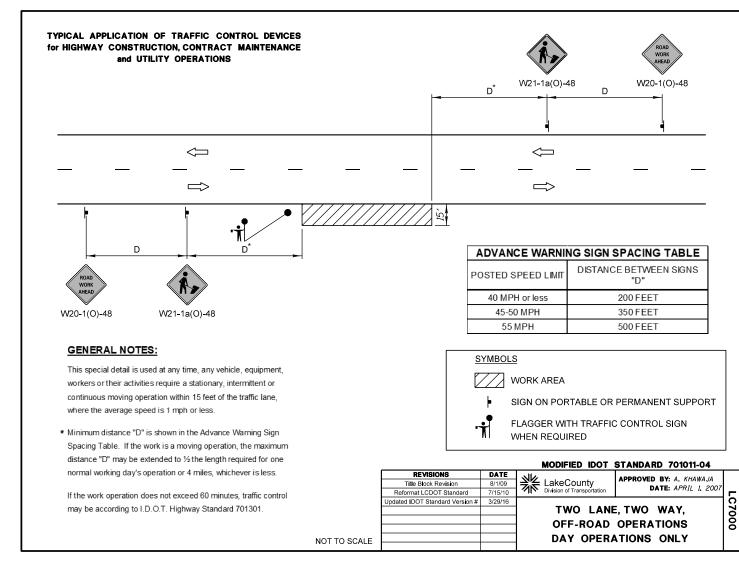
#### PROJECT NOTE:

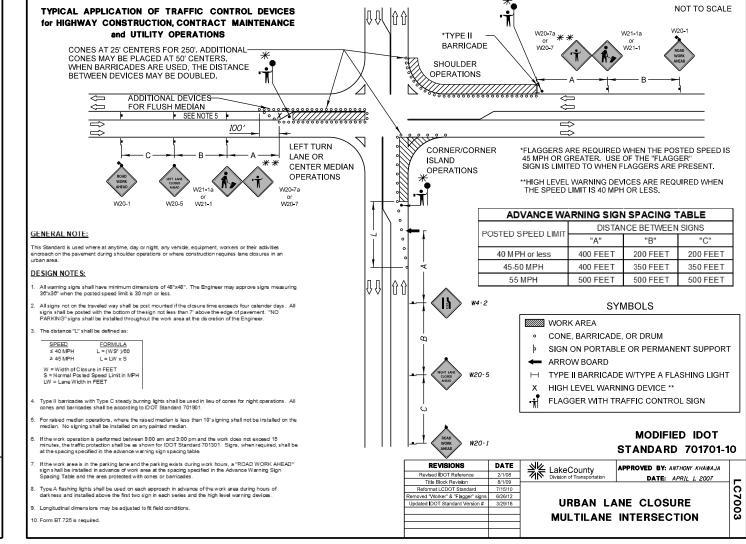
INSTALLATION OF SNOW-RESISTANT 12" SIGNAL HEAD LENS COVER SHALL BE FOR OVERHEAD RED INDICATIONS ON MAST ARM MOUNTED SIGNAL HEADS AND RED INDICATIONS ON BRACKET MOUNTED SIGNAL HEADS IF THE MAST ARM ISN'T PRESENT.

CONTACT THE LAKE COUNTY DIVISION OF TRANSPORTATION TRAFFIC ENGINEER FOR EXACT LOCATIONS.

USER NAME = HD24330	DESIGNED -	REVISED -
	DRAWN -	REVISED -
PLOT SCALE =	CHECKED -	REVISED -
PLOT DATE = 2/17/2020	DATE -	REVISED -

SCHEDULE OF QUANTITIES		F.A. RTE.	SECTION	COUNTY	TOTAL SHEETS	SHEET NO.
			19-00999-69-TL	LAKE	5	4
				CONTRAC	T NO. (	5 <i>1G49</i>
OF SHEETS STA.	TO STA.	ILLINOIS FED. AID PROJECT				





LakeCounty
Division of Transportation

STATE OF ILLINOIS
DEPARTMENT OF TRANSPORTATION

SCALE:

SHEET