LOCATION		EXISTING	PROPOSED	MONUMENT	
APPROX		MONUMENT	MONUMENT	RECORD TO	
STATION	DESCRIPTION	TYPE	TYPE	BE RECORDED	RESPONSIBILITY
0±00	0±00 EAST QUARTER CORNER SEC 24-42 2E (OGLE CO)		SEE NOTE A	SEE NOTE A	1
0±00 WEST QUARTER CORNER SECTION 19 T42N R3E		MAG NAIL	SEE NOTE A	SEE NOTE A	1
52±20	52±20 WEST QUARTER CORNER SECTION 20 T42N R3E		TYPE 1	YES	1
221±35 EAST QUARTER CORNER SECTION 20 T42N R3E		MAG NAIL	TYPE 1	YES	1
357±35	WEST QUARTER CORNER SECTION 26 T42N R3E	SEE NOTE B	SEE NOTE B	YES	2
1	1	1	I		1

NOTES:

A. NOT CURRENTLY IN PROJECT LIMITS. CHANGE IN LIMITS DURING CONSTRUCTION MAY REQUIRE PSM, TY 1 B. THERE ARE THREE LOCATIONS FOR THIS CORNER. SET A PK NAIL AT EACH LOCATION PER TIE DRAWING C. SEE GENERAL NOTES FOR MORE INFORMATION

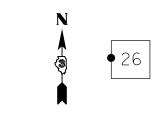
RESPONSIBILITY CODES

- 1) RESIDENT TO RE-ESTABLISH MONUMENT (PAY ITEM REQUIRED, PERMANENT SURVEY MARKER, TYPE 1)
- 2) PLATS AND PLANS TO RE-ESTABLISH MONUMENT

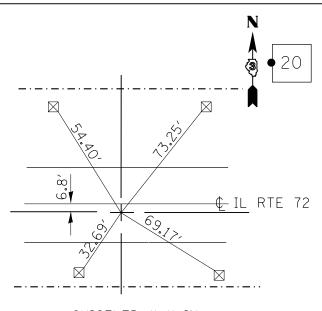
NOTES:

- 1. DUE TO RESURFACING, THIS MONUMENT RECORD HAS BEEN FILED TO PERPETUATE THE LOCATION OF MONUMENTS WHICH HAVE BEEN SET IN THE ROAD SURFACE. IDOT DOES NOT DETERMINE WHICH MONUMENT IS THE CORRECT CORNER.
- 2. THE NOTE PERTAINING TO REFERENCE POINTS ON MONUMENT RECORD DOC. NO. 95-00034 IS INCORRECT. THE REFERENCE POINTS ARE PIPES, NOT REBARS SET IN CONCRETE.
- 3. ALL TIES ARE HORIZONTAL DISTANCE.





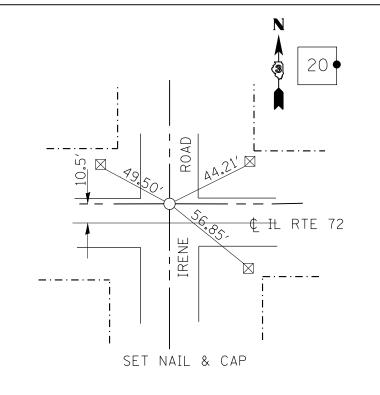
ALL REFERENCE POINTS ARE 54", #4 REBARS SET IN 6" DIA X 54" CONCRETE MONUMENTS



CHISELED "+" IN ORIGINAL PAVEMENT

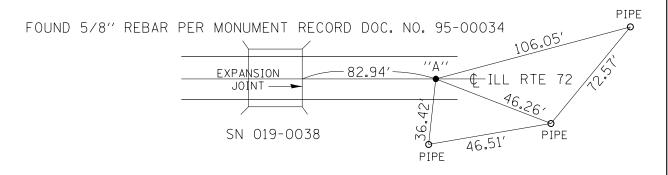
W 1/4 COR SEC 20 T42N-R3E

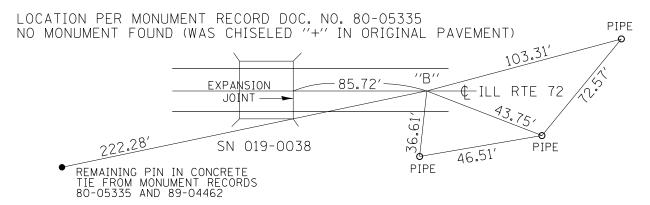
APPROXIMATE LOCATION STATION 52±20

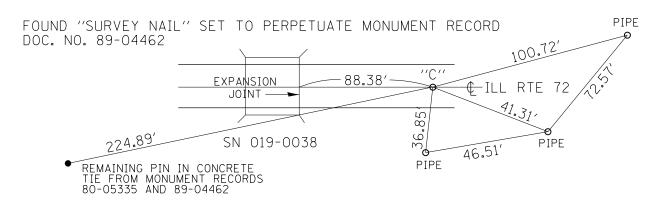


E 1/4 COR SEC 20 T42N-R3E

APPROXIMATE LOCATION STATION 221±35







W 1/4 COR SEC 26 T42N-R3E

APPROXIMATE LOCATION STATION 357±35

.E NAME = USER NAME = duncanbd		DESIGNED -	REVISED -		
c:\pw_work\pwidot\duncanbd\dms64470\D36	6842-sht-ATB.dgn	DRAWN -	REVISED -		
	PLOT SCALE = 100.0000 '/ in.	CHECKED -	REVISED -		
	PLOT DATE = 3/20/2014	DATE -	REVISED -		

STATE OF ILLINOIS							
DEPARTMENT OF TRANSPORTATION							

SECTION TIES						F.A.P. RTE.	SECTION		COUNTY	TOTAL SHEETS	SHEET NO.
				553	125 RS-4		DEKALB	26	12		
									CONTRACT	NO. 6	6842
SCALE:	SHEET NO.	OF	SHEETS	STA.	TO STA.		ILLING	DIS FED. AI	D PROJECT		