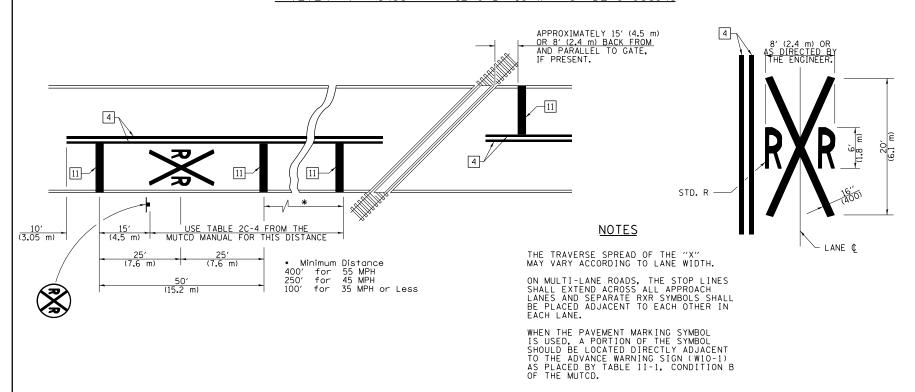
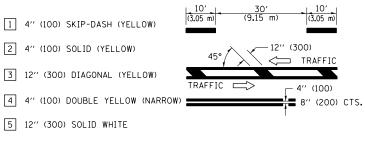
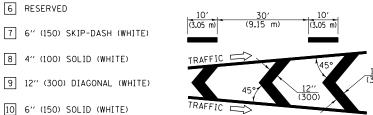
PAVEMENT MARKINGS AT RAILROAD-HIGHWAY GRADE CROSSING

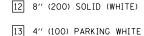


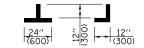
PAVEMENT MARKING LEGEND



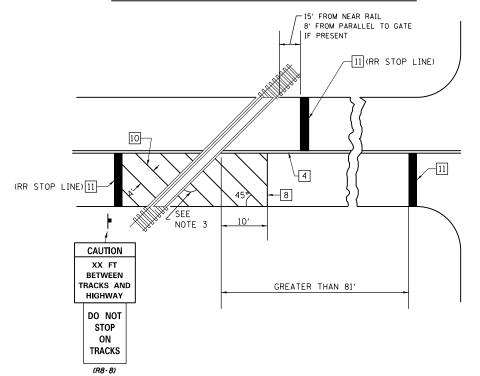




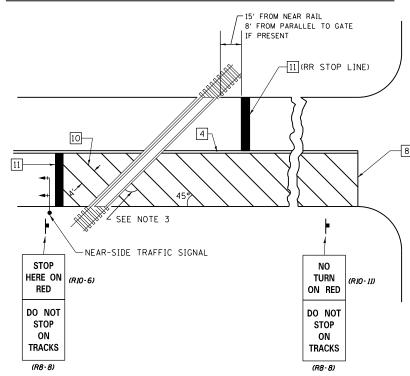




RAILROAD CROSSING WITH INTERCONNECT ONLY



RAILROAD CROSSING WITH INTERCONNECT AND PRE-SIGNALS



GENERAL NOTES

- SUPPLEMENTAL PAVEMENT MARKINGS TO BE INSTALLED ONLY ON APPROACHES TO INTERSECTIONS CONTROLLED BY TRAFFIC SIGNALS WHICH ARE INTERCONNECTED WITH THE RAILROAD WARNING SIGNALS.
- 2. EXTEND PAVEMENT MARKINGS TO THE INTERSECTION ONLY WHERE NEAR-SIDE TRAFFIC SIGNALS ARE USED.
- 3. WHERE THE ANGLE BETWEEN THE DIAGONAL PAVEMENT MARKINGS AND THE TRACK WOULD BE LESS THAN 20°, THE PAVEMENT MARKINGS SHOULD BE PLACED IN THE OPPOSITE DIRECTION FROM THAT SHOWN.

SUPPLEMENTAL PAVEMENT MARKING TREATMENT FOR RAILROAD-HIGHWAY GRADE CROSSING

NOT TO SCALE
Note: All dimensions are in INCHES
(millimeters) unless otherwise shown.

• F.A.P. RTE. 712, F.A.U. RTE. 7464

DISTRICT 7 DETAIL NO. 78000001

Alliminite for 37 diffess of their wise Shown.												
FILE NAME =	USER NAME = steffenmk	DESIGNED -	REVISED -		PAVEMENT N	IARKING AND RAISED REF	LECTIVE PAVEMENT MARKERS	F.A.	SECTION	COUNTY	TOTAL SH	HEET NO
c:\pw_work\pwidot\steffenmk\d0271850\D7	74537-sht-details.dgn	DRAWN -	REVISED -	STATE OF ILLINOIS				•	58-64-1RS, 126RS-2	Macon	69	62
	PLOT SCALE = 100.0000 ' / in.	CHECKED -	REVISED -	DEPARTMENT OF TRANSPORTATION	(RURAL & URBAN APPLICATIONS)		PLICATIONS)			CONTRACT	T NO. 745	537
	PLOT DATE = 3/22/2013	DATE -	REVISED -		SCALE: N/A	SHEET NO. 4 OF 4 SHEETS	STA. TO STA.		TILLINOIS FED. AT			