06-15-2018 LETTING ITEM 048

0

0

 $\supset$ 

## STATE OF ILLINOIS

# DEPARTMENT OF TRANSPORTATION **DIVISION OF HIGHWAYS**

# **PROPOSED**

FOR INDEX OF SHEETS, SEE SHEET NO. 2

CONTRACT MAINTENANCE

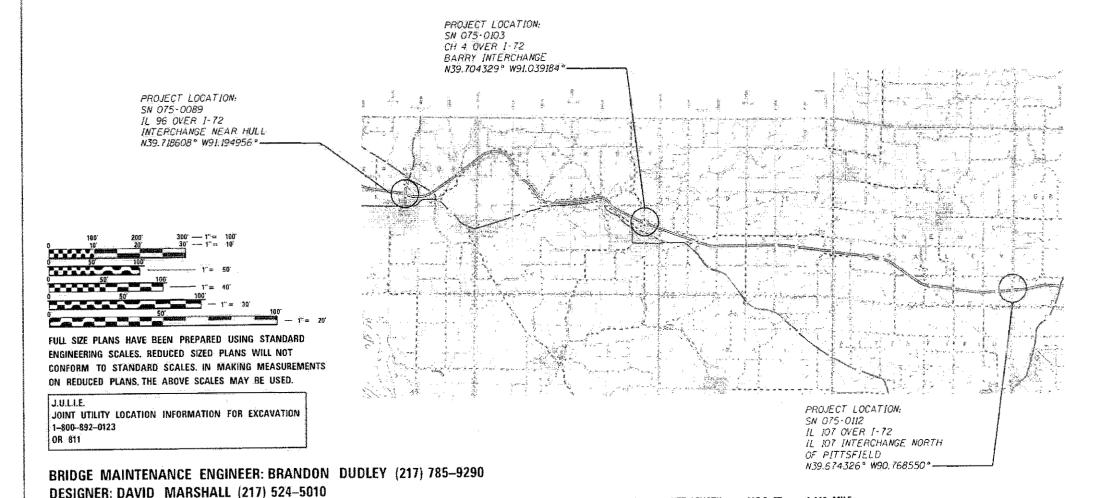
**FAI ROUTE 72 (172)** SECTION (75-1,75-4,75-5)BR, BDR, BJR **BRIDGE REPAIRS** PIKE COUNTY

C-96-082-18

075-0089 NET LENGTH = 227.5 FT = 0.043 MILE

075-0103 NET LENGTH = 244.5 FT = 0.046 MILE

075-0112 NET LENGTH = 210:0 FT = 0.040 MILE



RECTION 12 (15-1.75-4.75-5)BR.BDR.BJR PIKE





STATE OF ILLINOIS DEPARTMENT OF TRANSPORTATION

DIRECTOR OF HIGHWAYS PROJECT

PRINTED BY THE AUTHORITY OF THE STATE OF ILLINOIS

CONTRACT NO. 72K54

\\Centrel\d6\OPERATIONS\Bridges\Bridgep DURING CONCRETE REMOVAL OPERATIONS OVER I-72, THE AFFECTED LANE OF I-72 SHALL BE CLOSED. 1 2 3 4-6 7-19 AREAS OF DECK REPAIRS SHOWN ARE ESTIMATED. THE ENGINEER SHALL SHOW ACTUAL LOCATIONS OF DECK REPAIRS ON AS-BUILT PLANS. GENERAL NOTES: INDEX OF SHEETS COVER SHEET INDEX, STANDARDS, GENERAL NOTES, SCHEDULES, & SUMMARY OF QUANTITIES SUMMARY OF QUANTITIES TRAFFIC CONTROL PLANS BRIDGE PLANS AND DETAILS USER NAME = dudleybm
epkans\_CAD\72K54 - 172 overhead
PLOT SCALE = 40.0000 '/ in.
PLOT DATE = 3/20/2018 DESIGNED CHECKED -HIGHWAY STANDARDS STATE OF ILLINOIS
DEPARTMENT OF TRANSPORTATION 482011-03 701001-02 701006-05 701101-05 701106-02 701201-04 701316-12 701400-09 701406-11 701411-09 701901-07 INDEX OF SHEETS, HIGHWAY STANDARDS, GENERAL NOTES, & SIGNATURES EXAMINED February EXAMINED EXAMINED STATE OF ILLINOIS
DEPARTMENT OF TRANSPORTATION
DIVISION OF HIGHWAYS February ENGINEER OF PROGRAM DEVELOPMENT ENGINEER OF PROJECT IMPLEMENTATION DISTRICT 6 77 281 ENGINEER OF OPERATIONS W repringer man 2720 20 18 20 (75-1,75-4,75-5)BR,BDR,BJR PIKE 19 2
CONTRACT NO. 72K54 COUNTY

				0-01625-6001
				100% STATE
		Т		BRIDGE
CODE			TOTAL	0047
NO.	ITEM	UNIT	QUANTITY	PIKE
59300100	CONTROLLED LOW-STRENGTH MATERIAL	CU YD	29	29
671001Q0	MOBILIZATION	L SUM	1	1
				***************************************
70100420	TRAFFIC CONTROL AND PROTECTION, STANDARD 701411	EACH	6	6 -
70100450	TRAFFIC CONTROL AND PROTECTION, STANDARD 701201	L SUM	1	1
70100700	TRAFFIC CONTROL AND PROTECTION, STANDARD 701406	L SUM	1	1
70106500	TEMPORARY BRIDGE TRAFFIC SIGNALS	EACH	3	3
X7010200	TRAFFIC CONTROL AND PROTECTION, STANDARD 701316 (SPECIAL)	EACH	-3	3
	The second of th	LAGI		
X7015005	CHANGEABLE MESSAGE SIGN	CAL DAY	180	180
Z0001800	APPROACH SLAB REPAIR (PARTIAL DEPTH)	SQ YD	151	151
			***************************************	
Z0012754	STRUCTURAL REPAIR OF CONCRETE (DEPTH EQUAL TO OR LESS THAN 5 INCHES)	SQ FT	549	549
Z0012755	STRUCTURAL REPAIR OF CONCRETE (DEPTH GREATER THAN 5 INCHES)	SO FT	154	154
Z0016200	DECK SLAB REPAIR (PARTIAL)	SQ YD	46	46
70001004	CV VOONE VOINT CEN ED 4V	FOOT	41	
Z0021904	SILICONE JOINT SEALER, 1"	FOOT	41	41
Z0021914	SILICONE JOINT SEALER, 2,75"	FOOT	413	413
	<u> </u>	1	1	
		<del>                                     </del>		
		<del> </del>		

\\Centrel\d6\\OPERATION\\Bridges\Bridges\Brid	FILE NAME :	=	USER NAME = dudleybm	DESIGNED -	REVISED -							F.A.E	- SECTION	COUNTY	TOTAL	SHEET
CONTRACT NOT 12	\\Central\d	d6\OPERATIONS\Bridges\Bridgep	ans_CAD\72K54 - 172 overhead repairs Pike	CoDRAWN atching Plansidgn	REVISED -	STATE OF ILLINOIS			SUMMAR	RY OF QUANTITIES		72	(75-1 75-4 75-5199 BDR B.IR	PIVE	30	3
			PLOT SCALE = 40.0000 '/ in.	CHECKED -	REVISED -	DEPARTMENT OF TRANSPORTATION							110 1110 1110 07011001110011	CONTRAC	CT NO.	72K54
RELINOS CON AID PROJECT	Default		PLOT DATE = 3/20/2018	DATE -	REVISED -		SCALE:	SHEET	0F	SHEETS STA.	TO STA.	1	ILLINOIS FED. A		<del>, , ,,,, ,</del>	



WORK AREA

TRAFFIC SIGNAL

SIGN

DRUM WITH STEADY BURNING LIGHT

 $\bigcirc$ DRUM

TYPE III BARRICADE WITH FLASHING LIGHTS

NOTES:
1. TRAFFIC CONTROL SHALL CONFORM TO STANDARD 701316 AND AS SHOWN ON THIS SHEET.
2. ALL TRAFFIC CONTROL DEVICES NOT SHOWN ON THIS DETAIL SHALL BE PLACED PER STANDARD 701316.
3. REMOVAL OF EXISTING PAVEMENT MARKINGS WILL NOT BE REQUIRED.
4. TRAFFIC CONTROL SHOWN FOR SN 075-0103. SN 075-0089 AND SN 075-0112 WILL BE SIMILAR.

Y TOTAL SHEET NO.

19 4 FILE NAME = DESIGNED -REVISED -USER NAME = dudleybm SECTION TRAFFIC CONTROL & PROTECTION STANDARD 701316 (SPECIAL) STATE OF ILLINOIS \\Central\d6\OPERATIONS\Bridges\Brid ans\_CAD\72K54 - I72 overhead repairs Pike ODRAWN atching Plans.dgn REVISED 72 (75-1,75-4,75-5)BR,BDR,BJR PIKE STAGE I (TYPICAL) CHECKED -REVISED **DEPARTMENT OF TRANSPORTATION** CONTRACT NO. 72K54 PLOT DATE = 3/20/2018 DATE REVISED SCALE: SHEET 1 OF 3 SHEETS STA. TO STA.



WORK AREA

TRAFFIC SIGNAL

SIGN

DRUM WITH STEADY BURNING LIGHT

 $\bigcirc$ DRUM

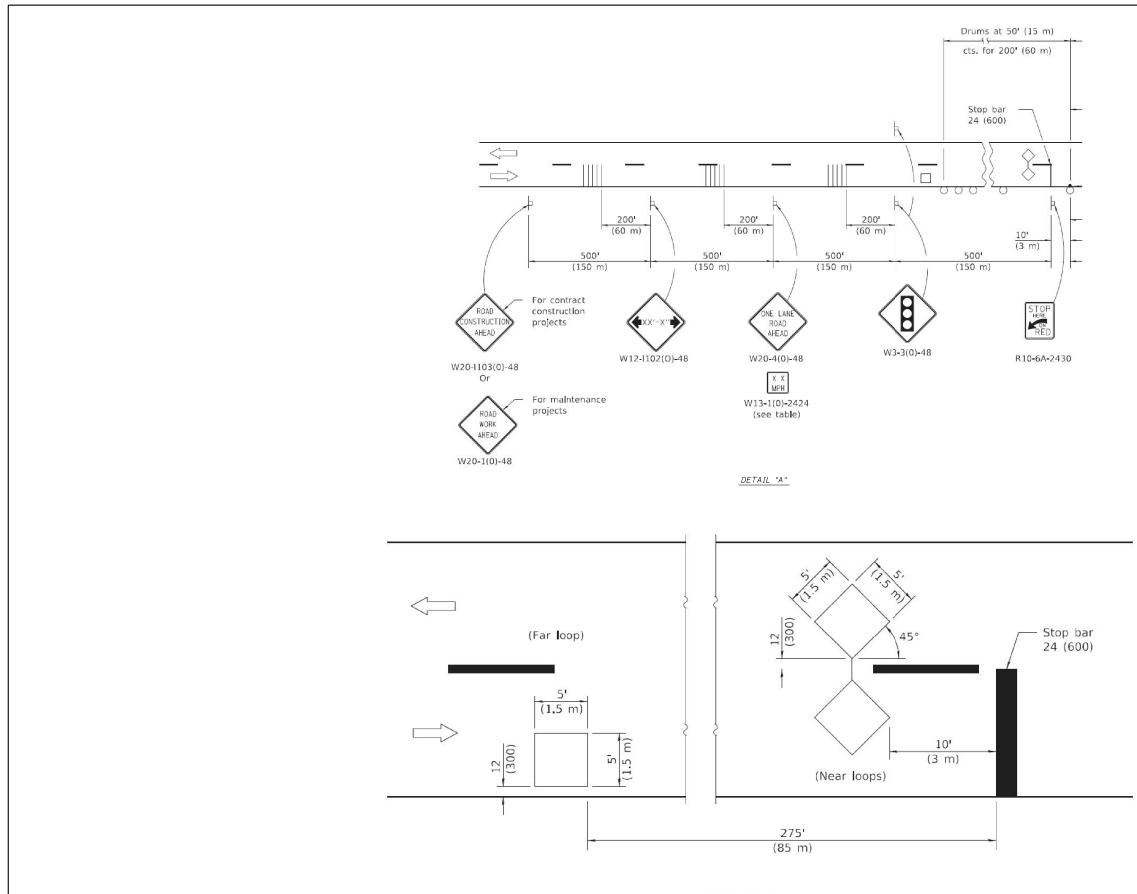
TYPE III BARRICADE WITH FLASHING LIGHTS

NOTES:
1. TRAFFIC CONTROL SHALL CONFORM TO STANDARD 701316 AND AS SHOWN ON THIS SHEET.
2. ALL TRAFFIC CONTROL DEVICES NOT SHOWN ON THIS DETAIL SHALL BE PLACED PER STANDARD 701316.
3. REMOVAL OF EXISTING PAVEMENT MARKINGS WILL NOT BE REQUIRED.
4. TRAFFIC CONTROL SHOWN FOR SN 075-0103. SN 075-0089 AND SN 075-0112 WILL BE SIMILAR.

COUNTY TOTAL SHEET NO.

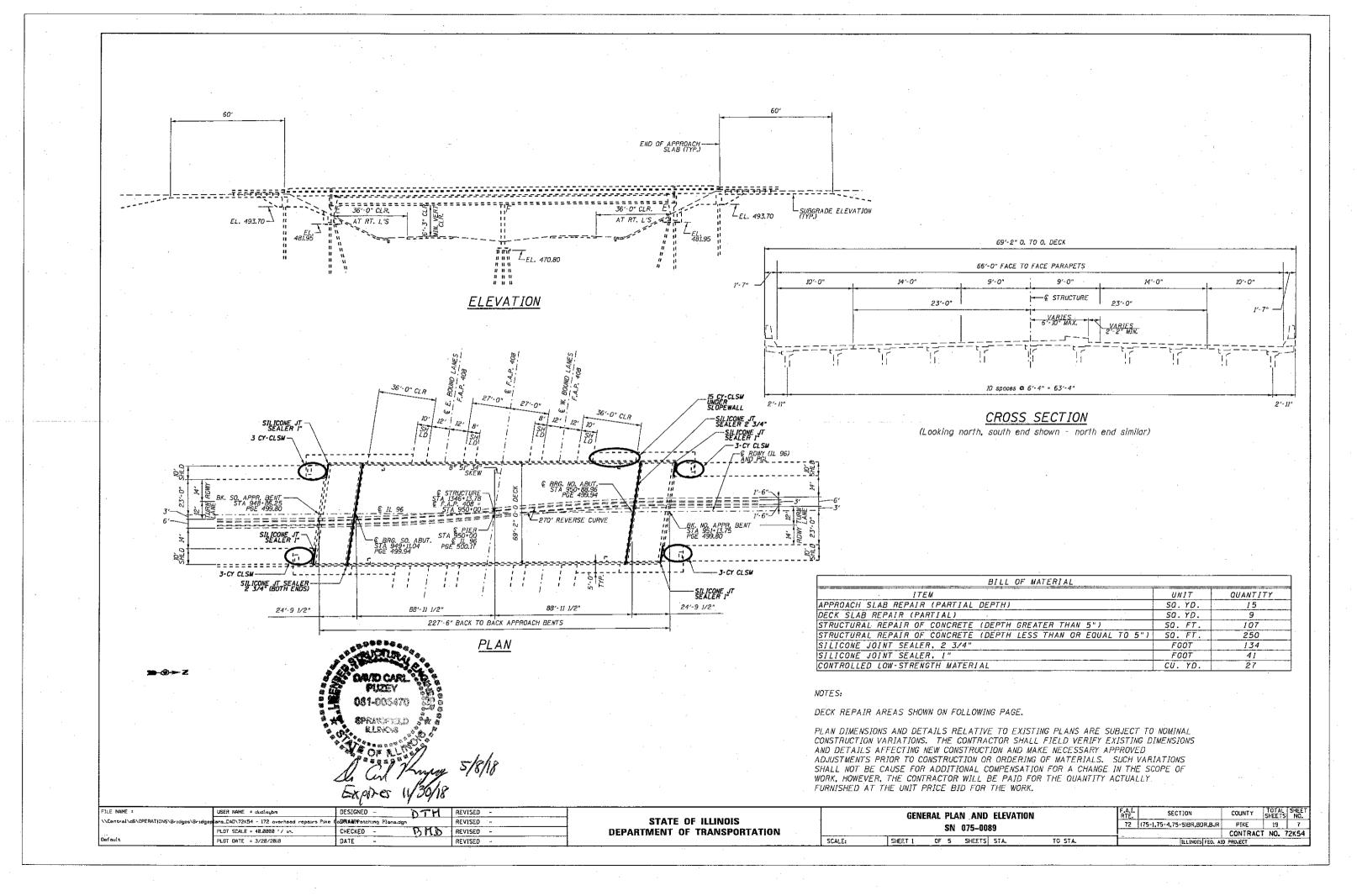
PIKE 19 5

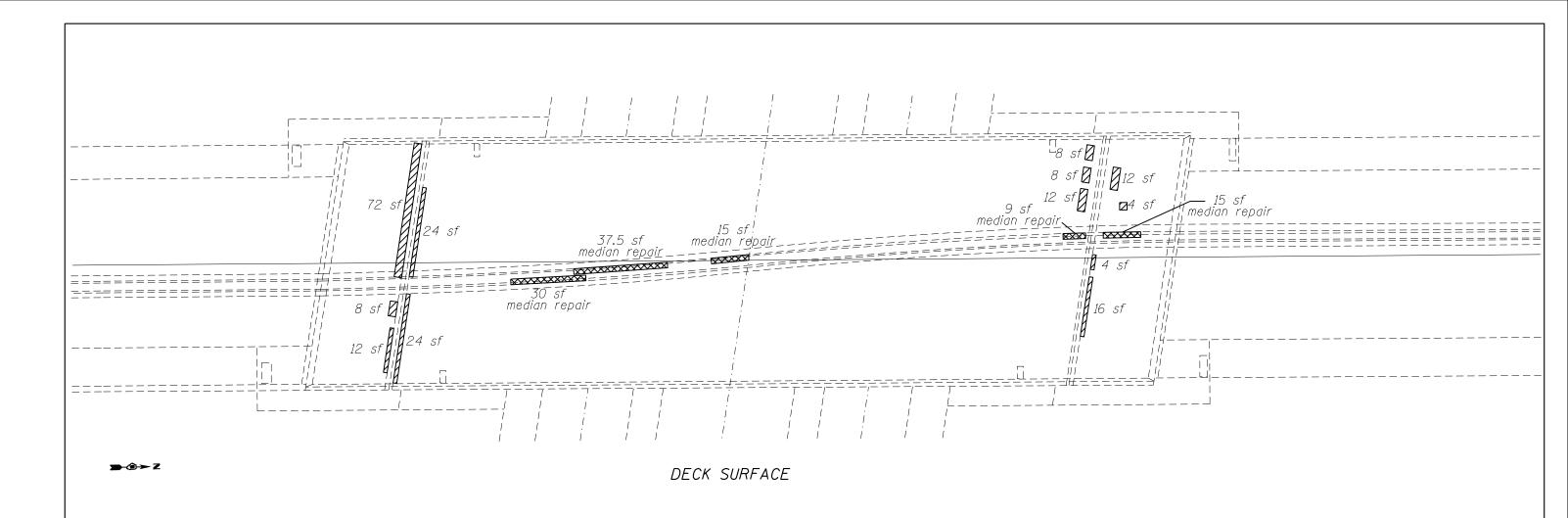
CONTRACT NO. 72K54 FILE NAME = DESIGNED -REVISED -USER NAME = dudleybm SECTION TRAFFIC CONTROL & PROTECTION STANDARD 701316 (SPECIAL) STATE OF ILLINOIS \\Central\d6\OPERATIONS\Bridges\Brid ans\_CAD\72K54 - I72 overhead repairs Pike oDRAWNatching Plans.dgn REVISED 72 (75-1,75-4,75-5)BR,BDR,BJR PIKE STAGE II (TYPICAL) CHECKED -REVISED **DEPARTMENT OF TRANSPORTATION** PLOT DATE = 3/20/2018 DATE REVISED SCALE: SHEET 2 OF 3 SHEETS STA. TO STA.



# **DETECTOR LOOPS**

FILE NAME =	USER NAME = dudleybm	DESIGNED -	REVISED -		TRAFFIC (	CONTROL &	PROTI	FCTION	STANDAR	D 701316 (SPECIAL)	F.A.I RTE.		COUNTY	SHEETS	S NO.
\\Central\d6\OPERATIONS\Bridges\Bridge	eplans_CAD\72K54 - I72 overhead repairs	Pike Co <b>NRAWN</b> Patching Plans.dgn	REVISED -	STATE OF ILLINOIS	""""	, , , , , , , , , , , , , , , , , , ,				701010 (01 201712)	72	(75-1,75-4,75-5)BR,BDR,BJR	PIKE	19	6
	PLOT SCALE = 40.0000 '/ 10.	CHECKED -	REVISED -	DEPARTMENT OF TRANSPORTATION		GENERAL DETAILS						CONTRAC	T NO.	72K54	
Default	PLOT DATE = 3/20/2018	DATE -	REVISED -		SCALE:	SHEET 3	0F 3	SHEET	STA.	TO STA.		ILLINOIS FED. A	ID PROJECT		





PARTIAL DEPTH PATCHING AREAS

 $\bigotimes$ 

STRUCTURAL REPAIR OF CONCRETE DEPTH GREATER THAN 5" AREAS

PATCHING SURVEY: 01-2018

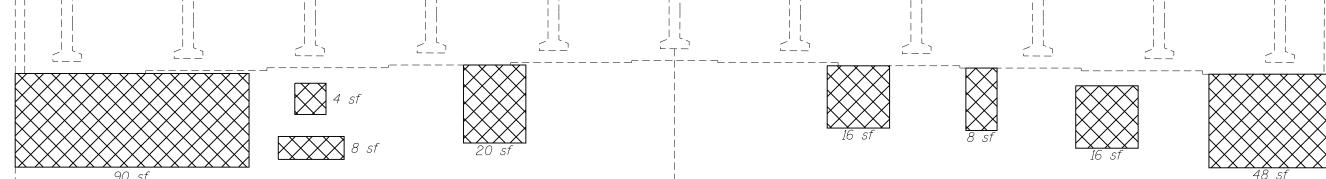
BILL OF MATERIAL		
ITEM	UNIT	QUANTITY
APPROACH SLAB REPAIR (PARTIAL DEPTH)	SO.YD.	15
DECK SLAB REPAIR (PARTIAL)	SQ.YD.	9
STRUCTURAL REPAIR OF CONCRETE (DEPTH GREATER THAN 5")	SQ. FT.	107

GENERAL NOTES:

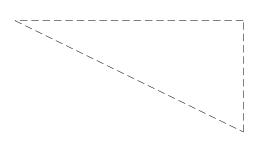
I. THE PATCH SIZES AND LOCATIONS SHOWN ON THE PLAN SHEETS ARE ESTIMATED. THE FINAL PATCH LOCATIONS SHALL BE DETERMINED BY THE ENGINEER IN THE FIELD.

FILE NAME =	USER NAME = dudleybm	DESIGNED -	REVISED -				PATCHING	PI AN		F.A.I. RTF.	SECTION	COUNTY	TOTAL SHEET
\\Central\d6\OPERATIONS\Bridges\Bridge;	plans_CAD\72K54 - I72 overhead repairs Pik	e (oNRAWNPatching Plans.dgn	REVISED -	STATE OF ILLINOIS			SN 075-0			72	(75-1,75-4,75-5)BR,BDR,BJR	PIKE	19 8
	PLOT SCALE = 40.0000 ' / in.	CHECKED -	REVISED -	DEPARTMENT OF TRANSPORTATION			314 073-1	1009				CONTRAC	CT NO. 72K54
Default	PLOT DATE = 3/20/2018	DATE -	REVISED -		SCALE:	SHEET 2	OF 5 SHEE	S STA.	TO STA.		ILLINOIS FED. AI	ID PROJECT	

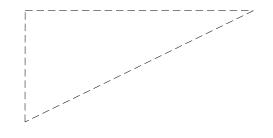
# 



### ELEVATION (LOOKING NORTH)



WEST CURTAIN WALL ELEVATION
(LOOKING EAST)



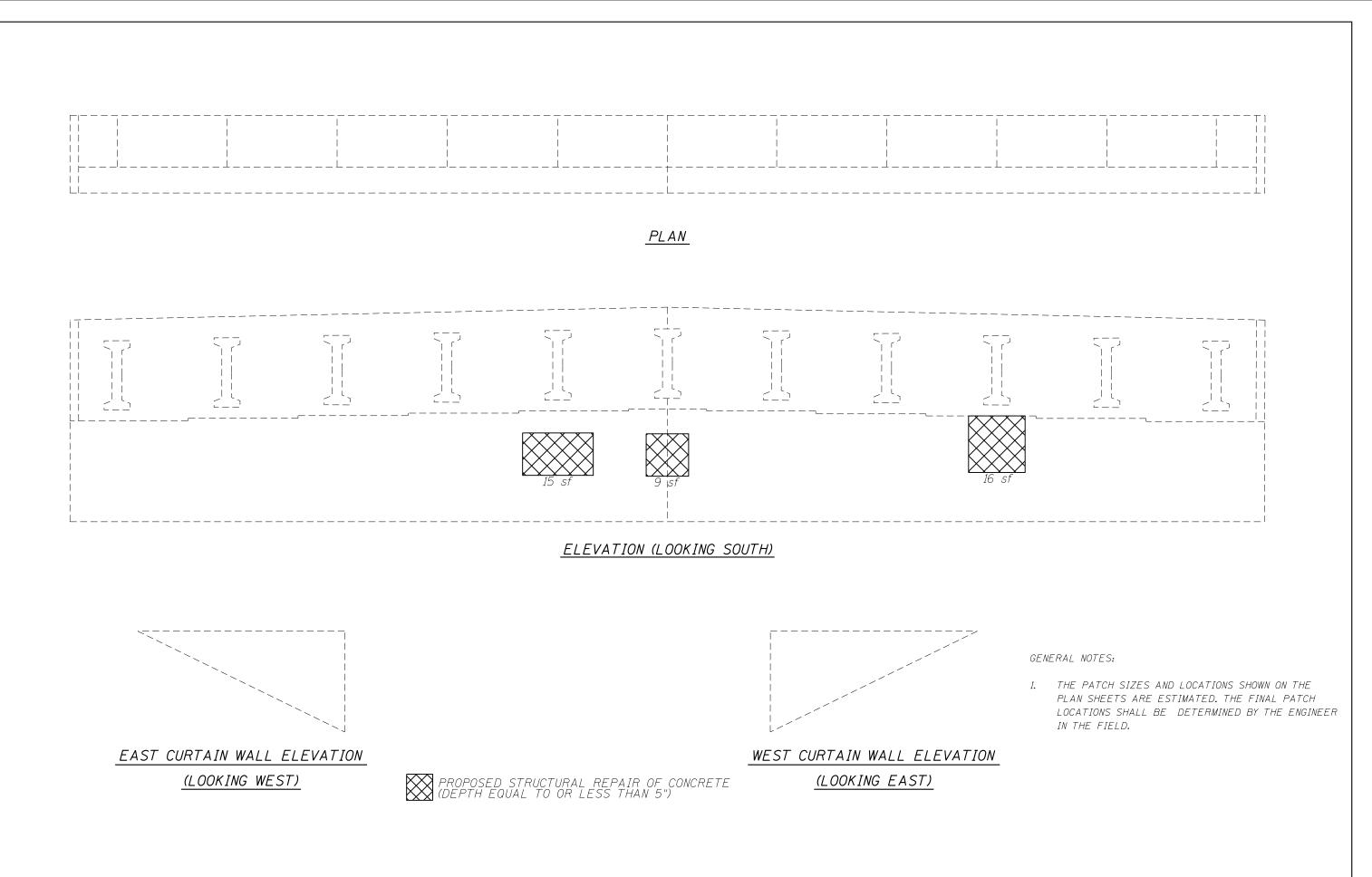
EAST CURTAIN WALL ELEVATION
(LOOKING WEST)

#### GENERAL NOTES:

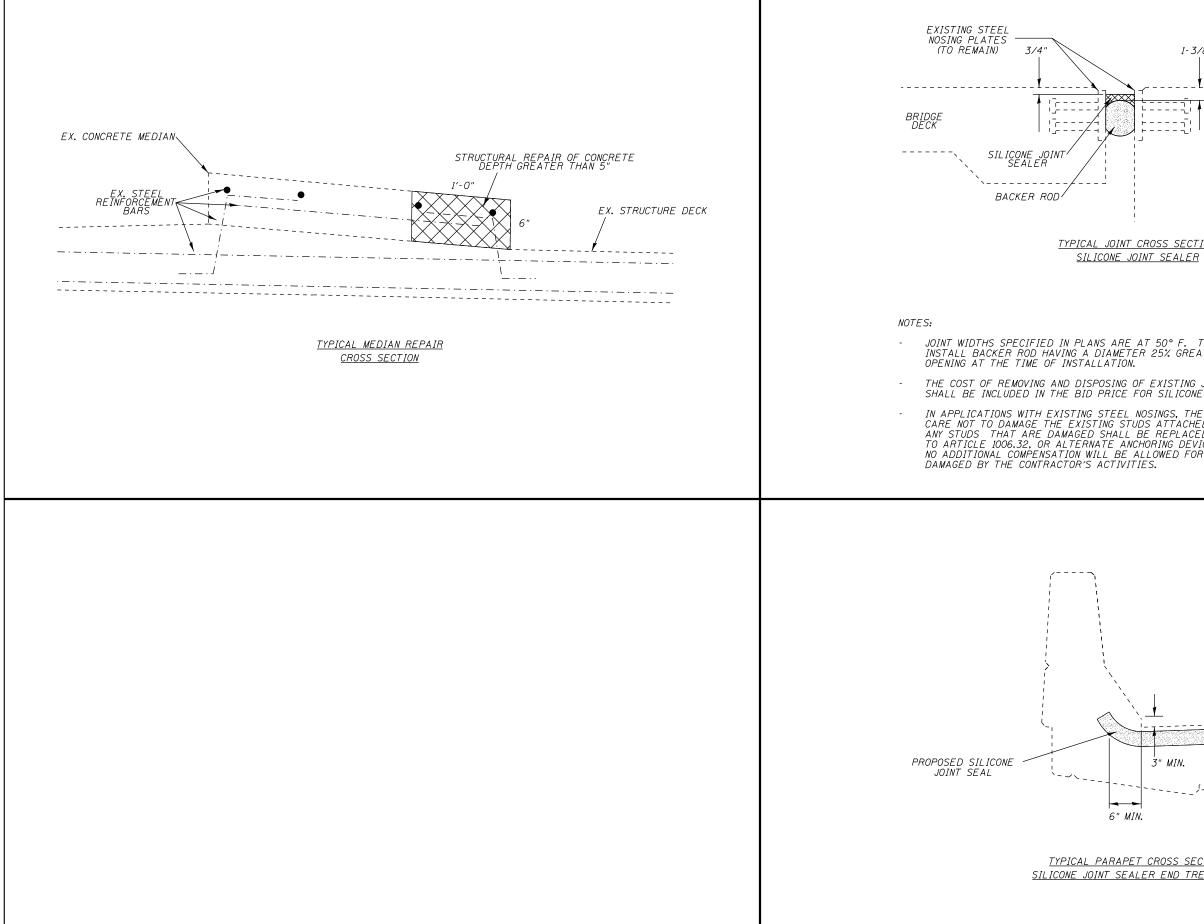
1. THE PATCH SIZES AND LOCATIONS SHOWN ON THE PLAN SHEETS ARE ESTIMATED. THE FINAL PATCH LOCATIONS SHALL BE DETERMINED BY THE ENGINEER IN THE FIELD.

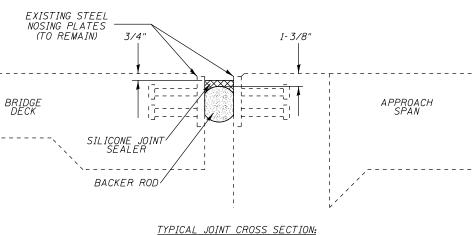
FILE NAME =	USER NAME = dudleybm	DESIGNED -	REVISED -			NORTH ABUTMENT REPAIR DETAILS	F.A	SECTION	COUNTY	TOTAL SHEET
\\Central\d6\OPERATIONS\Bridges\Bridge	plans_CAD\72K54 - I72 overhead repairs Pike	oDRAWNPatching Plans.dgn	REVISED -	STATE OF ILLINOIS			7	2 (75-1.75-4.75-5)BR.BDR.BJR	PIKE	19 9
	PLOT SCALE = 40.0000 '/ 10.	CHECKED -	REVISED -	DEPARTMENT OF TRANSPORTATION		SN 075-0089			CONTRAC	T NO. 72K54
Default	PLOT DATE = 3/20/2018	DATE -	REVISED -		SCALE:	SHEET 3 OF 5 SHEETS STA. TO STA.		ILLINOIS FED. A	ID PROJECT	

PROPOSED STRUCTURAL REPAIR OF CONCRETE (DEPTH EQUAL TO OR LESS THAN 5")

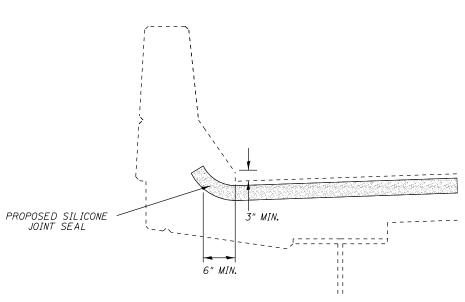


FILE NAME =	USER NAME = dudleybm	DESIGNED -	REVISED -			SOUTH ABUTMENT REPAIR DETAILS		F.A.I. RTF	SECTION	COUNTY	TOTAL SHEET
\\Central\d6\OPERATIONS\Bridges\Bridges	lans_CAD\72K54 - I72 overhead repairs Pike (	DRAWMatching Plans.dgn	REVISED -	STATE OF ILLINOIS		SN 075-0089		72 (7	5-1,75-4,75-5)BR,BDR,BJR	PIKE	19 10
	PLOT SCALE = 40.0000 '/ in.	CHECKED -	REVISED -	DEPARTMENT OF TRANSPORTATION		2M 0/2-0009				CONTRACT	T NO. 72K54
Default	PLOT DATE = 3/20/2018	DATE -	REVISED -		SCALE:	SHEET 4 OF 5 SHEETS STA. TO	O STA.		ILLINOIS FED. AID	PROJECT	



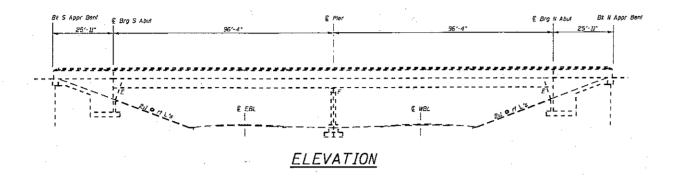


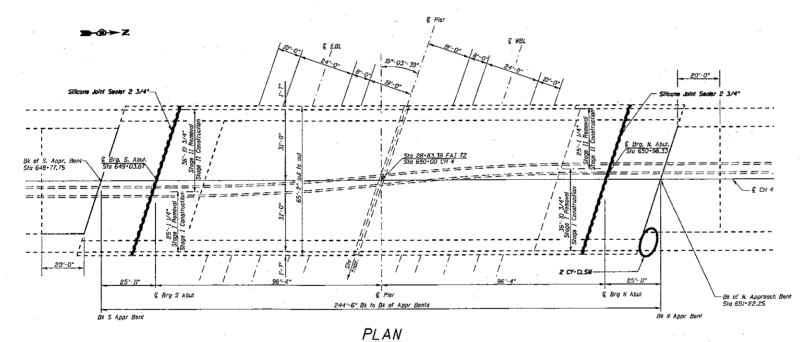
- JOINT WIDTHS SPECIFIED IN PLANS ARE AT 50° F. THE CONTRACTOR SHALL INSTALL BACKER ROD HAVING A DIAMETER 25% GREATER THAN THE JOINT OPENING AT THE TIME OF INSTALLATION.
- THE COST OF REMOVING AND DISPOSING OF EXISTING JOINT SEAL MATERIAL SHALL BE INCLUDED IN THE BID PRICE FOR SILICONE JOINT SEALER.
- IN APPLICATIONS WITH EXISTING STEEL NOSINGS, THE CONTRACTOR SHALL TAKE CARE NOT TO DAMAGE THE EXISTING STUDS ATTACHED TO THE STEEL PLATES. ANY STUDS THAT ARE DAMAGED SHALL BE REPLACED WITH NEW 8" STUDS CONFORMING TO ARTICLE 1006.32, OR ALTERNATE ANCHORING DEVICE APPROVED BY THE ENGINEER. NO ADDITIONAL COMPENSATION WILL BE ALLOWED FOR REPAIRING ANCHORING STUDS DAMAGED BY THE CONTRACTOR'S ACTIVITIES.



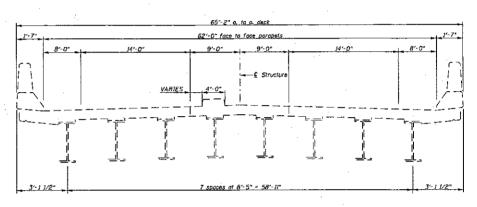
TYPICAL PARAPET CROSS SECTION: SILICONE JOINT SEALER END TREATMENT

FILE NAME =	USER NAME = dudleybm	DESIGNED -	REVISED -	•		TYPICAL REPAIR CROSS SECTIONS	F	F.A.I.	SECTION	COUNTY	TOTAL SHEET
\\Central\d6\OPERATIONS\Bridges\Bridgep	lans_CAD\72K54 - 172 overhead repairs Pike (	o <b>DRAWN</b> atching Plans.dgn	REVISED -	STATE OF ILLINOIS		SN 075-0089		72	75-1,75-4,75-5)BR,BDR,BJR	PIKE	19 11
	PLOT SCALE = 40.0000 '/ in.	CHECKED -	REVISED -	DEPARTMENT OF TRANSPORTATION		2M 0/2-009				CONTRAC	T NO. 72K54
Default	PLOT DATE = 3/20/2018	DATE -	REVISED -		SCALE:	SHEET 5 OF 5 SHEETS STA.	TO STA.		ILLINOIS FED. AID	PROJECT	





Description of the state of the



#### CROSS SECTION

(Looking north, north end shown - south end similar)

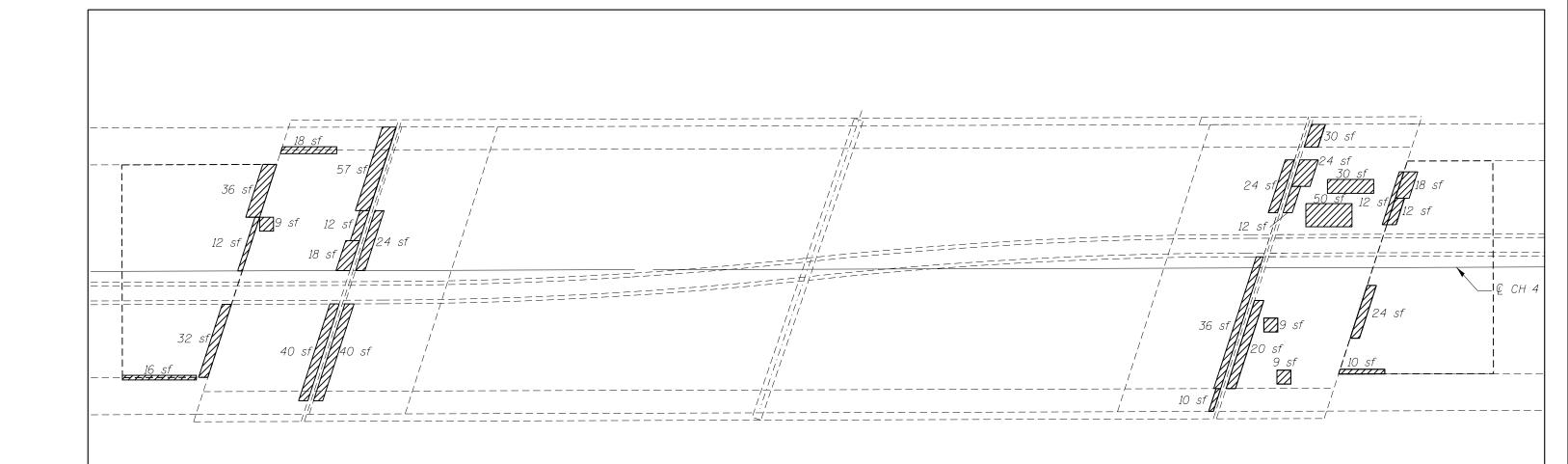
BILL OF MATERIAL		
ITEM	UNIT	QUANTITY
APPROACH SLAB REPAIR (PARTIAL DEPTH)	SO. YD.	57
DECK SLAB REPAIR (PARTIAL)	SO. YD.	15
STRUCTURAL REPAIR OF CONCRETE DEPTH LESS THAN 5"	SQ. FT.	299
CONTROLLED LOW-STRENGTH MATERIAL	CU. YD.	2
SILICONE JOINT SEALER, 2 3/4"	FOOT	138

#### NOTES:

DECK REPAIR AREAS SHOWN ON FOLLOWING PAGE.

PLAN DIMENSIONS AND DETAILS RELATIVE TO EXISTING PLANS ARE SUBJECT TO NOMINAL CONSTRUCTION VARIATIONS. THE CONTRACTOR SHALL FIELD VERIFY EXISTING DIMENSIONS AND DETAILS AFFECTING NEW CONSTRUCTION AND MAKE NECESSARY APPROVED ADJUSTMENTS PRIOR TO CONSTRUCTION OR ORDERING OF MATERIALS. SUCH VARIATIONS SHALL NOT BE CAUSE FOR ADDITIONAL COMPENSATION FOR A CHANGE IN THE SCOPE OF WORK, HOWEVER, THE CONTRACTOR WILL BE PAID FOR THE QUANTITY ACTUALLY FURNISHED AT THE UNIT PRICE BID FOR THE WORK.

FILE NAME :	USER NAME = dudleybm	DESIGNED - b	TH RE	VISED -			GENERAL PLAN AND ELEVATION					SECTION	COUNTY	TOTAL SHEET SHEETS NO.
\\Central\d6\OPERATIONS\Bridges\Bridgep		oBMAWNPotchinic Plans.dgn		VISED -	STATE OF ILLINOIS				075~0103		72 (7	-1,75-4,75-5)BR,BDR,BJR	PIKE	19 12
.,	PLDT SCALE = 40.0000 '/ in.	CHECKED - 3	MD REV	VISED -	DEPARTMENT OF TRANSPORTATION				075-0105	-			CONTRACT	T NO. 72K54
Default	PLOT DATE = 3/20/2018	DATE -	REV	VISED -		SCALE:	SHEET 1	0F 5	SHEETS STA	. TO STA.		ILLINOIS FED. AT	O PROJECT	



DECK SURFACE

PARTIAL DEPTH PATCHING AREAS

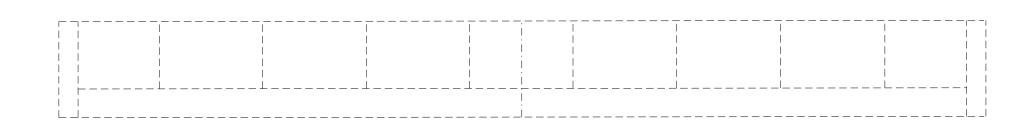
PATCHING SURVEY: 01-2018

BILL OF MATERIAL							
ITEM	UNIT	QUANTITY					
APPROACH SLAB REPAIR (PARTIAL DEPTH)	SQ.YD.	57					
DECK SLAB REPAIR (PARTIAL)	SQ.YD.	15					

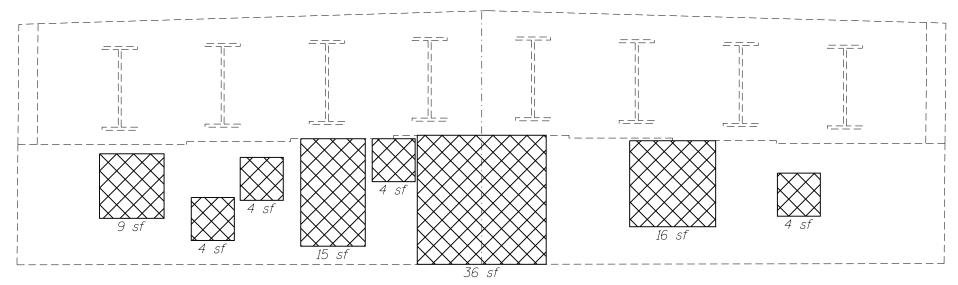
1. THE PATCH SIZES AND LOCATIONS SHOWN ON THE PLAN SHEETS ARE ESTIMATED. THE FINAL PATCH LOCATIONS SHALL BE DETERMINED BY THE ENGINEER IN THE FIELD.

GENERAL NOTES:

FILE NAME =	USER NAME = dudleybm	DESIGNED -	REVISED -			PATCHING	PLΔN	F.A.I.	SECTION	COUNTY	TOTAL SHEET SHEETS NO.
\\Central\d6\OPERATIONS\Bridges\Bridge	plans_CAD\72K54 - I72 overhead repairs Pike	Co <b>DRAWN</b> atching Plans.dgn	REVISED -	STATE OF ILLINOIS				72	(75-1.75-4.75-5)BR.BDR.BJR	PIKE	19 13
	PLOT SCALE = 40.0000 '/ in.	CHECKED -	REVISED -	DEPARTMENT OF TRANSPORTATION		SN 075-	0103			CONTRAC	T NO. 72K54
Default	PLOT DATE = 3/20/2018	DATE -	REVISED -		SCALE:	SHEET 2 OF 5 SHEE	TS STA. TO STA.		ILLINOIS FED. AI	ID PROJECT	



#### PLAN



## ELEVATION (LOOKING NORTH)

# WEST CURTAIN WALL ELEVATION (LOOKING EAST)



#### 1 THE PATC

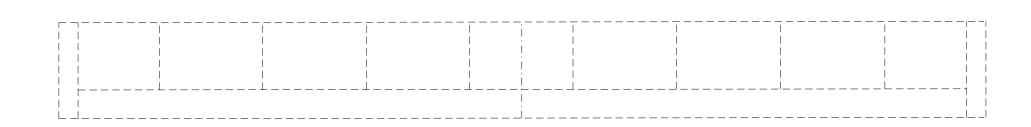
GENERAL NOTES:

1. THE PATCH SIZES AND LOCATIONS SHOWN ON THE PLAN SHEETS ARE ESTIMATED. THE FINAL PATCH LOCATIONS SHALL BE DETERMINED BY THE ENGINEER IN THE FIELD.

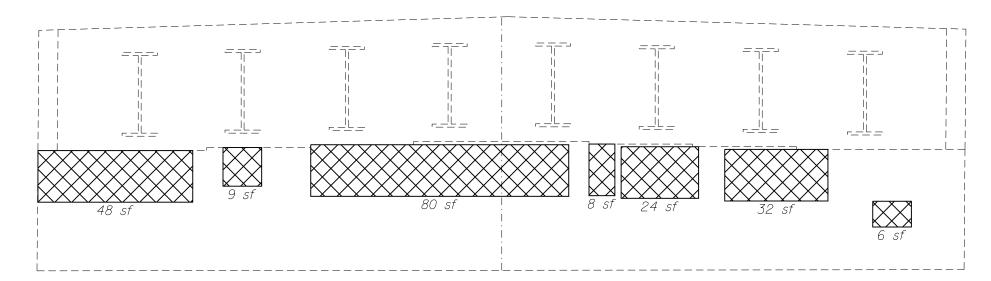
EAST	CURTAIN	WALL	ELEVATION
	// OO// T		OT1

(LOOKING WEST)
----------------

FILE NAME =	USER NAME = dudleybm	DESIGNED -	REVISED -			NORTH ABUTMENT REPAIR DETAILS		F.A.I. SECTION	COUNTY	TOTAL SHEET SHEETS NO.
\\Central\d6\OPERATIONS\Bridges\Brid	*	, , ,	REVISED -	STATE OF ILLINOIS		SN 075-0103		72 (75-1,75-4,75-5)BR,BDR,BJR	PIKE	19 14
	PLOT SCALE = 40.0000 '/ in.	CHECKED -	REVISED -	DEPARTMENT OF TRANSPORTATION		20 0/3-0103		CONTRAC	T NO. 72K54	
Default	PLOT DATE = 3/20/2018	DATE -	REVISED -		SCALE:	SHEET 3 OF 5 SHEETS STA.	TO STA.	ILLINOIS FED. A	ID PROJECT	



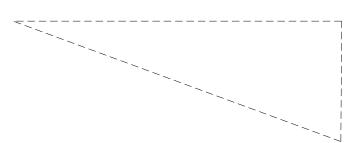
#### PLAN



#### GENERAL NOTES:

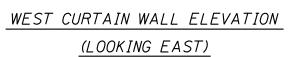
1. THE PATCH SIZES AND LOCATIONS SHOWN ON THE PLAN SHEETS ARE ESTIMATED. THE FINAL PATCH LOCATIONS SHALL BE DETERMINED BY THE ENGINEER IN THE FIELD.

### ELEVATION (LOOKING SOUTH)

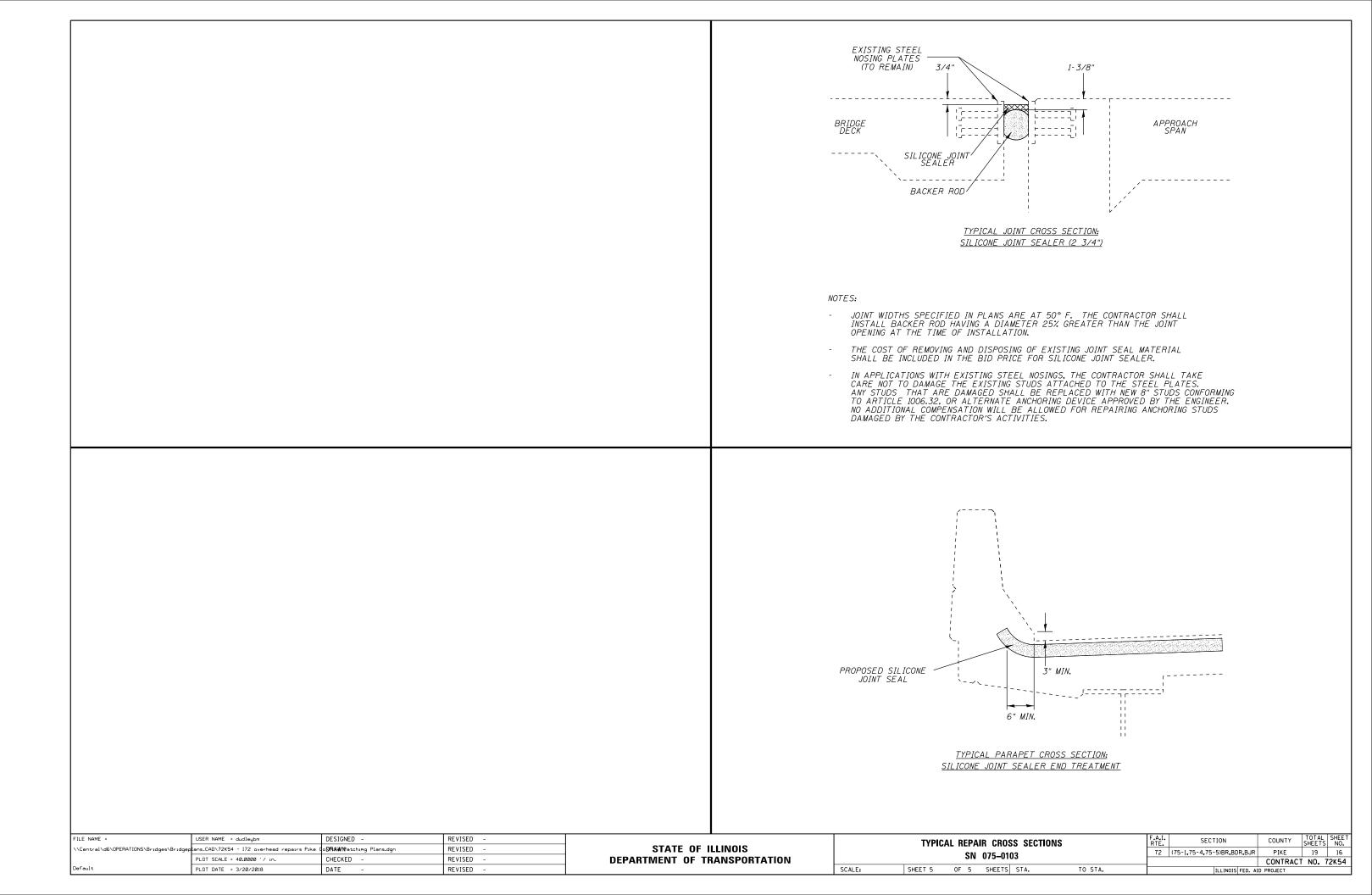


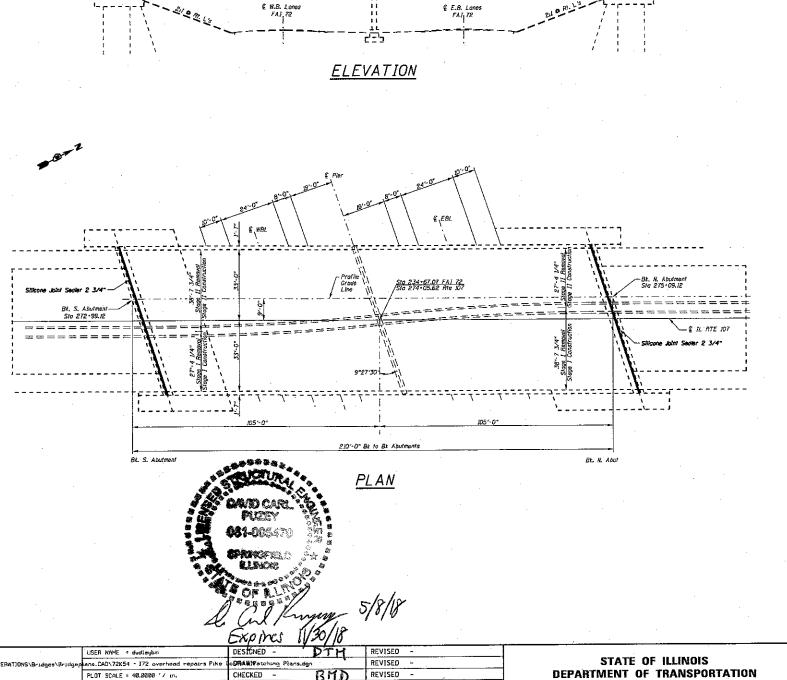
EAST CURTAIN WALL ELEVATION
(LOOKING WEST)





FILE NAME =	USER NAME = dudleybm	DESIGNED -	REVISED -			SOUTH ABUTMENT REPAIR DETAIL	<u> </u>	F.A.I. SECTION	COUNTY	TOTAL SHEET SHEETS NO.
\\Central\d6\OPERATIONS\Bridges\Bridge	geplans_CAD\72K54 - I72 overhead repairs	Pike CoDRAWN atching Plansidgn	REVISED -	STATE OF ILLINOIS		SN 075-0103		72 (75-1,75-4,75-5)BR,BDR,BJ	R PIKE	19 15
	PLOT SCALE = 40.0000 '/ in.	CHECKED -	REVISED -	DEPARTMENT OF TRANSPORTATION		314 0/3-0103	·	CONTRAC	T NO. 72K54	
Default	PLOT DATE = 3/20/2018	DATE -	REVISED -		SCALE:	SHEET 4 OF 5 SHEETS STA.	TO STA.	ILLINOIS FED.	AID PROJECT	





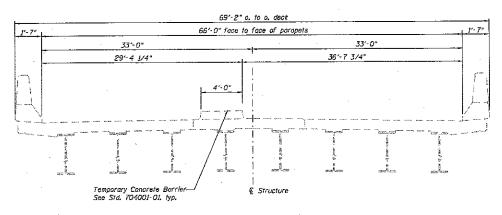
REVISED -

€ Brg S Abut

FILE NAME =

PLOT DATE = 3/20/2018

€ Brg N Abut



#### CROSS SECTION

(Looking north, north end shown - south end similar)

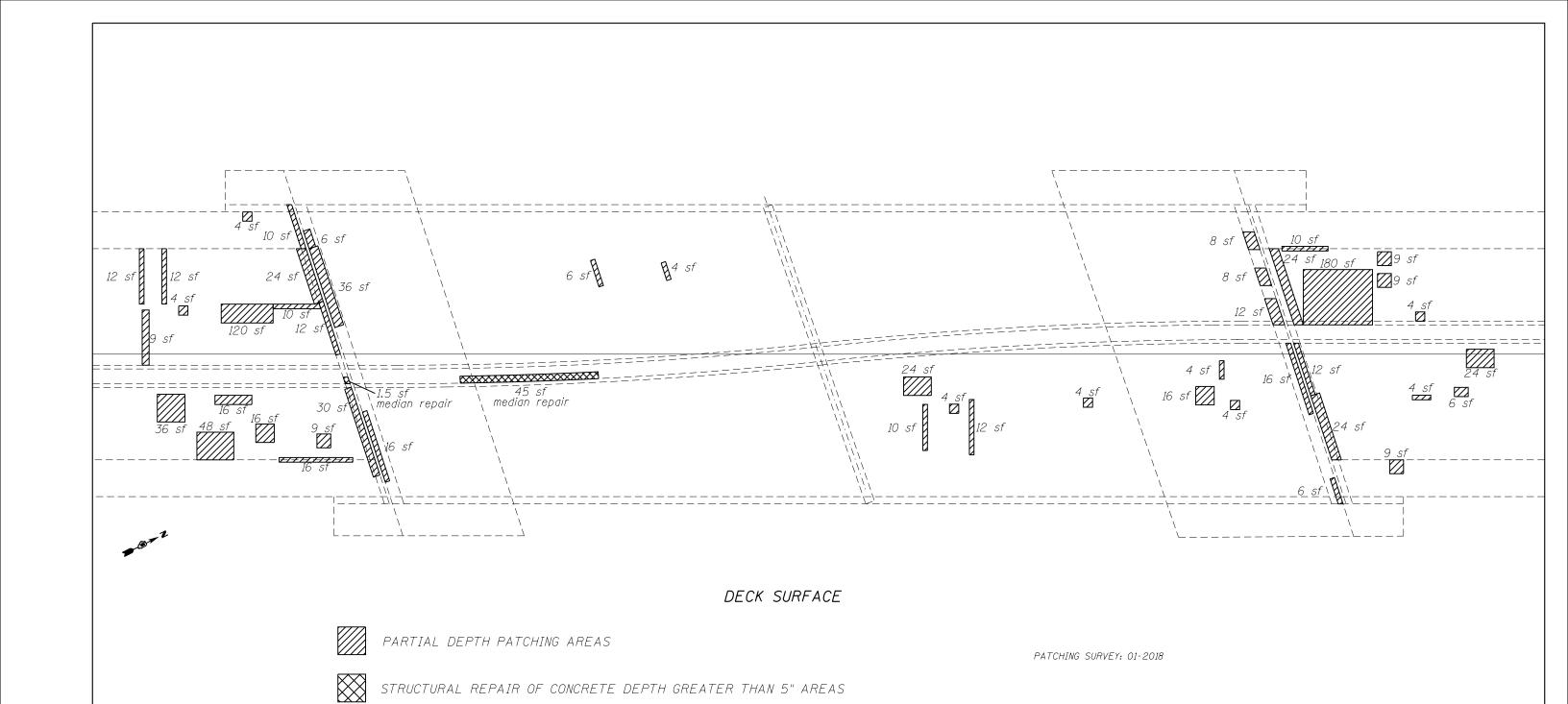
BILL OF MATERIAL		
ITEM	UNIT	QUANTITY
APPROACH SLAB REPAIR (PARTIAL DEPTH)	SQ. YD.	79
DECK SLAB REPAIR (PARTIAL)	Sa. YD.	22
STRUCTURAL REPAIR OF CONCRETE (DEPTH GREATER THAN 5")	SQ. FT.	47
SILICONE JOINT SEALER. 2 3/4"	FOOT	141

#### MOTES

DECK REPAIR AREAS SHOWN ON FOLLOWING PAGE.

PLAN DIMENSIONS AND DETAILS RELATIVE TO EXISTING PLANS ARE SUBJECT TO NOMINAL CONSTRUCTION VARIATIONS. THE CONTRACTOR SHALL FIELD VERIFY EXISTING DIMENSIONS AND DETAILS AFFECTING NEW CONSTRUCTION AND MAKE NECESSARY APPROVED ADJUSTMENTS PRIOR TO CONSTRUCTION OR ORDERING OF MATERIALS. SUCH VARIATIONS SHALL NOT BE CAUSE FOR ADDITIONAL COMPENSATION FOR A CHANGE IN THE SCOPE OF WORK, HOWEVER, THE CONTRACTOR WILL BE PAID FOR THE QUANTITY ACTUALLY FURNISHED AT THE UNIT PRICE BID FOR THE WORK.

		GENE	AL PLA	N AND	ELEVATION	•	F.A.I.	SECTION	COUNTY	TOTAL SH SHEETS N	io.
STATE OF ILLINOIS DEPARTMENT OF TRANSPORTATION		-		075-011			72	(75-1,75-4,75-5)BR,BDR,BJR	PIKE CONTRAC	19 1 T NO. 72K	54
DEPARTMENT OF THAIRD OFFICE	SCALE:	SHEET 1	0F 3	SHEETS	STA.	TO STA.	<u> </u>	ILLINOIS FED. AL	D PROJECT		

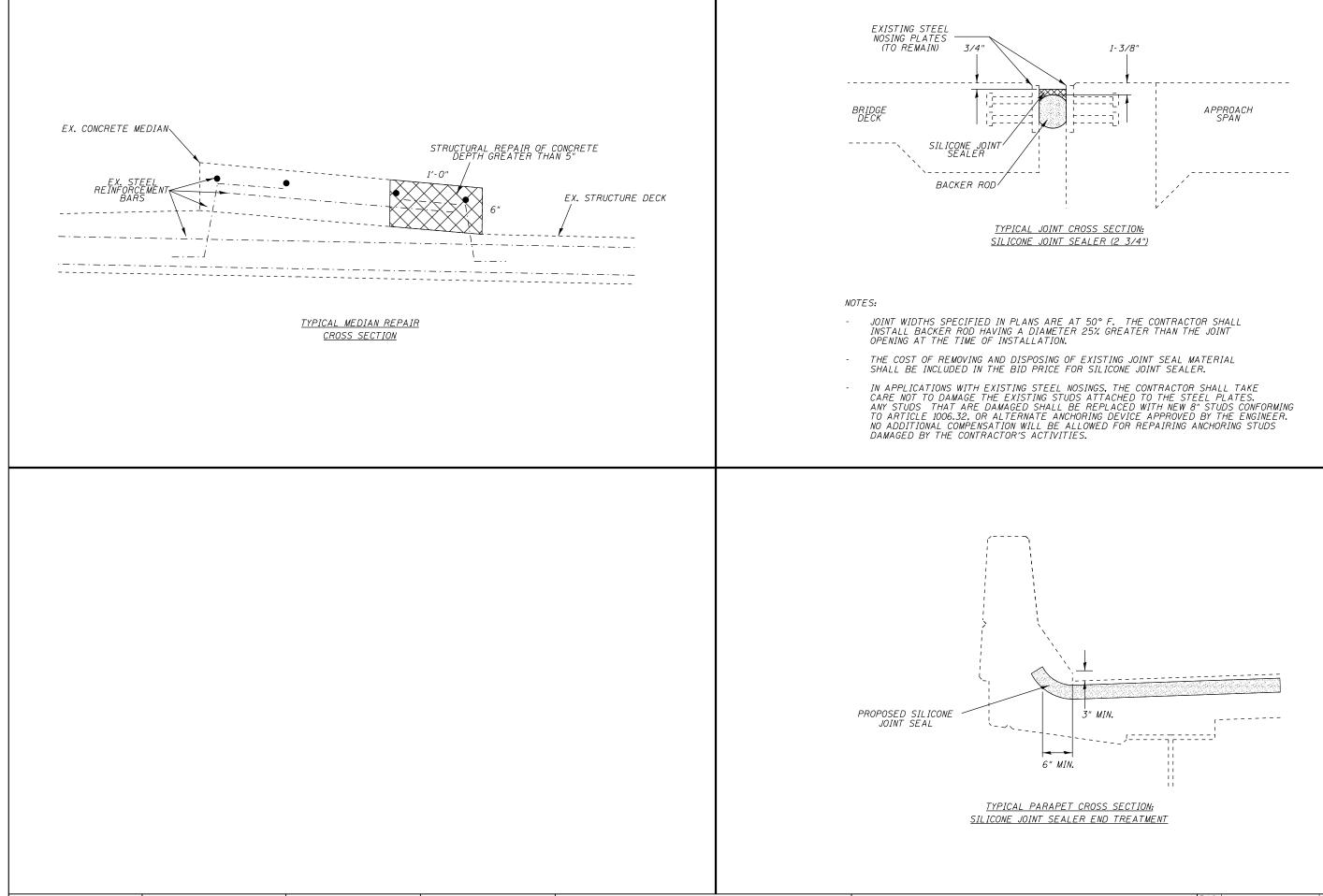


BILL OF MATERIAL		
ITEM	UNIT	QUANTITY
APPROACH SLAB REPAIR (PARTIAL DEPTH)	SQ.YD.	79
DECK SLAB REPAIR (PARTIAL)	SQ.YD.	22
STRUCTURAL REPAIR OF CONCRETE (DEPTH GREATER THAN 5")	SQ. FT.	47

# GENERAL NOTES:

1. THE PATCH SIZES AND LOCATIONS SHOWN ON THE PLAN SHEETS ARE ESTIMATED. THE FINAL PATCH LOCATIONS SHALL BE DETERMINED BY THE ENGINEER IN THE FIELD.

Ī	FILE NAME =	USER NAME = dudleybm	DESIGNED -	REVISED -			PATCHING PLAN		F.A.I.	SECTION	COUNTY	TOTAL SHEET
	\\Central\d6\OPERATIONS\Bridges\Bridgep	lans_CAD\72K54 - I72 overhead repairs Pike	Co <b>DRAWN</b> Patching Plans.dgn	REVISED -	STATE OF ILLINOIS				72 (75-	1.75-4.75-5)BR.BDR.BJR	PIKE	19 18
		PLOT SCALE = 40.0000 ' / in.	CHECKED -	REVISED -	DEPARTMENT OF TRANSPORTATION		SN 075-0112			, , , , , , , , , , , , , , , , , , , ,	CONTRAC	T NO. 72K54
L	Default	PLOT DATE = 3/20/2018	DATE -	REVISED -		SCALE:	SHEET 2 OF 3 SHEETS STA.	TO STA.		ILLINOIS FED. AID	PROJECT	



FILE NAME =	USER NAME = dudleybm	DESIGNED -	REVISED -			TYPIC/	AI RFPA	IR CRO	SS SECTIONS		F.A.I.	SECTION	COUNTY	SHEETS	SHEE
\\Central\d6\OPERATIONS\Bridges\Bridgepl	ans_CAD\72K54 - I72 overhead repairs Pike	oDRAWNPatching Plans.dgn	REVISED -	STATE OF ILLINOIS						•	72 (	(75-1.75-4.75-5)BR.BDR.BJR	PIKE	19	19
	PLOT SCALE = 40.0000 '/ in.	CHECKED -	REVISED -	DEPARTMENT OF TRANSPORTATION	SN 075-0112						,,,,,,,	CONTRAC	T NO. 7	2K54	
Default	PLOT DATE = 3/20/2018	DATE -	REVISED -		SCALE:	SHEET 3	0F 3	SHEETS	STA.	TO STA.		ILLINOIS FED. A	D PROJECT		
			•								•				