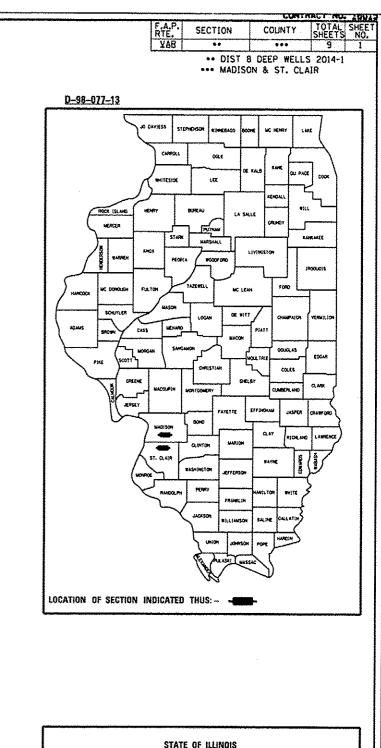


CONTRACT NO. 76G75

 \Box

 \cap

0



GENERAL NOTES

THE STANDARDS AND REVISION NUMBERS LISTED SHALL APPLY TO THIS PROJECT.

WHERE SECTION OR SUB-SECTION MONUMENTS ARE ENCOUNTERED, THE ENGINEER SHALL BE NOTIFIED BEFORE SUCH MONUMENTS ARE REMOVED. THE CONTRACTOR SHALL PROTECT AND CAREFULLY PRESERVE ALL PROPERTY MARKERS AND MONUMENTS UNTIL THE OWNER, AN AUTHORIZED SURVEYOR OR AGENT HAS WITNESSED OR OTHERWISE REFERENCED THE LOCATION.

ILLINOIS STATE LAW REQUIRES A 48-HOUR NOTICE BE GIVEN TO UTILITY BEFORE DIGGING. FIELD MARKING OF FACILITIES MAY BE OBTAINED BY CONTACTING J.U.L.I.E. OR FOR NON-MEMBERS. THE UTILITY COMPANY DIRECTLY. AGENCIES KNOWN TO HAVE FACILITIES IN THE AREA OF THIS PROJECT ARE:

LOCATION 1: (VENICE WELLS)

* AMEREN IP

1.

2.

3.

4.

- * AMEREN IP (GAS)
- * AT&T CORPORATION
- * AT&T ILLINOIS
- CENTERPOINT ENERGY
- * CHARTER COMMUNICATIONS, INC.
- * CONSOLIDATED COMMUNICATIONS
- * EXPLORER PIEPLINE COMPANY
- * ILLINOIS AMERICAN WATER CO.
- LEVEL 3 COMMUNICATIONS
- * MCLEOD USE TELECOMMUNICATIONS. INC.
- * NETWORKS, 360
- OWEST COMMUNICATIONS
- * SPRINT COMMUNICATIONS CO.

VERIZON BUSINESS

(MEMBERS OF J.U.L.I.E. (800) 892-0123 ARE INDICATED BY . NON-J.U.L.I.E. MEMBERS MUST BE NOTIFIED INDIVIDUALLY).

- ALL WELLS REQUIRE SEALING OF MISCELLANIOUS OPENINGS IN THE WELL HEAD TO PREVENT LEAKAGE DURING TREATMENT OPERATIONS. THIS WORK WILL NOT BE PAID FOR SEPARATELY, BUT WILL BE INCLUDED IN COST OF THE SPECIFIED TREATMENT METHODS.
- 5. THE DEPARTMENT RESERVES THE RIGHT TO NOTIFY THE CONTRACTOR TO CHANGE THE SEQUENCE OF WELL CLEANING IF NEEDED TO ENSURE PROPER DEWATERING NEEDS FOR THE DEPARTMENT. THE CONTRACTOR SHALL ALLOW 24 HOURS BETWEEN WELL TREATMENTS. THE CONTRACTOR SHALL INSTALL THE TEMPORARY DISCHARGE PIPES BACK INTO THE WELL DISCHARGE PIPES. ALL DISCHARGE WATER SHALL BE DISCHARGED INTO THE WALL FORCE MAINS.
- 6. THE DEPARTMENT STRONGLY ENCOURAGES THE PRIME CONTRACTOR AND THEIR APPROVED SUB-CONTRACTORS TO HIRE MINORITY. WOMEN AND DISADVANTAGED INDIVIDUALS FROM ITS FEDERALLY FUNDED HIGHWAY CONSTRUCTION CAREERS TRAINING PROGRAM (HCCTP) TO HELP MEET WORKFORCE AND TRAINEE GOALS. THIS PROGRAM IS TRAINING MINORITIES, WOMEN AND DISADVANTAGED INDIVIDUALS IN HIGHWAY CONSTRUCTION-RELATED SKILLS, E.G., MATH FOR THE TRADES, JOB READINESS, TECHNICAL SKILLS COURSEWORK (CARPENTRY, CONCRETE FLATWORK, BLUEPRINT READING, SITE PLANS, SITE WORK, TOOLS USE, ETC.) AND OSHA 10 HOUR CERTIFICATION, TO PREPARE THEM FOR A CAREER IN THE HIGHWAY CONSTRUCTION TRADES. GRADUATES ARE WELL-TRAINED AND READY TO BECOME PRODUCTIVE ENTRY-LEVEL CONSTRUCTION WORKERS. CONTACT THE DISTRICT 8 EEO OFFICE AT 618-346-3360 AND/OR THE HCCTP COORDINATOR AT 618-874-6528 TO LEARN MORE ABOUT THE PROGRAM AND FOR ASSISTANCE IN MEETING WORKFORCE AND TRAINEE GOALS.

FILE NAME =	USER NAME = millerroj	DESIGNED -	REVISED -		······································					,,,,,,,,,,,,,,,,,,,,,,,,,,,,,,,,,,,,,,	[F.A.]	SECTION	COUNTY	TOTAL	SHEET
ei\pw_work\pxidot\millerroj\d8351231\d876	g75-sht-plan.dgn	DRAWN -	REVISED -	STATE OF ILLINOIS			GEN	ERAL NO	TES		NIE.			SHEETS	<u>NU.</u>
	PLOT SCALE + 100.0000 1/ in.	CHECKED -	REVISED -	DEPARTMENT OF TRANSPORTATION									CONTRA	ICT NO.	76601
	PLOT DATE + 6/27/2013	DATE -	REVISED -		SCALE:	SHEET NO.	OF	SHEETS	STA.	TO STA.	FED. ROAD DIST.	NO. ILLINOIS	FED. AID PROJECT		

- LOCATION 3: (MISSOURI AVE WELLS)
- * AMEREN IP
- * AMEREN-UE
- * AT&T ILLINOIS
- * CHARTER COMMUNICATIONS. INC.
- * CITY OF EAST ST. LOUIS
- * ILLINOIS AMERICAN WATER CO.
- * LEVEL 3 COMMUNICATIONS, LLC
- MCLEOD USA TELECOMMUNICATIONS, INC. * NETWORKS, 360
- QWEST COMMUNICATIONS
- VERIZON BUSINESS

LOCATION 2: (TRI-LEVEL WELLS)

- * AMEREN IP AMEREN-UE
- * CITY OF EAST ST. LOUIS
- * ILLINOIS AMERICAN WATER CO.
- * MCLEOD USA TELECOMMUNICATIONS, INC.
- * QWEST COMMUNICATIONS

- * AT&T ILLINOIS

- - LIGHTCORE

LOCATION 4: (25TH ST. WELLS)

* AMEREN IP

* AMEREN-UE

* AT&T ILLINOIS

* CITY OF EAST ST. LOUIS

* ILLINOIS AMERICAN WATER CO.

* MCLEOD USA TELECOMMUNICATIONS. INC.

* QWEST COMMUNICATIONS

+ DIST 8 DEEP WELLS 2013-1

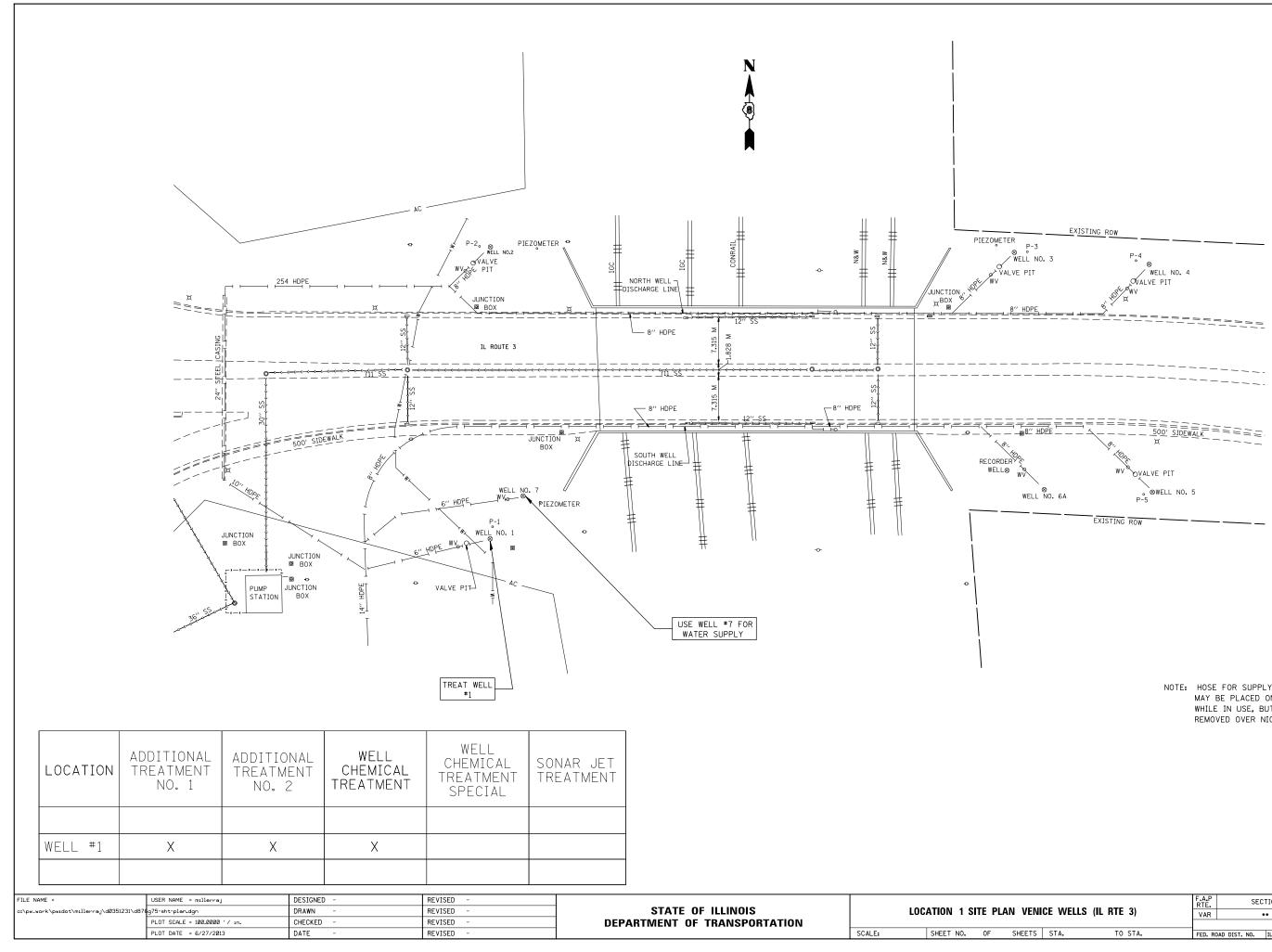
SUMMARY OF QUANTITIES

	PLOT DATE + 6/27/2013	DATE -	REVISED -		·····			SCALE
D IDA MOCK IDAIGS (MIL)	lerrej\d0391231\d070g75-shtrplen.dgn PLOT SCALE + 100.0000 1/ in	CHECKED -	REVISED - REVISED -		DEPAR		RANSPORTAT	
ILE NAME =	USER NAME : millerroj	DESIGNED -	REVISED -			STATE OF	ILLINOIS	
K.								
8	I	L	<u> </u>	L		<u> </u>	<u> </u>	
ļ								
	· · · · · · · · · · · · · · · · · · ·			· ·				
			· · · · · · · · · · · · · · · · · · ·					
		-		-				
	<u> </u>							
	1 							
		······································						-
X0943705	WELL CHEMICAL TREATMENT, SPECIA	L EACH	1			1		
			· · · · ·	-				-
X0943700	WELL CHEMICAL TREATMENT	EACH	7	1	2	3	1	· .
X0325850	SONAR-JET TREATMENT	EACH	. 2			1	1	
				···				
							· · · ·	
X0300359	ADDITIONAL TREATMENT NO. 2	EACH	10	1	2	5	2	· · · ·
X0300358	ADDITIONAL TREATMENT NO. 1	EACH	10	1	2	- 5	2	
	·····							
	STANDARD 701601							
70102630	TRAFFIC CONTROL AND PROTECTION,	L SUM		0.5			0.5	
							·.	-
·	STANDARD 701406			· · · · · · · · · · · · · · · · · · ·				
10100700					0.5	0.5		
70100700	TRAFFIC CONTROL AND PROTECTION,	L SUM			0.5	0.5		
				· · · ·				
67100100	MOBILIZATION	L SUM	1	0.25	0,25	0.25	.0.25	
CODE NO	ITEM	UNIT	QUANTITIES	LOCATION 1 MADISON	LOCATION 2 ST. CLAIR	LOCATION 3 ST. CLAIR	LOCATION 4 ST. CLAIR	
	SUMMARY OF QUA	NTITIES	TOTAL		1 ··· ··· ··· ··· ··· ··· ··· ··· ··· ·	TE URBAN		
	SUMMARY OF OUM	NTITICC				TYPE CODE OC)44	

SUMMARY OF QUAN

SHEET OF SHEETS

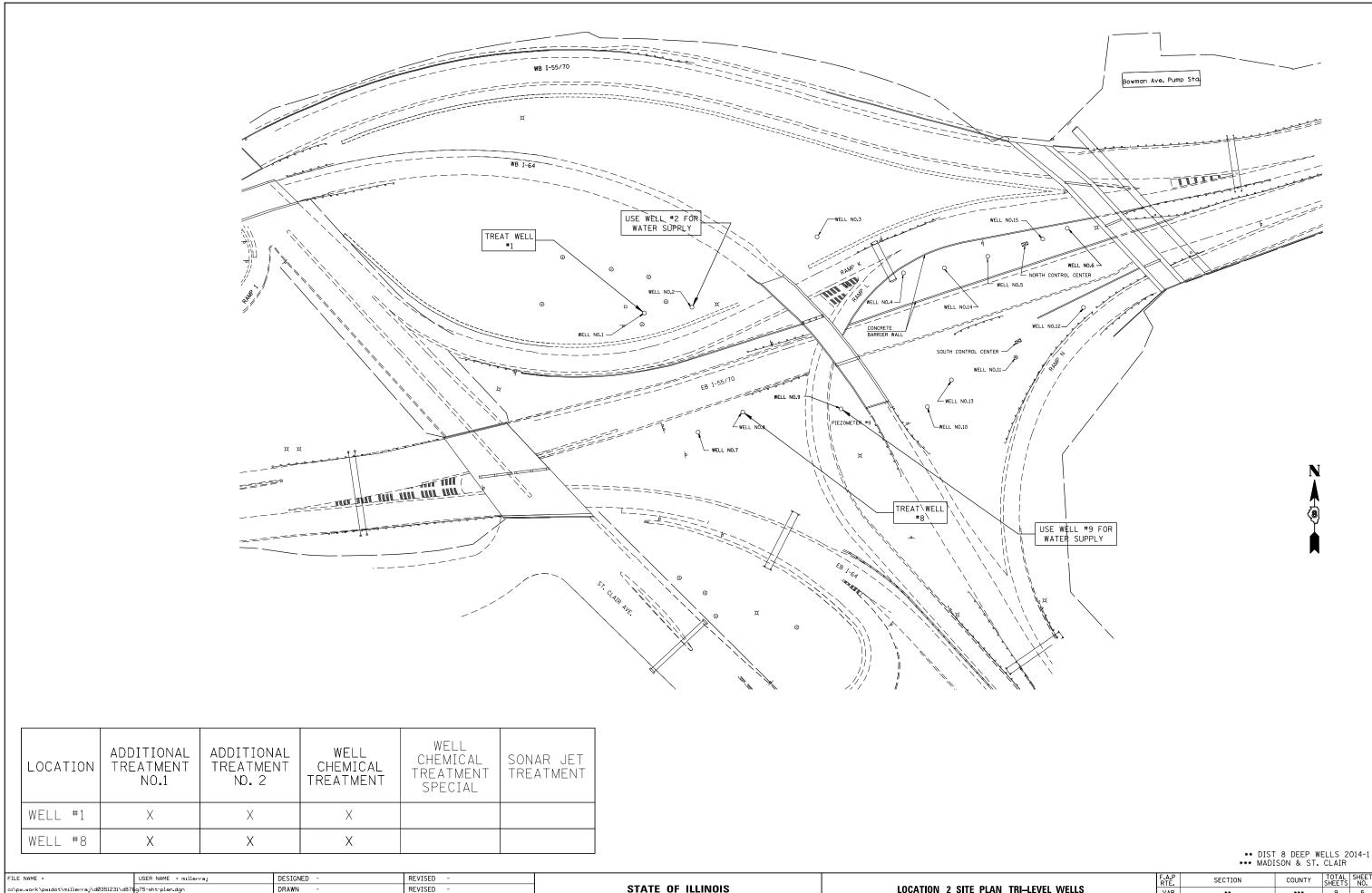
-• DIST & DEEP WELLS 2014-1 •• MADISON & ST. CLAIR *•• MADISON & ST. CLAIR	NTITIES sta. to sta.	VAR	•• [R.	INOIS FED. A	CONTRAC	9	3	
- DIST & DEEP WELLS 20141	NITITIES	F.A.I. RTE.	SECTIO		COUNTY	TOTAL	SHEET NO.	
				• DIST	8 DEEP WI	ELLS 20	14-1	
						•		
			· ·					
			•					
	· · · · · ·							
							•	
	an ann an Arland an Arland 1949 - Arland Arland, ann an Arland 1949 - Arland Arland, ann an Arland							
							÷	
							•	
		•					•	
			-					
	an an thair Mar an an an an an an an							
			•					
			•					
			:					
		-						



NOTE: HOSE FOR SUPPLY WATER MAY BE PLACED ON SIDE WALK WHILE IN USE, BUT MUST BE REMOVED OVER NIGHT.

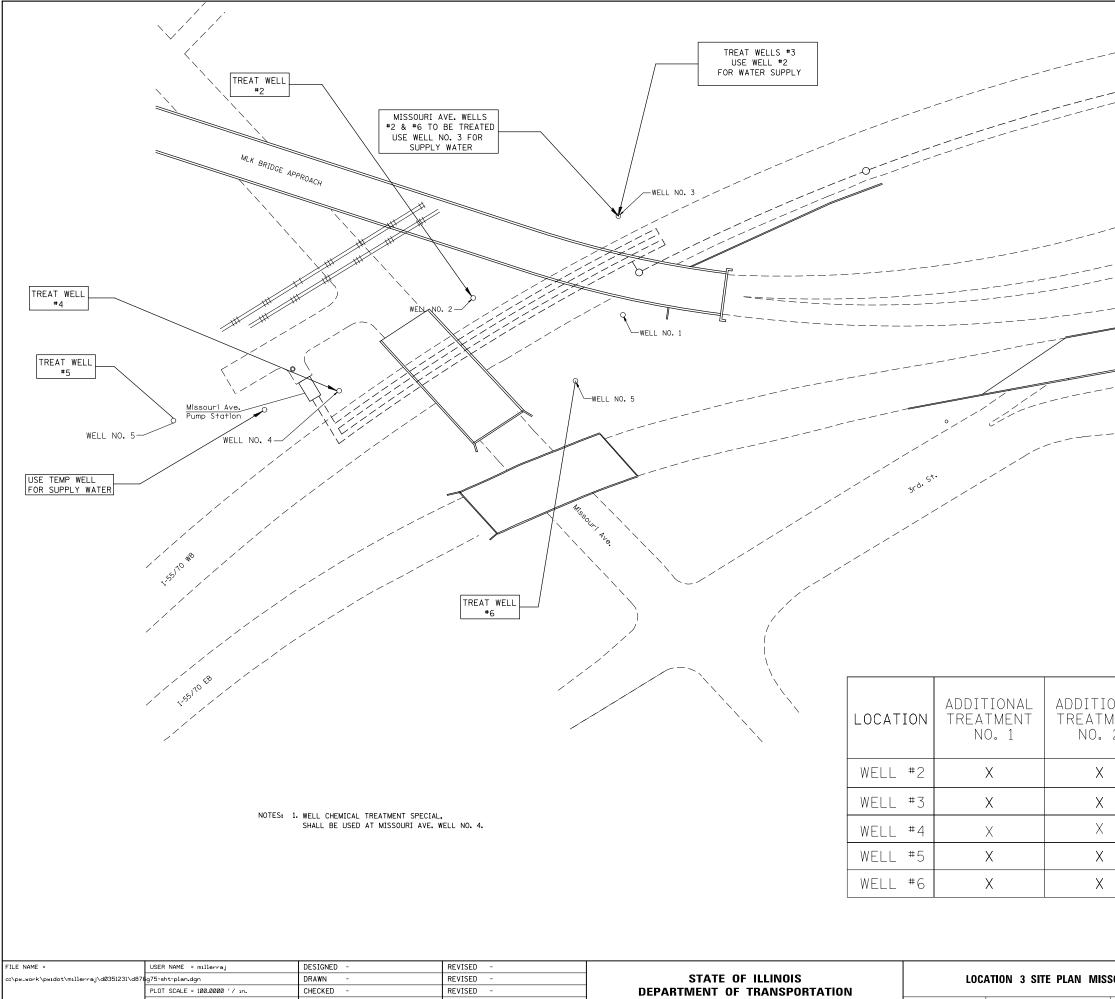
** DIST 8 DEEP WELLS 2014-1 *** MADISON & ST. CLAIR

	IICE WELLS (IL RTE 3)		F.A.F RTE	P		SEC	TION			COUNTY	TOTAL SHEETS	SHEET NO.	
NI			VAF	२	**				***	9	4		
											CONTRACT	Í NO. 7	'6G75
S	STA.	TO	STA.	FED.	ROAD	DIST.	NO.	ILLINOIS	FED.	AID	PROJECT		



LOCATION	ADDITIONAL TREATMENT NO.1	ADDITIONAL TREATMENT NO. 2	WELL CHEMICAL TREATMENT	WELL CHEMICAL TREATMENT SPECIAL	SONAR JET TREATMENT
WELL #1	Х	Х	Х		
WELL #8	Х	Х	Х		

FILE NAME =	USER NAME = millerraj	DESIGNED -	REVISED -				F.A.P RTF.	SECTION	COUNTY	TOTAL SHEET
c:\pw_work\pwidot\millerraj\dØ351231\d87	g75-sht-plan.dgn	DRAWN -	REVISED -	STATE OF ILLINOIS		LOCATION 2 SITE PLAN TRI-LEVEL WELLS		**	***	9 5
	PLOT SCALE = 100.0000 '/ in.	CHECKED -	REVISED -	DEPARTMENT OF TRANSPORTATION					CONTRACT	NO. 76G75
	PLOT DATE = 6/27/2013	DATE -	REVISED -		SCALE:	SHEET NO. OF SHEETS STA. TO STA.	FED. ROAD DIST.	NO. ILLINOIS FED.	AID PROJECT	



PLOT DATE = 6/27/2013

DATE

REVISED

SHEET NO. OF SHEETS SCALE:

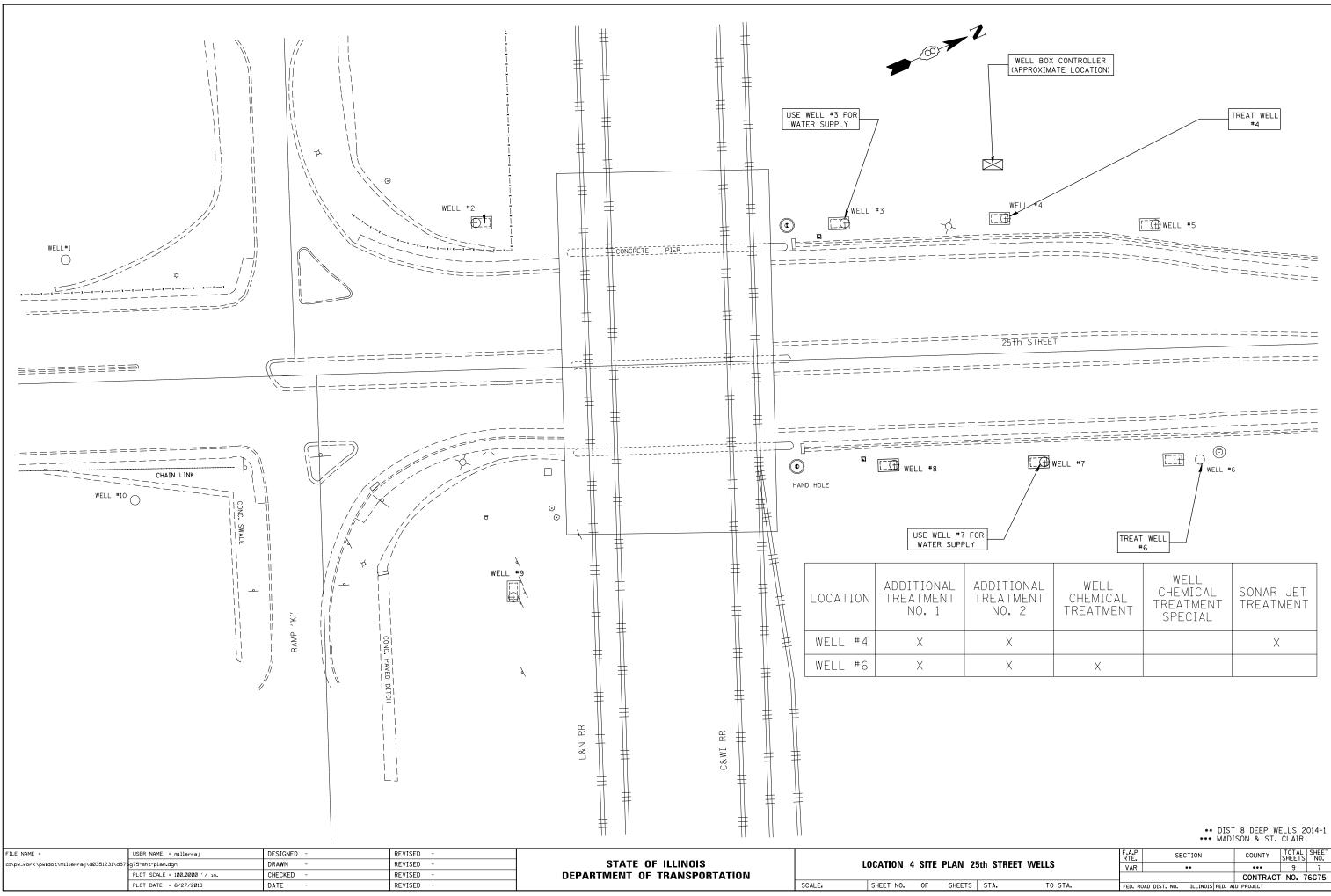
ONAL MENT 2	WELL CHEMICAL TREATMENT	SONAR JET TREATMENT	WELL CHEMICAL TREATMENT SPECIAL
	Х		
	Х		
			Х
	Х		
		Х	

							8 DEEP W Son & St.		014-1
~ ~			F.A.P RTE.	SEC	TION		COUNTY	TOTAL SHEETS	SHEET NO.
SS	SOURI AVENUE WELLS	VAR	•	•		***	9	6	
							CONTRAC	F NO. 7	'6G75
S	STA.	TO STA.	FED. RO	AD DIST. NO.	ILLINOIS FEE	D. AID	PROJECT		

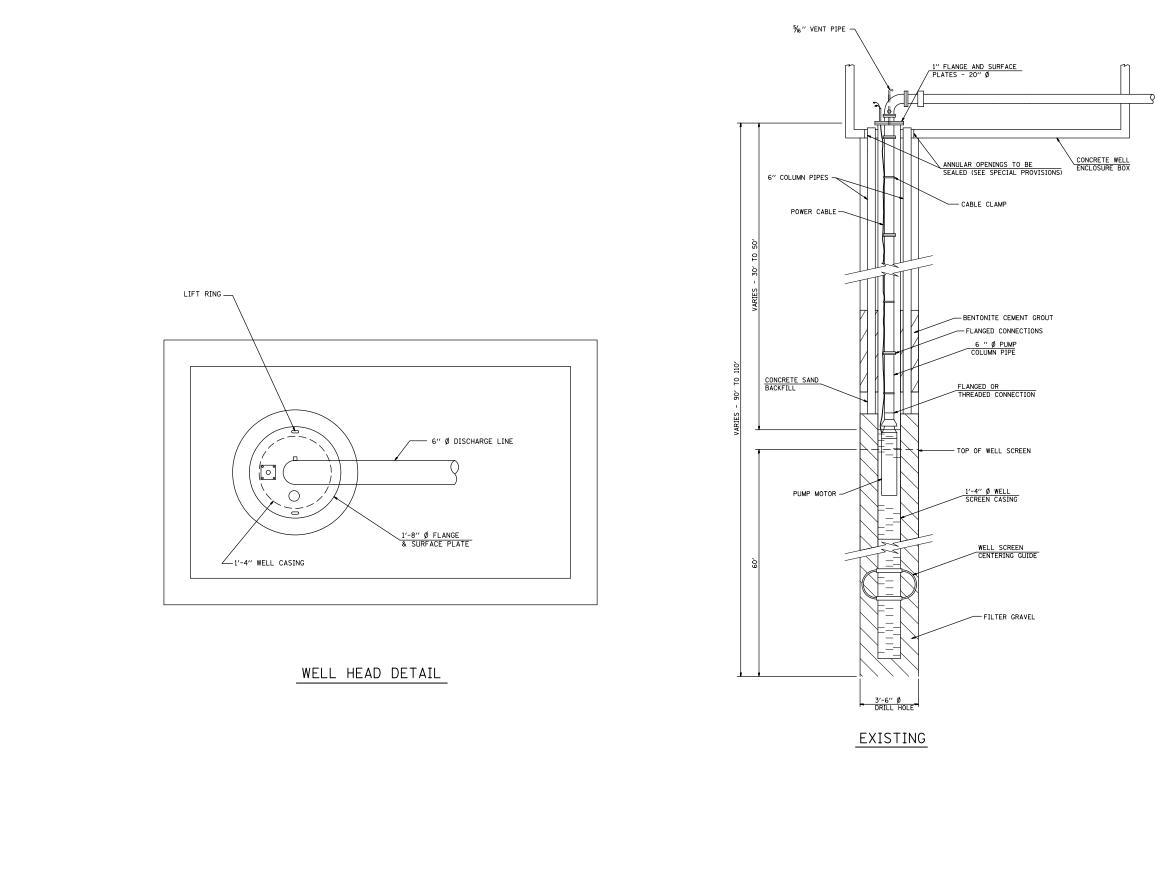
ছৈ)

Ν

0



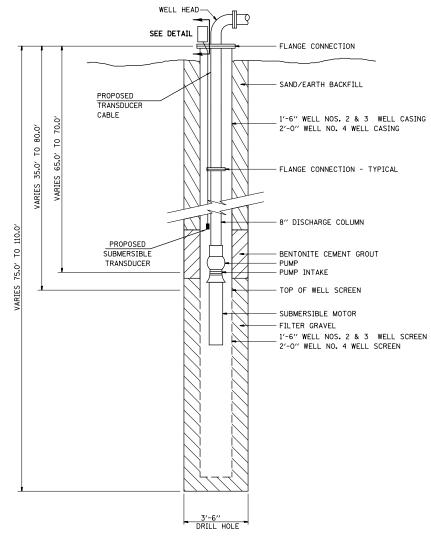
	25th STREET WELLS		F.A.P RTE.	SEC	TION	COUNTY	SHEET NO.	
251			VAR	*	•	•••	9	7
						CONTRACT	NO. 7	6G75
S STA. TO STA. FED. ROAD DIST. NO. ILLINOIS FED. AID PROJECT								



- [ILE NAME =	USER NAME = millerraj	DESIGNED -	REVISED -	STATE OF ILLINOIS			F.A.P RTF.	SECTION	COUNTY TOTAL SHEET
- I-	:\pw_work\pwidot\millerraj\dØ351231\d876	g75-sht-plan.dgn	DRAWN -	REVISED -			TYPICAL WELL DETAILS LOCATION 1, 2 & 4	VAR	**	*** 9 8
		PLOT SCALE = 100.0000 '/ in.	CHECKED -	REVISED -	DEPARTMENT OF TRANSPORTATION					CONTRACT NO. 76G75
		PLOT DATE = 6/27/2013	DATE -	REVISED -		SCALE:	SHEET NO. OF SHEETS STA. TO STA.	FED. ROAD DIST.	. NO. ILLINOIS FED. A	AID PROJECT

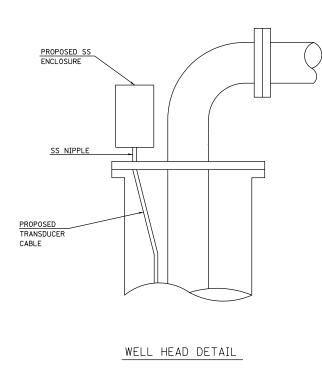
NOT TO SCALE

** DIST 8 DEEP WELLS 2014-1 *** MADISON & ST. CLAIR





								*** \	MADISON & SI. CLAIR	
FILE NAME =	USER NAME = millerraj	DESIGNED -	REVISED -				F.A.P	SECTION	COUNTY TOTAL SHEFTS	SHEET
c:\pw_work\pwidot\millerraj\dØ351231\d87	6g75-sht-plan.dgn	DRAWN -	REVISED -	STATE OF ILLINOIS	TYPICAL WELL DETAILS LOCATION 3		VAR	**	*** 9	9
	PLOT SCALE = 100.0000 '/ in.	CHECKED -	REVISED -	DEPARTMENT OF TRANSPORTATION					CONTRACT NO. 76	6G75
	PLOT DATE = 6/27/2013	DATE -	REVISED -		SCALE:	SHEET NO. OF SHEETS STA. TO STA.	FED. ROAD D	ED. AID PROJECT		



NOT TO SCALE

** DIST 8 DEEP WELLS 2014-1