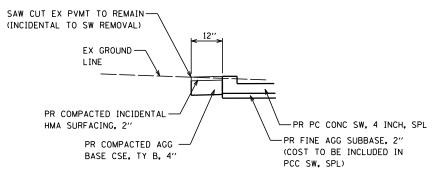
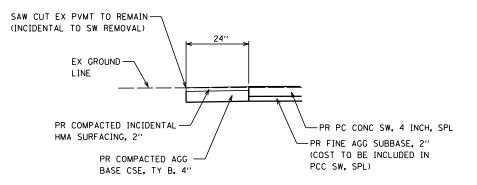


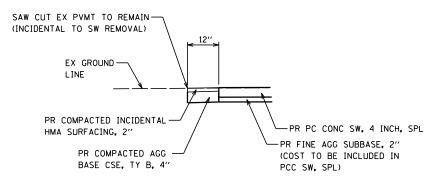
DETAIL PR TIE TO EX PAVEMENT TO REMAIN NW CORNER PHILLIPS STREET NOT TO SCALE



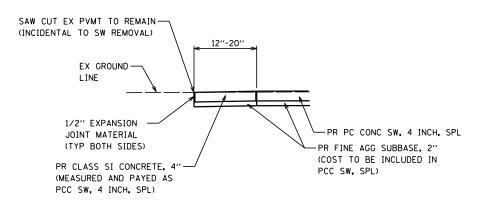
DETAIL PR TIE TO EX PAVEMENT TO REMAIN NW CORNER PHILLIPS STREET NOT TO SCALE



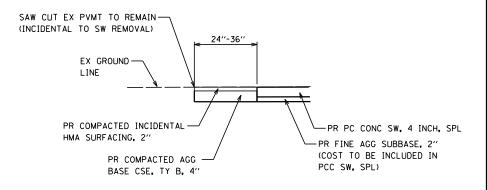
DETAIL PR TIE TO EX PAVEMENT TO REMAIN NW CORNER ST. CLAIR STREET NOT TO SCALE



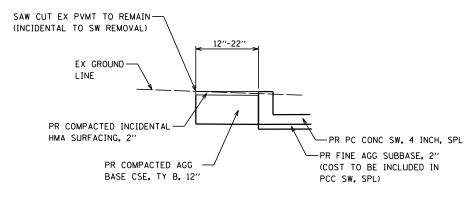
DETAIL PR TIE TO EX PAVEMENT TO REMAIN NE CORNER HIGH STREET NOT TO SCALE



DETAIL PR TIE TO EX PAVEMENT TO REMAIN NE CORNER HIGH STREET NOT TO SCALE



DETAIL PR TIE TO EX PAVEMENT TO REMAIN SE CORNER HIGH STREET NOT TO SCALE



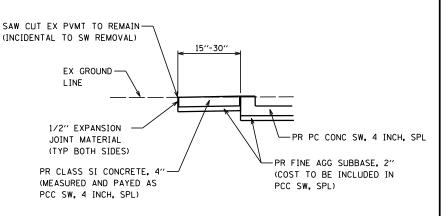
DETAIL PR TIE TO EX PAVEMENT TO REMAIN SE CORNER WASHINGTON STREET

NOT TO SCALE

SEE PLANS FOR SLOPE SAW CUT EX PVMT TO REMAIN-(2% MAX UNLESS SHOWN OTHERWISE) (INCIDENTAL TO SW REMOVAL) FARTHEN BACKFILL EX GROUND -LINE PR PC CONC SW. 6 INCH. SPL 1/2" EXPANSION JOINT MATERIAL -PR FINE AGG SUBBASE, 2" (TYP BOTH SIDES) (COST TO BE INCLUDED IN PR CLASS SI CONCRETE, 6" PCC SW, SPL) (MEASURED AND PAYED AS PCC SW, 6 INCH, SPL)

DETAIL PR PCC SIDEWALK ACROSS DRIVEWAY E SIDE IL RTE 13/15, N OF LINCOLN STREET

NOT TO SCALE



DETAIL PR TIE TO EX PAVEMENT TO REMAIN SE CORNER EMILY STREET

NOT TO SCALE

BENTON & ASSOCIATES, INC.

FILE NAME =	USER NAME = \$USER\$	DESIGNED -	REVISED -		CONSTRUCTION DETAILS ADA SIDEWALK (FREEBURG)	F.A.P.	SECTION	COUNTY	TOTAL SHEET
P:\10e2166-34\FAP 103 (IL 13-IL 15) Sec (2	.25,38.561)RS 76J16\CADD Sheets\D876J16-sht-	oBRAWNails.dgn MGM	REVISED -	STATE OF ILLINOIS	· · · · · · · · · · · · · · · · · · ·	103	(27,25,38,561)RS	ST. CLAIR	87 75
	PLOT SCALE = 40.0000 ' / in.	CHECKED - WJS	REVISED -	DEPARTMENT OF TRANSPORTATION	FAP ROUTE 103 (IL RTE 13 /15)		,,		T NO. 76J16
Default	PLOT DATE = 2/25/2019	DATE - 2/2019	REVISED -		SCALE: SHEET 24 OF 25 SHEETS STA. TO STA.		ILLINOIS FED. AI	D PROJECT	