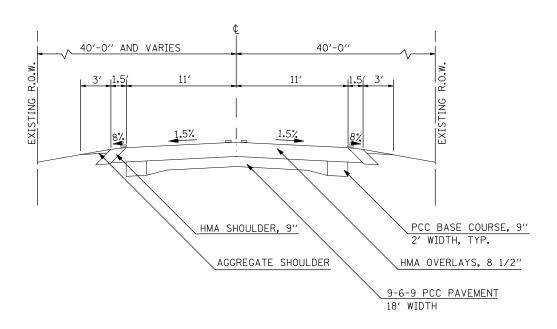
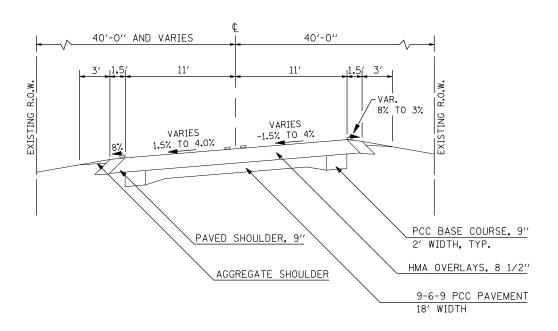
IL 54 EXISTING TYPICAL SECTION

STATION 355+00.00 TO STATION 360+00.00 STATION 377+91.00 TO STATION 400+00.00



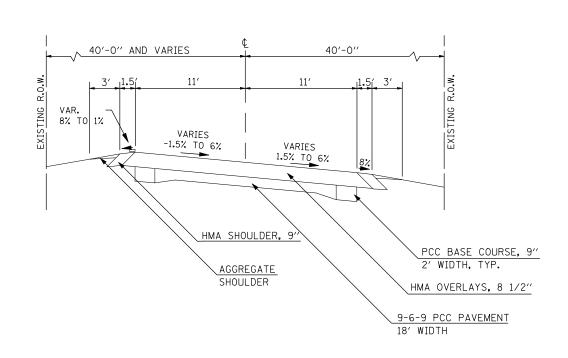
IL 54 EXISTING TYPICAL SECTION

STATION 360+00.00 TO 369+25.00

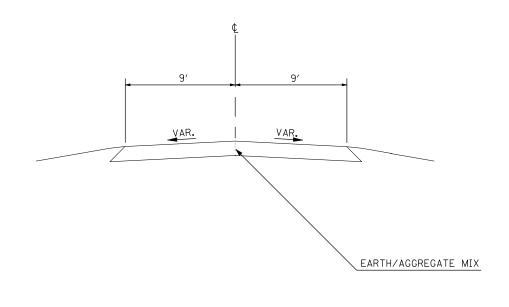


IL 54 EXISTING TYPICAL SECTION

STATION 369+25.00 TO STATION 377+91.00



TR 547 EXISTING TYPICAL SECTION



FILE NAME =	USER NAME = keysrb	DESIGNED -	REVISED -						
c:\pw_work\pwidot\keysrb\dØ101441\D70592	-sht-Typicals.dgn	DRAWN -	REVISED -						
	PLOT SCALE = 100.00000 '/ IN.	CHECKED -	REVISED -						
	PLOT DATE = 10/16/2009	DATE -	REVISED -						

STATE OF ILLINOIS
DEPARTMENT OF TRANSPORTATION

SCALE:

EXIS	STING	TYPICAL	SECTIONS		F.A.P. RTE.	SECTION	COUNTY	TOTAL SHEETS	SHEET NO.
					71	121R	MCLEAN	87	6
							CONTRACT	T NO. 7	'0592
SHEET NO	ΩE	SHEETS	AT2	TO STA	THE THOSE FED. ATD. DDO JECT				