PARAPET RETROFIT LOCATIONS PARAPET LOCATION STRUCTURE LOCATION DESCRIPTION TOTAL NUMBER ΝE SE SW NW EB I-64 OVER 18TH ST 082-0152 WB I-64 OVER 18TH ST 082-0153 4 WB I-64 OVER BAUGH AVE 082-0154 4 EB I-64 OVER BAUGH AVE 082-0155 4 EB I-64 OVER RAILROAD 4 082-0156 WB I-64 OVER RAILROAD 082-0157 EB I-64 OVER RAILROAD 082-0158 WB I-64 OVER RAILROAD 082-0159 4 082-0160 EB I-64 OVER 25TH ST 4

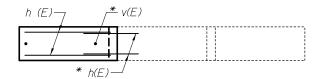
082-0161

082-0196

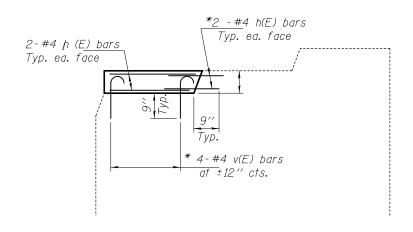
WB I-64 OVER 25TH ST

I-64 RAMPS ST. CLAIR AVE

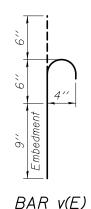
PARAPET RETROFIT DETAIL



SECTION



PROPOSED ELEVATION



NOTES

Reinforcement bars designated (E) shall be epoxy coated.

TOTAL:

Plan dimensions and details relative to existing plans are subject to nominal construction variations. The Contractor shall field verify existing dimensions and details affecting new construction and make necessary approved adjustments prior to construction or ordering of materials. Such variations shall not be cause for additional compensation for a change in scope of the work, however, the Contractor will be paid for the quantity actually furnished at the unit price bid for the work.

4

42

BILL OF MATERIAL FOR ALL RETROFITS

Bar	No.	Size	Length	Shape		
h(E)	240	#4	3′-5"			
h1 (E)	240	#4	1"-6"			
v(E)	v(E) 240		1'-9"	J		
Concrete	Structure	Cu. Yd.	3.8			
Reinforce Epoxy Co		Pound	747			

FI	LE NAME =	USER NAME = burnsideem	DESIGNED -	REVISED -	
c:	\pw_work\pwidot\burnsideem\d0146805\d6	76d22-sht-plan.dgn	DRAWN -	REVISED -	
		PLOT SCALE = 100.0000 '/ in.	CHECKED -	REVISED -	
		PLOT DATE = 8/16/2013	DATE -	REVISED -	

STATE OF ILLINOIS	
DEPARTMENT OF TRANSPORTATION	l

						F.A.I RTE.	SECTION	COUNTY	TOTAL SHEETS	SHEET NO.
DETAILS					64	82-(1,2,3,4)RS-1	ST. CLAIR	208	64	
								CONTRAC	T NO. 7	76D22
SCALE: 50'=1"	SHEET NO.	0F	SHEETS	STA.	TO STA.	FED. RO	DAD DIST. NO. ILLINOIS FED. A	ID PROJECT		

^{*} Epoxy grout h(E) & v(E) bars in 9" min. holes according to Article 584 of the Standard Specifications.