STATE OF ILLINOIS

DEPARTMENT OF TRANSPORTATION
DIVISION OF HIGHWAYS

# PROPOSED HIGHWAY PLANS

FAI 55 & FAI 80 (I-55 & I-80) SECTION 2019-139-I SURVEILLANCE CAMERA REPLACEMENT WILL COUNTY

C-91-073-20

Z + 0

FOR LOCATION MAPS
SEE SHEET NO. 4

**VARIOUS TOWNSHIPS** 

0+91-230-20



STATE OF ILLINOIS
DEPARTMENT OF TRANSPORTATION

SUBMITTED Sopility

Analysis August

REGIONAL ENGINEER

PROJECTOR OF RICHWAYS PROJECT IMPLEMENTATION

3


PRINTED BY THE AUTHORITY OF THE STATE OF ILLINOIS

FOR INDEX OF SHEETS, SEE SHEET NO. 2

0

0

0



FULL SIZE PLANS HAVE BEEN PREPARED USING STANDARD ENGINEERING SCALES. REDUCED SIZED PLANS WILL NOT CONFORM TO STANDARD SCALES. IN MAKING MEASUREMENTS ON REDUCED PLANS, THE ABOVE SCALES MAY BE USED.

J.U.L.I.E. JOINT UTILITY LOCATION INFORMATION FOR EXCAVATORS 1–800–892–0123 OR 811

PROJECT ENGINEER: KAMIL KOBYLKA (847) 705–4734 PROJECT MANAGER: LUKASZ POCIECHA (847) 705–4420

CONTRACT NO. 62K13

## **INDEX OF SHEETS**

SHT NO.

DESCRIPTION

COVER SHEET

INDEX OF SHEETS, HIGHWAY STANDARDS, AND GENERAL NOTES

SUMMARY OF QUANTITIES

LOCATION MAP

LOCATION MAP INDEX AND SCHEDULE OF QUANTITIES

ENTRANCE AND EXIST RAMP CLOSURE DETAILS (TC - 8)

SINGLE LANE WEAVE AND MULTI-LANE WEAVE (TC - 9)

PARTIAL RAMP & SHOULDER CLOSURE DETAIL (TC - 17)

# **HIGHWAY STANDARDS**

STD. NO. TITLE

701106-02 OFF-ROAD OPERATIONS, MULTILANE, MORE THAN 15' AWAY
701400-09 APPROACH TO LANE CLOSURE, FREEWAY / EXPRESSWAY

701401-12 LANE CLOSURE, FREEWAY / EXPRESSWAY

701411-09 LANE CLOSURE, MULTILANE, AT ENTRANCE OR EXIT RAMP, FOR SPEED= 45MPH

701428-01 TRAFFIC CONTROL SETUP AND REMOVAL FREEWAY / EXPRESSWAY

701901-08 TRAFFIC CONTROL DEVICES

## **GENERAL NOTES**

THE CONTRACTOR SHALL CONTACT THE TRAFFIC CONTROL SUPERVISOR AT (847) 705-4470 72 HOURS IN ADVANCE OF BEGINNING WORK,

IT SHALL BE THE CONTRACTOR'S RESPONSIBLITY TO VERIFY ALL DIMENSIONS AND CONDITIONS EXISTING IN THE FIELD PRIOR TO ORDERING MATERIALS AND BEGINNING CONSTRUCTION.

THE CONTRACTOR SHALL COORDINATE ANY CONFLICTS WITH THE UTILITY COMPANIES AND THE RESIDENT ENGINEER BEFORE ORDERING MATERIALS.

THE CONTRACTOR SHALL COORDINATE CONSTRUCTION ACTIVITIES WITH UTILITY COMPANIES, LOCAL GOVERNMENT AGENCIES AND IDOT.

ALL DAMAGE TO MOWED LAWNS SHALL BE REPLACED WITH AN APPROVED SOD, AND ALL DAMAGE TO UNMOWED FIELDS SHALL BE SEEDED IN ACCORDANCE WITH STANDARD SPECIFICATIONS 252 AND 250 RESPECTIVELY.

USER NAME = kobylkaka	DESIGNED -	KK	REVISED -	
	DRAWN -	KK	REVISED -	
PLOT SCALE = 100.0000 / in.	CHECKED -	LP	REVISED -	
PLOT DATE = 9/16/2019	DATE -	8/15/2019	REVISED -	

STATE OF ILLINOIS
DEPARTMENT OF TRANSPORTATION

SCALE:

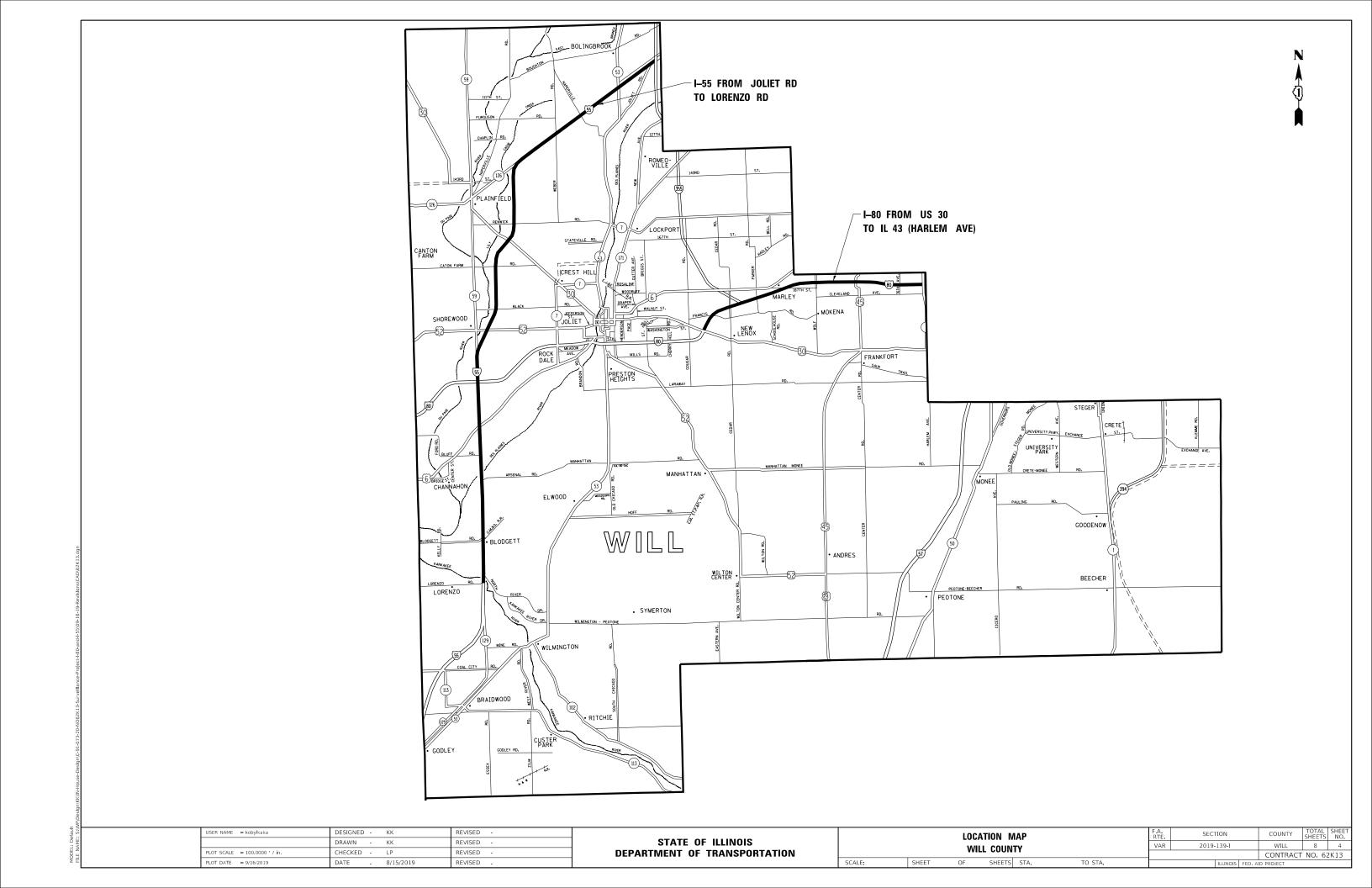
				F.A. SECTION		COUNTY	TOTAL SHEETS	SHEET NO.	
INDEX OF SHEETS, HIGHWAY STANDARDS & GENERAL NOTES					VAR	VAR 2019-139-I		8	2
						CONTRAC	T NO. 62	2K13	
<b>:</b>	SHEET	OF	SHEETS	STA.	TO STA.	ILLINOIS FED. AID PROJECT			

				CONSTRUCTION CODE					
				100% STATE WILL COUNTY					
CODE NO.	ITEM	UNIT	TOTAL QUANTITY	SURVEILLANCE 0021 URBAN					
67000400 ENGINEER	'S FIELD OFFICE, TYPE A	CAL MO	6	6					
67100100 MOBILIZAT	ΠΟΝ	L SUM	1	1					
X1400390 REPLACE	EXISTING CCTV CAMERA AND LOWERING DEVICE, 80 FT. M.H.	EACH	28	28					
X1400391 REPLACE	EXISTING CCTV CAMERA AND LOWERING DEVICE, 50 FT. M.H.	EACH	3	3					
X1400392 REPLACE	EXISTING CCTV CAMERA, BRIDGE MOUNT	EACH	2	2					
X1400393 REPLACE	EXISTING CCTV CAMERA, POLE MOUNT, 50 FT. M.H.	EACH	11	11					
V1400170 CLOSED C	CIDCUIT DOME TELEVICION CAMEDA LID	FACIL	4.4	44					
X1400179 CLOSED C	CIRCUIT DOME TELEVISION CAMERA, HD	EACH	44	44					
X7011015 TRAFFIC C	CONTROL AND PROTECTION (EXPRESSWAYS)	L SUM	1	1					
US	ER NAME = kobylkaka DESIGNED - KK REVISED -  DRAWN - KK REVISED -			OF ILLINOIS		SUMMARY OF QUANTITIES	F.A. SECTION COUNTY SHEE		

MODEL: Default

STATE OF ILLINOIS
DEPARTMENT OF TRANSPORTATION

SCALE:



USER NAME = kobylkaka

PLOT DATE = 9/16/2019

PLOT SCALE = 100.0000 / in.

DESIGNED - KK

DRAWN - KK

CHECKED - LP

- 8/15/2019

DATE

REVISED -

REVISED -

REVISED -

REVISED -

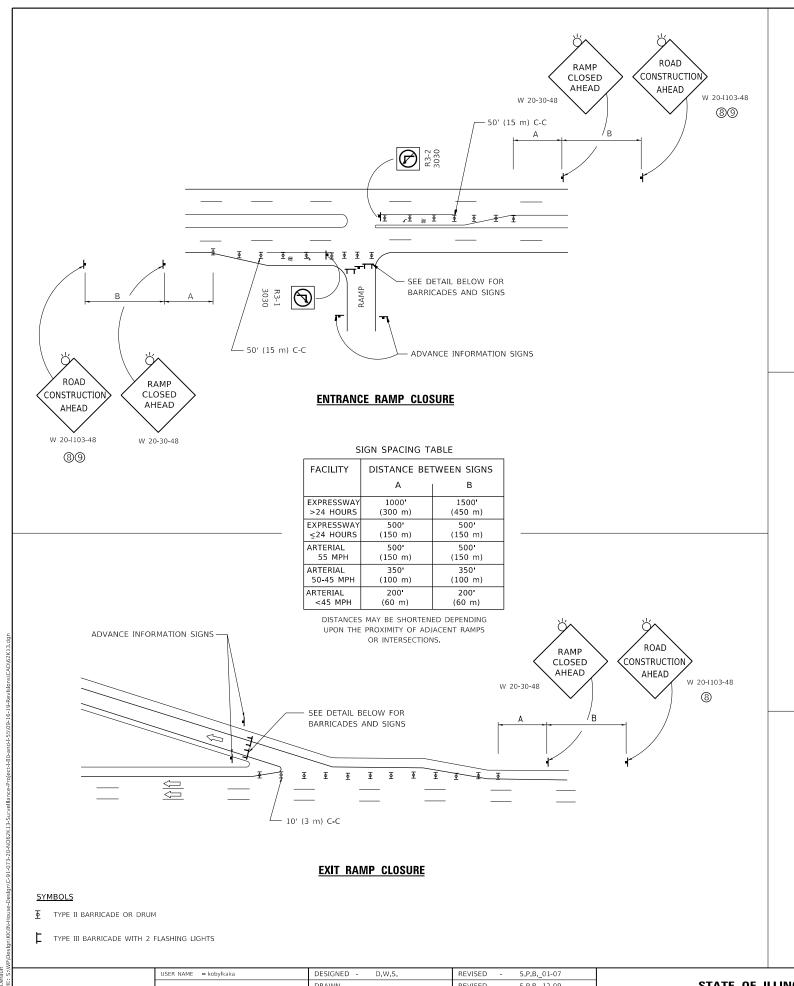
					V CAMERA , 80 FT. M.H.	V CAMERA , 50 FT. M.H.	V CAMERA,	V CAMERA, H.	DOME TELEVISION
					REPLACE EXISTING CCTV CAMERA AND LOWERING DEVICE, 80 FT. M	REPLACE EXISTING CCTV AND LOWERING DEVICE,	REPLACE EXISTING CCTV BRIDGE MOUNT	REPLACE EXISTING CCTV POLE MOUNT, 50 FT. M.H	CLOSED CIRCUIT DOME CAMERA, HD
						ш 4	ш ш		
ROUTE	DESIGNATION	CROSS STREET	LOWERING DEVICE	HEIGHT (FT)					X1400179
I-55	ST24A	JOLIET ROAD	YES	80	1				1
I-55	ST25	BETWEEN IL53 AND JOLIET ROAD	YES	80	1				1
I-55	ST26	IL53	YES	80	1				1
I-55	ST27	EAST OF SCHMIDT ROAD	YES	80	1				1
I-55	ST28	WEIGH STATION	YES	80	1				1
I-55	ST29	WINDHAM PARKWAY	YES	80	1				1
I-55	ST30	WEBER ROAD	YES	80	1				1
I-55	ST30A	WEBER ROAD	YES	80	1				1
I-55	ST31	BETWEEN 135TH AND WEBER RD.	YES	80	1				1
I-55	ST32	IL126	YES	80	1				1
I-55	ST32A	IL126	YES	80	1				1
I-55	ST34	LOCKPORT ROAD	YES	80	1				1
I-55	ST35	RENWICK ROAD	YES	80	1				1
I-55	ST35A	US30 (EJ&E RR)	YES	80	1				1
I-55	ST36	US30	YES	80	1				1
I-55 I-55	ST36A ST37	US30 BETWEEN US30 AND CATON FARM RD.	YES YES	80 80	1				1
I-55	ST37A	CATON FARM ROAD	YES	80	1				1
I-55	ST38	SOUTH OF CATON FARM ROAD	YES	80	1				1
I-55	ST39	NORTH OF BLACK ROAD	YES	80	1				1
I-55	ST40	NORTH OF JEFFERSON STREET	YES	80	1				1
I-55	ST40A	JEFFERSON STREET	YES	80	1				1
I-55	ST42	SEIL ROAD	YES	80	1				1
I-55	ST43	NORTH EAST QUAD., I-80 INTERCHANGE	YES	80	1				1
I-55	ST43A	SOUTH EAST QUAD., I-80 INTERCHANGE	YES	80	1				1
I-55	ST44	MAINT YARD	YES	80	1				1
I-55	ST45	US6	YES	80	1				1
I-55	ST46	SOUTH OF US6	YES	80	1				1
I-55	ST47	NORTH OF DES PLAINES RIVER	NO	50				1	1
I-55	ST47A	BRIDGE SECURITY DES PLAINES RIVER, NORTH PIER	NO				1		1
I-55	ST47B	BRIDGE SECURITY DES PLAINES RIVER, NORTH PIER	NO				1		1
I-55	ST48	SOUTH OF DES PLAINES RIVER	NO	50				1	1
I-55	ST51	RIVER ROAD	NO	50				1	1
I-55	ST52	LORENZO ROAD	NO	50				1	1
I-80	IE14	HARLEM AVE	NO	50				1	1
I-80	IE15	W/O 80TH AVE	NO	50				1	1
I-80	IE17	W/O US45	NO	50				1	1
I-80	IE18	104TH AVE	YES	50		1		_	1
I-80	IE20	116TH (ACROSS FROM WT. STA.)	NO	50				1	1
I-80	IE21	187TH ST.	NO	50				1	1
I-80	IE22	PARKER RD.	YES	50		1		1	1
I-80	IE23	E/O I-355	NO	50				1	1
I-80	IE23A	W/O I-355 (MICHAEL LN)	NO VEC	50		1		1	1
I-80	IE24	FRANCIS RD.	YES	50		1			1

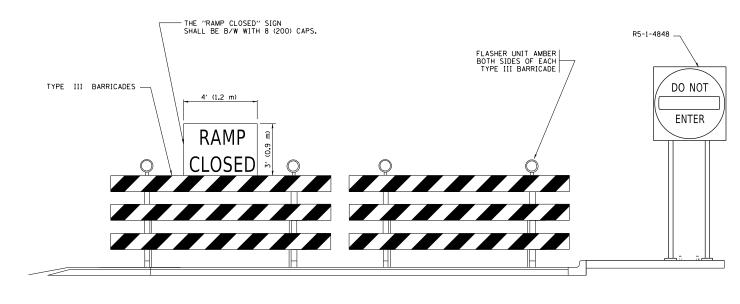
LOCATION MAP INDEX AND SCHEDULE OF QUANTITIES SHEET OF SHEETS STA.

TO STA.

COUNTY TOTAL SHEET NO.
WILL 8 5 SECTION COUNTY VAR 2019-139-I CONTRACT NO. 62K13

STATE OF	ILLINOIS
DEPARTMENT OF	TRANSPORTATION





**DETAIL FOR REQUIRED BARRICADES & SIGNS** 

### RAMP CLOSURE ADVANCE INFORMATION SIGN

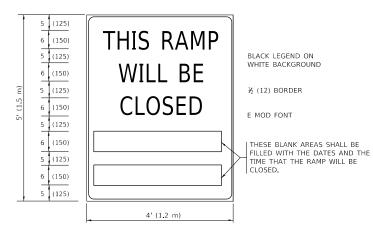


RAMP CLOSURE ADVANCE WARNING SIGN

10' (3 m)

BLACK LEGEND ON ORANGE
BACKGROUND MOUNTED
DIAGONALLY
E MOD FONT

1 (25) BORDER
THESE SIGNS ARE REQUIRED ON ALL THE EXIT
GUIDE SIGNS FOR EXIT RAMPS THAT WILL BE
CLOSED FOR MORE THAN FOUR (4) CONSECUTIVE DAYS.



THESE SIGNS ARE REQUIRED ON BOTH SIDES OF THE RAMP, MINIMUM OF 1 WEEK IN ADVANCE OF THE CLOSURE.

THESE SIGNS SHALL BE FABRICATED AND PAID FOR ACCORDING TO THE TEMPORARY INFORMATION SIGNING SPECIAL PROVISION

### GENERAL NOTES:

- OCONES MAY BE SUBSTITUTED FOR DRUMS OR TYPE II
  BARRICADES DURING DAY OPERATIONS. CONES SHALL BE
  A MINIMUM OF 28 (700) HIGH.
- (2) VERTICAL BARRICADES SHALL NOT BE USED FOR RAMP CLOSURES.
- 3 A FLAGGER SHALL BE POSITIONED AT EACH CLOSED RAMP THAT IS OPEN TO CONSTRUCTION VEHICLES, PRECEEDED BY A W20-7 FLAGGER WARNING SIGN.
- 4 ALL ROUTE MARKERS AND TRAILBLAZER ASSEMBLIES WHICH DIRECT MOTORISTS TO A CLOSED ENTRANCE RAMP SHALL BE COVERED WHEN THE RAMP IS CLOSED FOR MORE THAN FOUR (4) DAYS.

SHEET 1

(3) THE SIGNING AND BARRICADING WHICH IS REQUIRED BY THIS DETAIL SHALL BE INCLUDED IN THE COST OF TRAFFIC CONTROL AND PROTECTION (EXPRESSWAYS).

SCALE: NONE

- 6 AUTHORIZATION FROM THE DISTRICT'S BUREAU OF TRAFFIC IS REQUIRED FOR ALL RAMP CLOSURES.
- THE RAMP CLOSURE ADVANCE INFORMATION SIGNS SHALL BE ERECTED IF THE CLOSURE TIME EXCEEDS TWENTY-FOUR (24) HOURS, ADDITIONAL ADVANCE WARNING SIGNS ON EXIT GUIDE SIGNING WILL BE REQUIRED FOR EXIT RAMP CLOSURES THAT EXCEED FOUR (4) DAYS IN LENGTH
- (8) ROAD CONSTRUCTION AHEAD SIGNS MAY BE OMITTED WHEN THIS DETAIL IS USED IN CONJUNCTION WITH OTHER TRAFFIC CONTROL THAT ALREADY INCLUDES A ROAD CONSTRUCTION AHEAD SIGN.
- ② ARTERIAL ROAD CONSTRUCTION AHEAD SIGNS SHALL BE INSTALLED ON THE LEFT SIDE OF TRAFFIC IF THE MEDIAN IS MORE THAN 10 FT WIDE.

ALL DIMENSIONS ARE IN INCHES (MILLIMETERS)
UNLESS OTHERWISE SHOWN.

USER NAME = kobylkaka	DESIGNED -	D.W.S.	REVISED	-	S.P.B01-07
	DRAWN -		REVISED	-	S.P.B12-09
PLOT SCALE = 100.0000 / in.	CHECKED -		REVISED	-	M.D06-13
DLOT DATE 0/16/2010	DATE	02.02	DEVICED		M D 01 19

STATE OF ILLINOIS
DEPARTMENT OF TRANSPORTATION

ENTRANCE_AND_EXIT_RAMP CLOSURE_DETAILS				F.A. RTE	SECTION		COUNTY	TOTAL SHEETS	SHEET NO.	
					2019-139-I		WILL	8	6	
					TC-08		CONTRACT	NO.	62K13	
1	OF 1	SHEETS	STA	TO STA		ILLINOIS I	EED AL	D DDOJECT		

