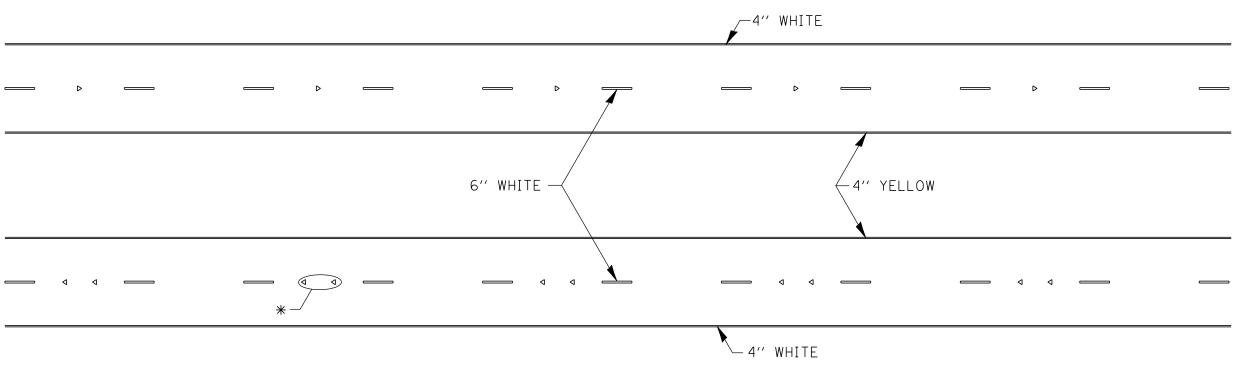
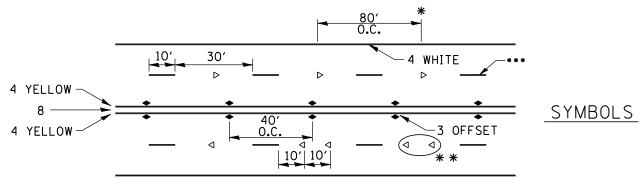
TYPICAL PAVEMENT MARKINGS



* SEE HIGHWAY STANDARD 781001 FOR SPACING DETAILS. USE DOUBLE MARKERS WHEN ADT ≥ 25,000.

MULTI-LANE / DIVIDED

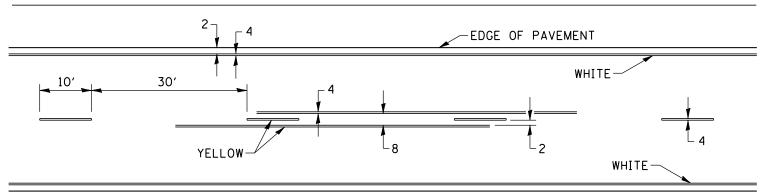


- REDUCE TO 40' O.C. ON CURVES WHERE ADVISORY SPEEDS ARE 10 MPH LOWER THAN POSTED SPEEDS.
- ** USE DOUBLE MARKERS WHEN ADT > 25,000
- ••• CENTERLINE SKIP DASH PAVEMENT MARKING SPEED LIMIT LESS THAN 40 MPH USE 4" LINE SPEED LIMIT 40 MPH AND OVER USE 6" LINE

MULTI-LANE / UNDIVIDED & ONE WAY

(FOR MULTI-LANE UNDIVIDED HIGHWAYS USE THIS DETAIL NOT HIGHWAY STANDARD 781001)

TYPICAL PAVEMENT MARKING FOR TWO LANE SECTION - NO PASSING ZONES



TYPICAL PAVEMENT MARKINGS SHEET 3 OF 3

FILE NAME =	USER NAME = brianf	DESIGNED -	REVISED - 3-5-12					F.A.P.	SECTION	COUNTY TOTAL SHEE
s:\jo1\63006399\6346\029\m:cros\cadd	sheets\D264E76-sht-districtdetails.dgn	DRAWN -	REVISED -	STATE OF ILLINOIS	REGION 2 / DISTRICT 2 STANDARD			5	(19-VB-1)D	STEPHENSON 73 64
	PLOT SCALE = 2.0000 ' / IN.	CHECKED -	REVISED -	DEPARTMENT OF TRANSPORTATION						CONTRACT NO. 64E76
	PLOT DATE = 8/6/2012 DATE - REVISED -		· ·	SCALE:	SHEET NO. OF SHEETS	STA. TO STA.	FED. ROAD O	DIST. NO. ILLINOIS F	FD. AID PROJECT	