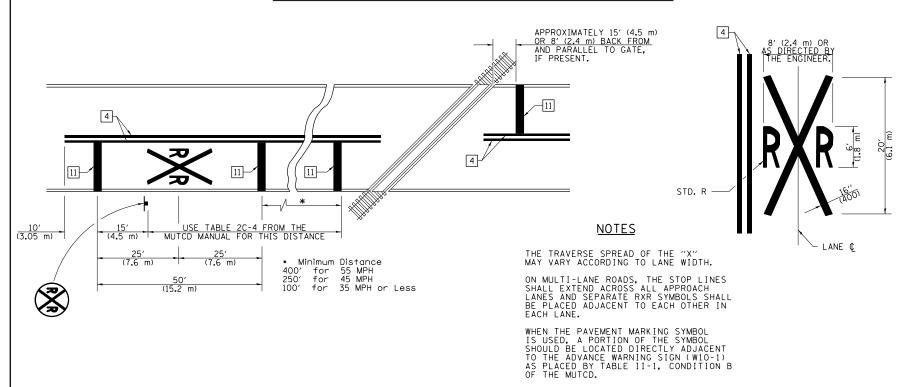
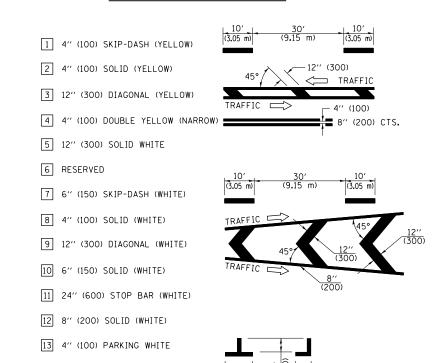
## PAVEMENT MARKINGS AT RAILROAD-HIGHWAY GRADE CROSSING

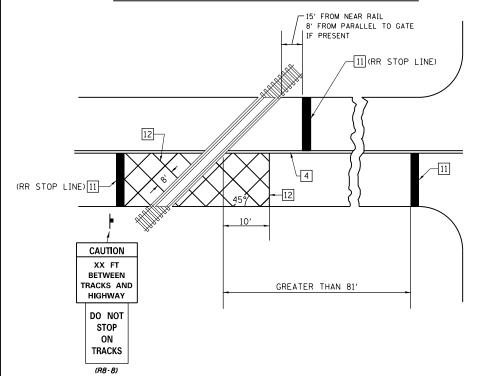


SUPPLEMENTAL PAVEMENT MARKING TREATMENT FOR RAILROAD-HIGHWAY GRADE CROSSING

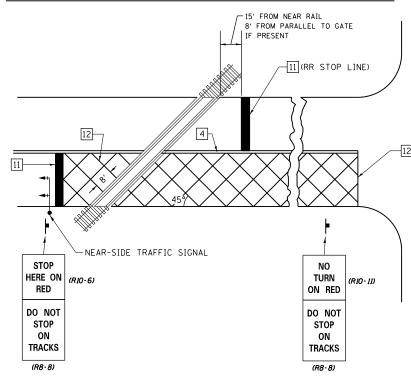
# PAVEMENT MARKING LEGEND



#### RAILROAD CROSSING WITH INTERCONNECT ONLY



#### RAILROAD CROSSING WITH INTERCONNECT AND PRE-SIGNALS



### **GENERAL NOTES**

- SUPPLEMENTAL PAVEMENT MARKINGS TO BE INSTALLED ONLY ON APPROACHES TO INTERSECTIONS CONTROLLED BY TRAFFIC SIGNALS WHICH ARE INTERCONNECTED WITH THE RAILROAD WARNING SIGNALS.
- 2. EXTEND PAVEMENT MARKINGS TO THE INTERSECTION ONLY WHERE NEAR-SIDE TRAFFIC SIGNALS ARE USED.

NOT TO SCALE

Note: All dimensions are in INCHES (millimeters) unless otherwise shown.

	DIS						DISTRICT 7 DETAIL NO. 78000001					
FILE NAME =	USER NAME = steffenmk	DESIGNED -	REVISED -		PAVEMENT M	ARKING AND RAISED REFLE	CTIVE PAVEMENT MARKERS	F.A.S.	SECTION	COUNTY	TOTAL	AL SHEET
c:\pw_work\pwidot\steffenmk\dms52730\D7	74246-sht-details.dgn	DRAWN -	REVISED -	STATE OF ILLINOIS	171021112111 111		1806	(2,2Z)RS-2, (2N)	LAWRENCE	82	54	
	PLOT SCALE = 100.0000 ' / in.	CHECKED -	REVISED -	DEPARTMENT OF TRANSPORTATION	(RURAL & URBAN APPLICATIONS)			CONTRAC	T NO.	74246		
	PLOT DATE = 8/13/2014	DATE -	REVISED -	9	SCALE: N/A	SHEET NO. 4 OF 4 SHEETS ST	A. TO STA.		ILLINOIS FED. A			