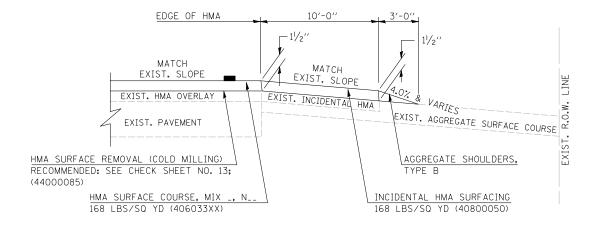
FILE NAME

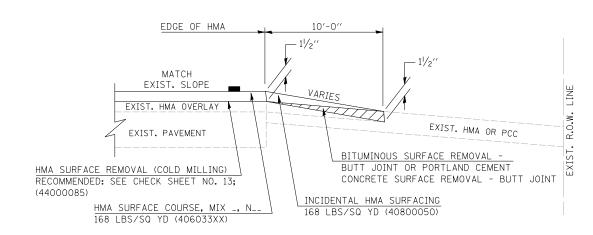
s:\\_jo1\6300-

## PROJECTS WITHOUT RECONSTRUCTION

## S.M.A.R.T. IMPROVEMENTS (POLICY RESURFACING; BDE 53-4.03; $1\frac{1}{2}$ ")

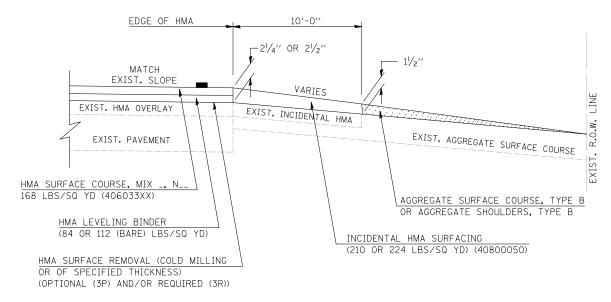


EXISTING AGGREGATE ENTRANCE

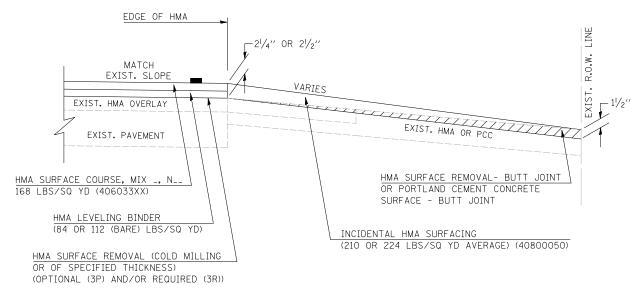


EXISTING HMA OR PCC ENTRANCE

## "3P" OR "3R" IMPROVEMENTS (POLICY RESURFACING; BDE 53-4.02; $2\frac{1}{4}$ " OR $2\frac{1}{2}$ " ON BARE CONCRETE)



EXISTING AGGREGATE ENTRANCE



EXISTING HMA OR PCC ENTRANCE

PRIVATE AND COMMERCIAL ENTRANCES

(NONCOMMERCIAL AND COMMERCIAL RURAL)

SHEET NO. 1 OF 2 SHEETS STA.

SCALE: NA

Note: All dimensions are in INCHES (millimeters) unless otherwise shown.

DIS	STRICT 5 DETAIL	. NO. 40	B000!	50C
 F.A.P. RTE.	SECTION	COUNTY	TOTAL SHEETS	SHEET NO.
326	(137BR)BR	CHAMPAIGN	75	61

FED. ROAD DIST. NO. ILLINOIS FED. AID PROJECT

CONTRACT NO.

=	USER NAME = saran	DESIGNED -	REVISED	-	12/08/06 TJB	i
16399\6346\021\micros\Temp\[	District Details\2007 DGN Format New Sheet S	z <b>@RNØ80</b> 0050c.dgn	REVISED	-	09/21/07 KAG	i
	PLOT SCALE = 40.0000 '/ IN.	CHECKED -	REVISED	-	05/02/08 KJT	ĺ
	PLOT DATE - 10/21/2009	DATE -	DEVICED			i .