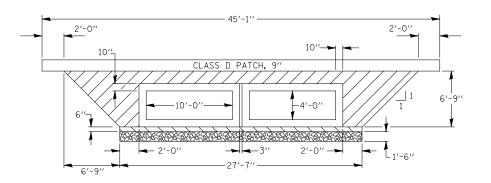
POROUS GRANULAR EMBANKMENT DETAIL S.N. 092-2042 STA. 1304+66.00



PAY LIMITS OF POROUS GRANULAR EMBANKMENT - CA 6 = 123.5 CU. YD.

POROUS GRANULAR MATERIAL - CA 7 (INCLUDED IN PAY ITEM FOR BOX CULVERT)

STONE RIPRAP, CLASS A1

FILE NAME =

* POROUS GRANULAR EMBANKMENT SHALL EXTEND 5'-O"
OUTSIDE OF THE EDGE OF SAFETY SHOULDER.

30'-0" (PAY LIMITS)** 30'-0" (PAY LIMITS)** MILLING AND RESURFACING DETAIL TOP OF EXISTING PAVEMENT 1 1/2" CLASS D PATCH, 9" EXISTING HMA OVERLAYS, 6 1/2" ______ EXISTING GRANULAR EMBANKMENT∠ (SPECIAL), 4" TO 10" POROUS GRANULAR EMANKMENT (13") EXISTING P.C.C. PAVEMENT, 8" HOT-MIX ASPHAST SURFACE REMOVAL, 1 1/2" HOT-MIX ASPHALT SURFACE COURSE, MIX "C", N50 (168 LBS/CU YD) * PLAN NOTE: THE TOP 1 1/2" OF THE CLASS D PATCH SHALL CONSIST OF HMA SURFACE MIX IN ACCORDANCE WITH THE MIXTURE REQUIREMENTS OF G.N.-406H. ** PLAN NOTE: THE PAVEMENT LIMITS OF HMA SURFACE REMOVAL AS INDICATED IN THE DETAIL SHALL BE MILLED AT A VARIABLE DEPTH OF O" TO 1 1/2", BUT SHALL BE PAID AS HMA SURFACE REMOVAL, 1 1/2".

REVISED

REVISED

REVISED

REVISED

DESIGNED

CHECKED

DRAWN

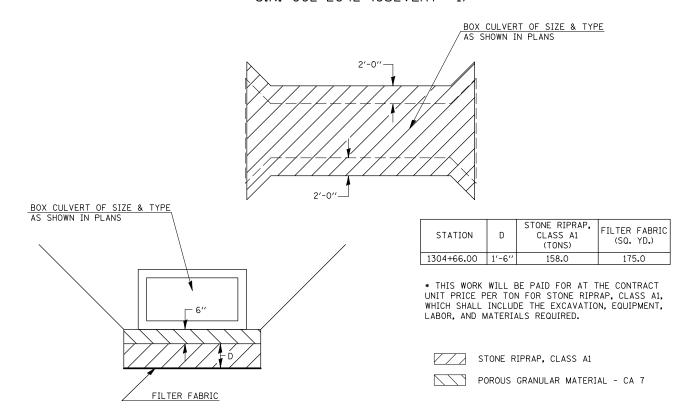
DATE

USER NAME = buckles,jj

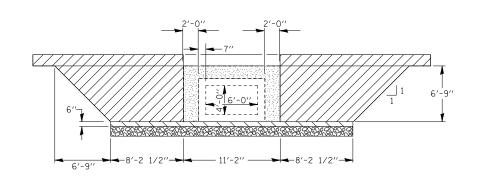
PLOT DATE = 10/21/2009

c:\pw_work\pwidot\bucklesjj\dØ132042\D570594-sht-details.dgn

BOX CULVERT UNDERCUTTING DETAIL S.N. 092-2042 (CULVERT #1)



STRUCTURE EXCAVATION DETAIL



AREA INCLUDED IN REMOVAL OF EXISTING BOX

PAY LIMITS OF STRUCTURE EXCAVATION = 319.0 CU.YD.

STONE RIPRAP, CLASS A1

OTATE OF HIMOIO	DETAILS					F.A.P. RTE.	SECTION	COUNTY	SHEETS	NO.
STATE OF ILLINOIS						697	46BR	Vermilion	31	15
DEPARTMENT OF TRANSPORTATION								CONTRACT	NO. 7	0594
	SCALE:	SHEET NO. 4 OF 6 S	SHEETS S	TA.	TO STA.	ILLINOIS FED. AID PROJECT				