01-15-2021 LETTING ITEM 035

#### INDEX OF SHEETS:

0

0


 $\bigcirc$ 

 $\bigcirc$ 

- 1 COVER SHEET
- 2 GENERAL NOTES
- 3 SUMMARY OF QUANTITIES
- 4-13 LOCATION MAPS
- 14-20 SCHEDULE OF QUANTITIES
  - 21 HERBICIDE DOSAGE CHART

#### **STANDARDS**

70100102	701301–04
701006–05	701311–03
701011–04	701426-09
701101–05	701428-01
701106-02	701901–08



FULL SIZE PLANS HAVE BEEN PREPARED USING STANDARD ENGINEERING SCALES. REDUCED SIZED PLANS WILL NOT CONFORM TO STANDARD SCALES. IN MAKING MEASUREMENTS ON REDUCED PLANS, THE ABOVE SCALES MAY BE USED.

J.U.L.I.E.
JOINT UTILITY LOCATION INFORMATION FOR EXCAVATION
1-800-892-0123
OR 811

PROJECT ENGINEER: MAUREEN ADDIS (309) 671-3454
PROJECT MANAGER: SUSAN DAVIS (309) 671-4485

CATALOG NO. 036129-00D CONTRACT NO. 68G08

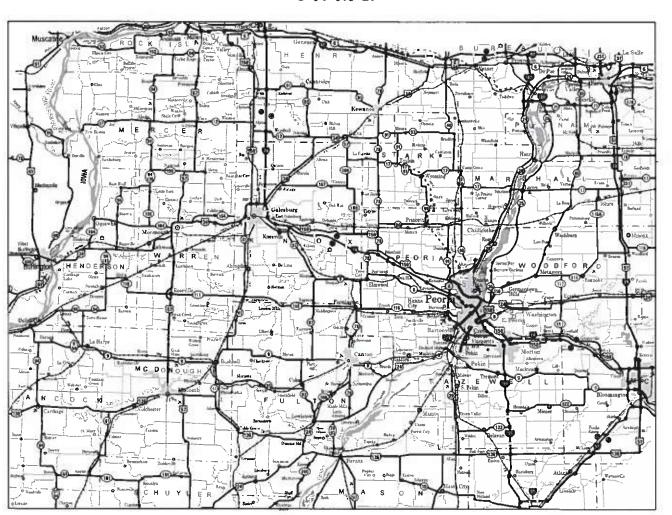
# STATE OF ILLINOIS DEPARTMENT OF TRANSPORTATION

## PROPOSED HIGHWAY PLANS

VARIOUS ROUTE
SECTION D4 WEED SPRAYING 2021

TYPE of IMPROVEMENT: WEED SPRAYING VARIOUS COUNTIES

C-94-015-21




AREA TO BE SPRAYED: 2109.5 ACRES

#### D-94-010-21



IMPROVEMENT DESCRIPTION: THIS PROJECT CONSISTS OF WEED SPRAYING AT VARIOUS LOCATIONS WITHIN DISTRICT 4.



PRINTED BY THE AUTHORITY OF THE STATE OF ILLINOIS

### SCHEDULE OF COMPLETION DATES

START DATE	COUNTY	COMPLETION DATE	COMPLETE DATE/SIGN OFF
APRIL 15, 2021	MCDONOUGH / KNOX	APRIL 24	
APRIL 20, 2021	PEORIA	MAY 3	
MAY 8, 2021	TAZEWELL	MAY 13	
MAY 14, 2021	TIE UP LOOSE ENDS / MISSED SPOTS	MAY 15	

NOTE: DAILY INSPECTIONS BY ROADSIDE MANAGER IN ALL LOCATIONS.

Contact Roadside manager or Operations Field Engineer prior to commencing spray activities in all counties. County spraying must be completed before beginning spraying activities in other counties.

#### **NO SPRAY AREAS**

- I-155 MM 22-29 NB & SB
- I-135 MM 25-29 NB & 3B
  I-155 MM 25 Tremont Interchange (Rattlesnake Master Plant)
  US 34 & Henderson Street (Rattlesnake Master Plant)
  I-74 MM 85 WB/EB Perennial Bed and Under High Tension Power Lines
  I-74 MM 62 WB (See Map)
  I-74 MM 58 WB Perennial Bed

- I-74 MM 91-93 Downtown Peoria Planting (with Exceptions Listed in Plans)
   US 34 & Henderson Street NW & SW Interchange (Rattlesnake Master Plant)

#### Notes:

- 1. Areas not accessible by spray rigs will be hand-sprayed with spray gun reaching at least 125 feet.
- 2. Spray rigs shall be equipped with high-flotation tires to access soft infields.
- 3. Non-working equipment shall be repaired immediately with no additional time allotted to the contractor for repairs.
- 4. Spray operators shall keep a copy of contract spray locations in the rig at all times.
- 5. Wind speed must be < 15 mph in order to perform work.
- 6. Temperature must be > 45 in order to perform work.

FOR INFORMATION IN CASE OF A CHEMICAL EMERGENCY CALL:

DOW AGRO AT 1-800-263-1196

USER NAME = everscl	DESIGNED -	REVISED -
	DRAWN -	REVISED -
PLOT SCALE = 100.0000 ' / in.	CHECKED -	REVISED -
PLOT DATE = 10/23/2020	DATE -	REVISED -

STATE OF ILLINOIS **DEPARTMENT OF TRANSPORTATION** 

**GENERAL NOTES** VARIOUS 21 2 CONTRACT NO. 68G08 SHEET SHEETS STA. TO STA.

REVISED

REVISED

REVISED

REVISED

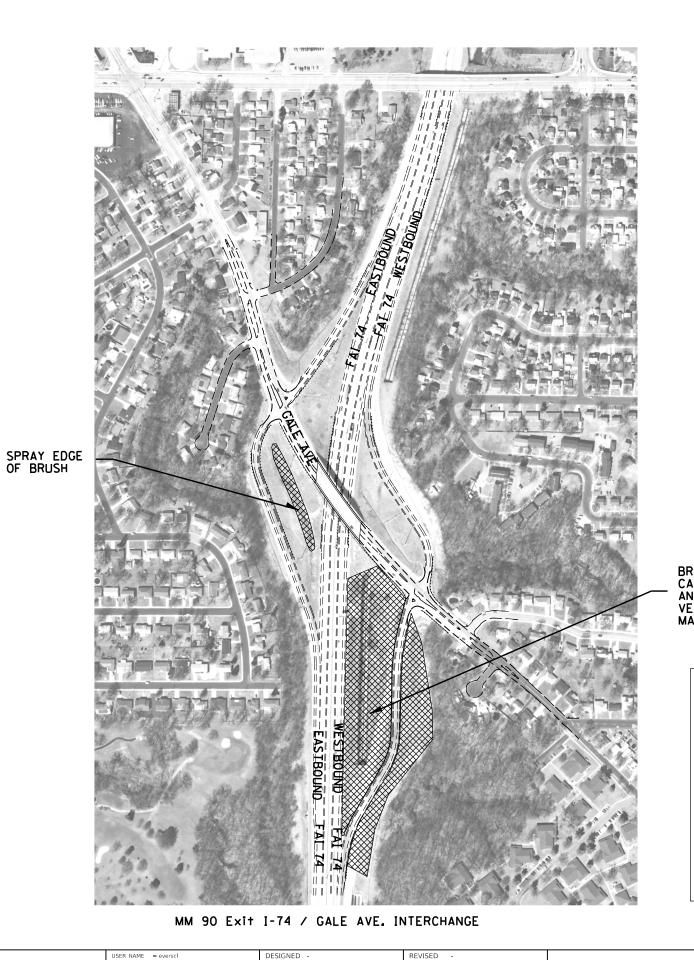
### STATE OF ILLINOIS DEPARTMENT OF TRANSPORTATION

SUMMARY OF QUANTITIES

CONST. CODE

F.A. RTE.	SECTION	COUNTY	TOTAL SHEETS	SHEET NO.
VAR.	D4 WEED SPRAYING 2021	VARIOUS	21	3
		CONTRACT	NO. 68	3G08
	ILLINOIS FED. AI	ID PROJECT		

	10								
CODE			TOTAL	VARIOUS COUNTIES					
NO.	ITEM	UNIT	QUANTITY	07A0					
110 a			QUANTITI	0031					
C 7 1 0 0 1 0 0	MOBILIZATION	L SUM	1	1					
67100100	MODILIZATION	L SUM	1	1					
K0029618	WEED CONTROL, BROADLEAF IN TURF	GALLON	96	96					
<del></del>									
<del>                                     </del>									
<u> </u>									
<del> </del>									
<u> </u>									



TO GERMANTOWN TO PEORIA BRUSH AND TEASEL TO WASHINGTON BRUSH, CANADA THISTLE AND TEASEL VERY STEEP MAY REQUIRE SS• TO E. PEORIA

US 150 / IL 116 INTERCHANGE

#### **LEGEND**

/////// SS = Sp

SS = Spot Spraying

BR = Brush

BS = Blanket Spraying

SS\* = May Require Hand Spray/Back

Pack

TSL = Teasel

THSL = Thistle

CV = Crown Vetch

FL = Fence Line

(++) = Engineer must be present during
spray operations

NS = No Spray

Wet = Area is Seasonally Wet

PR = Prairie - Consult with R.E.

Edges = Spray mowed edge only & consult

with R.E.

Heavy = Heavy Infestation

SRRA = Spoon River Rest Area

STP = Steep Hillside

(\*) = For Information Only

NOTE: Ariel maps are provided as a reference to the surrounding vegetation.

NOT TO SCALE

 STATE OF ILLINOIS
DEPARTMENT OF TRANSPORTATION

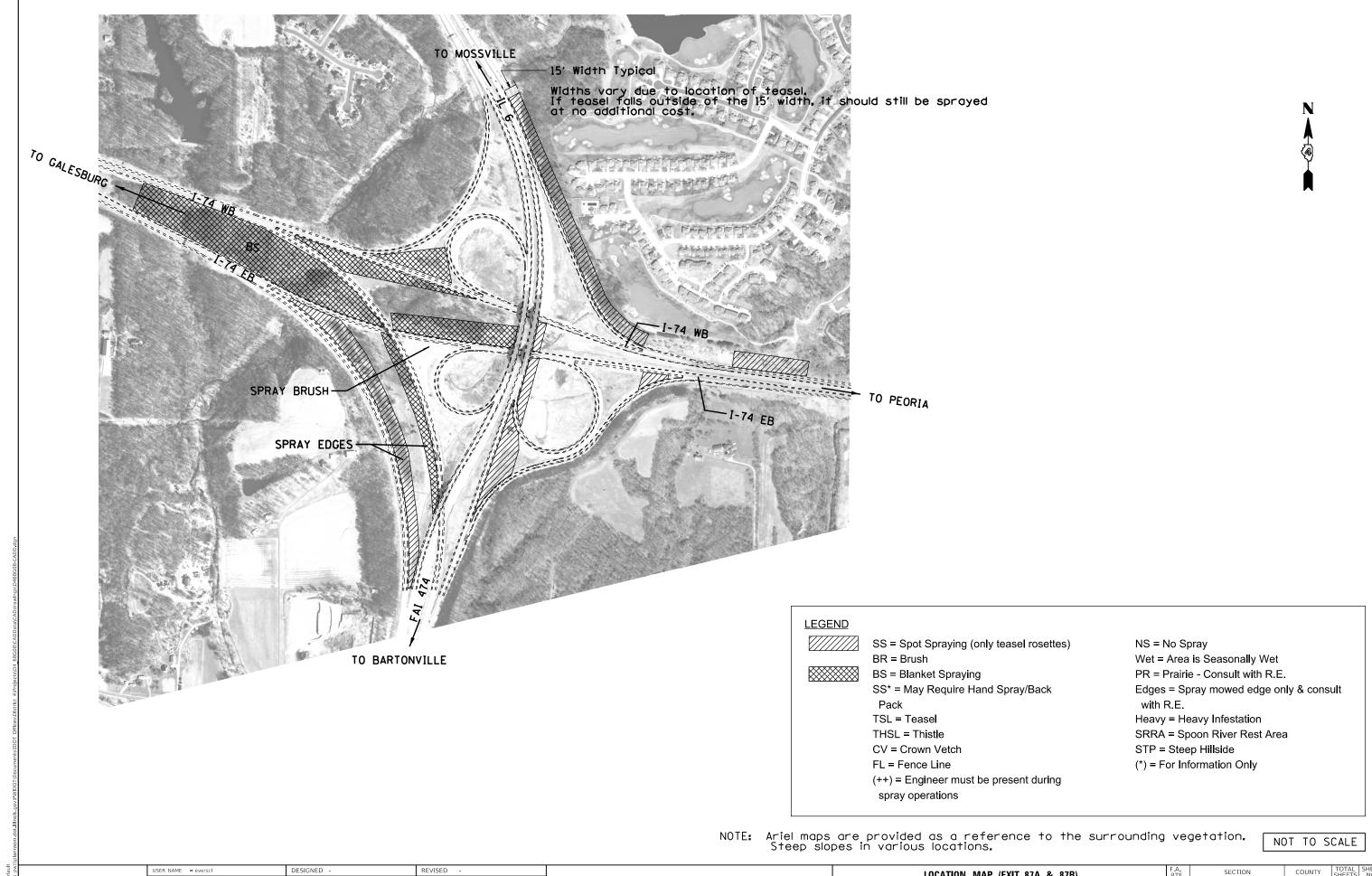
LOCATION MAP

I–74 /GALE AVE. AND US 150 /IL 116 INTERCHANGES

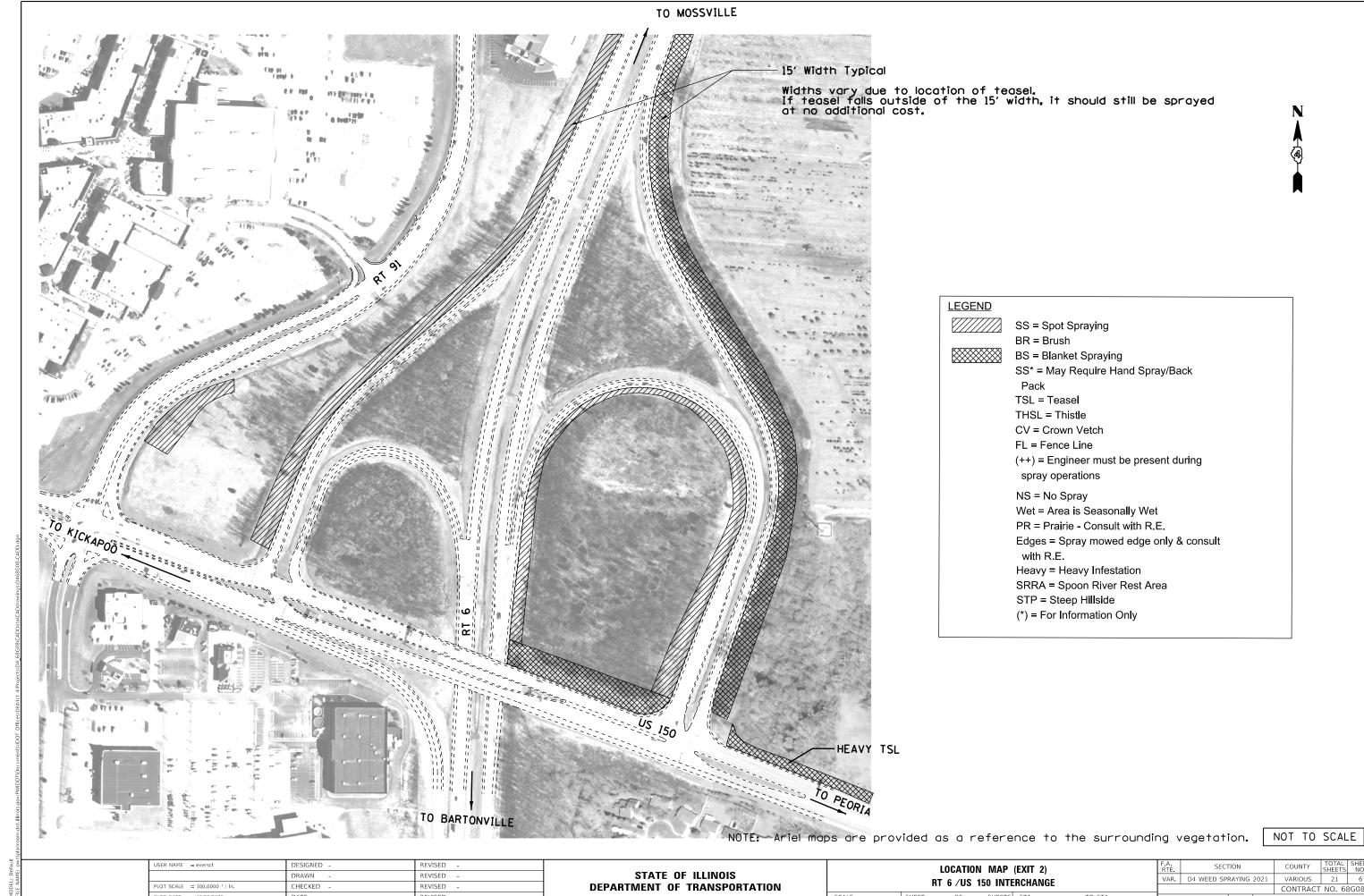
SHEET OF SHEETS STA. TO STA.

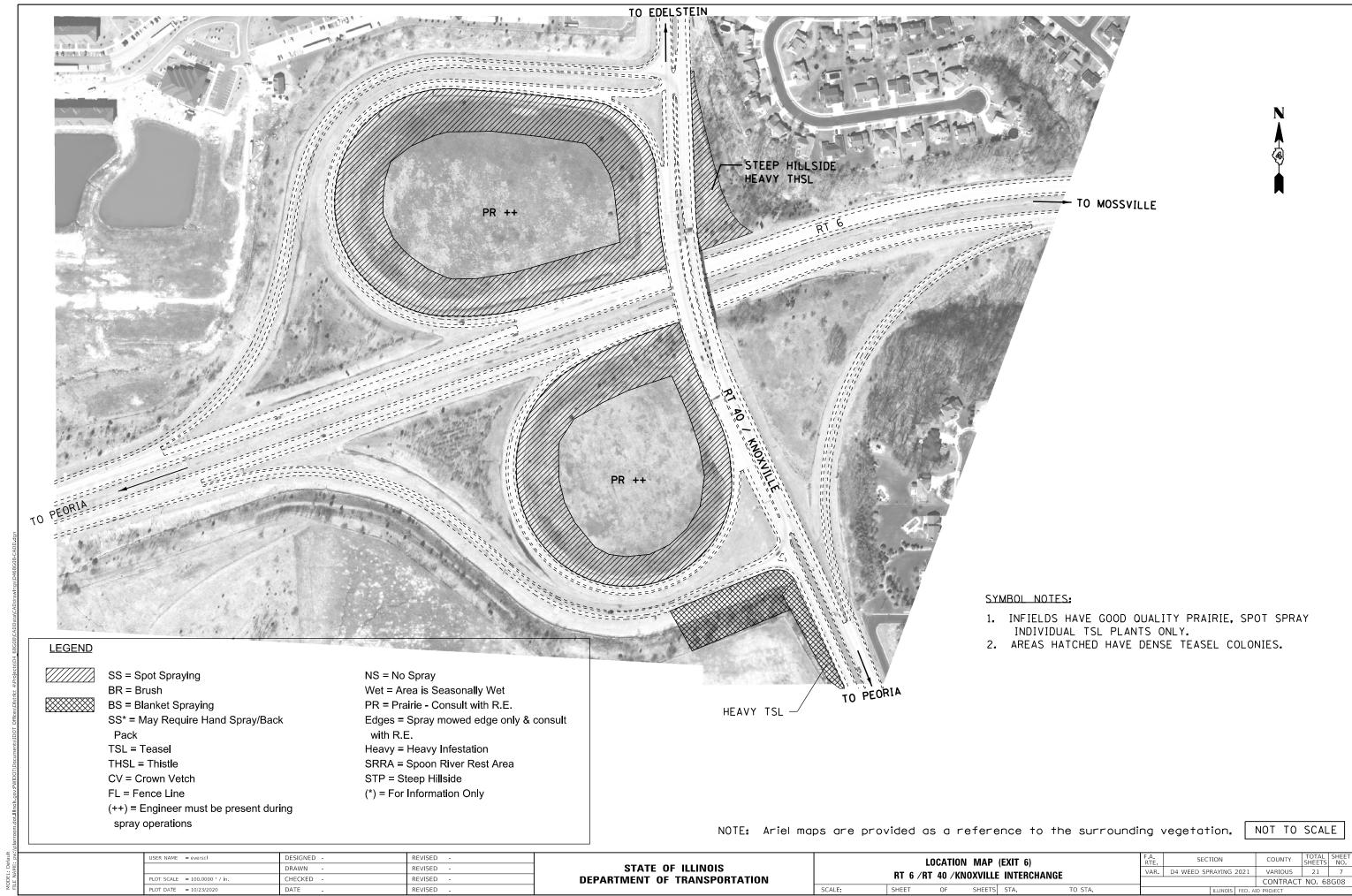
A: SECTION COUNTY SHEETS NO.

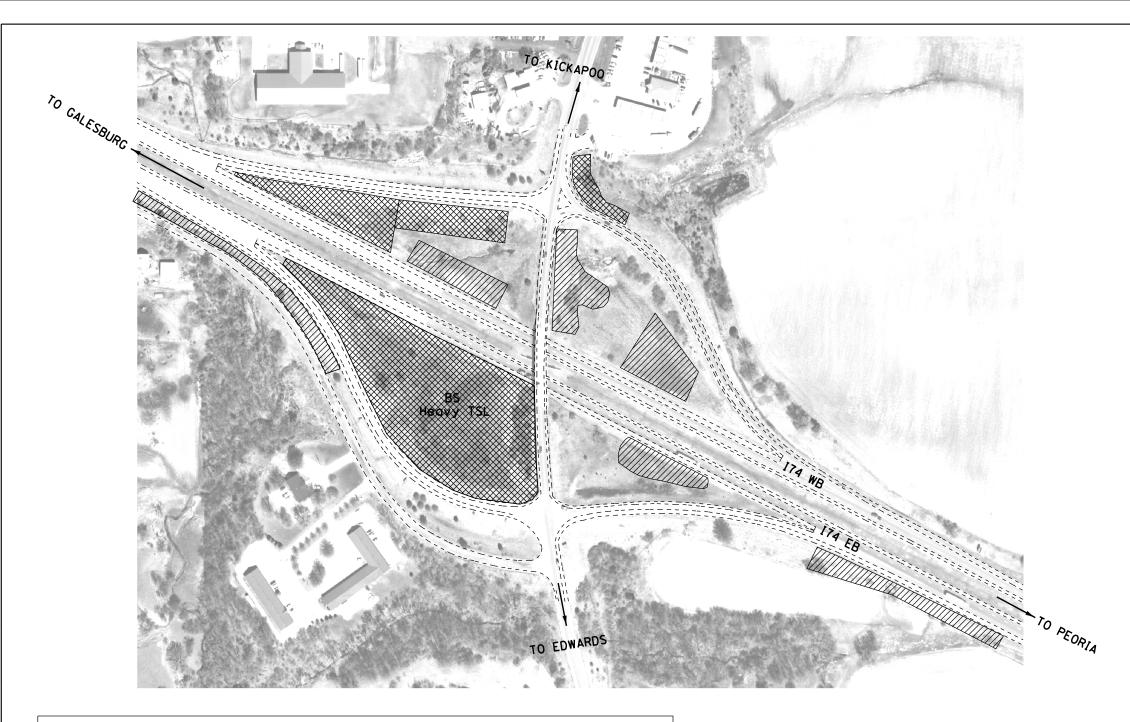
ARR. D4 WEEK SPRAYING 2021 VARIOUS 21 4 CONTRACT NO. 68G08



USER NAME = everscl	DESIGNED -	REVISED -			LOCAT	TION MA	AP (EXIT	87A & 87B)		RTE	SECTION	COUNTY	SHEETS	NO.
	DRAWN -	REVISED -	STATE OF ILLINOIS			4 1474	-	-		VAR.	D4 WEEK SPRAYING 2021	VARIOUS	21	5
PLOT SCALE = 100.0000 ' / in.	CHECKED -	REVISED -	DEPARTMENT OF TRANSPORTATION		I—/	4, <b>⊢</b> 4/4,	IL 6 INI	TERCHANGE				CONTRAC	CT NO. 6	8G08
PLOT DATE = 10/23/2020	DATE -	REVISED -		SCALE:	SHEET	OF	SHEETS	STA.	TO STA.		ILLINOIS FED.	AID PROJECT		







**LEGEND** 

SS = Spot Spraying

BR = Brush

BS = Blanket Spraying

SS\* = May Require Hand Spray/Back

Pack

TSL = Teasel

THSL = Thistle

CV = Crown Vetch

FL = Fence Line

(++) = Engineer must be present during

spray operations

NS = No Spray

Wet = Area is Seasonally Wet

PR = Prairie - Consult with R.E.

Edges = Spray mowed edge only & consult

with R.E.

Heavy = Heavy Infestation

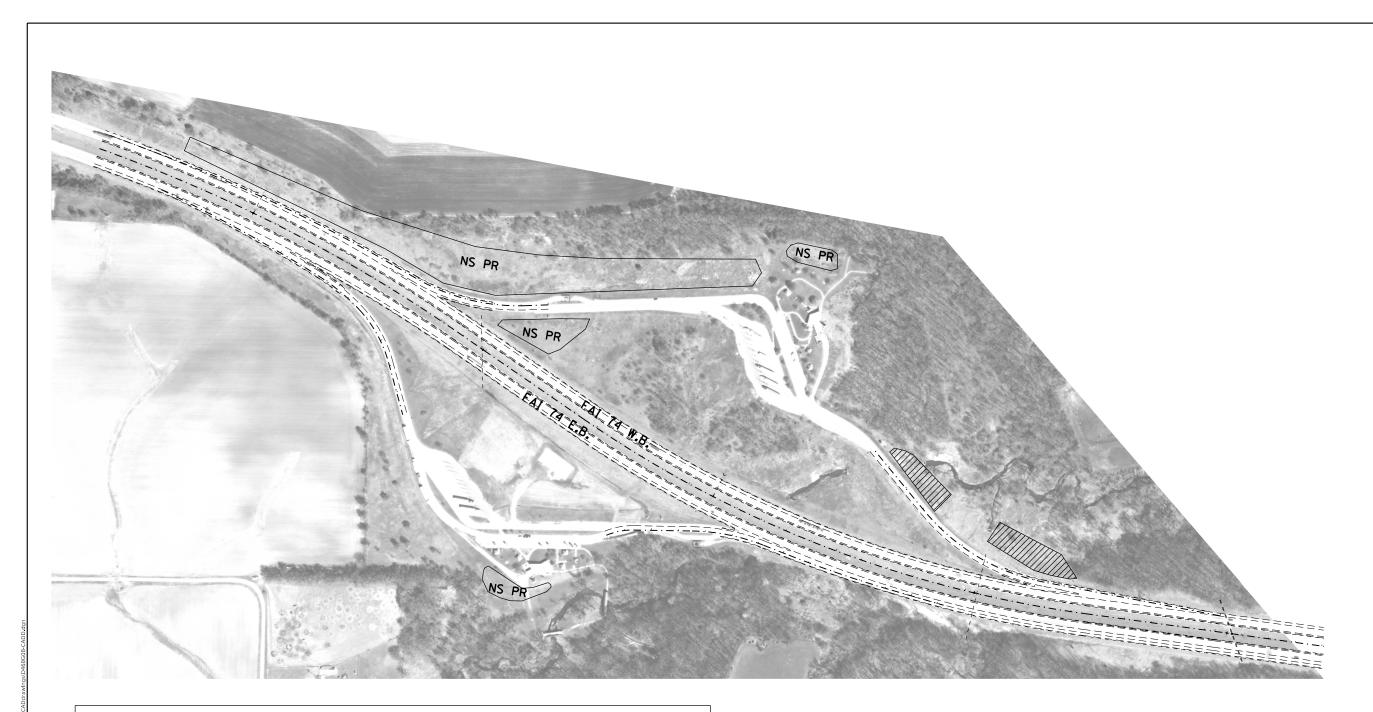
SRRA = Spoon River Rest Area

STP = Steep Hillside

(\*) = For Information Only

NOTE: Ariel maps are provided as a reference to the surrounding vegetation. NOT TO SCALE

JSER NAME = eversol DESIGNED -REVISED **LOCATION MAP (EXIT 82)** STATE OF ILLINOIS
DEPARTMENT OF TRANSPORTATION DRAWN REVISED -VAR. D4 WEED SPRAYING 2021 VARIOUS 21 8 I-74 /KICKAPOO /EDWARDS INTERCHANGE PLOT SCALE = 100,0000 ' / in. CHECKED -REVISED CONTRACT NO. 68G08 PLOT DATE = 10/23/2020 OF SHEETS STA.



**LEGEND** 



SS = Spot Spraying

BR = Brush



BS = Blanket Spraying

SS\* = May Require Hand Spray/Back

Pack

TSL = Teasel

THSL = Thistle

CV = Crown Vetch

FL = Fence Line

(++) = Engineer must be present during

spray operations

NS = No Spray

Wet = Area is Seasonally Wet

PR = Prairie - Consult with R.E.

Edges = Spray mowed edge only & consult

with R.E.

Heavy = Heavy Infestation

SRRA = Spoon River Rest Area


STP = Steep Hillside

(\*) = For Information Only

NOTE: Ariel maps are provided as a reference to the surrounding vegetation. NOT TO SCALE

USER NAME = everscl	DESIGNED -	REVISED -		LOCATION MAP (MM62)						F.A.	SECTION	COUN	Y TOTAL	L SHEET
	DRAWN -	REVISED -	STATE OF ILLINOIS DEPARTMENT OF TRANSPORTATION	LA COCON DIVER DECT ADEA						VAR.	D4 WEEK SPRAYING 20	1 VARIO	JS 21	9
PLOT SCALE = 100.0000 ' / in.	CHECKED -	REVISED -		⊢74 SPOON RIVER REST AREA								CONT	ACT NO.	68G08
PLOT DATE = 10/23/2020	DATE -	REVISED -		SCALE:	SHEET	OF	SHEETS	STA.	TO STA.		ILLINOIS F	D. AID PROJECT		





SS = Spot Spraying

BR = Brush

BS = Blanket Spraying

SS\* = May Require Hand Spray/Back

Pack

TSL = Teasel

THSL = Thistle

CV = Crown Vetch

FL = Fence Line

(++) = Engineer must be present during

spray operations

NS = No Spray

Wet = Area is Seasonally Wet

PR = Prairie - Consult with R.E.

Edges = Spray mowed edge only & consult

with R.E.

Heavy = Heavy Infestation

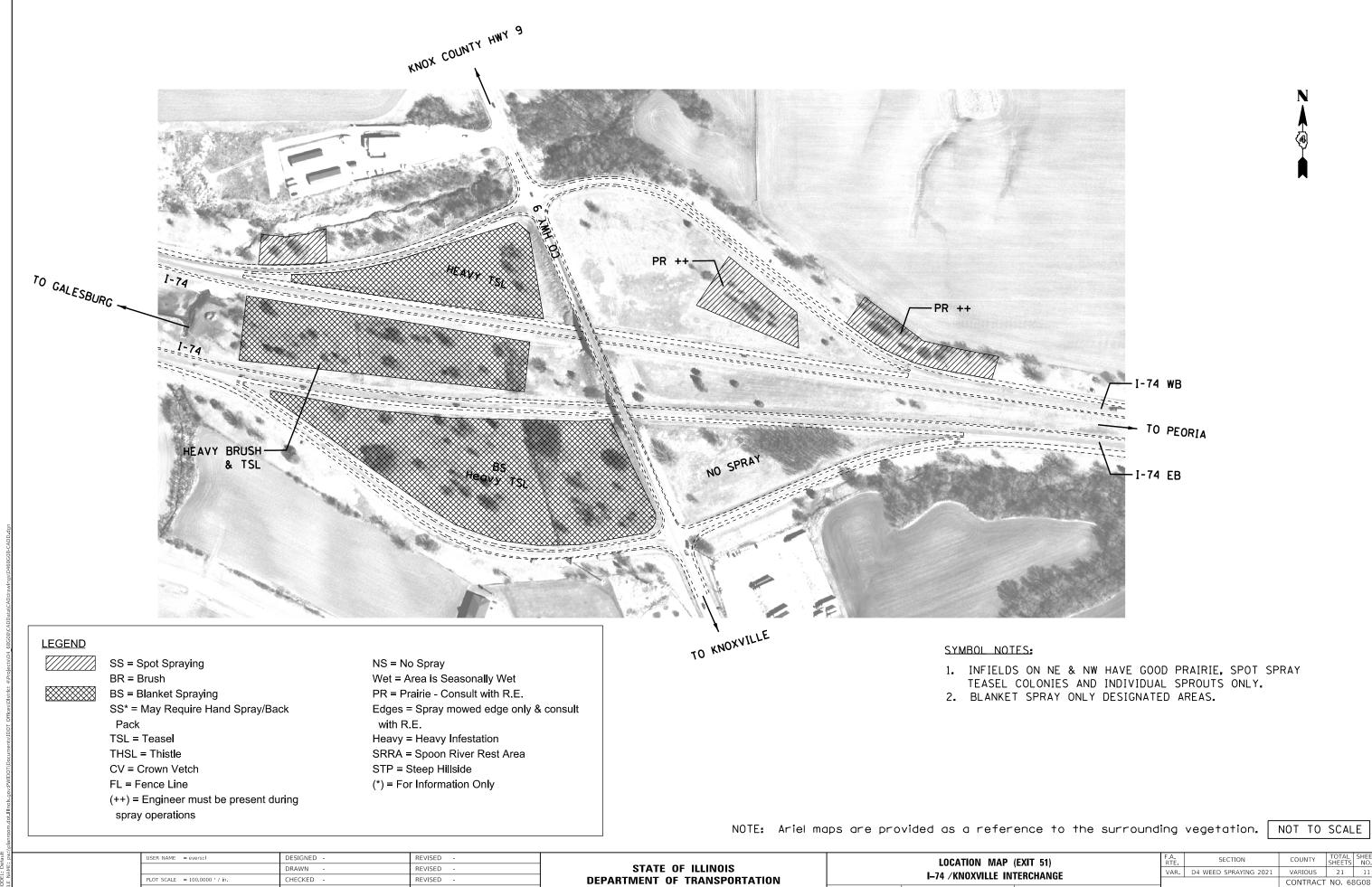
SRRA = Spoon River Rest Area

STP = Steep Hillside

(\*) = For Information Only

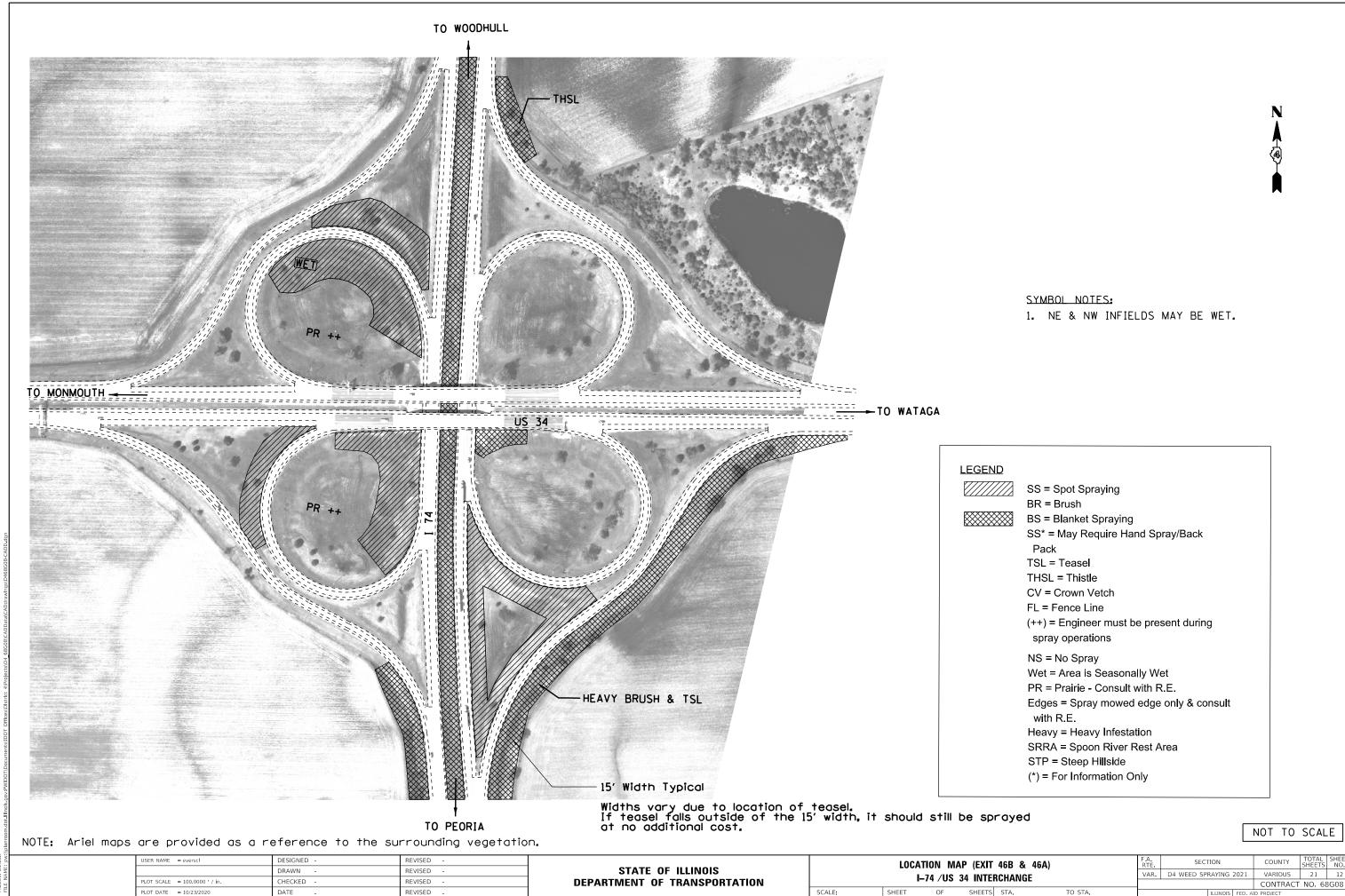
NOTE: Ariel maps are provided as a reference to the surrounding vegetation. NOT TO SCALE

USER NAME = eversol	DESIGNED -	REVISED -		LOCATION MAP (EXIT 54)					F.A. RTE	SECTION	COUNTY	TOTAL SHEETS	SHEE NO.	
	DRAWN -	REVISED -	STATE OF ILLINOIS	I-74 /CO. HWY 97 & US 150 INTERCHANGE					VAR.	D4 WEED SPRAYING 2021	VARIOUS	21	10	
PLOT SCALE = 100.0000 / in.	CHECKED -	REVISED -	DEPARTMENT OF TRANSPORTATION			HVVI 3	/ α υ	130 INTEN	CHANGE			CONTRACT	r NO. 68	8G08
PLOT DATE = 10/23/2020	DATE -	REVISED -		SCALE:	SHEET	OF	SHEE	TS STA.	TO STA.		ILLINOIS FED. A	D PROJECT		

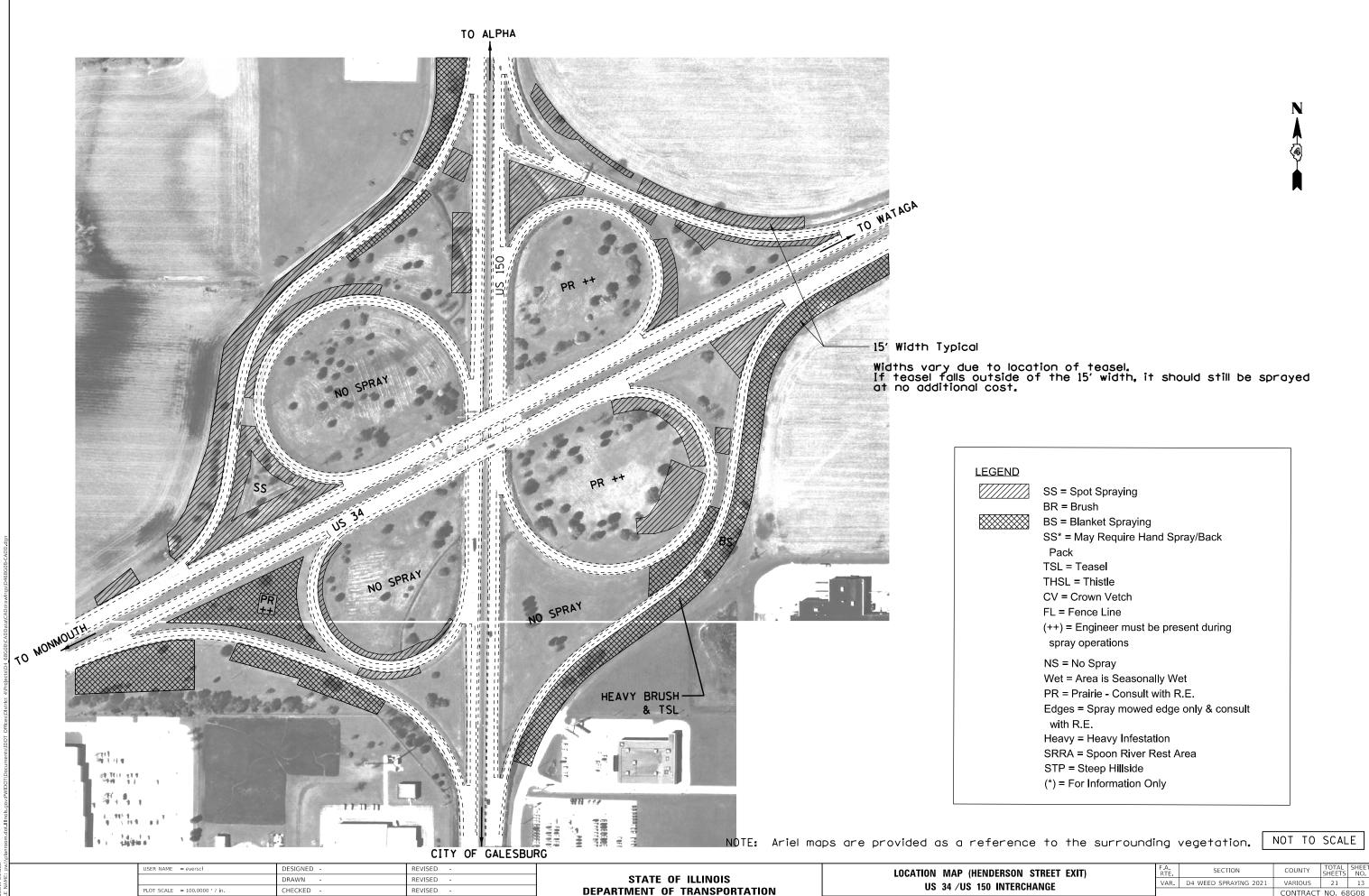


OF SHEETS STA.

TO STA.



MODEL: Default



PLOT DATE = 10/23/2020

CONTRACT NO. 68G08

OF SHEETS STA.

ROUTE	TEAM	Direction		LOCATION	COUNTY	APPROX. MILES	APPROX. ACRES	APPROX.	OUNCES	NOTES
ROUTE	SECTION	Direction		LOCATION	COUNTY	APPROX. MILES	ON-RD. * OFF-RD.	ON-RD. *	OFF-RD.	NOTES
US 336	412	Westbound	RT 336/RT 61	Rt 336/Rt 61 Junction and west to the LaMoine River	McDonough	1.5	20		120	*Rip rap Heavy TSL
US 336	412	Eastbound	RT 336/RT 61	Rt 336/Rt 61 Junction and west to the LaMoine River	McDonough	1.5	20		120	*Rip rap Heavy TSL
US 336	412	Eastbound		Bypass, starting at overpass of E 950 <sup>th</sup> , south to INT of Rt 336/850 <sup>th</sup>	McDonough	5	40		240	*STP, BS
US 336	412	Westbound		Bypass, starting at overpass of E 950 <sup>th</sup> , south to INT of Rt 336/850 <sup>th</sup>	McDonough	5	20		120	*BS
US 24	441	Westbound	WB US 24	Bus. Rtes. 8/24 (interchange and overpass)	TAZEWELL		20		120	SS/BS(Heavy)
BUS. 24/8	441	Southbound	SB BUS. 24	McClugage Rd.	TAZEWELL		20		120	BS
BUS 24/8	441		Washington RD.	School St. to N.Cummnings Ln.	TAZEWELL		40		240	BS
US 24	441	Westbound	WB US 24	Rt. 8 to Grange Rd.	TAZEWELL		10		60	SS, CANADA THSL
US 24	441	Westbound	EB US 24	US 150 to I.C.C. (college drive)	TAZEWELL		20		120	SS, PR
US 24	441	Eastbound	EB US 24	College Dr. to Rt. 8	TAZEWELL		10		60	SS, PR
US 24	441	Eastbound	EB US 24	Rt. 8 to Spring Creek Rd.	TAZEWELL		5		30	SS, PR
US 24	441	Interchange	@ 150 / 116	Interchange US 150 / IL 116 (SEE DETAIL)	TAZEWELL	Brush	40		240	BS, TSL, THSL
I-155	441	Median		MM 10-22; (Median)	TAZEWELL	12	10		60	SS, Median, Δ
I-155	441	Southbound		MM 31.5-31.9 SB	TAZEWELL	0.4	3		18	Heavy TSL before overpass
I-155	441	SW Infields & Ramp		MM 31 Exit (Birchwood St)	TAZEWELL		20		120	SS, PR, Heavy TSL
I-155	441	Southbound		MM 30.9 SB	TAZEWELL		1		6	SS
I-155	441	Southbound		Exit 30 Queenwood (NW infield & ramp)	TAZEWELL		5		30	SS
I-155	441	Southbound		MM 29 Main St Entrance ramp SB infield	TAZEWELL		2		12	SS
I-155	441	Infields		MM 28 Exit (Broadway Rd. NW & SW Infields)	TAZEWELL		5		30	SS
I-155	441	Southbound		NO SPRAY (MM 27.9 to MM 25.1)						NS
I-155	I-155 441 Infields MM 25 Exit (NW & SW Infield & Ramps to IL 9)		TAZEWELL		5		30	SS		
				SUB-TOTAL					1896	

#### Symbol Notes

Areas of SS (spot spray). Spot spray teasel colonies and individual sprouts only. Absolutely NO blanket spray \*US 336 contact field engineer or Operations supervisor prior to beginning spray activities

#### <u>LEGEND</u>



SS = Spot Spraying

BR = Brush



BS = Blanket Spraying

SS\* = May Require Hand Spray/Back

Pack

TSL = Teasel THSL = Thistle

CV = Crown Vetch

FL = Fence Line

(++) = Engineer must be present during

spray operations

NS = No Spray

Wet = Area is Seasonally Wet PR = Prairie - Consult with R.E.

Edges = Spray mowed edge only & consult

with R.E.

Heavy = Heavy Infestation

SRRA = Spoon River Rest Area

STP = Steep Hillside (\*) = For Information Only

REVISED

REVISED

CHECKED -

DATE

PLOT SCALE = 100.0000 / in.

PLOT DATE = 10/23/2020

STATE OF ILLINOIS
DEPARTMENT OF TRANSPORTATION

 SCHEDULE OF QUANTITIES
 F.A. RTE.
 SECTION
 COUNTY
 TOTAL SHEETS NO.

 VAR.
 D4 WEED SPRAYING 2021
 VARIOUS
 21
 14

 CONTRACT NO. 6808

ROUTE	TEAM	DIRECTION		LOCATION	COLINITY	ADDDOV MILEC	APPROX	. ACRES	APPROX.	OUNCES	NOTEC
ROUTE	SECTION	DIRECTION		LOCATION	COUNTY	APPROX. MILES	ON-RD. *	OFF-RD.	ON-RD. *	OFF-RD.	NOTES
I-155	441	SB Infields/Ramps	DO NOT BLANKET SPRAY MM 22 Exit(Townline Rd NW & SW Infields & Ramps TAZEWELL 15			90	SS, PR, Heavy TSL				
I-155	441	Southbound		MM 20-19 SB	TAZEWELL	1		3		18	STP, SS
I-155	441	Southbound		MM 19.5 SB ( Mackinaw River)	TAZEWELL			10		60	BR, SS
I-155	441	Infields/Ramps		Hopedale Exit 19 (NW & SW Infields & Ramps)	TAZEWELL			15		90	SS, PR
I-155	441	Southbound		MM 18.5 SB	TAZEWELL			0.5		3	SS
I-155	441	Southbound		MM 17	TAZEWELL			1		6	STP, PR, SS
I-155	441	Southbound		MM 17.2 SB	TAZEWELL			2		12	SS
I-155	441	Infields/Ramps		MM 15 Exit (Delavan NW & SW Infields & Ramps)	TAZEWELL			10		60	SS
I-155	441	Infields		At Exit 10 (US HWY 136 ALL 4 infields)	TAZEWELL			9		54	SS
I-155	441	Northbound		MM 10.1 NB Ramp sides	TAZEWELL			3		18	SS, FL
I-155	441	NB/ Infields		Exit 15 (Delavan SE & NE Infields/Ramps	TAZEWELL			5		30	
I-155	441	Northbound		MM 18-19 NB (Edges and Fence)	TAZEWELL	1		10		60	SS, FL
I-155	441	NB/ Infields		Hopedale Exit 19 (SE/NE Infields/ramps)	TAZEWELL			20		120	PR, SS
I-155	441	Northbound		MM 19.1-20 NB (Fenceline)	TAZEWELL	1		15		90	SS
I-155	441	Northbound		MM 20-22 NB	TAZEWELL	2		1		6	SS, FL
I-155	441	NB/ Infields		Exit 22 Townline Rd (SE/NE Infields/Ramps)	TAZEWELL			15		90	Heavy TSL
I-155	441	Northbound MM 22-25 NB TAZEWELL 3				NS (Prairie)					
I-155	441	441 Infields/Ramp Exit 25 (SE/NE Infields/Ramps to IL 9) TAZEWELL 1			6	SS					
	SUB-TOTAL								813		

Symbol Notes
Δ No spray MM 22-29 (Median)

<u>LEGEND</u>

SS = Spot Spraying

BR = Brush

BS = Blanket Spraying

SS\* = May Require Hand Spray/Back

Pack

TSL = Teasel

THSL = Thistle
CV = Crown Vetch

FL = Fence Line

(++) = Engineer must be present during spray operations NS = No Spray

Wet = Area is Seasonally Wet PR = Prairie - Consult with R.E.

Edges = Spray mowed edge only & consult

with R.E.

Heavy = Heavy Infestation

SRRA = Spoon River Rest Area

STP = Steep Hillside (\*) = For Information Only

STATE OF ILLINOIS
DEPARTMENT OF TRANSPORTATION

ROUTE	TEAM	DIRECTION		LOCATION	COLINITY	APPROX. MILES	APPROX	. ACRES	APPROX.	OUNCES	NOTES
ROUTE	SECTION	DIRECTION		LOCATION	COUNTY	APPROX. MILES	ON-RD. *	OFF-RD.	ON-RD. *	OFF-RD.	NOTES
I-155	441	NB/ Infields	I-155	Exit 28 Broadway Rd (SE/NE Infields/Ramps)	TAZEWELL			5		30	SS
I-155	441	Infields/Exit	I-155	Exit 29 (Main St. Exit Ramp & Infield)	TAZEWELL			10		60	STP, BS
I-155	441	Infield/Ramp	I-155	MM 30 Entrance Ramp (Queenwood Infield & Ramp)	TAZEWELL			2		12	SS
I-155	441	Northbound	I-155	MM 30.1-30.9 NB	TAZEWELL	1		10		60	BS
I-155	441	N.E. Infields	I-155	BIRCH WOOD EXIT 31 NE INFIELDS & RAMP	TAZEWELL	1		10		60	BS, SS
VFW Rd	441	East and West B	Veterans Drive	IL 29 to 14th Street	TAZEWELL	2		15		90	BS, THSL &TSL
I-74	441	EastBound	I-74	MM 94 (Underpass) East Peoria (Head down river on ramp to get to Camp St.)	TAZEWELL	Underpasses to Cedar St.		2		12	SS,THSL
I-74	441	EastBound	I-74	MM 94/At Exit 94 (Ramp to Washington St)	TAZEWELL			10		60	SS
I-74	441	EastBound	I-74	MM Exit 94/Entrance ramp to I-74 (Camp St. infield & EB infield)	TAZEWELL	Behind Jersey Walls		3		18	SS
I-74	441	EastBound	I-74	MM 95-96***	TAZEWELL			20		120	BS
I-74	441	Ramp	I-74	IL 8 Exit ex 95/96	TAZEWELL			5		30	SS
I-74	441	EastBound	I-74	MM 96 Exit 96 (Infield)	TAZEWELL	Exit Infield		8		48	Infield Exit
I-74	441	EastBound	I-74	MM 96-96.5	TAZEWELL	0.5		1		6	EDGES, BR
I-74	441	East Bound	I-74	MM 98-97 EB	TAZEWELL	1		5		30	SS
I-74	441	EastBound	I-74	MM 99-100 (Infields) 474 interchange	TAZEWELL			40		240	SS
I-74	441	EastBound	I-74	MM 100-101 North Side N of Ramps	TAZEWELL			20		120	Wet, BS
I-74	441	EastBound	I-74	MM 101 (I-155)	TAZEWELL			1		6	Edges
I-74	441	infields/ramps	I-74	MM 102 Morton (SouthSide)	TAZEWELL	Exit Infield		10		60	Ramps, THSL, BS
I-74	441	infields/ramps	I-74	MM 103-104 (Exit Infield)	TAZEWELL			1		6	SS
I-74	441	Median	I-74	MM 104-106 (Median)	TAZEWELL	Median		1		6	SS
I-74	441	EB/Infields & Ramps	I-74	MM Exit 112 (IL 117)	WOODFORD	Exit Infield		8		48	Wet, Ramp
I-74	441	infields/ramps	I-74	MM 120 (Ramps/Infield)	MCLEAN			20		120	STP
I-74	441	WB Infields & Ramps	I-74	MM Exit 112 (IL 117)	TAZEWELL			5		30	Heavy TSL exit ramp
I-474	441	Infields	I-474	MM 15 (Infields)	TAZEWELL	Infields		8		48	Wet, STP
I-474	441	Westbound	I-474	MM 12 (NR Overpass)	TAZEWELL			4		24	SS
I-474	441	Westbound	I-474	MM 9.5 NS	TAZEWELL			2		12	STP
I-474	441	Westbound	I-474	Exit 9(To IL 29, Ramps, edges of infield)	TAZEWELL			5		30	STP, Wet
				SUB-TOTAL						1386	
Symbol Notes											

SS = Spot Spraying

BR = Brush

BS = Blanket Spraying

SS\* = May Require Hand Spray/Back

\*\* Head down river on ramp to get to Camp St.

Pack

SCALE:

TSL = Teasel

THSL = Thistle

CV = Crown Vetch

FL = Fence Line

(++) = Engineer must be present during

spray operations

SHEET

NS = No Spray

Wet = Area is Seasonally Wet

PR = Prairie - Consult with R.E.

Edges = Spray mowed edge only & consult

with R.E.

Heavy = Heavy Infestation

SRRA = Spoon River Rest Area

STP = Steep Hillside

(\*) = For Information Only

USER NAME = everscl	DESIGNED -	REVISED -
	DRAWN -	REVISED -
PLOT SCALE = 100.0000 / in.	CHECKED -	REVISED -
PLOT DATE = 10/23/2020	DATE	REVISED

COMEDINE OF ONANTITIES				F.A. RTE	SEC.	CTION COUNTY TOTAL SHEETS				SHEET NO.			
SCHEDULE OF QUANTITIES		VAR.	D4 WEED SP	RAYING	2021	VARIOUS	21	16					
								CONTRACT NO. 68G08					
OF	SHEETS	STA.	TO STA.	ILLINOIS FED. AID PROJECT									

ROUTE	TEAM	DIRECTION		LOCATION	COUNTY	APPROX. MILES	APPROX.	ACRES	APPROX.	OUNCES	NOTES
KOUIE	SECTION	DIRECTION		LOCATION	COUNTY	AFFROA. WILLS	ON-RD. *	OFF-RD.	ON-RD. *	OFF-RD.	NOTES
I-474	432	Median	I-474	Median IL River to I-74 (MM 8 to MM 1)	PEORIA	7		20		120	SS
I-474	432	Westbound	I-474	Exit 6B &6A**(Exit Ramp, Entrance ramp and Infield)	PEORIA			10		60	Wet, SS, PR
I-474	432	WestBound	I-474	Exit 5 (WB Ramps)	PEORIA			24		144	TSL
I-474	432	Westbound	I-474	Exit 3A (Infields, Ramps)	PEORIA			10		60	
I-474	432	Westbound	I-474	MM 1.5-3 WB	PEORIA	1.5		10		60	
I-474	432	Infields/Ramps	I-474	I-74 Infields, Ramps SEE DETAIL	PEORIA			20		120	STP
I-474	432	EastBound	I-474	MM 0-8.25	PEORIA	8.25		5		30	SS
I-474	432	EastBound	I-474	Exit 3A (Infields, Ramps)	PEORIA			10		60	TSL
I-474	432	EastBound	I-474	Exit 5 (EB Ramps and Infield, Heavy TSL	PEORIA			24		144	TSL
I-474	432	EastBound	I-474	Exit 6 (Exit Ramp & Infield, Entrance Ramp & Infield)	PEORIA			10		60	SS, PR
IL 6	432	Infields/Ramps	IL 6/I-74/I-474	I-74 (See Detail)	PEORIA			60		360	STP, SS
IL 6	432	Median	IL 6	MM 0-5 (Median)	PEORIA	5		10		60	SS
IL 6	432	Northbound	IL 6	MM 2-5 NB	PEORIA	3		9		54	SS, Wet Ditch
IL 6	432	Ramps	IL 6	Exit 2 (US 150) SEE DETAIL	PEORIA			5		30	Edges
IL 6	432	Infields/Ramps	IL 6 SB	Exit 5 To ALLEN RD	PEORIA			25		150	Edges,PR
IL 6	432	Infields/Ramps	IL 6 SB	Exit 6 to IL 40(SEE DETAIL)**	PEORIA			10		60	Edges ++, Spot spray middle
IL 6	432	Northbound	IL 6	MM 7.5***	PEORIA			5		30	STP, heavy TSL
IL 6	432	Northbound	IL 6	MM 8 to Ramp/Infield at Exit 9	PEORIA	1		20		120	Wet Areas, TSL
IL 6	432	Intersection	IL 6	At IL 29	PEORIA			20		120	BS, Heavy TSL
IL 6 SB	432	Southbound	IL 6 SB	MM 9	PEORIA			60		360	SS
IL 6 SB	432	Southbound	IL 6 SB	MM 7-8	PEORIA	1		4		24	STP, SS*
IL 6 SB	432	Southbound	IL 6 SB	MM 5-6	PEORIA	1		10		60	SS
IL 6 SB	432	Southbound	IL 6 SB	MM 2-4 SB	PEORIA	2		10		60	SS, Wet Ditch
IL 40	432		IL 40 (NB, SB)	IL 6 - US 150	PEORIA			20		120	SS (very spotty) Edges
				SUB-TOTAL						2466	

SS = Spot Spraying

BR = Brush

BS = Blanket Spraying

SS\* = May Require Hand Spray/Back

Pack

SCALE:

TSL = Teasel THSL = Thistle

CV = Crown Vetch

FL = Fence Line

(++) = Engineer must be present during

spray operations

NS = No Spray

Wet = Area is Seasonally Wet

PR = Prairie - Consult with R.E.

Edges = Spray mowed edge only & consult

with R.E.

Heavy = Heavy Infestation

SRRA = Spoon River Rest Area

STP = Steep Hillside

(\*) = For Information Only

Symbol Notes

\*\* Very good prairie NW quadrant. Spray TSL colonies only. No blanket spray

\*\*\* Very steep; pull 350 ft. of hose and hand spray

STATE OF ILLINOIS
DEPARTMENT OF TRANSPORTATION

DOLUTE	TEAM	DIDECTION		LOCATION	COLDITA	A DDD ON MILES	APPROX	. ACRES	APPROX.	OUNCES	NOTEG	
ROUTE	SECTION	DIRECTION		LOCATION	COUNTY	APPROX. MILES	ON-RD. *	OFF-RD.	ON-RD. *	OFF-RD.	NOTES	
US 150	432		US 150	Glen StWillow Knolls Dr.	PEORIA	6		20		120	SS	
US 24	432		US 24	2 Mi. N. of IL 9 to Banner, Median	PEORIA	17		100		600	BR, SS	
IL 9	432		IL 9	US 24-IL River (near Bridges)	PEORIA	5		20		120	SS; Edges	
I-74	441	East B. South hill	I-74	From Elis Street to North Street hillside	Peoria			10		60	THSL, BS	
I-74	432	West Bound	I-74	MM 92-94 (Downtown Peoria Plantings)	PEORIA						NS	
I-74	432	West Bound	I-74	Exit 92 / MM 92.5	PEORIA	0.5		5		30	BR, STP	
I-74	432	West Bound	I-74	MM 92 EB	PEORIA			1		6	SS, NS Bushes	
I-74	432	West Bound	I-74	Exit 91 (University)	PEORIA			20		120	SS, CV, THSL, STP	
I-74	432	West Bound	I-74	Exit 90 (Gale Ave.)(paved gutters)(SEE DETAIL)	PEORIA			10		60	BR, SS* (See Detail))	
I-74	432	West Bound	I-74	MM 90-89****	PEORIA			1		6	SS, Heavy	
I-74	432	West Bound	I-74	Exit 89 & 88	PEORIA			10		60	STP	
I-74	432	West Bound	I-74	MM 89-91 EB	PEORIA			10		60		
I-74	432	West Bound	I-74	Exit 87 (Ramps) (SEE DETAIL)	PEORIA			20		120	PR, STP	
I-74	432	West Bound	I-74	MM 87-88 (Median)	PEORIA			1		6	SS	
I-74	432	West Bound	I-74	MM 85 EB/WB	PEORIA	Perennial bed	No s	pray under high	tension power lin	e ++	NS++ (Prairie & Perennials)	
I-74	432	West Bound	I-74	MM 88-84 WB	PEORIA	4		12		72	Edges	
I-74	432	West Bound	I-74	Spray brush on Gilles Rd.&Heinz Ln overpasses	PEORIA			10		60		
I-74	432	West Bound	I-74	MM 87-86 (Median)	PEORIA			10		60	Wet, Median	
I-74	432	West Bound	I-74	MM 82-80 EB	PEORIA	2		5		30		
I-74	432	West Bound	I-74	Exit 82 (Kickapoo/Edwards) (SEE DETAIL)	PEORIA			15		90	PR, SS, Edges ++	
I-74	432	West Bound	I-74	MM 76-82 (Median)	PEORIA	8		20		120	SS, Median Edges	
I-74	432	West Bound	I-74	MM 75-82	PEORIA	7		10		60	BR, SS, FL	
I-74	432	West Bound	I-74	Exit 75	PEORIA			10		60	BS,N/W quad	
I-74	432	West Bound	I-74	MM 71-75 EB	PEORIA	4		10		60	SS, Edges	
I-74	432	West Bound	I-74	MM 71-68 (Median Shoulder)	PEORIA	10		20		120	SS	
I-74	432	West Bound	I-74	EB MM 74 WB (Canada THSTL)	PEORIA			3		18	Hillside (by sign)	
I-74	432	West Bound	I-74	EB Exit 71 (Ramps/Edges)	PEORIA			8		48	SS Ramps/Edges, PR infields ++	
				SUB-TOTAL						2166		

Symbol Notes

\*\*\*\*\* Large amount of TSL and brush in NE Quadrant. Will require hand spraying

#### <u>LEGEND</u>

SS = Spot Spraying

BR = Brush



BS = Blanket Spraying

SS\* = May Require Hand Spray/Back

Pack

TSL = Teasel

THSL = Thistle

CV = Crown Vetch

FL = Fence Line

(++) = Engineer must be present during

spray operations

NS = No Spray

Wet = Area is Seasonally Wet

PR = Prairie - Consult with R.E.

Edges = Spray mowed edge only & consult

with R.E.

Heavy = Heavy Infestation

SRRA = Spoon River Rest Area

STP = Steep Hillside

(\*) = For Information Only

STATE OF ILLINOIS
DEPARTMENT OF TRANSPORTATION

ROUTE	TEAM	DIDECTION		LOCATION		APPROX. MILES	APPROX	. ACRES	APPROX.	OUNCES	NOTES
ROUTE	SECTION	DIRECTION		LOCATION	COUNTY	APPROX. MILES	ON-RD. *	OFF-RD.	ON-RD. *	OFF-RD.	NOIES
I-74	421	West Bound	I-74	MM 62-69	KNOX/PEORIA	7		40		240	BR, FL
I-74	421	West Bound	I-74	MM 62 WB SRRA** (See Detail)	KNOX			5		30	PR, TSL, STP ++
I-74	421	West Bound	I-74	WB MM 61-60	KNOX	1		5		30	
I-74	421	West Bound	I-74	No spray @ WB MM 58	KNOX	Perennial bed					Perennial bed, SP MM 58
I-74	421	West Bound	I-74	MM 59.5-58	KNOX	1.5		5		30	SS
I-74	421	West Bound	I-74	MM 54.8	KNOX			1		6	
I-74	421	Infields/Ramps	I-74	Exit 54, Median, (See Detail)	KNOX			20		120	THSL, TSL
I-74	421	West Bound	I-74	MM 51.5-50 (Median)	KNOX	1.5		5		30	SS, Median
I-74	421	West Bound	I-74	Exit 51 (See Detail) Knoxville	KNOX			40		240	TSL, PR ++
I-74	421	West Bound	I-74	MM 49-45 (Median)	KNOX	4		20		120	SS
I-74	421	East/West Bound	I-74	Exit 48 A & B Ramps and Infields	KNOX			20		120	BS, HVY TSL East B ramp
I-74	421	West Bound	I-74	Exit 46A & 46B (See detail)***	KNOX			10		60	SS, PR ++,
I-74	421	West Bound	I-74	MM 46-47.5	KNOX	1.5		3		18	
I-74	421	West Bound	I-74	MM 46-44 (Median)	KNOX	2		10		60	SS/Medians
I-74	421	West Bound	I-74	MM 39.2	KNOX			3		18	Hillside
I-74	421	E & W Bound	I-74	Henderson Creek	KNOX			20		120	SS
I-74	421	Median	I-74	MM 40-39 (Median)	KNOX	1		20		120	SS/Medians
I-74	421	West Bound	I-74	MM 37.5-34.9	KNOX	2.6		5		30	$\operatorname{FL}$
I-74	421	E & W Bound	I-74	Pope Creek	KNOX			20		120	SS
I-74	421	Median	I-74	MM 36-34.5 (Median)	KNOX	2.5		20		120	SS/Medians
I-74	421	West Bound	I-74	MM 33.5	KNOX			1		6	Hillside
I-74	421	Infields/Ramps	I-74	Exit 32 WOODHULL*** ++	HENRY			20		120	SS, PR ++
I-74	421	East Bound	I-74	MM 32.5-33.1	KNOX	1.5		5		30	SS
I-74	421	East Bound	I-74	MM 35-36 EB (Median)	KNOX	1		10		60	Median
I-74	421	East Bound	I-74	MM 36.1	KNOX			2		12	SS
	SUB-TOTAL										

#### Symbol Notes

\*\* No spray NW quadrant of WB SRRA good prairie

\*\*\* Spot spray TSL Rosette patches

#### <u>LEGEND</u>



SS = Spot Spraying

BR = Brush



BS = Blanket Spraying

SS\* = May Require Hand Spray/Back

Pack

TSL = Teasel

THSL = Thistle

CV = Crown Vetch

FL = Fence Line

(++) = Engineer must be present during

spray operations

NS = No Spray

Wet = Area is Seasonally Wet

PR = Prairie - Consult with R.E.

Edges = Spray mowed edge only & consult

with R.E.

Heavy = Heavy Infestation

SRRA = Spoon River Rest Area

STP = Steep Hillside

(\*) = For Information Only

USER NAME = everscl	DESIGNED -	REVISED -
	DRAWN -	REVISED -
PLOT SCALE = 100.0000 ' / in.	CHECKED -	REVISED -
PLOT DATE = 10/23/2020	DATE -	REVISED -

COULDING OF CHANTITIES					F.A. RTE	SECTION	COUNTY	TOTAL SHEETS	SHEET NO.				
SCHEDULE OF QUANTITIES				VAR.	D4 WEED SPRAYING 2021	21	19						
								CONTRACT	NO. 68	3G08			
	SHEET	OF	SHEETS	STA.	TO STA.		ILLINOIS FED. AID PROJECT						

QUANTITIES	APPROX. OUNCES	GALLON*
SUB-TOTAL SHEET 7	1896	15
SUB-TOTAL SHEET 8	813	6
SUB-TOTAL SHEET 9	1386	11
SUB-TOTAL SHEET 10	2466	19
SUB-TOTAL SHEET 11	2166	17
SUB-TOTAL SHEET 12	1860	15
SUB-TOTAL SHEET 13	1752	14
TOTAL	12339	96
* 128 OUNCE = 1 GALLON		

SS = Spot Spraying

BR = Brush

BS = Blanket Spraying

SS\* = May Require Hand Spray/Back

Pack

TSL = Teasel
THSL = Thistle

CV = Crown Vetch

- - - - - - | <del>|</del>

FL = Fence Line

(++) = Engineer must be present during

spray operations

NS = No Spray

Wet = Area is Seasonally Wet

PR = Prairie - Consult with R.E.

Edges = Spray mowed edge only & consult

with R.E.

Heavy = Heavy Infestation

SRRA = Spoon River Rest Area

STP = Steep Hillside

(\*) = For Information Only

STATE OF ILLINOIS
DEPARTMENT OF TRANSPORTATION

 SCHEDULE OF QUANTITIES
 F.A. SECTION COUNTY SHEET NO. COUNTY SHEETS NO. VAR. D4 WEED SPRAYING 2021 VARIOUS 21 20 CONTRACT NO. 68G08

 SHEET
 OF SHEETS STA.
 TO STA.
 ILLINOIS FED. ALID PROJECT

		HERBICIDE DOSAGE CHAR	Т	
WATER	MILESTONE VM*	DRIFT CONTROL**	NON-IONIC SURFACTANT***	ACRES OF R.O.W.
(GALLONS)	(OZ.)	(OZ.)	(PINTS)	ACRE
40	6	3.2	0.8	1
50	7.5	4	1	1.25
100	15	8	2	2.5
200	30	16	4	5
300	45	24	6	7.5
400	60	32	8	10
500	75	40	10	12.5
600	90	48	12	15
700	105	56	14	17.5
800	120	64	16	20
900	135	72	18	22.5
1000	150	80	20	25
1100	165	88	22	27.5
1200	180	96	24	30
1300	195	104	26	32.5
1400	210	112	28	35
1500	225	120	30	37.5

- \* BASED ON 6 OUNCES OF MILESTONE VM FOR EACH 1.0 ACRE
  \*\* BASED ON 8 OUNCES OF DRIFT CONTROL AGENT PER 100 GALLONS
  \*\*\* BASED ON 2 PINTS OF NON-IONIC SURFACTANT FOR EACH 100 GALLONS OF WATER

- Notes:

  1. Suggested rate of water per acre. Refer to product label for verification.

  2. Spraying machine shall be calibrated to deliver 6 oz of herbicide per acre 72 hr prior to job start.

  3. Spot checks will be performed to check for herbicide delivery accuracy.

USER NAME = everscl	DESIGNED -	REVISED -								F.A.	SECTION	COUNTY	TOTAL	SHEET
	DRAWN -	REVISED -	STATE OF ILLINOIS		HERBICIDE DOSAGE CHART					VAR	D4 WEED SPRAYING 2021	VARIOUS	21	21
PLOT SCALE = 100.0000 / in.	CHECKED -	REVISED -	DEPARTMENT OF TRANSPORTATION									CONTRAC	T NO. 6	8G08
PLOT DATE = 10/23/2020	DATE -	REVISED -		SCALE:	SHEET	OF	SHEETS	STA.	TO STA.		ILLINOIS FED. A	D PROJECT		