## STATE OF ILLINOIS **DEPARTMENT OF TRANSPORTATION**

# DIST 8 DEEP WELLS 2021-1 MADISON/ST. CLAIR 10 1

### **INDEX OF SHEETS**

 $\bigcirc$ 

 $\bigcirc$ 

0

0

- 1 COVER SHEET AND STANDARDS
- 2 GENERAL NOTES, COMMITMENTS AND ADT
- 3 SUMMARY OF QUANTITIES

CONTRACT NO. 76M78

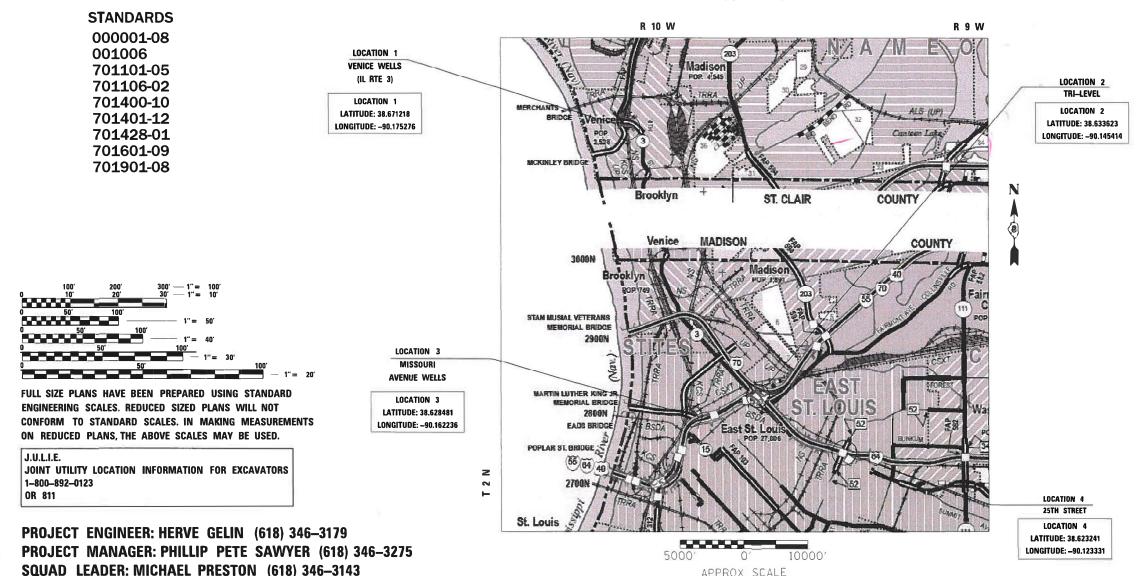
- 4 LOCATION NO. 1: SITE PLAN VENICE WELLS (IL ROUTE 3)
- 5 LOCATION NO. 2: SITE PLAN TRI-LEVEL WELLS
- 6 LOCATION NO. 3: SITE PLAN MISSOURI AVENUE WELLS
- MISSOURI AVENUE DEEP WELL (LOCATION 3)
- 9 TYPICAL WELL DETAILS LOCATION 1
- 7 LOCATION NO. 4: SITE PLAN 25TH ST. WELLS 8 WELL HOUSE BUILDING - CAISSON DETAILS

10 TYPICAL WELL DETAILS LOCATION 2. 3. 4


# **PROPOSED HIGHWAY PLANS**

**VARIOUS ROUTES SECTION DIST 8 DEEP WELLS 2021–1 WELL TREATMENT** MADISON AND ST. CLAIR COUNTIES

C-98-111-19







PRINTED BY THE AUTHORITY OF THE STATE OF ILLINOIS

REV. - MS

#### GENERAL NOTES

- 1. WHERE SECTION OR SUB-SECTION MONUMENTS ARE ENCOUNTERED, THE ENGINEER SHALL BE NOTIFIED BEFORE SUCH MONUMENTS ARE REMOVED. THE CONTRACTOR SHALL PROTECT AND CAREFULLY PRESERVE ALL PROPERTY MARKERS AND MONUMENTS UNTIL THE OWNER, AN AUTHORIZED SURVEYOR OR AGENT HAS WITNESSED OR OTHERWISE REFERENCED THE LOCATION.
- 2. ALL WELLS REQUIRE SEALING OF MISCELLANEOUS OPENINGS IN THE WELL HEAD TO PREVENT LEAKAGE DURING TREATMENT OPERATIONS. THIS WORK WILL NOT BE PAID FOR SEPARATELY, BUT WILL BE INCLUDED IN COST OF THE SPECIFIED TREATMENT
- 3. THE DEPARTMENT RESERVES THE RIGHT TO NOTIFY THE CONTRACTOR TO CHANGE THE SEQUENCE OF WELL CLEANING IF NEEDED TO ENSURE PROPER DEWATERING NEEDS FOR THE DEPARTMENT. THE CONTRACTOR SHALL ALLOW 24 HOURS BETWEEN WELL TREATMENTS. THE CONTRACTOR SHALL INSTALL THE TEMPORARY DISCHARGE PIPES BACK INTO THE WELL DISCHARGE PIPES. ALL DISCHARGE WATER SHALL BE DISCHARGED INTO THE WELL FORCE MAINS.
- 4. THE DEPARTMENT STRONGLY ENCOURAGES THE PRIME CONTRACTOR AND THEIR APPROVED SUB-CONTRACTORS TO HIRE MINORITY, WOMEN AND DISADVANTAGED INDIVIDUALS FROM ITS FEDERALLY FUNDED HIGHWAY CONSTRUCTION CAREERS TRAINING PROGRAM (HCCTP) TO HELP MEET WORKFORCE AND TRAINEE GOALS. THIS PROGRAM IS TRAINING MINORITIES, WOMEN AND DISADVANTAGED INDIVIDUALS IN HIGHWAY CONSTRUCTION-RELATED SKILLS, E.G., MATH FOR THE TRADES, JOB READINESS, TECHNICAL SKILLS COURSEWORK (CARPENTRY, CONCRETE FLATWORK, BLUEPRINT READING, SITE PLANS, SITE WORK, TOOLS USE, ETC.) AND OSHA 10 HOUR CERTIFICATION, TO PREPARE THEM FOR A CAREER IN THE HIGHWAY CONSTRUCTION TRADES. GRADUATES ARE WELL-TRAINED AND READY TO BECOME PRODUCTIVE ENTRY-LEVEL CONSTRUCTION WORKERS, CONTACT THE DISTRICT 8 EEO OFFICE AT 618-346-3360 AND/OR THE HCCTP COORDINATOR AT 618-874-6528 TO LEARN MORE ABOUT THE PROGRAM AND FOR ASSISTANCE IN MEETING WORKFORCE AND TRAINEE GOALS.

### FUNCTIONAL CLASSIFICATION URBAN MINOR ARTERIAL

LOCATION 1 S.U.=13.0% M.U.=7.9%

LOCATION 2 S.U.=3.7% M.U.=11.1% NB: 2020 ADT = 35400 S.U.=3.5% M.U.=10.4%

LOCATION 3 WB RAMP: 2020 ADT = 30000 NB/SB: 2020 ADT = 7400 S.U.=2.2% M.U.=7.3% EB RAMP: 2020 ADT = 30000

S.U.=2.2% M.U.=7.3%

SCALE:

LOCATION 4 S.U.=4.1% M.U.=2.9%

USER NAME = prestonme	DESIGNED -	REVISED -	
	DRAWN -	REVISED -	
PLOT SCALE = 100.0000 ' / in.	CHECKED -	REVISED -	
PLOT DATE = 6/25/2020	DATE -	REVISED -	

STATE OF ILLINOIS **DEPARTMENT OF TRANSPORTATION** 

					F.A. RTE	SECTION	COUNTY	TOTAL SHEETS	
GENERAL NOTES, COMMITMENTS AND ADT					*	DIST 8 DEEP WELLS 2021-1	ST. CLAIR	10	2
						* = VARIOUS	CONTRACT	NO. 76	5M78
SHEET	OF	SHEETS	STA.	TO STA.		ILLINOIS FED. AI	ID PROJECT		

			100%			CONSTRUC	TION CODE	
			STATE	LOCATION 1	LOCATION 2	LOCATION 3	LOCATION 4	
				MADISON	ST. CLAIR	ST. CLAIR	ST. CLAIR	
CODE	ITEM		TOTAL	ROADWAY	ROADWAY	ROADWAY	ROADWAY	
NO.	ITEM	UNIT	QUANTITY	0044	0044	0044	0044	
			40	URBAN	URBAN	URBAN	URBAN	
67100100	MOBILIZATION	L SUM	1	0.25	0.25	0.25	0.25	
01100100	WODILIZATION	L 301VI	1	0.23	0.23	0.23	0.23	
70100800	TRAFFIC CONTROL AND PROTECTION, STANDARD 701401	L SUM	1		1			
1010000	THAT TO CONTINUE AND THOTECTION, STANDARD TOTTO	501	1		1			
70102630	TRAFFIC CONTROL AND PROTECTION, STANDARD 701601	L SUM	1	0.5			0.5	
10102030	THAT TO CONTINUE AND THOTECTION, STANDARD TOTOOT	L 301VI	1	0.5			0.3	
X0300358	ADDITIONAL TREATMENT NO. 1	EACH	10	3	5		2	
X0300330	ADDITIONAL INLATMENT NO. 1	LACII	10	J	J		2	
X0300359	ADDITIONAL TREATMENT NO. 2	EACH	10	3	5		2	
V0200222	ADDITIONAL INLATMENT NO. 2	LACII	10	J	J		2	
X0325850	SONAR-JET TREATMENT	EACH	2	1	1			
X0323030	SONAN GET THEATMENT	LACIT		1	1			
X0943700	WELL CHEMICAL TREATMENT	EACH	8	2	4		2	
X0343100	WELL CHEMICAL THEATMENT	LACII	0	2	1			
X1200211	DEEP WELL VIDEO INSPECTION	L SUM	1			1		
, AIEGGEII	BEEF WEEE FIBEO INGLESTION		•			<u> </u>		
		-						
		-						
		-						

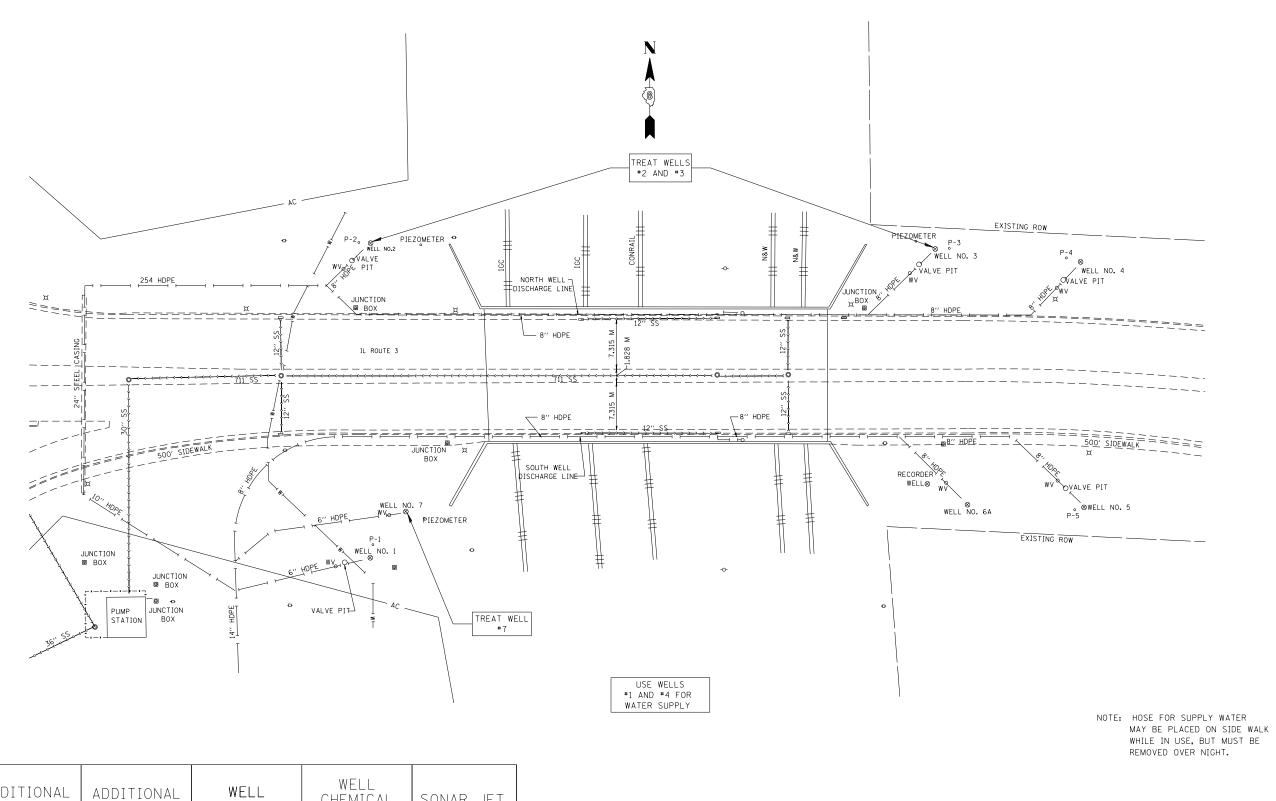
\* SPECIALTY ITEM

REV. - MS

		DATE	DEMICED
PLOT	T SCALE = 100.0000 ' / in.	CHECKED -	REVISED -
		DRAWN -	REVISED -
USE	R NAME = prestonme	DESIGNED -	KEVISED -

STATE OF	F ILLINOIS
DEPARTMENT OF	TRANSPORTATION

						F.A. RTE.	SECT	ΓΙΟΝ		COUNTY	TOTAL	SHEET NO.
	SUMMARY OF QUANTITIES				*	DIST 8 DEEP V	WELLS 2	2021-1	ST. CLAIR	10	3	
							* = VARIOL	JS		CONTRACT	NO. 7	8M78
SCALE:	SHEET	OF	SHEETS	STA.	TO STA.			ILLINOIS	FED. AI	D PROJECT		



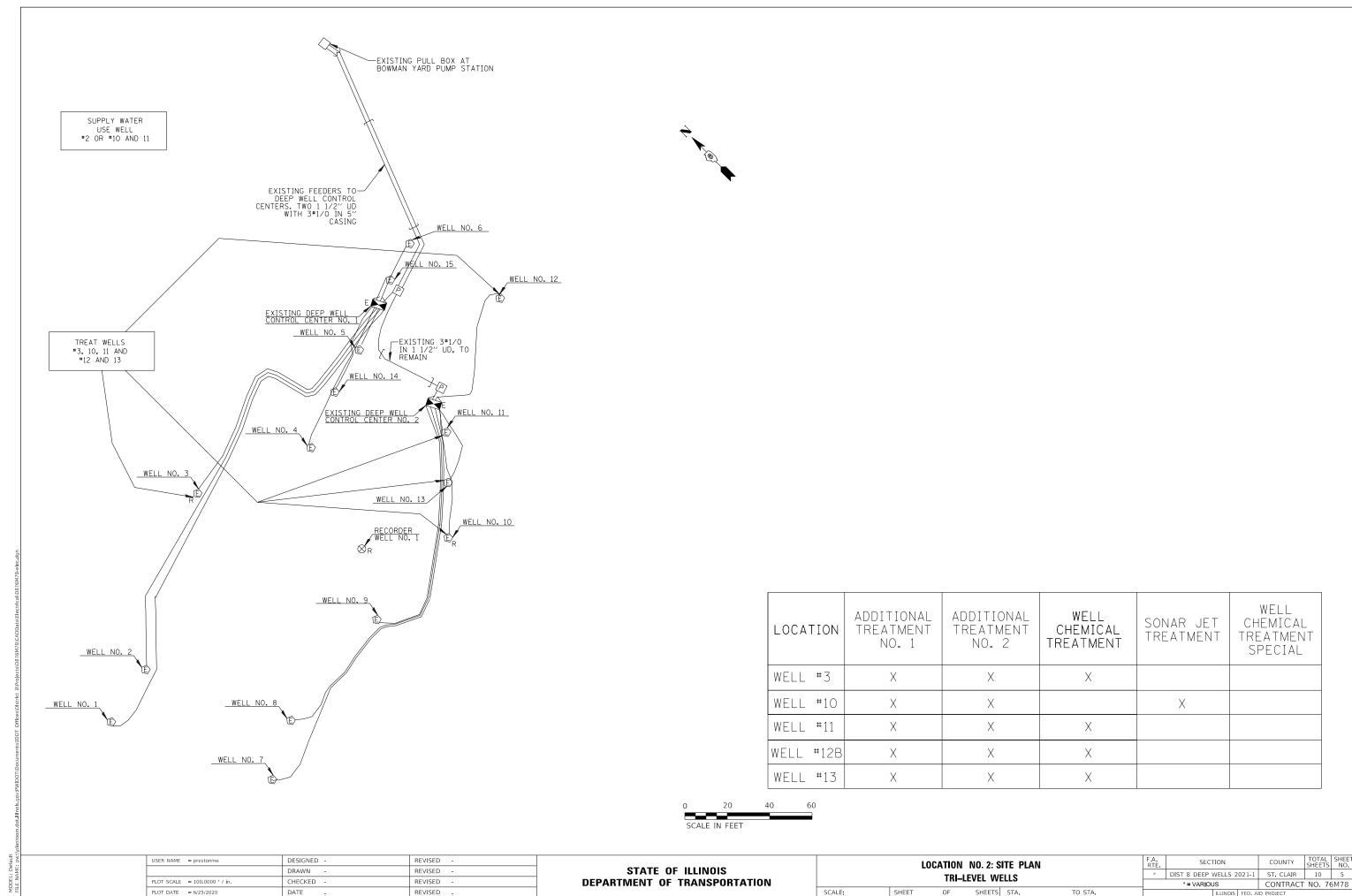
LOCATION	ADDITIONAL TREATMENT NO. 1	ADDITIONAL TREATMENT NO. 2	WELL CHEMICAL TREATMENT	WELL CHEMICAL TREATMENT SPECIAL	SONAR JET TREATMENT
WELL #2	X	X	Х		
WELL #3	X	X	X		
WELL #7	X	X			X

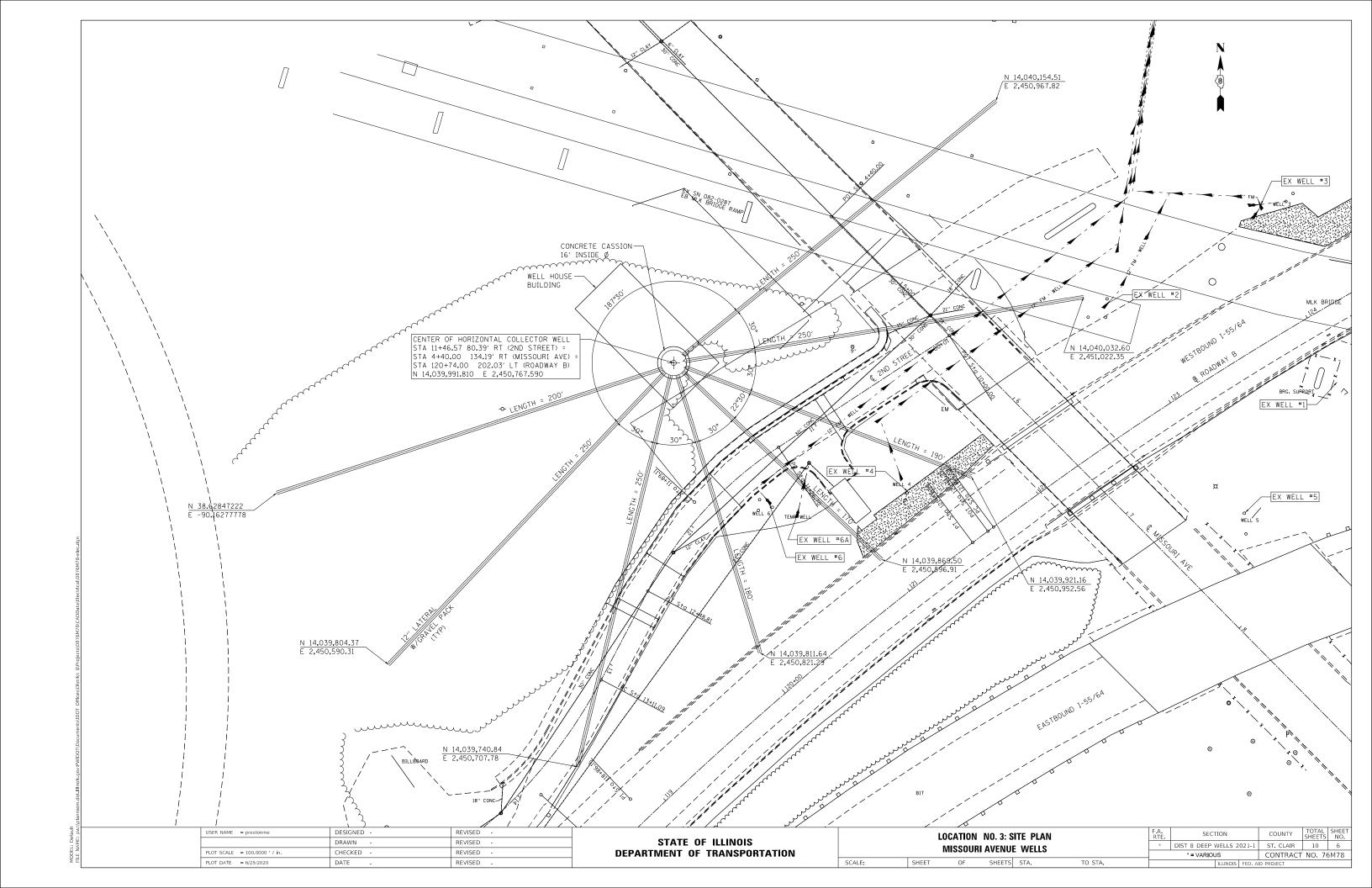
USER NAME = prestonme	DESIGNED -	REVISED -	
	DRAWN -	REVISED -	
PLOT SCALE = 100.0000 ' / in.	CHECKED -	REVISED -	
PLOT DATE = 6/25/2020	DATE -	REVISED -	

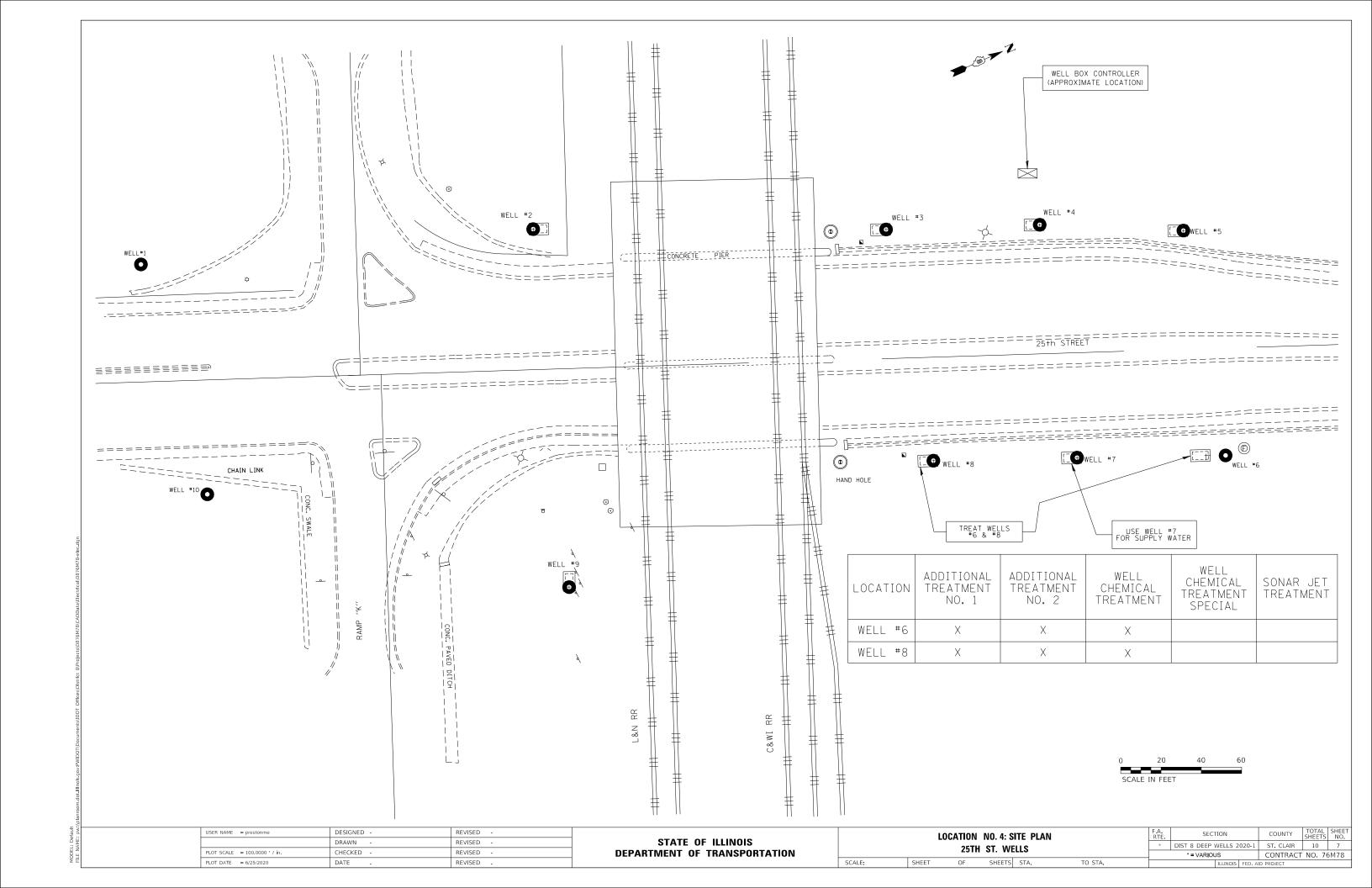
STATI	E OI	F ILLINOIS
DEPARTMENT	0F	TRANSPORTATION

SCALE:

LOCATION NO. 1: SITE PLAN						SECTION	COUNTY	TOTAL SHEETS	SHEET NO.
VENICE WELLS (IL ROUTE 3)					*	DIST 8 DEEP WELLS 202:	l-1 ST. CLAIR	10	4
	VENUE V	VLLLO (IL	HOUTE 3	'1		* = VARIOUS	CONTRACT	NO. 76	5M78
SHEET	OF	SHEETS	STA.	TO STA.		ILLINOIS FE	D. AID PROJECT		







NAME: DW:\Quadrinonindob.ggv:rwildo (noculiens)ido) ontessabstite, s/rigetesbo dw/rocastasti

EL 422 8" OVERFLOW DRAIN FLOW LINE AT EL. 418.5 EL. 421 - APPROXIMATE EXISTING GROUND SURFACE EL. 417 MAGNETIC FLOW METER (2-REQ-D.) ORIENT FOR BEST ACCESS TO SENSORS 16'-0" INSIDE DIAMETER CAISSON - 2'-0" ± THICK - BOTTOM OF EQUALIZATION PIPE STORAGE ANTICIPATED AVERAGE PUMPING LEVEL TYPICAL 304L OR 316L STAINLESS STEEL GATE VALVE - ANTICIPATED LOW PUMPING LEVEL EL. 315 MSL FULL 12" PORT -- ANTICIPATED PUMP INTAKE EL. 310 MSL TYPICAL 12" COLLECTOR LATERAL SCREEN - ANTICIPATED TOP OF CAISSON FLOOR BEDROCK EST. 296 MSL -- CONCRETE PLUG A SECTION SCALE: 1/8"=1'-0"

TRANSDUCER FOR EMERGENCY
PUMP SEAL LUBRICATION WATER

SEAL DRAIN

8" OVERFLOW DRAIN INVERT AT EL. 419.5 — - 1" TYPE L COPPER PUMP

WELL HOUSE BUILDING - CAISSON DETAILS

MISSOURI AVE DEEP WELL (LOCATION 3)

SCALE: SHEET OF SHEETS STA. TO STA.

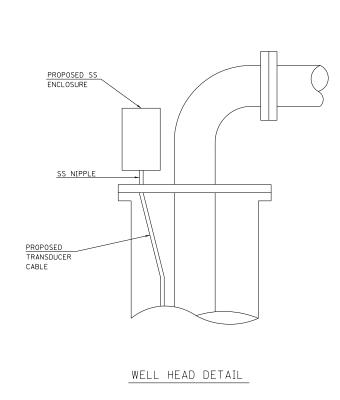
F.A. SECTION COUNTY SHEETS NO.

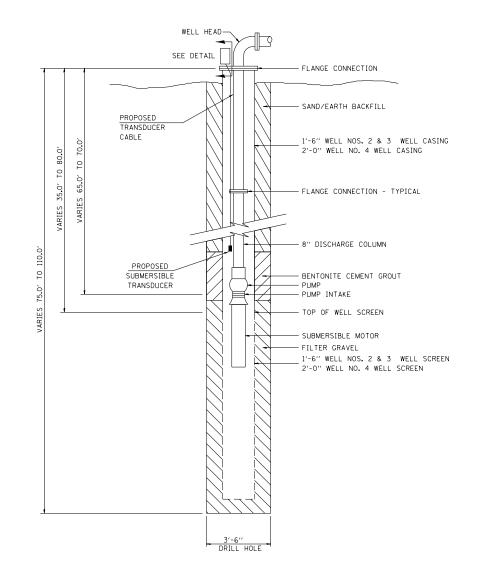
\* DIST 8 DEEP WELLS 2021-1 ST. CLAIR 10 8

\* ONTRACT NO. 76/T8

STATE OF	ILLINOIS
DEPARTMENT OF	TRANSPORTATION

USER NAME = prestonme	DESIGNED -	REVISED -
	DRAWN -	REVISED -
PLOT SCALE = 100.0000 ' / in.	CHECKED -	REVISED -
PLOT DATE = 6/25/2020	DATE -	REVISED -





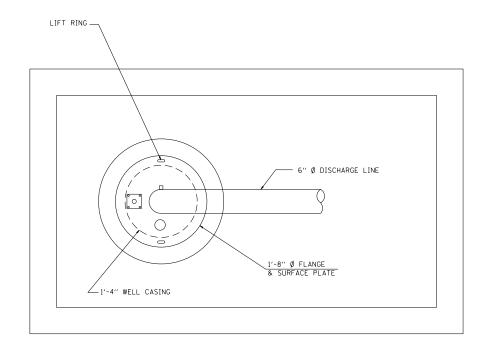
EXISTING

NOT TO SCALE

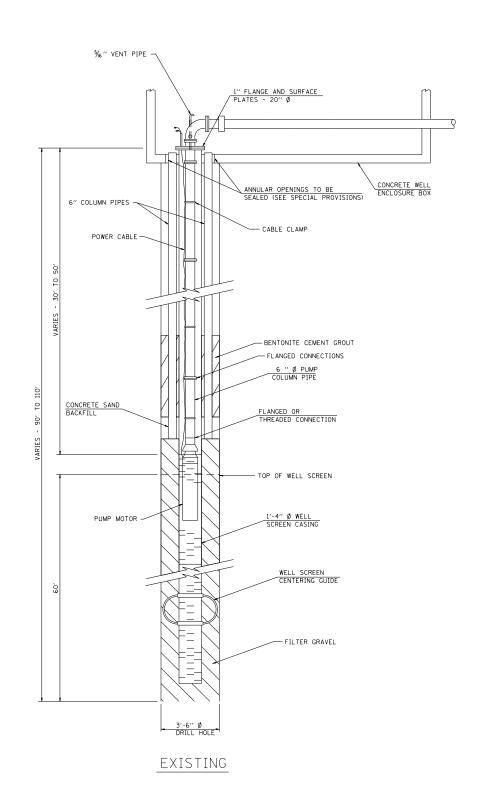
USER NAME = prestonme	DESIGNED -	REVISED -
	DRAWN -	REVISED -
PLOT SCALE = 100.0000 / in.	CHECKED -	REVISED -
PLOT DATE = 6/25/2020	DATE -	REVISED -

STATI	E OI	F ILLINOIS
DEPARTMENT	0F	TRANSPORTATION

						F.A. RTE	SECTION	COUNTY	TOTAL SHEETS	SHEET NO.
TYPICAL WELL DETAILS LOCATION 1				*	DIST 8 DEEP WELLS 2021-1	ST. CLAIR	10	9		
						*= VARIOUS CONTRACT NO. 7			5M78	
SCALE:	SHEET	OF	SHEETS	STA.	TO STA.	ILLINOIS FED. AID PROJECT				



WELL HEAD DETAIL



NOT TO SCALE

DESIGNED -	REVISED -	
DRAWN -	REVISED -	
CHECKED -	REVISED -	
DATE -	REVISED -	
	DRAWN - CHECKED -	DRAWN -         REVISED -           CHECKED -         REVISED -

STATE OF ILLINOIS DEPARTMENT OF TRANSPORTATION

							F.A. RTE	SECTION		COUNTY	TOTAL SHEETS	SHEET NO.
	TYPICAL WELL DETAILS LOCATION 2, 3, 4						*	DIST 8 DEEP WELLS 202	21-1	ST. CLAIR	10	10
							*= VARIOUS CONTRACT NO.			NO. 76	5M78	
	SCALE:	SHEET	OF	SHEETS	STA.	TO STA.		ILLINOIS FED. AID PROJECT				