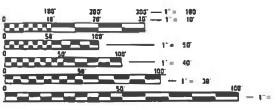
01-15-2021 LETTING ITEM 164

FOR INDEX OF SHEETS, SEE SHEET NO.

STATE OF ILLINOIS DEPARTMENT OF TRANSPORTATION

PROPOSED HIGHWAY PLANS

1) FAI 94: I–94 (BISHOP FORD EXPWY) I–90/94 (DAN RYAN EXPWY TO I–80 2) FAP 341: STONY ISLAND AVE I–94 TO US 12 (95TH ST.) 3) FAU 1574: 103RD ST. COTTAGE GROOVE TO STONY ISLAND SECTION: 2019–170–I EXPRESSWAY HIGHWAY CLEANING (LITTER/DEBRIS REMOVAL) COUNTY: COOK C–91–136–20



FULL SIZE PLANS HAVE BEEN PREPARED USING STANDARD ENGINEERING SCALES. REDUCED SIZED PLANS WILL NOT CONFORM TO STANDARD SCALES. IN MAKING MEASUREMENTS ON REDUCED PLANS, THE ABOVE SCALES MAY BE USED.

J.U.LI.E. Joint Utility Location information for Excavation 1–800–892–0123 Or 811

PROJECT ENGINEER: J. ALAIN MIDY (847) 221–3056 PROJECT MANAGER: FAWAD AQUEEL (847) 705–4247

CONTRACT NO. 62K43

LOCATION MAP - SEE INDEX OF SHEETS





STATE OF ILLINOIS DEPARTMENT OF TRANSPORTATION SUBMITTED NOVER SER. 25 20 19 Auch 9. Ongh AND REGIONAL ENGINEER March 20 20 70 ENGINEER OF DESIGN AND ENVIRONMENT Vall 20 20 20 DIRECTOR OF HONWAYS PROJECT MAPLEMENTATION¹³

PRINTED BY THE AUTHORITY OF THE STATE OF ILLINOIS

INDEX OF SHEETS

1. TITLE SHEET

- 2. INDEX OF SHEETS APPLICABLE STATE STANDARDS
- 3. SUMMARY OF QUANTITIES SCHEDULE OF CLEANING STARTING DATES
- 4. EXPRESSWAY CLEANING: I-94 (BISHOP FORD EXPWY); STONY ISLAND; 103RD S
- 5. TRAFFIC CONTROL DETAILS FOR FREEWAY SHOULDER CLOSURES AND PARTIAL RAMP CLOSURES (TC-17)

STATE STANDARDS

	701101-05	OFF-ROAD OPERATION MULTILANE, 15' TO 24" FROM PA
ST.	701106-02	OFF-ROAD OPERATION MULTILANE, MORE THAN 15' AWA
	701428-01	TRAFFIC CONTROL SETUP AND REMOVAL FREEWAY/EXPR
	701901-08	TRAFFIC CONTROL DEVICES

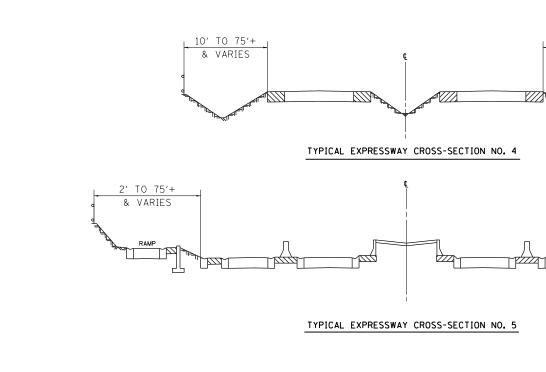
				ONTRACT		
	F.A. RTE.	SECTION		COUNTY	TOTAL SHEETS	NO.
* FAI 94 PAP 341	*	2019-170	I-C	COOK	5	2
FAÜ 1574	STA.		TO	STA.		
	FED. RO.	AD DIST. NO.	ILLINOI	S FED. AID	PROJECT	

PAVEMENT EDGE

WAY

PRESSWAY

REVISIONS			DEPARTMENT OF TRANSPORTATION	
NAME	DATE	ILLINOIS	DEFARTMENT OF TRANSFORTATION	
				-
		INDEX OF	SHEETS AND STATE STANDARD	IS .
		SCALE: VERT.	DRAWN BY	
		HORIZ.		
		DATE	CHECKED BY	

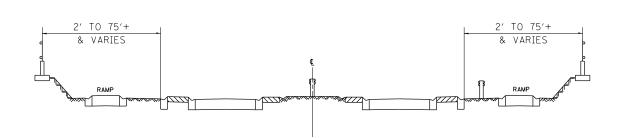


2' TO 50'+

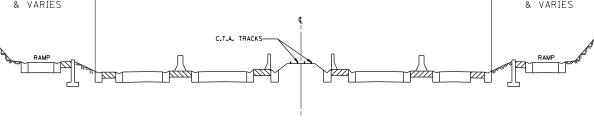
& VARIES

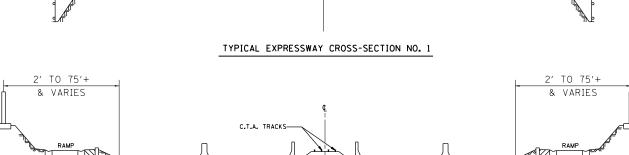
RAMF





TYPICAL EXPRESSWAY CROSS-SECTION NO. 2





€ EXPWY

2' TO 50'+

& VARIES

RAME

10′ TO 75′+

& VARIES

2′ TO 75′+

& VARIES

RAMP



- THE ENGINEER AND OR PROJECT SUPERVISOR.
- WAITING FOR DEPARTMENT INSTRUCTIONS.
- EASTER HOLIDAY MEMORIAL DAY HOLIDAY INDEPENDENCE DAY HOLIDAY LABOR DAY HOLIDAY THANKSGIVING HOLIDAY CHRISTMAS/NEW YEAR'S HOLIDAY

SUMMARY OF QUANTITIES

	SUMMART OF CURITITIES	URBAN	100 % STATE 0044	
CODE NO.	ITEM	UNIT	TOTAL QUANTITIES	EXPRESSWAY
X0326643	LITTER PICKING	MILE	330	330

*	FAI PAP FAU	94 341 1574	
π	PAP	341	

	CONTRACT NO. 62K43									
	F.A. RTE.	SECTION			COUNTY	TOTAL SHEETS	SHEET NO.			
	*	2019-170-I			СООК	5	3			
	STA. TO STA.									
ſ	FED. RO	AD DIST. NO.	ILLIN	015	FED. AID	PROJECT				

1. SCHEDULE MAY VARY AS DIRECTED BY THE ENGINEER.

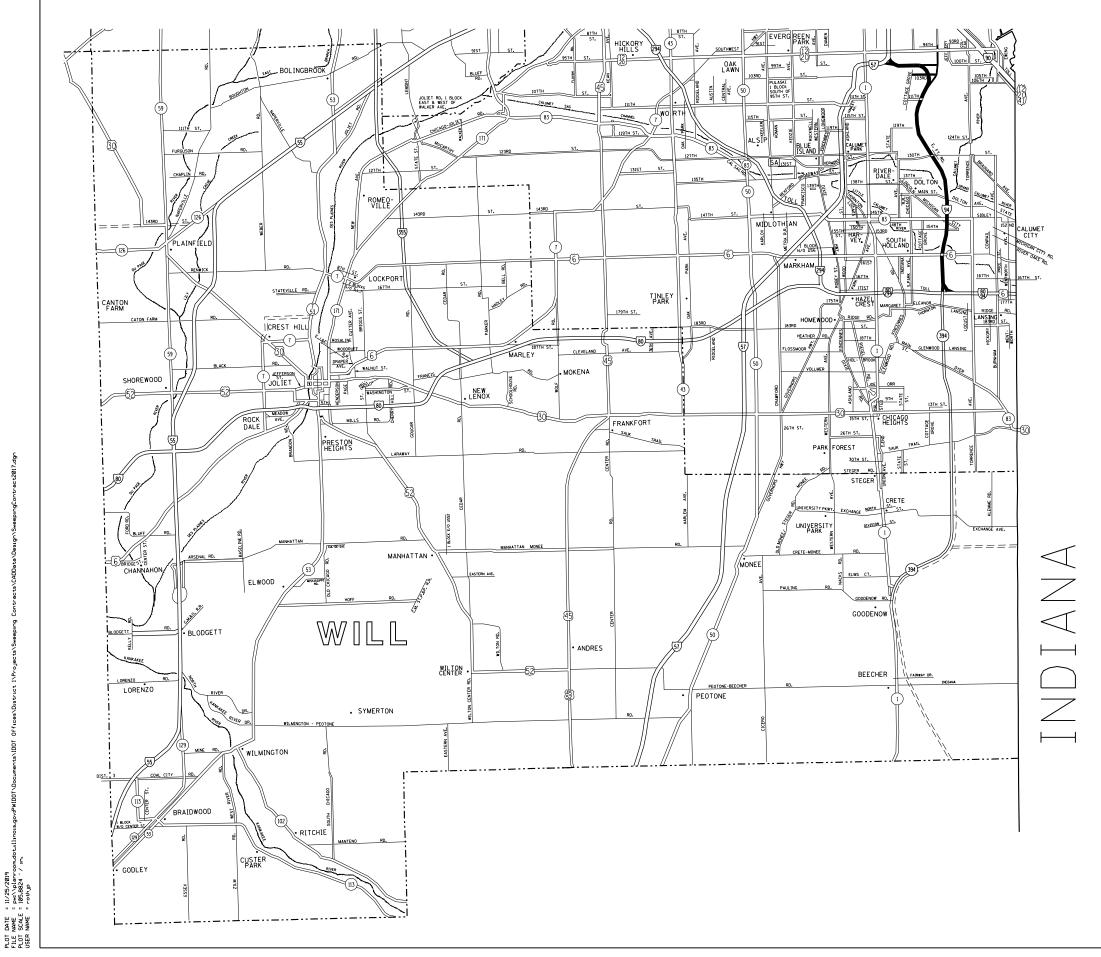
3. NO WORK WILL BE ALLOWED DURING ANY LEGAL HOLIDAY PERIOD. 4. ALL SCHEDULES OF ANTICIPATED STARTING DATES SHOWN ARE TENTATIVE AS DETERMINED BY THE DEPARTMENT'S OPERATIONAL NEEDS.

5. NO DAILY CONTRACTOR WORK REQUESTS/ SCHEDULING SHALL BE AUTORIZED OR APPROVED TO START WHEN IT IS DETERMINED BY THE ENGINEER THAT WEATHER CONDITIONS WILL BE UNFAVORABLE. APPROVAL OF ALL DAILY CONTRACTOR WORK SCHEDULE REQUEST SHALL BE SOLELY DETERMINED BY

6. ALL SHOULDER CLOSURES SHALL BE IMMEDIATELY REMOVED DURING ALL ADVERSE WEATHER CONDITIONS WITHOUT EXCEPTION, INCLUDING BUT NOT LIMITED TO RAIN, WET ROAD SURFACE (SPRAY FROM TIRES), MIST, DRIZZLE, SLEET. SNOW, FOG AND ANY OTHER CIRCUMSTANCE DETERMINED UNSAFE BY THE ENGINEER. THE CONTRACTOR SHALL IMPLEMENT THIS CONTRACT REQUIREMENT IMMEDIATELY WITHOUT

8. NO WORK WILL BE ALLOWED DAY OR NIGHT ON THE FOLLOWING DATES UNLESS IT IS CONSIDERED AN EMERGENCY, IMMEDIATE HAZARD OR ANY WORK AS DESIGNATED BY THE DEPARTMENT THAT REQUIRES FIRST PRIORITY CORRECTIVE ACTION:

REVISIONS		ILLINOIS DEPARTMENT OF TRANSPORTATION					
NAME	DATE		ARTMENT OF TRANSFORTATION				
		SUMMAF	RY OF QUANTITIES				
			AND				
			AND				
		SCHEDULE	OF STARTING DATES				
		000000000000000000000000000000000000000					
		SCALE: VERT.	DRAWN BY				
		DATE HORIZ.					
1		DATE	CHECKED BY				



2 2 11/25/2019 pwt/\plann 105,8824 ' roth.lp DATE NAME SCALE NAME

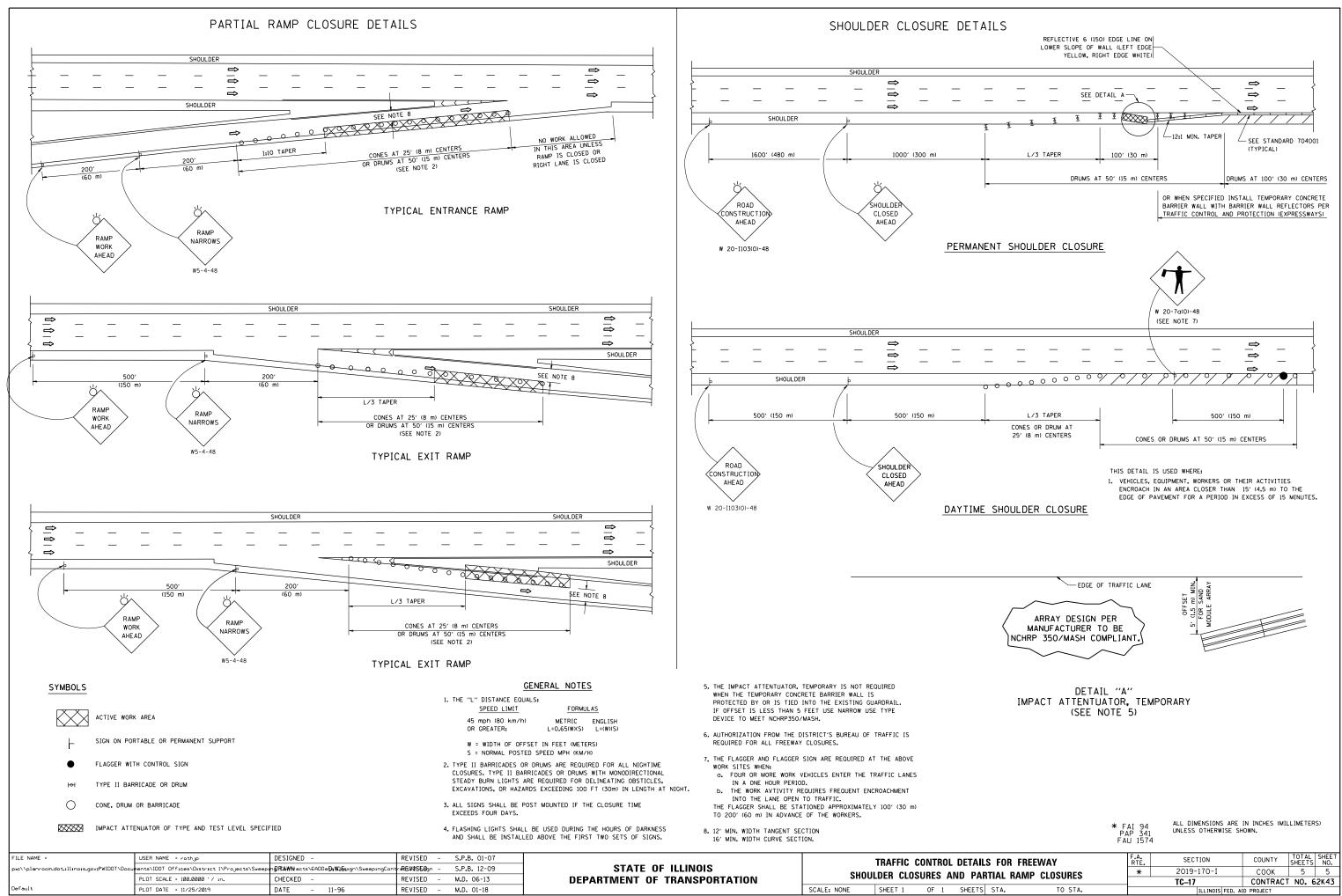
			с	ONTRACT	NO. 62	K43
	F.A. RTE	SECTION		COUNTY	TOTAL SHEETS	SHEET NO.
* FAI 94 PAP 341	*	2019-170	- I	СООК	5	4
FAU 1574	STA.		TO	STA.		
	FED. RO	AD DIST. NO.	ILLINOIS	S FED. AID	PROJECT	

DISTRICT NO. 1

 STATE HIGHWAYS & EXPRESSWAYS WITHIN STATE JURISDICTION (EXCEPT TOLLWAYS)
 STATE HIGHWAYS & EXPRESSWAYS

- TO BE CLEANED
- := = FUTURE HIGHWAYS
- ----- VARIOUS AGENCIES HIGHWAYS

REVISIONS		ILLINOIS DEPARTMENT OF TRANSPORTATION					
NAME	DATE						
		EXPRESSWAY CLEANING LOCATION MAP	2				
		BISHOP FORD. STONY ISLAND AND 103RD	ST				
			-				
		SCALE: DRAWN BY					
		HORIZ.					
		DATE CHECKED BY					



FILE NAME = pw:\\planroom.dot.illinois.gov:PWIDOT\Docu	USER NAME = rothjp ments\IDOT Offices\District 1\Projects\Sweep	DESIGNED – n gRAWH acts\&ADDa DaWL&s ign\SweepingCont	REVISED - raR£¥ØS€ø∋n -	S.P.B. 01-07 S.P.B. 12-09	STATE OF ILLINOIS	TRAFFIC CONTROL DETA Shoulder Closures and P				
	PLOT SCALE = 100.0000 ' / in.	CHECKED -	REVISED -	M.D. 06-13	DEPARTMENT OF TRANSPORTATION	SHOUL	LDER CLOSU	JRES A	NU PA	
Default	PLOT DATE = 11/25/2019	DATE – 11-96	REVISED -	M.D. 01-18		SCALE: NONE	SHEET 1	OF 1	SHEET	