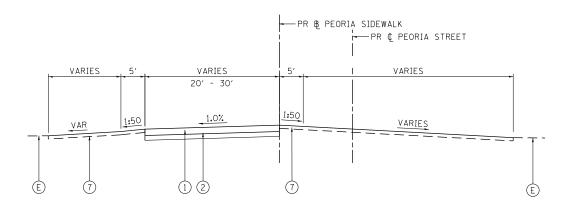


EXISTING TYPICAL SECTION

STA 3700+11.87 TO STA 3702+75.98

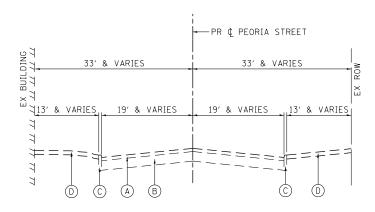
EXISTING BRIDGE (SN 016-2082) INCLUDING APPROACH PAVEMENT STA 3702+75.98 TO STA 3705+17.14



PROPOSED TYPICAL SECTION

STA 3700+11.87 TO STA 3702+38.64 * SEE NOTE 2

PROPOSED BRIDGE (SN 016-1708) INCLUDING APPROACH PAVEMENT



EXISTING TYPICAL SECTION

STA 3705+17.14 TO STA 3706+90.99

EXISTING BRIDGE (SN 016-2082) INCLUDING APPROACH PAVEMENT STA 3702+75.98 TO STA 3705+17.14

-PR ¢ PEORIA STREET 33' & VARIES 16' & VARIES VARIES 7 8 7 3 6 2 1 6 3 SEE DETAIL A (TYPICAL FOR ALL SECTIONS)

PROPOSED TYPICAL SECTION

STA 3705+49.73 TO STA 3707+04.98 * SEE NOTE 2

PROPOSED BRIDGE (SN 016-1708) INCLUDING APPROACH PAVEMENT STA 3702+38.64 TO STA 3705+49.73

EXISTING

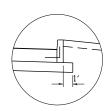
- (A) HOT-MIX ASPHALT PAVEMENT, 4"
- B) PORTLAND CEMENT CONCRETE PAVEMENT, 12"
- © CONCRETE CURB
- D PORTLAND CEMENT CONCRETE SIDEWALK
- (E) GROUND SURFACE (ASSUME EXISTING 4" TOPSOIL DEPTH)

PROPOSED

- 1) PORTLAND CEMENT CONCRETE DRIVEWAY PAVEMENT, 8 INCH
- 2 SUB-BASE GRANULAR MATERIAL, TYPE B, 6"
- 3 CONCRETE CURB, TYPE B (SPECIAL) (CDOT)
- 4) PORTLAND CEMENT CONCRETE SIDEWALK (SEE ROADWAY PLAN & PROFILE FOR DEPTHS)
 (5) SAND CUSHION, 4 INCH, (CDOT)
- 6 #5 TIE BARS, 30" LONG AT 30" C-C
 - (INCLUDED IN PRICE FOR BID FOR CURB)
- 7) TOPSOIL FURNISH AND PLACE, 4"
- (8) RETAINING WALL (SEE RETAINING WALL PLANS)
- TEMPORARY PAVEMENT (SEE TYPICAL SHT 3 FOR DETAILS)
- SUB-BASE GRANULAR MATERIAL, TYPE B, 4"
- COMBINATION CONCRETE CURB AND GUTTER, TYPE B-6.24
- CONCRETE BARRIER WALL (SPECIAL)
- CONCRETE BARRIER BASE (SPECIAL)

NOTES:

- AS INDICATED ON THE ROADWAY PLANS, TYPICALLY AT LEAST 6' (4' MIN) OF PROPOSED SIDEWALK WIDTH MUST HAVE A CROSS SLOPE OF 1:64
- 2. TYPICAL LOCAL ROADWAY CROSS SLOPE VARIES BETWEEN 1.4% AND 3.6% AS INDICATED ON THE PLANS. SEE ROADWAY AND GRADING PLAN DETAILS FOR ROADWAY SLOPE TRANSITIONS.



DETAIL A

STA 3702+38.64 TO STA 3705+49.73

•	Tran	Systems >
•		

D160W29-sht-Typical-01.dgn	DESIGNED - JLV	REVISED -
USER NAME = BAWitort	DRAWN - SED	REVISED -
PLOT SCALE = 20.0000 '/ in.	CHECKED - JMG	REVISED -
PLOT DATE = 10/29/2013	DATE - 10/30/2013	REVISED -

STATE OF ILLINOIS DEPARTMENT OF TRANSPORTATION

TYPICAL SECTIONS				SECTION	COUNTY	TOT
	PEORIA STREET	90/	/94/290	2013-011R	COOK	35
					CONTRACT	T NO.
	SCALE: NONE SHEET 1 OF 3 SHEETS STA. T	O STA.	ILLINOIS FED. AID PROJECT			