

CPT# 127 CUT "X"

NORTHING: 1898038.60 EASTING: 1171153.14

ELEVATION: N/A

STED STANDS OF TANDS OF TANDS

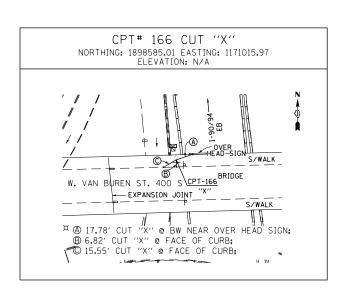
POLE *40

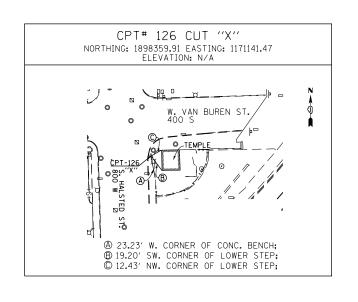
(A) 10.60' CUT (Y'' @ FACE-OF CURB;

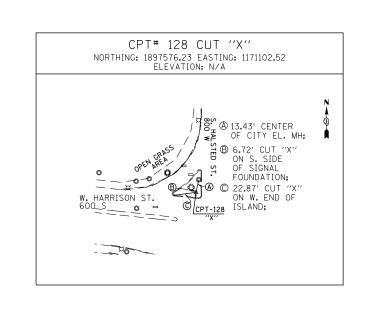
® 5.36′ CUT ''X'' @ FACE OF

© 12.11' CUT "X" @ FACE OF CURB;

ČURB;

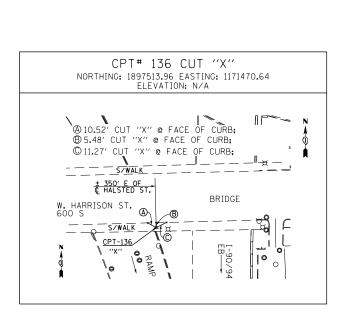






SCALE: NONE

SHEE



	Trar	Cyctome
8	ЩСЦ	
	L	

	D160W29-sht-ATB-05.dgn	DESIGNED - JLV	REVISED -
	USER NAME = BAWitort	DRAWN - BAW	REVISED -
	PLOT SCALE = 100.0000 ' / in.	CHECKED - JMG	REVISED -
	PLOT DATE = 10/28/2013	DATE - 10/30/2013	REVISED -
Ξ			

STATE OF ILLINOIS **DEPARTMENT OF TRANSPORTATION**

					F.A.I. RTE.	SECTIO	N	COUNTY	TOTAL SHEETS	SHEET NO.
ALIGNMENT, TIES AND BENCHMARKS			90/94/290	2013-011	1R	COOK	356	34		
								CONTRACT	NO. 6	OW29
FT 5	OF 9	SHEETS	STA.	TO STA.		ILL INO	IS FED A	ID PROJECT		