1-17-14 LETTING ITEM 093

STATE OF ILLINOIS

DEPARTMENT OF TRANSPORTATION

DIVISION OF HIGHWAYS

PROPOSED HIGHWAY PLANS

VARIOUS ROUTES
SECTION 2013–057SG

VARIOUS – SOUTH (WRONG WAY DRIVING)
SIGNING
PROJECT: ACHSIP-000S (954)
COOK, DUPAGE, AND KANE COUNTIES
C-91–059–14

FOR LOCATION MAPS, SEE SHEETS 4 - 6

FOR INDEX OF SHEETS, SEE SHEET NO. 2

0

0

0

THIS PROJECT IS LOCATED IN THE MUNICIPALITIES OF BARTLETT, BEDFORD PARK, CALUMET CITY, DOWNERS GROVE, ELGIN, ELMHURST, HANOVER PARK, LISLE, LOMBARD, LYONS, MCCOOK, MELROSE PARK, NORTHLAKE, OAK BROOK, PALOS PARK, SCHAUMBURG, STONE PARK, STREAMWOOD, SUGAR GROVE, SUMMIT, AND UNINCORPORATED AREAS

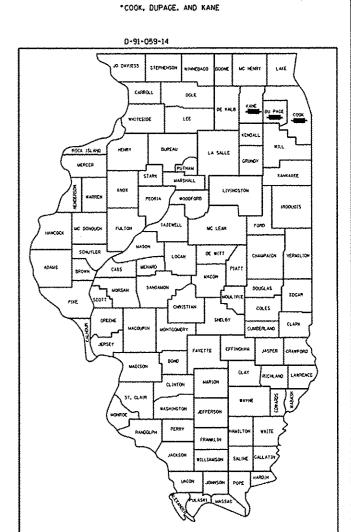
0 100° 200° 300° -- 1° = 100° 0 10° 20° 30° -- 1° = 10° 0 50° 100° -- 1° = 50° 0 50° 100° -- 1° = 30° 0 50° 100° -- 1° = 20°

FULL SIZE PLANS HAVE BEEN PREPARED USING STANDARD ENGINEERING SCALES. REDUCED SIZED PLANS WILL NOT CONFORM TO STANDARD SCALES. IN MAKING MEASUREMENTS ON REDUCED PLANS, THE ABOVE SCALES MAY BE USED.

J.U.L.I.E.
JOINT UTILITY LOCATION INFORMATION FOR EXCAVATION
1-800-892-0123
OR 811

PROJECT ENGINEER: DAN WILGREEN (847) 705-4240 PROJECT MANAGER: KEN ENG (847) 705-4247


CONTRACT NO. 60X31



2013-057SG

VARIOUS* 50 I

ILLINOIS CONTRACT NO. 60X31



LOCATION OF SECTION INDICATED THUS: - -

PRINTED BY THE AUTHORITY OF THE STATE OF ILLINOIS

INDEX OF SHEETS

- COVER SHEET
- INDEX OF SHEETS, LIST OF IDOT HIGHWAY STANDARDS AND GENERAL NOTES
- SUMMARY OF QUANTITIES
- 4. COOK COUNTY LOCATION MAP
- 5. DUPAGE COUNTY LOCATION MAP
- 6. KANE COUNTY LOCATION MAP
- 7. SIGN LEGEND
- 8. COOK COUNTY SIGNAGE SCHEDULE
- 9. DUPAGE COUNTY SIGNAGE SCHEDULE
- 10. KANE COUNTY SIGNAGE SCHEDULE
- 11-23. COOK COUNTY SIGNAGE PLANS
- 24-33. DUPAGE COUNTY SIGNAGE PLANS
- 34-37 KANE COUNTY SIGNAGE PLANS
- 38. ENTRANCE AND EXIT RAMP CLOSURE DETAILS (TC-08)
- 39. TRAFFIC CONTROL AND PROTECTION FOR SIDE ROADS, INTERSECTIONS, AND DRIVEWAYS (TC-10)
- 40. DISTRICT 1 TYPICAL PAVEMENT MARKINGS (TC-13)
- 41. TRAFFIC CONTROL DETAILS FOR FREEWAY AND SHOULDER CLOSURES AND PARTIAL RAMP CLOSURES (TC-17)
- 42. WRONG WAY TRAFFIC CONTROL FOR COMPRESSED DIAMOND INTERCHANGE SIGN DETAILS
- 43. WRONG WAY TRAFFIC CONTROL FOR DIAMOND INTERCHANGE EXIT RAMP SIGN DETAILS
- 44. WRONG WAY TRAFFIC CONTROL FOR HALF DIAMOND INTERCHANGE EXIT RAMP SIGN DETAILS
- 45. WRONG WAY TRAFFIC CONTROL FOR MODIFIED DIAMOND INTERCHANGE (DIAMOND EXIT RAMP) SIGN DETAILS
- 46. WRONG WAY TRAFFIC CONTROL FOR MODIFIED DIAMOND INTERCHANGE (PARTIAL CLOVERLEAFS WITH ISLAND)
 SIGN DETAILS
- 47. WRONG WAY TRAFFIC CONTROL FOR MODIFIED DIAMOND INTERCHANGE (PARTIAL CLOVERLEAFS WITHOUT ISLAND)
 SIGN DETAILS
- 48. WRONG WAY TRAFFIC CONTROL FOR PARTIAL CLOVERLEAFS WITH ISLAND
- 49. WRONG WAY TRAFFIC CONTROL FOR PARTIAL CLOVERLEAFS WITHOUT ISLAND
- 50. WRONG WAY TRAFFIC CONTROL FOR SINGLE POINT DIAMOND INTERCHANGE SIGN DETAILS

LIST OF ILLINOIS DOT HIGHWAY STANDARDS

- 000001 06 STANDARD SYMBOLS, ABBREVIATIONS, AND PATTERNS
- 701101 04 OFF-ROAD OPERATIONS, MULTILANE, 15' TO 24" FROM PAYEMENT EDGE
- 701426 06 LANE CLOSURE, MULTILANE, INTERMITTENT OR MOVING OPERATIONS FOR SPEED > OR = 45 MPH
- 701427 02 LANE CLOSURE, MULTILANE, INTERMITTENT OR MOVING
 OPERATIONS FOR SPEED < OR = 40 MPH
- 701701 09 URBAN LANE CLOSURE, MULTILANE INTERSECTION
- 701901 03 TRAFFIC CONTROL DEVICES
- 720001 01 SIGN PANEL MOUNTING DETAILS
- 720006 04 SIGN PANEL ERECTION DETAILS
- 728001 01 TELESCOPING STEEL SIGN SUPPORT
- 731001 01 BASE FOR TELESCOPING STEEL SIGN SUPPORT
- 780001 04 TYPICAL PAVEMENT MARKINGS
- 701428 TRAFFIC CONTROL SETUP REMOVAL FREEWAY EXPRESSMAY

COMMITMENTS

NO COMMITMENTS FOR THIS PROJECT

GENERAL NOTES

- THE CONTRACTOR WILL NOT BE ALLOWED TO SET UP A YARD OR FIELD OFFICE ON STATE PROPERTY WITHOUT WRITTEN PERMISSION FROM THE DEPARTMENT.
- 2. THE CONTRACTOR SHALL BE RESPONSIBLE FOR VERIFYING ALL DIMENSIONS AND CONDITIONS EXISTING IN THE FIELD PRIOR TO CONSTRUCTION AND ORDERING MATERIALS.
- THE CONTRACTOR SHALL CONTACT THE DISTRICT ONE TRAFFIC CONTROL.
 SUPERVISOR AT (847) 705-4470 A MINIMUM OF 72 HOURS IN ADVANCE OF BEGINNING WORK.
- 4. FOR ALL DUPAGE AND KANE COUNTY LOCATIONS, THE ENGINEER SHALL CONTACT DON CHIARUGI, THE TRAFFIC FIELD ENGINEER (OR TECHNICIAN) AT (847) 741-9857 A MINIMUM OF TWO (2) WEEKS PRIOR TO THE PLACEMENT OF PERMANENT PAVEMENT MARKINGS.
- 5. FOR ALL COOK COUNTY LOCATIONS NORTH OF DEVON AVENUE, THE ENGINEER SHALL CONTACT WALLY CZARNY, THE TRAFFIC FIELD ENGINEER AT (773)685-4342 A MINIMUM OF TWO (2) WEEKS PRIOR TO THE PLACEMENT OF PERMANENT PAVEMENT MARKINGS.
- 6. FOR ALL COOK COUNTY LOCATIONS SOUTH OF DEVON AVENUE, THE ENGINEER SHALL CONTACT JERNARD PERKINS, THE TRAFFIC FIELD ENGINEER AT (708) 524-2145 A MINIMUM OF TWO (2) WEEKS PRIOR TO THE PLACEMENT OF PERMANENT PAVEMENT MARKINGS.
- 7. THE CONTRACTOR SHALL BE REQUIRED TO PROVIDE ACCESS TO ABUTTING PROPERTY
 AT ALL TIMES DURING THE CONSTRUCTION OF THIS PROJECT.
- 8. DO NOT SCALE PLANS FOR CONSTRUCTION DIMENSIONS.
- NIGHTTIME FLAGGERS OR WORKERS SHALL BE EQUIPPED WITH A FLUORESCENT ORANGE OR FLORESCENT YELLOW/GREEN VEST MEETING THE REQUIREMENTS OF ANSI/ISEA 107-2004 FOR CONSPICUITY CLASS 3 GARMENTS.
- 10. THERMOPLASTIC AND POLYUREA PAVEMENT MARKINGS TO BE PLACED ON HMA AND CONCRETE SURFACES RESPECTIVELY.
- 11. ANY SOIL DISTURBED AS A RESULT OF THIS PROJECT SHALL BE DISPOSED OF ON SITE AND NEATLY GRADED TO THE SATISFACTION OF THE ENGINEER, AT NO ADDITIONAL COST TO THE CONTRACT.
- 12. ALL SIGN LOCATIONS MUST BE FIELD VERIFIED AND ADJUSTED AS NEEDED BY THE RESIDENT ENGINEER TO PROVIDE CLEAR VISIBILITY OF THE SIGNS. THE RESIDENT ENGINEER SHALL COORDINATE ALL FINAL SIGN LOCATIONS WITH THE BUREAU OF TRAFFIC.
- 13. TRAFFIC CONTROL AND PROTECTION FOR ALL ARTERIAL ROUTE LOCATIONS

 AS SHOWN IN THE PLANS SHALL BE INCLUDED IN THE COST FOR TRAFFIC CONTROL

 AND PROTECTION (SPECIAL).
- 14. TRAFFIC CONTROL AND PROTECTION FOR ALL EXPRESSWAY ROUTE LOCATIONS

 AS SHOWN IN THE PLANS SHALL BE INCLUDED IN THE COST FOR TRAFFIC CONTROL

 AND PROTECTION (EXPRESSWAYS).

FILE NAME =	USER NAME + SMITHCJ	DESIGNED -	REVISED -
qi\pw.work\pwidot\smithqj\d8355785\8mmiq	ahe-ARS-Will.dgr	DRAWN -	REVISED -
1	PLOT SCALE . 188,8888 '/ in.	CHECKED -	REVISED -
Qefault	PLOT DATE = 10/18/2013	DATE -	REVISED -

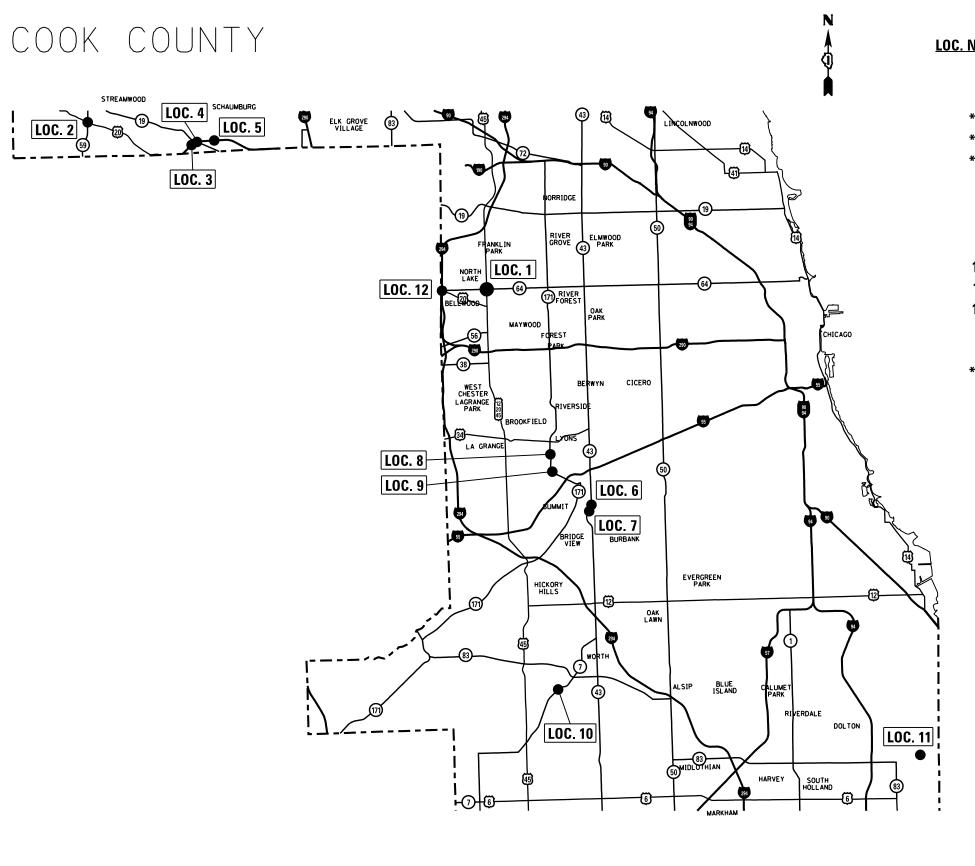
STATE OF ILLINOIS
DEPARTMENT OF TRANSPORTATION

SCALE:

	INDEX	OF SHE	ETS, LIST	OF STAND	ARDS
		AND	GENERAL	NOTES	
_	SHEET	OF	SHEETS	STA.	TO STA.

	,	SUMMARY OF QUANTITIES		URBAN			CONSTRUCT	ION TYPE	CODE			SUMMARY OF QUANTITIES		URBAN				ON TYPE C	ODE	
	CODE NO	ITEM	UNIT	TOTAL OUANTITIES	STATE 10%	FED 90% STATE 10% DUPAGE COUNTY 0021	FED 90% STATE 10% KANE COUNTY				CODE NO	ITEM	UNIT	TOTAL	1 COOK	FED 90% STATE 10% DUPAGE COUNTY 0021	FED 90% STATE 10% KANE COUNTY 0021			
	67000400	ENGINEER'S FIELD OFFICE. TYPE A	CAL MO	6	2	2	2				x7010216	TRAFFIC CONTROL AND PROTECTION, (SPECIAL)	L SUM	1	0.53	0. 29	0.18			
	67100100	MOBILIZATION	L SUM	1	0.33	0.34	0.33				X7011015	TRAFFIC CONTROL AND PROTECTION,	L SUM	1	0.6	0.4	0			
						-						(EXPRESSWAYS)								
	72000100	SIGN PANEL - TYPE 1	SO FT	1850	1027	578	245													***************************************
											Z0064800	SELECTIVE CLEARING	UNIT	0.5	0. 25	0.25	0			
	72000200	SIGN PANEL - TYPE 2	SO FT	720	336	352	32													
	72400100	REMOVE SIGN PANEL ASSEMBLY - TYPE A	EACH	12	8	4	0											And the state of t		
	72400310	REMOVE SIGN PANEL - TYPE 1	SO FT	246	113	124	9							***************************************						<u> </u>
	· · · · · · · · · · · · · · · · · · ·											*								general grandget annound mension
	72400710	RELOCATE SIGN PANEL - TYPE 1	SO FT	27	0	9	18													
	72800100	TELESCOPING STEEL SIGN SUPPORT	FOOT	2224	1264	749	211	**************************************		***************************************										allan es alle anomer es al an
	73100100	BASE FOR TELESCOPING STEEL SIGN SUPPORT	EACH	23	8	11	4	TOTAL PARTIES AND		***************************************										VIII.
¥	78000100	THERMOPLASTIC PAVEMENT MARKING -	SO FT	756	463	171	122		***************************************											
	~	LETTERS AND SYMBOLS							***************************************											
*	78000200	THERMOPLASTIC PAVEMENT MARKING - LINE 4"	FOOT	36	0	36	0		палежина палежина по											

*	78008200	POLYUREA PAVEMENT MARKING TYPE I -	SO FT	220	195	25	0		***************************************											
		LETTERS AND SYMBOLS														· 				
*	78008210	POLYUREA PAVEMENT MARKING TYPE I - LINE 4"	FOOT	49	49	0	0		ATTICATE A COLOR OF THE COLOR O											
*	78008230	POLYUREA PAVEMENT MARKING TYPE I - LINE 6"	FOOT	64	0	64	0		***************************************	4			***************************************							
	\																			
No.	FILE NAME =		IGNED -		REVISEO				**************************************	CTATE OF	5		**************************************			F.A. RYE.	SEC	TION	COUNTY S	TOTAL SHEE'
	ciyyw "workypwidgir (siiki	PLOT SCALE * 100,0000 1/ In. CHE	WN -	······································	REVISED REVISED	-				STATE OF THE STATE	ILLINOIS Fransporta	SUMMARY SUMMARY					2013-	057SG	CONTRACT	50 3
1		PLDI DATE = 10/18/2013 DAT	£ -		REVISEO						 	SCALE: SHEET NO. OF	SHEETS ST	Α, 1	O STA.	FEO,	ROAD DIST. NO. 1	ILLINOIS FED. AID	PROJECT	

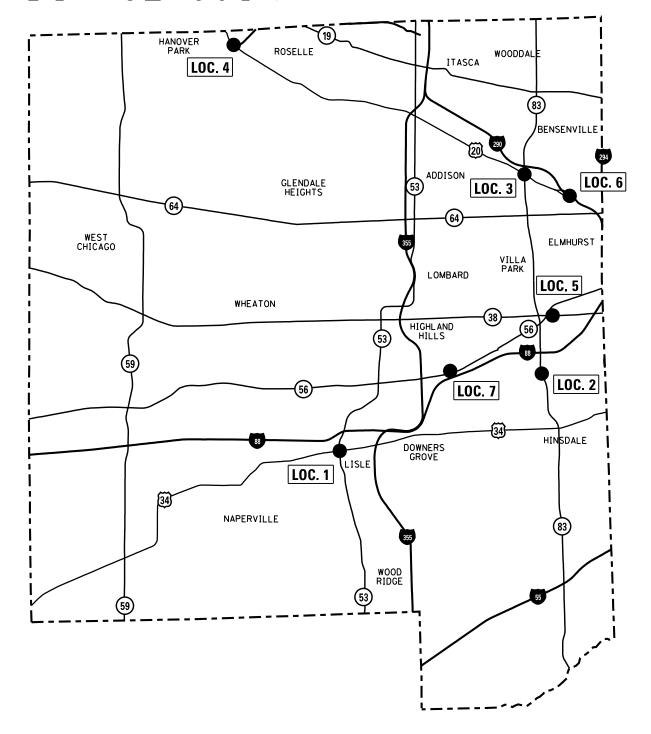


LOC. NO. COOK COUNTY LOCATIONS

- 1. US RTE 45 AND IL RTE 64
- 2. US RTE 20 AND IL RTE 59
- *3. ELGIN O'HARE EXPY AND SPRINGINSGUTH RD
- * 4. ELGIN O'HARE EXPY AND IL RTE 19
- *5. ELGIN O'HARE EXPY AND WRIGHT BLVD
- 6. IL RTE 43 (HARLEM AVE) SPUR AND 63RD ST
- 7. IL RTE 43 AND 65TH ST
- 8. IL RTE 171 AND 47TH ST
- 9. IL RTE 171 AND JOLIET RD
- 10. IL RTE 7 AND 123RD ST
- 11. BURNHAM AVE AND STATE ST
- 12. US RTE 20 AND I-294
- * DENOTES EXPRESSWAY ROUTES. ALL OTHERS ARE ARTERIAL ROUTES.

FILE NAME =	USER NAME = SMITHCJ	DESIGNED -	REVISED -				CO	OK COUNTY		F.A.	SECTION	COUNTY	TOTAL SHEET SHEETS NO.
c:\pw_work\pwidot\smithcj\d0355785\Desig	n-sht-ARS-Will.dgn	DRAWN -	REVISED -	STATE OF ILLINOIS							2013-057SG	VARIOUS	50 4
	PLOT SCALE = 100.0000 '/ in.	CHECKED -	REVISED -	DEPARTMENT OF TRANSPORTATION			LUC	CATION MAP			2010 00.00		T NO. 60X31
Default	PLOT DATE = 10/18/2013	DATE -	REVISED -		SCALE:	SHEET	OF	SHEETS STA.	TO STA.		ILLINOIS FED.	AID PROJECT	

DUPAGE COUNTY

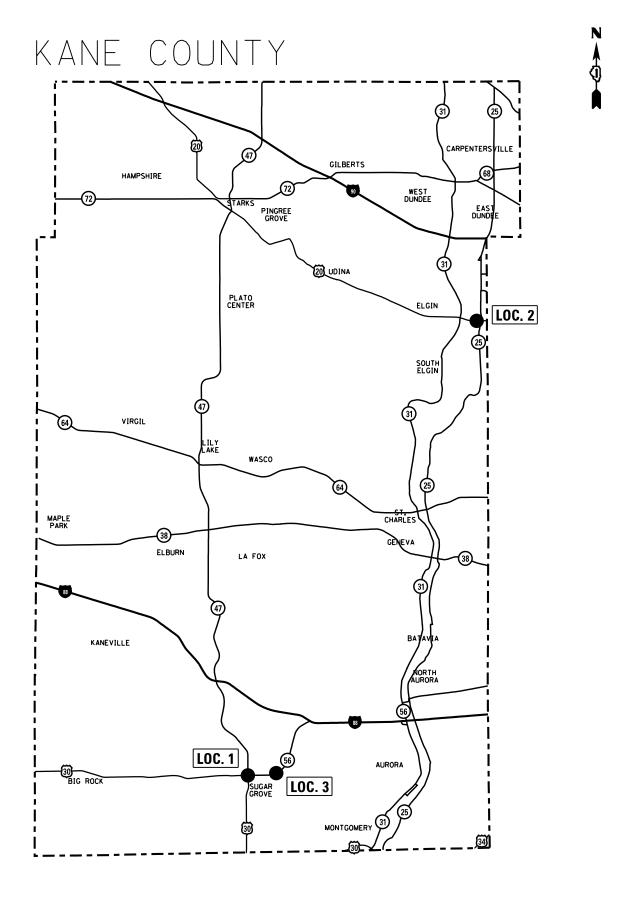


LOC. NO. DUPAGE COUNTY LOCATIONS

- 1. US RTE 34 AND IL RTE 53
- 2. IL RTE 83 AND 31ST ST
- 3. IL RTE 83 AND US RTE 20
- * 4. ELGIN O'HARE EXPY AND US RTE 20
- 5. IL RTE 38 AND IL RTE 56
- * 6. I-290 AND YORK RD
- 7. IL RTE 56 AND HIGHLAND AVE

* DENOTES EXPRESSWAY ROUTES. ALL OTHERS ARE ARTERIAL ROUTES.

FILE NAME =	USER NAME = SMITHCJ	DESIGNED -	REVISED -				DIIP	AGE COU	INTV		F.A. RTF	SECTION	COUNTY	TOTAL SHEET
c:\pw_work\pwidot\smithcj\d0355785\Desig	n-sht-ARS-Will.dgn	DRAWN -	REVISED -	STATE OF ILLINOIS						İ	11122	2013-057SG	VARIOUS	50 5
	PLOT SCALE = 100.0000 '/ in.	CHECKED -	REVISED -	DEPARTMENT OF TRANSPORTATION			LUC	ATION N	MAP					T NO. 60X31
Default	PLOT DATE = 10/18/2013	DATE -	REVISED -		SCALE:	SHEET	OF	SHEETS	STA.	TO STA.		ILLINOIS FED. A		



LOC. NO. KANE COUNTY LOCATIONS

1. US RTE 30 AND IL RTE 47

2. US RTE 20 AND GRACE ST

3. IL RTE 56 AND GALENA BLVD

FILE NAME =	USER NAME = SMITHCJ	DESIGNED -	REVISED -				ΚΔΙ	NE COUN	ITV		F.A. RTF	SECTION	COUNTY	TOTAL SHEET
c:\pw_work\pwidot\smithcj\d0355785\Desig	n-sht-ARS-Will.dgn	DRAWN -	REVISED -	STATE OF ILLINOIS						İ	11122	2013-057SG	VARIOUS	50 6
	PLOT SCALE = 100.0000 ' / in.	CHECKED -	REVISED -	DEPARTMENT OF TRANSPORTATION			LUC	ATION N	IAP					CT NO. 60X31
Default	PLOT DATE = 10/18/2013	DATE -	REVISED -		SCALE:	SHEET	0F	SHEETS	STA.	TO STA.		ILLINOIS FED. A		



36''×36''



36′′×36′′



36''×36''



R5-1

48''×48''

WRONG WAY

R5-1A

42′′×30′′

ONE WAY

R6-1L

54''×18''

ONE WAY

R6-1R

54''×18''

L																
	FILE NAME =	USER NAME = SMITHCJ	DESIGNED -	REVISED -				<u> </u>				F.A. RTF.	SECTION	COUNTY	TOTAL SHEETS	SHEET
	c:\pw_work\pwidot\smithcj\d0355785\Desig	n-sht-ARS-Will.dgn	DRAWN -	REVISED -	STATE OF ILLINOIS			010		ND.			2013-057SG	VARIOUS	50	7
		PLOT SCALE = 100.0000 '/ in.	CHECKED -	REVISED -	DEPARTMENT OF TRANSPORTATION			SIG	N LEGE	עווו				CONTRAC	T NO.	60X31
L	Default	PLOT DATE = 10/18/2013	DATE -	REVISED -		SCALE:	SHEET	OF	SHEETS	STA.	TO STA.		ILL INOIS FEE	. AID PROJECT		

COOK COUNTY	SIGN PAN	IEL TYPE 2							SIGN P	ANEL TY	PE 1											
	DO NO	ΓENTER 5-1)		SIGN 1-1)		IG WAY -1A)		WAY 5-1L)		WAY -1R)	TU	RIGHT RN 3-1)	NO I TU (R3	RN	RETRORE SIGN SU PA		STEEL	COPING L SIGN PORT	BASE FOR TELESCOPING STEEL SIGN SUPPORT	REMOVE SIGN ASSEMBLY TYPE A	REMOVE SIGN PANEL TYPE 1	RELOCATE SIGN PANEI TYPE 1
	QTY	SQ FT	QTY	SQ FT	QTY	SQ FT	QTY	SQ FT	QTY	SQ FT	QTY	SQ FT	QTY	SQ FT	QTY	SQ FT	QTY/T	OTAL FT	EA	EA	SQ FT	SQ FT
US RTE 45 SB TO IL RTE 64 WB (LOC. 1)	2	32	0	0	1	8.75	2	13.5	2	13.5	0	0	0	0	5	4.17	5	85	0	1	9	0
US RTE 45 SB TO IL RTE 64 EB (LOC. 1)	2	32	0	0	1	8.75	2	13.5	2	13.5	0	0	0	0	5	4.17	5	85	0	0	0	0
US RTE 45 NB TO IL RTE 64 WB (LOC. 1)	2	32	0	0	1	8.75	2	13.5	2	13.5	0	0	0	0	5	4.17	5	85	0	0	0	0
US RTE 20 EB TO IL RTE 59 (LOC. 2)	0	0	0	0	2	17.5	1	6.75	1	6.75	0	0	0	0	2	1.67	2	30	0	0	0	0
US RTE 20 WB TO IL RTE 59 (LOC. 2)	0	0	0	0	2	17.5	1	6.75	1	6.75	0	0	0	0	2	1.67	2	30	0	0	0	0
ELGIN O'HARE EXPY WB TO SPRINGINSGUTH RD (LOC. 3)	0	0	0	0	2	17.5	2	13.5	2	13.5	1	9	2	18	2	1.67	2	30	0	0	13.5	0
ELGIN O'HARE EXPY EB TO SPRINGINSGUTH RD (LOC. 3)	2	32	0	0	2	17.5	2	13.5	2	13.5	1	9	2	18	5	4.17	7	101	1	0	31.5	0
ELGIN O'HARE EXPY WB TO IL RTE 19 (LOC. 4)	0	0	0	0	2	17.5	2	13.5	2	13.5	0	0	0	0	6	5.00	4	62	0	1	0	0
ELGIN O'HARE EXPY EB TO IL RTE 19 (LOC. 4)	0	0	0	0	2	17.5	2	13.5	2	13.5	0	0	1	9	6	5.00	4	62	0	0	13.5	0
ELGIN O'HARE EXPY WB TO WRIGHT BLVD (LOC. 5)	0	0	0	0	2	17.5	2	13.5	2	13.5	1	9	2	18	2	1.67	3	44	0	1	0	0
IL RTE 43 (HARLEM AVE) SPUR TO 63RD ST (LOC. 6)	2	32	0	0	2	17.5	2	13.5	2	13.5	0	0	1	9	6	5.00	7	100	2	2	9	0
IL RTE 43 SB TO 65TH ST (LOC. 7)	2	32	0	0	4	35	2	13.5	2	13.5	1	9	1	9	4	3.33	5	65	2	0	18	0
IL RTE 171 SB TO 47TH ST (LOC. 8)	0	0	0	0	0	0	3	20.25	3	20.25	1	9	0	0	0	0.00	1	15	0	0	0	0
47TH ST TO IL RTE 171 SB (LOC. 8)	2	32	0	0	2	17.5	2	13.5	2	13.5	0	0	0	0	4	3.33	4	65	0	0	0	0
IL RTE 171 NB TO 47TH ST (LOC. 8)	2	32	0	0	4	35	2	13.5	2	13.5	0	0	1	9	8	6.67	9	130	2	2	0	0
IL RTE 171 NEB TO JOLIET RD (LOC. 9)	2	32	0	0	4	35	2	13.5	2	13.5	0	0	0	0	6	5.00	6	100	0	1	0	0
123RD ST TO IL RTE 7 NEB (LOC. 10)	0	0	0	0	0	0	0	0	0	0	0	0	0	0	0	0.00	0	0	0	0	0	0
IL RTE 7 SWB TO 123RD ST (LOC. 10)	0	0	0	0	2	17.5	0	0	0	0	0	0	0	0	2	1.67	2	30	0	0	0	0
IL RTE 7 NEB TO 123RD ST (LOC. 10)	2	32	0	0	2	17.5	1	6.75	0	0	0	0	0	0	4	3.33	4	60	1	0	9	0
BURNHAM AVE SB TO STATE ST (LOC. 11)	0	0	0	0	1	8.75	1	6.75	1	6.75	0	0	0	0	1	0.83	1	15	0	0	0	0
BURNHAM AVE NB TO STATE ST (LOC. 11)	0	0	0	0	1	8.75	1	6.75	1	6.75	0	0	0	0	1	0.83	1	15	0	0	0	0
US RTE 20 TO I-294 NB (LOC. 12)	1	16	0	0	2	17.5	1	6.75	1	6.75	0	0	0	0	4	3.33	4	55	0	0	9	0
TOTAL	21	336	0	0	41	358.8	35	236.3	34	229.5	5	45	10	90	80	66.67	83	1264	8	8	112.5	0

NOTE: RETROREFLECTIVE SIGN PANEL SHALL BE USED ON SIGN SUPPORTS FOR 'DO NOT ENTER' AND 'WRONG WAY' SIGNS

FILE NAME =	USER NAME = SMITHCJ	DESIGNED -	REVISED -			COOK COUNTY	F	F.A. RTF	SECTION	COUNTY	TOTAL S SHEETS	HEET
c:\pw_work\pwidot\smithcj\d0355785\Des	ign-sht-ARS-Will.dgn	DRAWN -	REVISED -	STATE OF ILLINOIS			⊢ ⊢		2013-057SG	VARIOUS	50	8
	PLOT SCALE = 100.0000 ' / in.	CHECKED -	REVISED -	DEPARTMENT OF TRANSPORTATION		SIGN SCHEDULE OF QUANTITIES		I	2010 00.00	CONTRACT	NO. 60	X31
Default	PLOT DATE = 10/18/2013	DATE -	REVISED -		SCALE:	SHEET OF SHEETS STA. TO STA	۸. –		ILLINOIS FED. A			

DUPAGE COUNTY	SIGN PAI	NEL TYPE 2							SIGN P	ANELTY	PE 1											
		T ENTER 5-1)		P SIGN 1-1)		NG WAY 5-1A)		WAY -1L)		WAY 5-1R)	TU	RIGHT RN 3-1)		LEFT IRN 3-2)	RETRORE SIGN SU PAI	JPPORT	STEEL	COPING SIGN PORT	BASE FOR TELESCOPING STEEL SIGN SUPPORT	REMOVE SIGN ASSEMBLY TYPE A	REMOVE SIGN PANEL TYPE 1	RELOCATE SIGN PANEL TYPE 1
	QTY	SQ FT	QTY	SQ FT	QTY	SQ FT	QTY	SQ FT	QTY	SQ FT	QTY	SQ FT	QTY	SQ FT	QTY	SQ FT	QTY/T0	OTAL FT	EA	EA	SQ FT	SQ FT
EB US RTE 34 TO IL RTE 53 (LOC. 1)	3	48	0	0	4	35	1	6.75	1	6.75	0	0	0	0	8	6.67	7	95	0	1	8.75	9
WB US RTE 34 TO IL RTE 53 (LOC. 1)	3	48	0	0	4	35	1	6.75	1	6.75	0	0	0	0	8	6.67	8	110	0	1	9	0
SB IL RTE 83 TO 31ST ST (LOC. 2)	3	48	0	0	2	17.5	3	20.25	3	20.25	0	0	0	0	10	8.33	8	84	0	1	24	0
NB IL RTE 83 TO 31ST ST (LOC. 2)	3	48	0	0	2	17.5	2	13.5	2	13.5	0	0	0	0	9	7.50	7	77	2	0	33	0
SB IL RTE 83 TO US RTE 20 (LOC. 3)	2	32	0	0	2	17.5	2	13.5	2	13.5	0	0	0	0	7	5.83	6	61	3	0	9	0
NB IL RTE 83 TO US RTE 20 (LOC. 3)	2	32	0	0	4	35	2	13.5	2	13.5	0	0	0	0	6	5.00	6	61	2	0	8.75	0
WB ELGIN O'HARE EXPY TO US RTE 20 (LOC. 4)	0	0	0	0	2	17.5	2	13.5	2	13.5	1	9	0	0	6	5.00	4	59	0	0	0	0
WB IL RTE 38 TO IL RTE 56 (LOC. 5)	2	32	0	0	2	17.5	2	13.5	2	13.5	0	0	0	0	8	6.67	6	66	0	1	22.5	0
EB I-290 TO YORK RD (LOC. 6)	0	0	0	0	0	0	1	6.75	1	6.75	0	0	0	0	11	9.17	1	14	0	0	0	0
IL RTE 56 TO HIGHLAND AVE (LOC. 7)	4	64	0	0	4	35	4	27	4	27	0	0	0	0	12	10.00	12	122	4	0	9	0
TOTAL	22	352	0	0	26	227.5	20	135	20	135	1	9	0	0	85	70.83	65	749	11	4	124	9

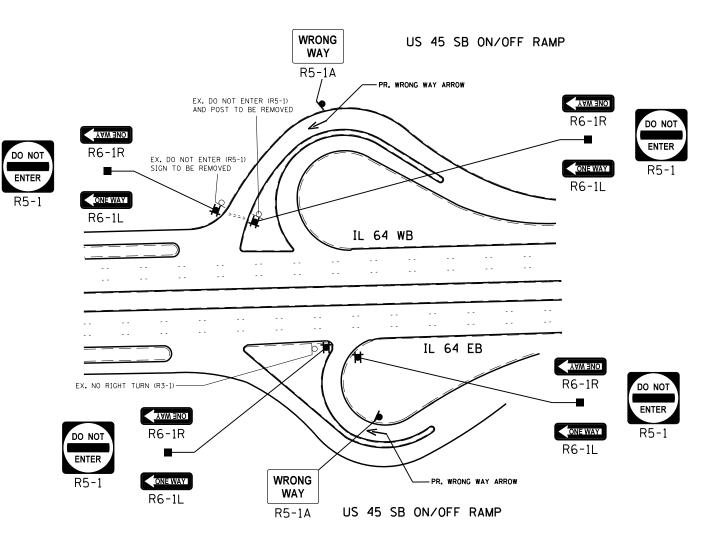
NOTE: RETROREFLECTIVE SIGN PANEL SHALL BE USED ON SIGN SUPPORTS FOR 'DO NOT ENTER' AND 'WRONG WAY' SIGNS

FILE NAME =	USER NAME = SMITHCJ	DESIGNED -	REVISED -				DIIP	AGE COU	NTV		F.A.	SECTION	COUNTY	TOTAL S	I
c:\pw_work\pwidot\smithcj\d0355785\Desig	n-sht-ARS-Will.dgn	DRAWN -	REVISED -	STATE OF ILLINOIS		010					14124	2013-057SG	VARIOUS	50	9
	PLOT SCALE = 100.0000 '/ in.	CHECKED -	REVISED -	DEPARTMENT OF TRANSPORTATION		SIG	IN SCHED	OLE OF	QUANTITIES			20.0 00.00	CONTRAC	T NO. 60)X31
Default	PLOT DATE = 10/18/2013	DATE -	REVISED -		SCALE:	SHEET	OF	SHEETS	STA.	TO STA.		ILL INDIS FED.	AID PROJECT	- 1101 00	

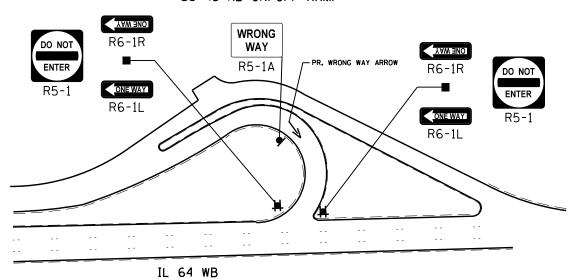
KANE COUNTY	SIGN PAN	NEL TYPE 2							SIGN P	ANELT	/PE 1											
		T ENTER 5-1)		SIGN 1-1)		IG WAY -1A)		: WAY 5-1L)		WAY 5-1R)	TL	RIGHT JRN 3-1)		LEFT IRN 3-2)	RETRORE SIGN SU PAI	JPPORT	TELESC STEEL SUPF		BASE FOR TELESCOPING STEEL SIGN SUPPORT	REMOVE SIGN ASSEMBLY TYPE A	REMOVE SIGN PANEL TYPE 1	RELOCATE SIGN PANEL TYPE 1
	QTY	SQ FT	QTY	SQ FT	QTY	SQ FT	QTY	SQ FT	QTY	SQ FT	QTY	SQ FT	QTY	SQ FT	QTY	SQ FT	QTY/TO	TAL FT	EA	EA	SQ FT	SQ FT
WB US RTE 30 TO IL RTE 47 (LOC. 1)	0	0	1	9	2	17.5	2	13.5	2	13.5	0	0	1	9	4	3.33	4	56	1	0	0	18
EB US RTE 20 TO GRACE ST (LOC. 2)	0	0	0	0	2	17.5	0	0	0	0	0	0	0	0	4	3.33	2	30	0	0	0	0
WB US RTE 20 TO GRACE ST (LOC. 2)	0	0	0	0	2	17.5	0	0	0	0	0	0	0	0	4	3.33	1	15	0	0	8.75	0
EB IL RTE 56 TO GALENA BLVD (LOC. 3)	1	16	0	0	2	17.5	2	13.5	2	13.5	1	9	1	9	7	5.83	5	67	2	0	0	0
WB IL RTE 56 TO GALENA BLVD (LOC. 3)	1	16	0	0	2	17.5	2	13.5	2	13.5	0	0	2	18	7	5.83	3	43	1	0	0	0
TOTAL	2	32	1	9	10	87.5	6	40.5	6	40.5	1	9	4	36	26	21.67	15	211	4	0	8.75	18

NOTE: RETROREFLECTIVE SIGN PANEL SHALL BE USED ON SIGN SUPPORTS FOR 'DO NOT ENTER' AND 'WRONG WAY' SIGNS

FILE NAME =	USER NAME = SMITHCJ	DESIGNED -	KEAIZED -				KANE (COLIN.	ΓΥ		RTF.	SECTION	COUNTY	SHEETS	٧ <u>.</u>
c:\pw_work\pwidot\smithcj\d0355785\Desig	n-sht-ARS-Will.dgn	DRAWN -	REVISED -	STATE OF ILLINOIS		0101						2013-057SG	VARIOUS	50	10
	PLOT SCALE = 100.0000 ' / in.	CHECKED -	REVISED -	DEPARTMENT OF TRANSPORTATION		SIGN	N SCHEDULE	UF	JUANTITIES			2010 00100	CONTRAC	CT NO. 602	x31
Default	PLOT DATE = 10/18/2013	DATE -	REVISED -		SCALE:	SHEET	OF S	HEETS	STA.	TO STA.		ILLINOIS FED.	AID PROJECT		-



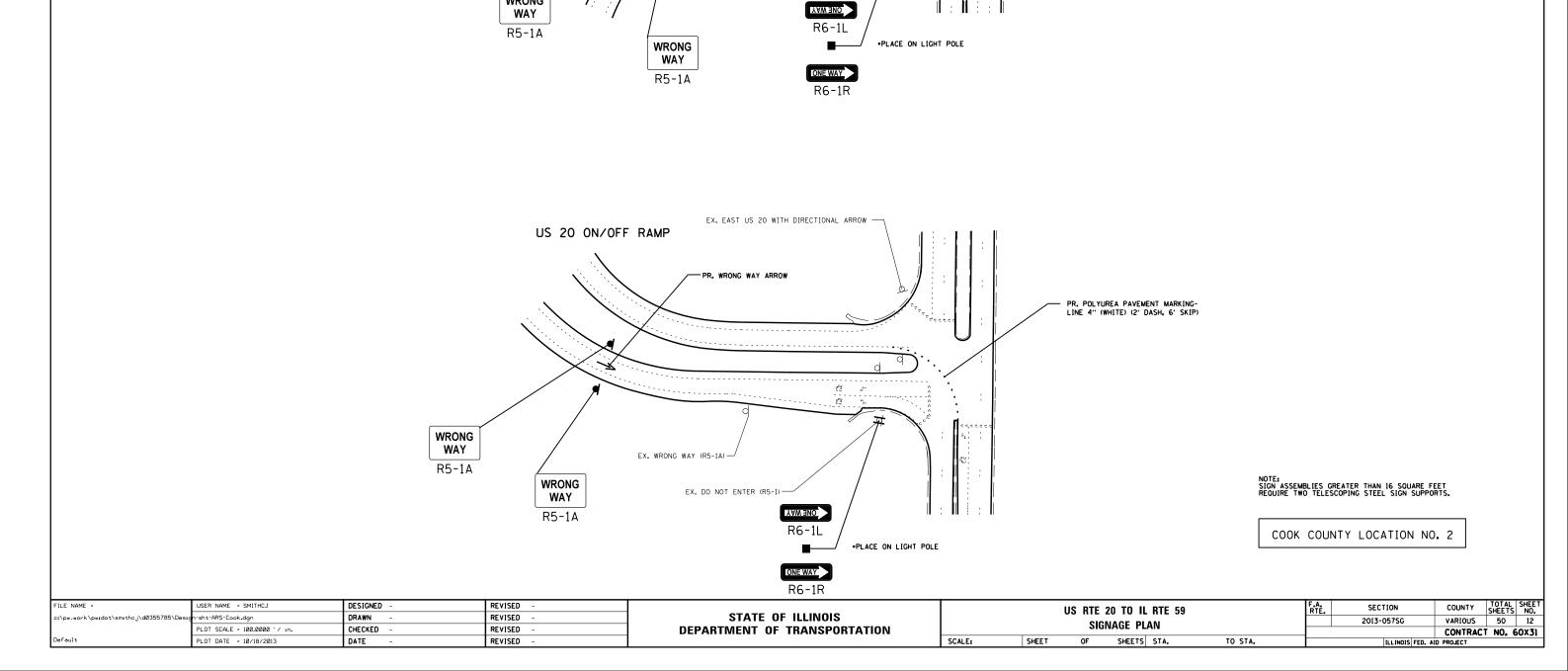
US 45 NB ON/OFF RAMP

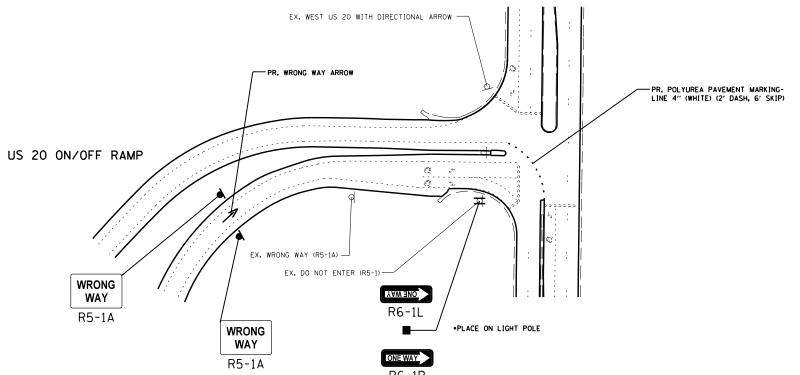


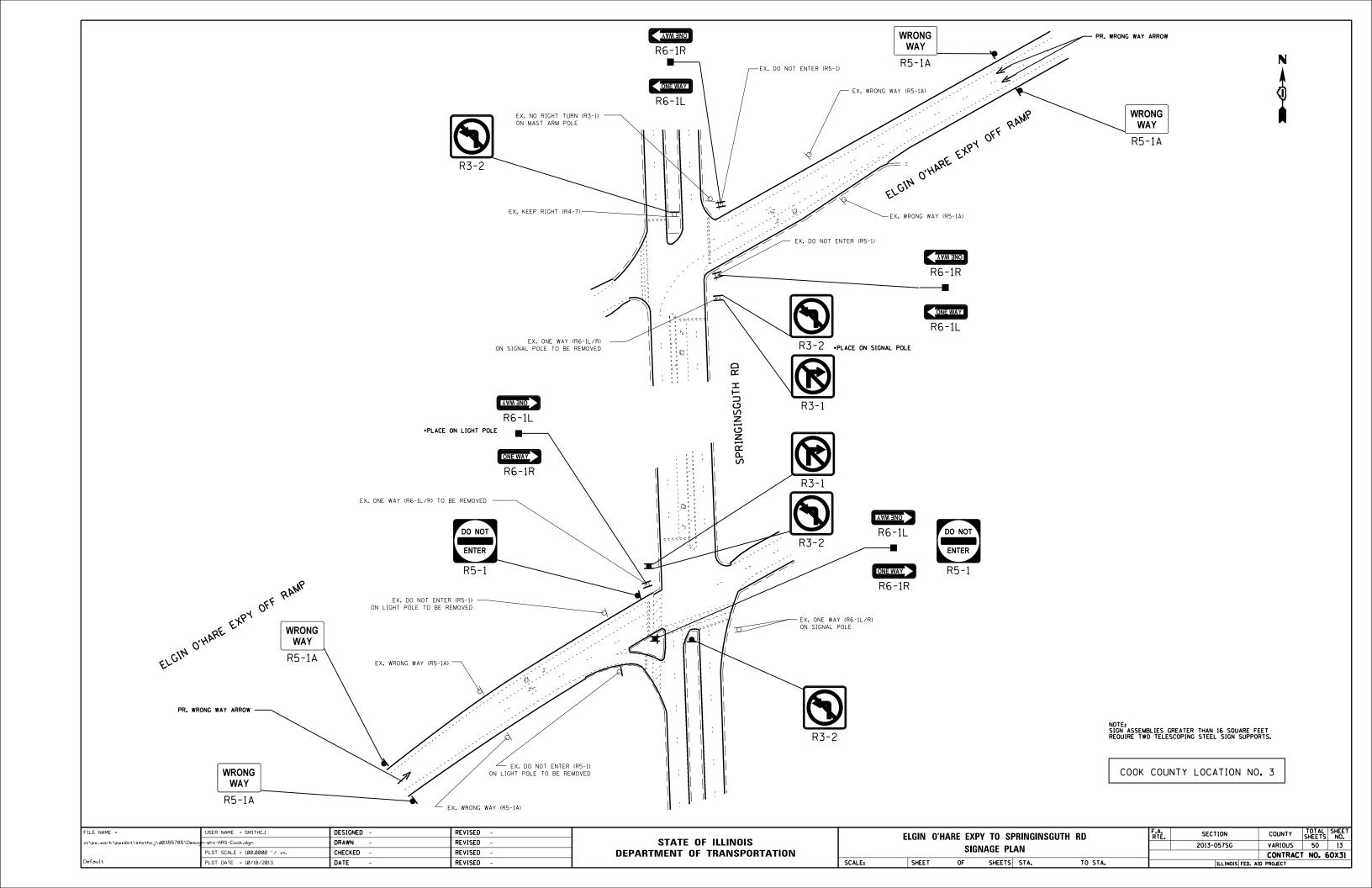
NOTE: SIGN ASSEMBLIES GREATER THAN 16 SQUARE FEET REQUIRE TWO TELESCOPING STEEL SIGN SUPPORTS.

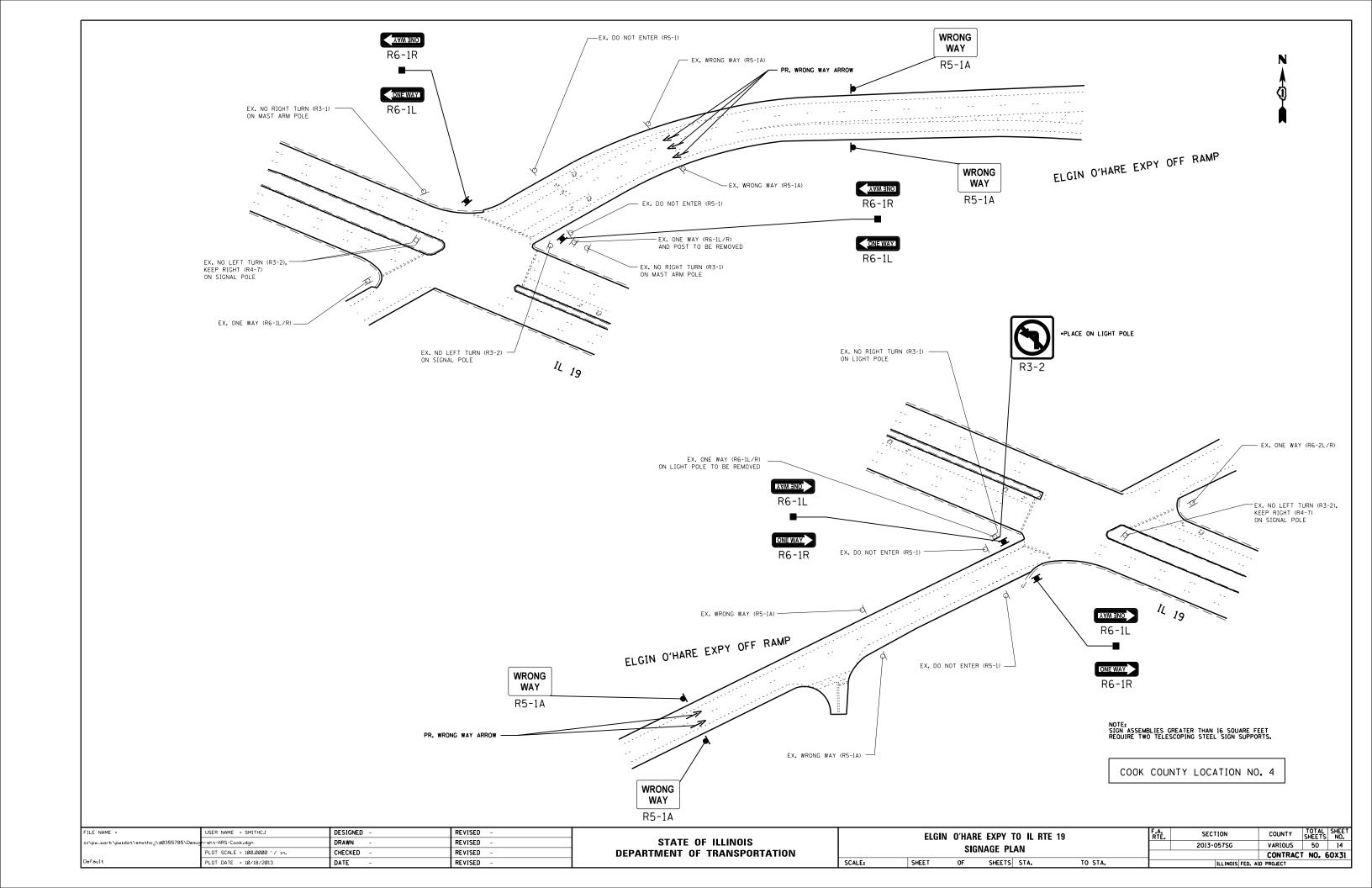
COOK COUNTY LOCATION NO. 1

FILE NAME =	USER NAME = SMITHCJ	DESIGNED -	REVISED -				US RTE 4	45 TO II	RTF 64		F.A. RTF.	SECTION	COUNTY	TOTAL SHEET
c:\pw_work\pwidot\smithcj\d0355785\Desi	gn-sht-ARS-Cook.dgn	DRAWN -	REVISED -	STATE OF ILLINOIS						ľ	1,1,2	2013-057SG	VARIOUS	50 11
	PLOT SCALE = 100.0000 ' / in.	CHECKED -	REVISED -	DEPARTMENT OF TRANSPORTATION			SIGN	NAGE PL	AIN	ľ				CT NO. 60X31
Default	PLOT DATE = 10/18/2013	DATE -	REVISED -		SCALE:	SHEET	OF	SHEETS	STA.	TO STA.		ILLINOIS FED. A		

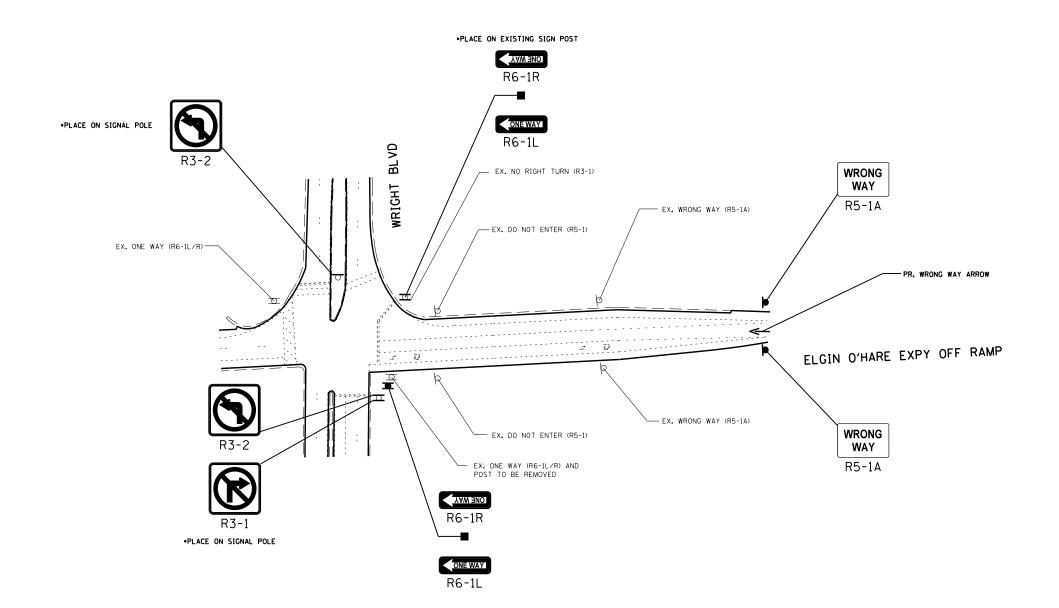




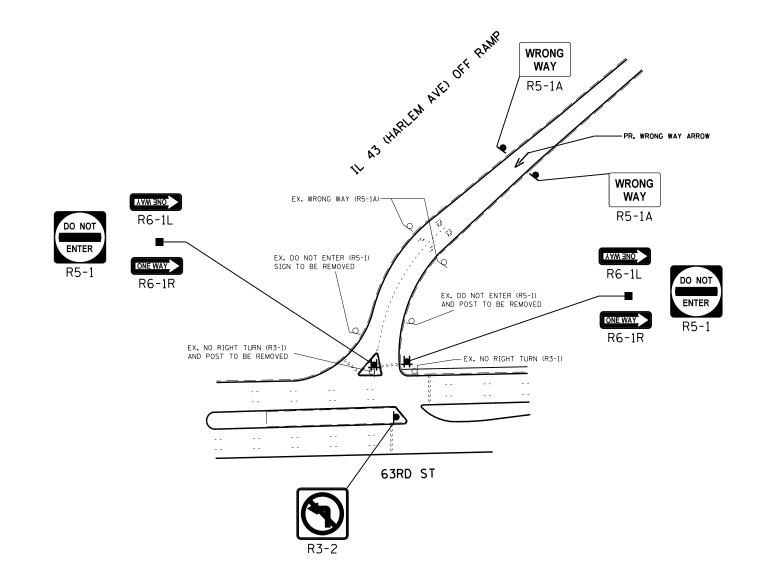




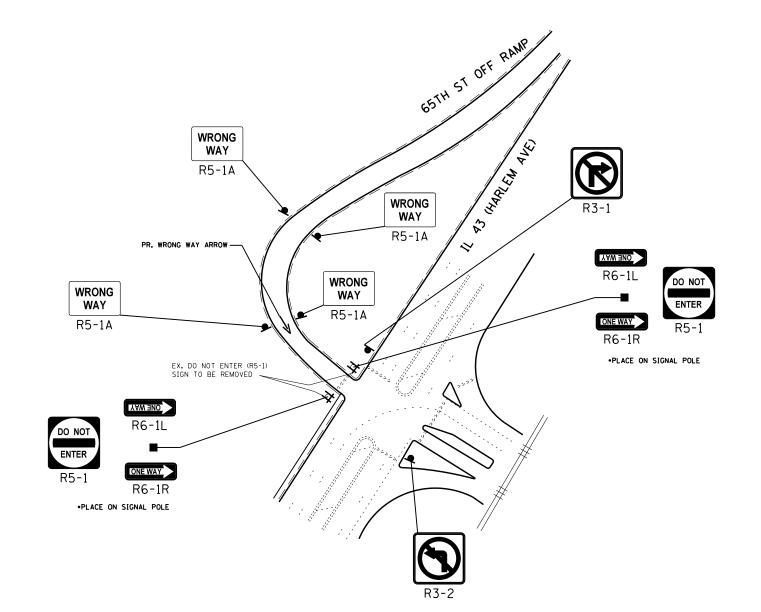
FILE NAME =	USER NAME = SMITHCJ	DESIGNED -	REVISED -			ELGIN O'H.	ARF FXP	WR '	TO WRIGH	IT RIVD	l'rife.	SECTION	COUNTY	SHEETS N	NO. I
c:\pw_work\pwidot\smithcj\d0355785\Desig	n-sht-ARS-Cook.dgn	DRAWN -	REVISED -	STATE OF ILLINOIS		LEGIN OIL				II DEVD		2013-057SG	VARIOUS	50	15
	PLOT SCALE = 100.0000 '/ in.	CHECKED -	REVISED -	DEPARTMENT OF TRANSPORTATION			SIGN	AGE PL	AN		\vdash			T NO. 60X	X31
Default	PLOT DATE = 10/18/2013	DATE -	REVISED -		SCALE:	SHEET	OF	SHEETS	STA.	TO STA.		ILLINOIS FED	. AID PROJECT		

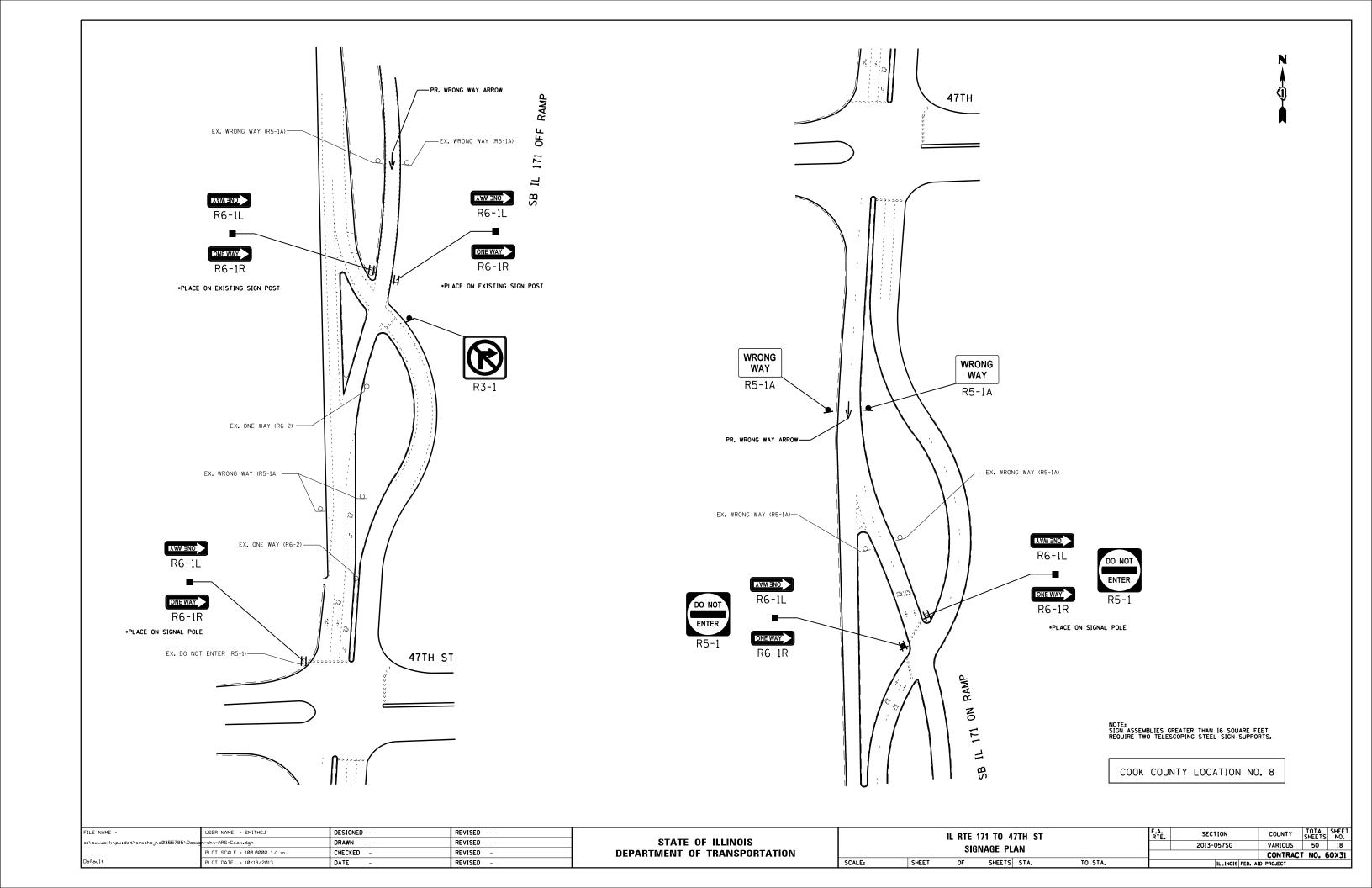


c:\pw_work\pwidot\smithc]\d0355785\Design-sht-ARS-Cook.dgn	COUNTY TOTAL SHEETS	SECTION COU	A.	O 63RD ST	PIIR TO	AVF) S	AARI FIV	- //3 //	II RTF			REVISED -	DESIGNED -	USER NAME = SMITHCJ	FILE NAME =	
PLOT SCALE = 100.0000 1/ In. CHECKED - REVISED - DEPARTMENT OF TRANSPORTATION SIGNAGE FLAN	VARIOUS 50	2013-057SG VAR		, 63115 61				- 75 (1				REVISED -	DRAWN -	gn-sht-ARS-Cook.dgn	c:\pw_work\pwidot\smithcj\d0355785\Desig	
DEFAITMENT OF TRANSPORT	CONTRACT NO. 6	100			AN	NAGE PL	310				DEPARTMENT OF TRANSPORTATION	REVISED -	CHECKED -	PLOT SCALE = 100.0000 ' / 10.		
Default PLOT DATE = 10/18/20/13 DATE - REVISED - SCALE: SHEET OF SHEETS STA. TO STA. ILLIN		ILLINOIS FED. AID PROJE		TO STA.	STA.	SHEETS	OF	T	SHEET	SCALE:		REVISED -	DATE -	PLOT DATE = 10/18/2013	Default	

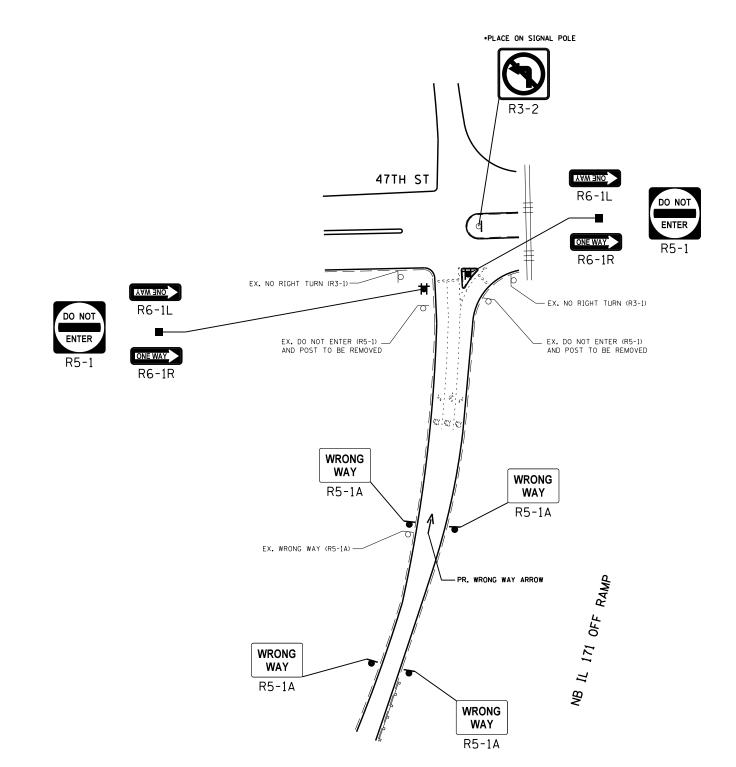


	FILE NAME =	USER NAME = SMITHCJ	DESIGNED -	REVISED -				II RTE /	43 TO 65TH ST		F.A. RTÉ.	SECTION	COUNTY	TOTAL SHEET
PLOT SCALE = 100.00000 1/ 1n. CHECKED - REVISED - DEPARTMENT OF TRANSPORTATION SIGNAGE PLAN CONTRACT NO.	c:\pw_work\pwidot\smithcj\d0355785\Desig	n-sht-ARS-Cook.dgn									1012	2013-057SG	VARIOUS	50 17
		PLOT SCALE = 100.0000 '/ in.	CHECKED -	REVISED -	DEPARTMENT OF TRANSPORTATION				TAGE FLAIN		_		CONTRAC	T NO. 60X31
Defoult PLOT DATE = 10/18/2013 DATE - REVISED - REVISED - SCALE: SHEET OF SHEETS STA. TO STA. ILLINOIS FED. AID PROJECT	Default	PLOT DATE = 10/18/2013	DATE -	REVISED -		SCALE:	SHEET	OF	SHEETS STA.	TO STA.		ILLINOIS FED.	AID PROJECT	

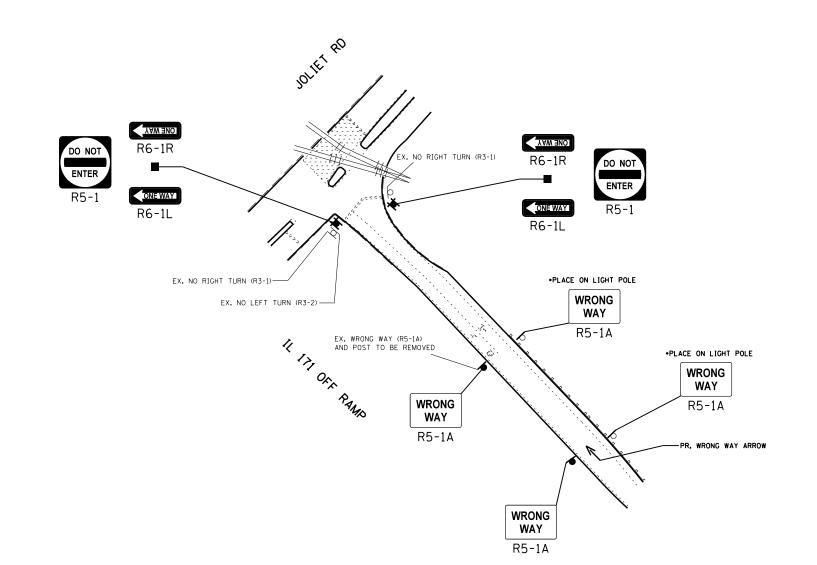


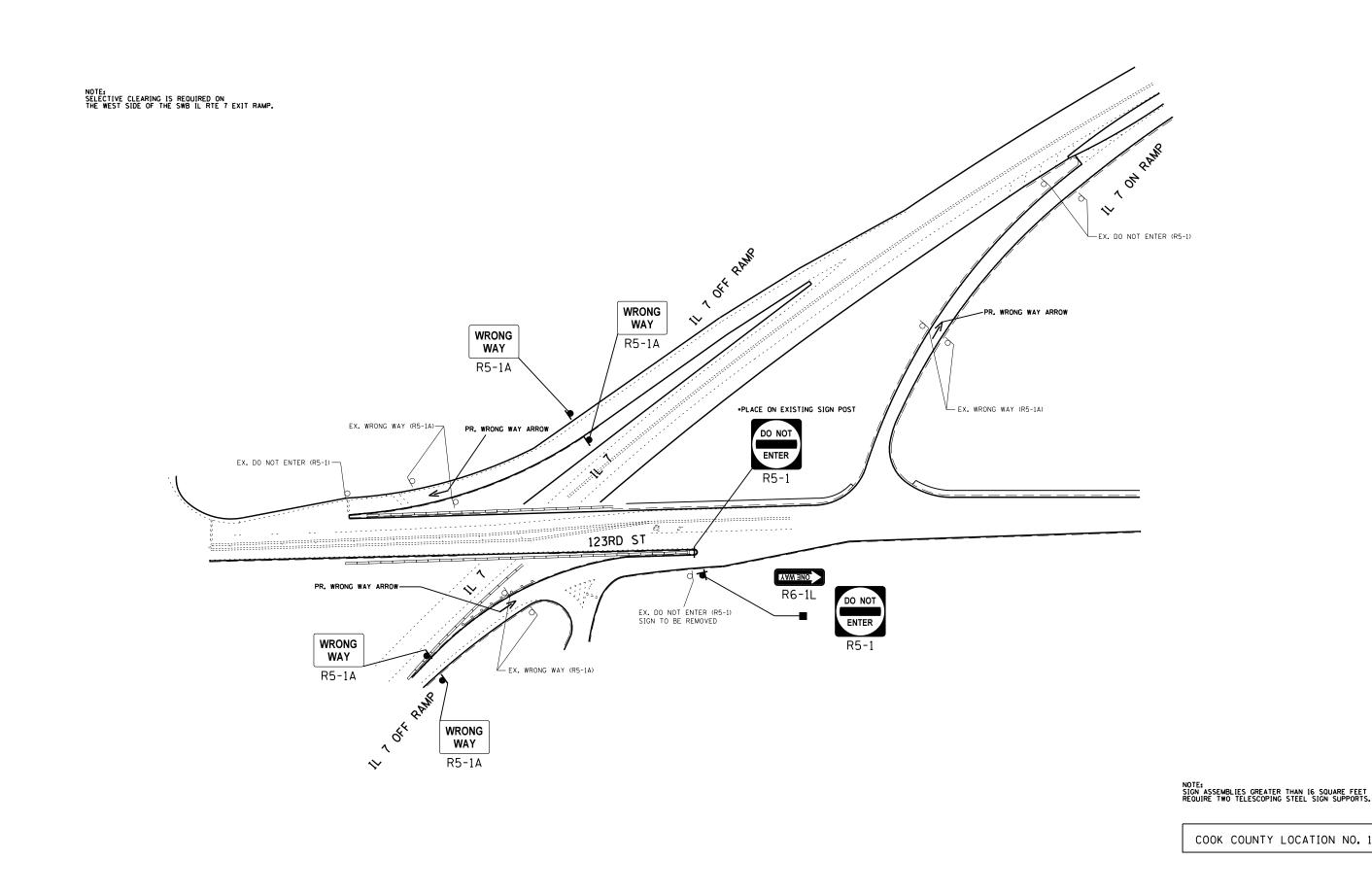


FILE NAME =	USER NAME = SMITHCJ	DESIGNED -	REVISED -				II RTF	171 TO 4	7TH ST		F.A.	SECTION	COUNTY	TOTAL	SHEET
c:\pw_work\pwidot\smithcj\d0355785\Desig	n-sht-ARS-Cook.dgn	DRAWN -	REVISED -	STATE OF ILLINOIS								2013-057SG	VARIOUS	50	19
	PLOT SCALE = 100.00000 '/ in.	CHECKED -	REVISED -	DEPARTMENT OF TRANSPORTATION			SIG	GNAGE PL	AN				CONTRAC	T NO. f	50X31
Default	PLOT DATE = 10/18/2013	DATE -	REVISED -		SCALE:	SHEET	OF	SHEETS	STA.	TO STA.		ILLINOIS FED. A			
			•												



FILE NAME =	USER NAME = SMITHCJ	DESIGNED -	REVISED -			ī	II RTF 1	71 TO 10	DLIET RD		F.A.	SECTION	COUNTY	TOTAL SHEETS	SHEET
c:\pw_work\pwidot\smithcj\d0355785\Desi	gn-sht-ARS-Cook.dgn	DRAWN -	REVISED -	STATE OF ILLINOIS		•					1,,,,,,	2013-057SG	VARIOUS	50	20
	PLOT SCALE = 100.0000 ' / in.	CHECKED -	REVISED -	DEPARTMENT OF TRANSPORTATION			310	NAGE PL	.AN				CONTRAC	CT NO. 6	60X31
Default	PLOT DATE = 10/18/2013	DATE -	REVISED -		SCALE:	SHEET	OF	SHEETS	STA.	TO STA.		ILLINOIS FED.	AID PROJECT		
				•		'			•						





STATE OF ILLINOIS

DEPARTMENT OF TRANSPORTATION

FILE NAME =

DESIGNED -

CHECKED -

DRAWN

DATE

-sht-ARS-Cook.dgn

PLOT DATE = 10/18/2013

REVISED

REVISED

REVISED

REVISED

COOK COUNTY LOCATION NO. 10

IL RTE 7 TO 123RD ST

SIGNAGE PLAN

SHEETS STA.

TO STA.

0F

SCALE:

SHEET

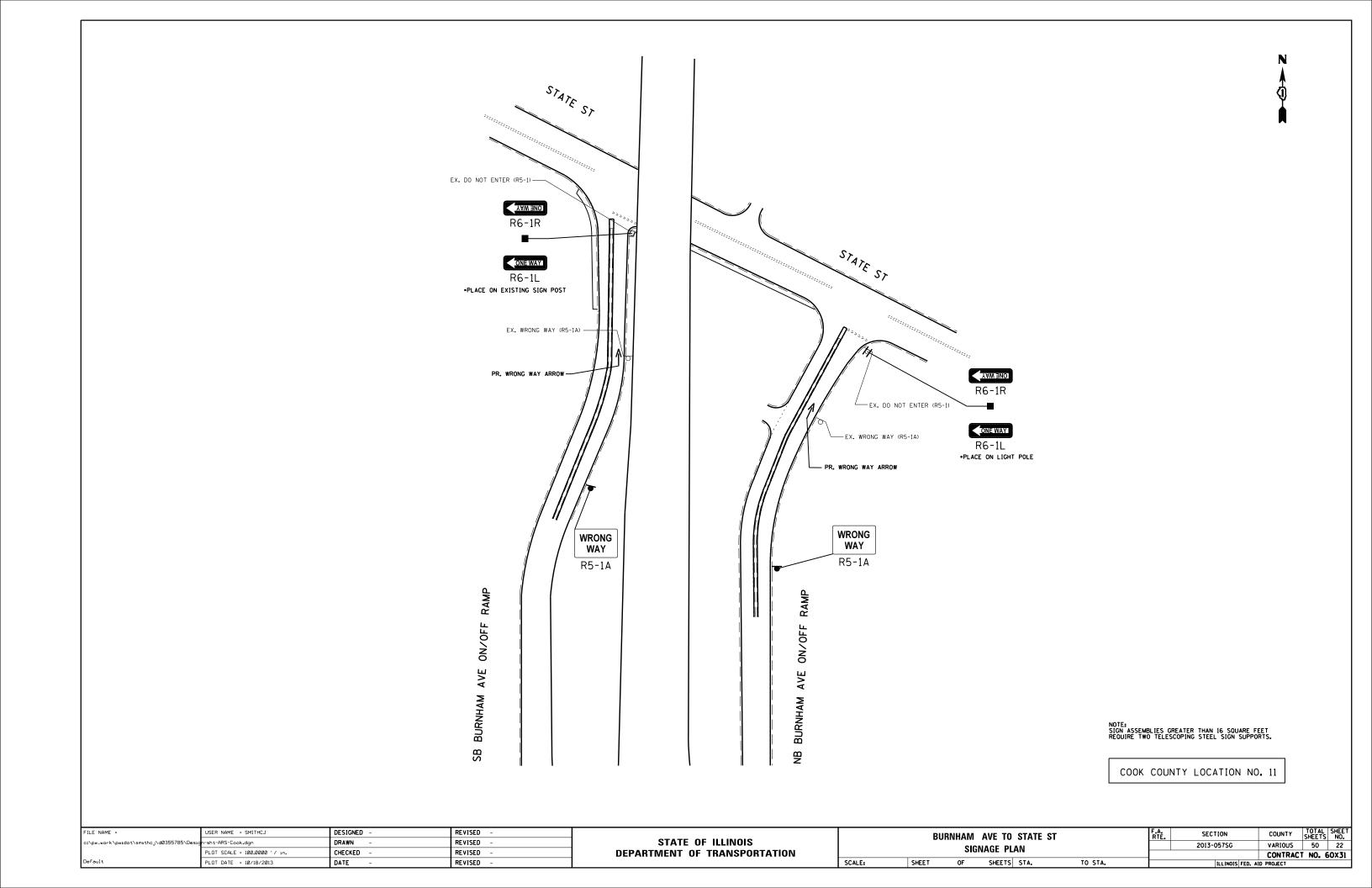
SECTION

2013-057SG

 COUNTY
 TOTAL SHEET NO.

 VARIOUS
 50
 21

 CONTRACT
 NO.
 60X31



										СО	OK COUNT	Y LOCATION	NO. 12
											I =		
FILE NAME =	USER NAME = SMITHCJ	DESIGNED -	REVISED -				US R	TE 20 TO	I_294		F.A. RTE.	SECTION	COUNTY TOTAL SH
c:\pw_work\pwidot\smithcj\d0355785\Desig	n-sht-ARS-Cook.dgn	DRAWN -	REVISED -	STATE OF ILLINOIS								2013-057SG	VARIOUS 50 2
	PLOT SCALE = 100.0000 ' / in.	CHECKED -	REVISED -	DEPARTMENT OF TRANSPORTATION			210	GNAGE PL	LAN				CONTRACT NO. 60X
	PLOT DATE = 10/18/2013	DATE -	REVISED -		SCALE:	SHEET	OF	SHEETS	CT.	TO STA.			AID PROJECT

R6-1L

R6-1R

US 20

WRONG WAY R5-1A

PR. WRONG WAY ARROW

EX. DO NOT ENTER (R5-1) SIGN TO BE REMOVED

> WRONG WAY R5-1A

> > I-294 NB ON RAMP

		DESIGNED -	REVISED -								l'effe.	SECTION	COUNTY	SHEETS	SHEET
c:\pw_work\pwidot\smithcj\d0355785	5\Design-sht-ARS-DuPage.dgn	DRAWN -	REVISED -	STATE OF ILLINOIS		EASTB0	OUND U	S RTE 3	4 TO IL R	TE 53	1,1,2	2013-057SG	VARIOUS	50	24
	PLOT SCALE = 100.0000 '/ in.	CHECKED -	REVISED -	DEPARTMENT OF TRANSPORTATION								2010 00.00	CONTRAC	T NO.	
Default	PLOT DATE = 10/18/2013	DATE -	REVISED -		SCALE:	SHEET	OF	SHEETS	S STA.	TO STA.		ILLINOIS FED. A			

NOTE: SIGN ASSEMBLIES GREATER THAN 16 SQUARE FEET REQUIRE 2 TELESCOPING STEEL SIGN SUPPORTS.

R5-1A US RIE 34 ENTRANCE RAMP RTE 53 R5-1 US RIE 34 EXIT RAMP -EX. EAST US 34 WITH DIRECTIONAL ARROW WRONG -EX. KEEP RIGHT (R4-7) WAY R5-1A PR. THERMOPLASTIC PAVEMENT MARKING - LINE 4" (WHITE) (2" DASH, 6" SKIP) EX. WRONG WAY (R5-1A) TO BE REMOVED WRONG WAY R5-1A EX. RIGHT TURN ONLY SIGN TO BE RELOCATED TO NEW POST EX. DO NOT ENTER (R5-1) AND POST TO BE REMOVED YAW END. NOTE: SELECTIVE CLEARING IS REQUIRED ON THE SOUTH SIDE OF THE EB US RTE 34 EXIT RAMP. R6-1L

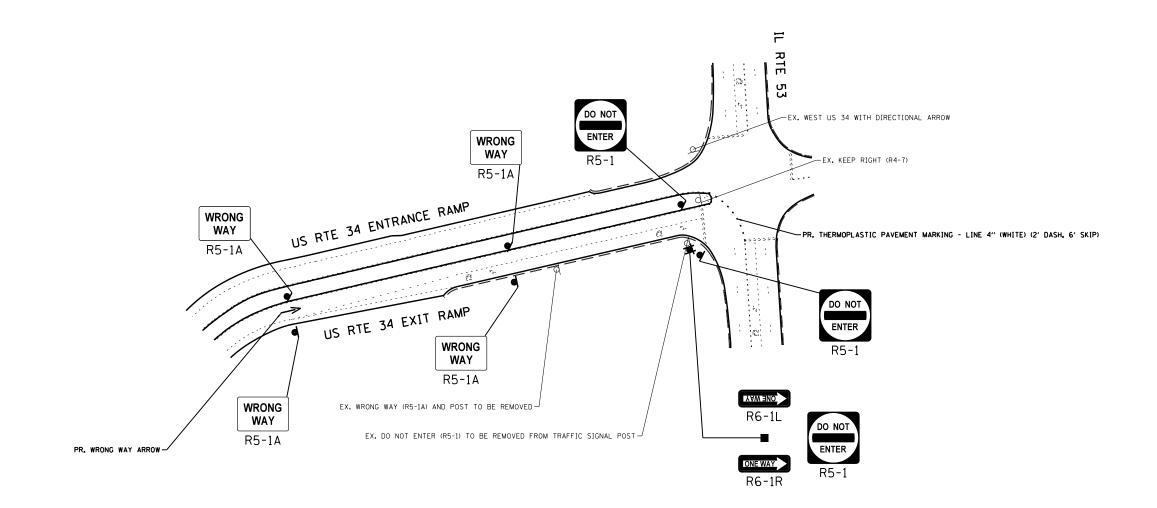
WRONG

WAY

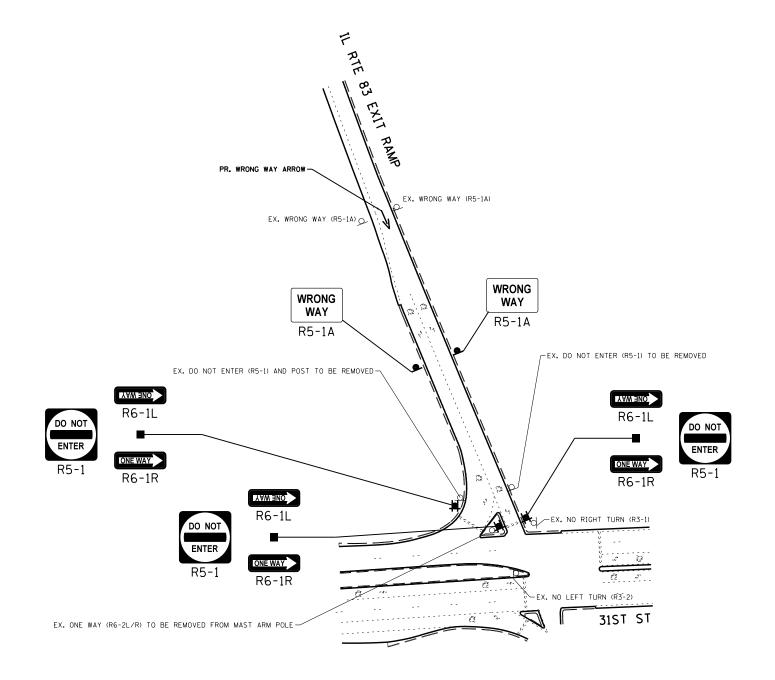
WRONG

WAY

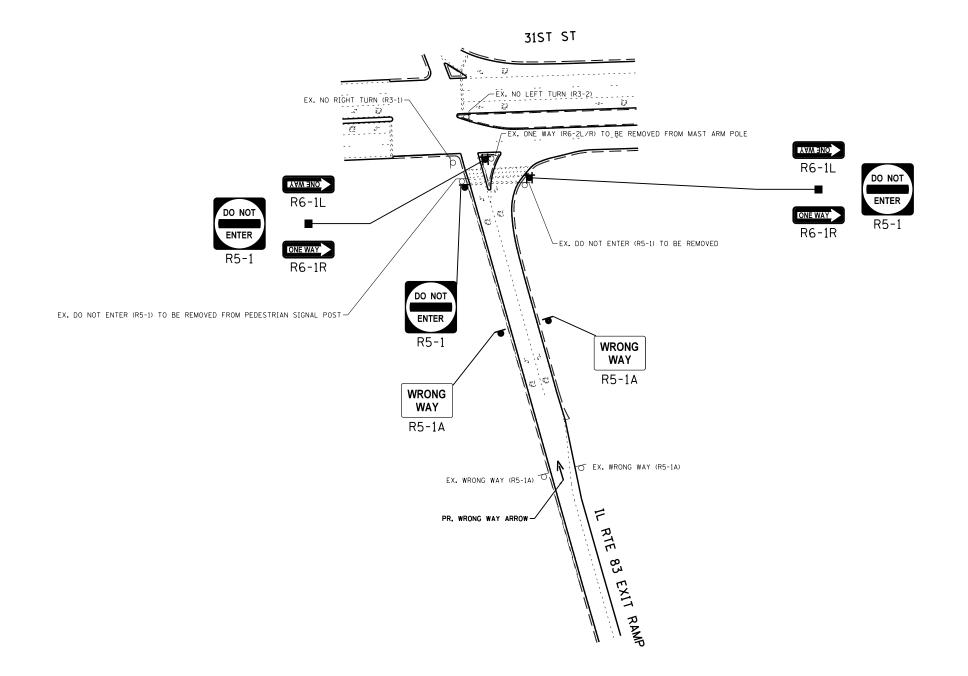
PLOT SCALE = 100.0000 '/ 10. CHECKED - DEPARTMENT OF TRANSPORTATION CONTRACT NO. 60X31	FILE NAME =	USER NAME = SMITHCJ	DESIGNED -	REVISED -								F.A.	SECTION	COUNTY TOTAL
PLOT SCALE = 100,0000 1/3 In. CHECKED - REVISED - DEPARTMENT OF TRANSPORTATION CONTRACT NO. 60X31	c:\pw_work\pwidot\smithcj\d0355785\Desig	n-sht-ARS-DuPage.dgn	DRAWN -	REVISED -	STATE OF ILLINOIS		WESTB	OUND US	S RTE 34			1	2013-057SG	VARIOUS 50
		PLOT SCALE = 100.0000 '/ in.	CHECKED -	REVISED -	DEPARTMENT OF TRANSPORTATION									
	Default	PLOT DATE = 10/18/2013	DATE -	REVISED -		SCALE:	SHEET	OF	SHEETS	STA.	TO STA.		ILLINOIS FED.	



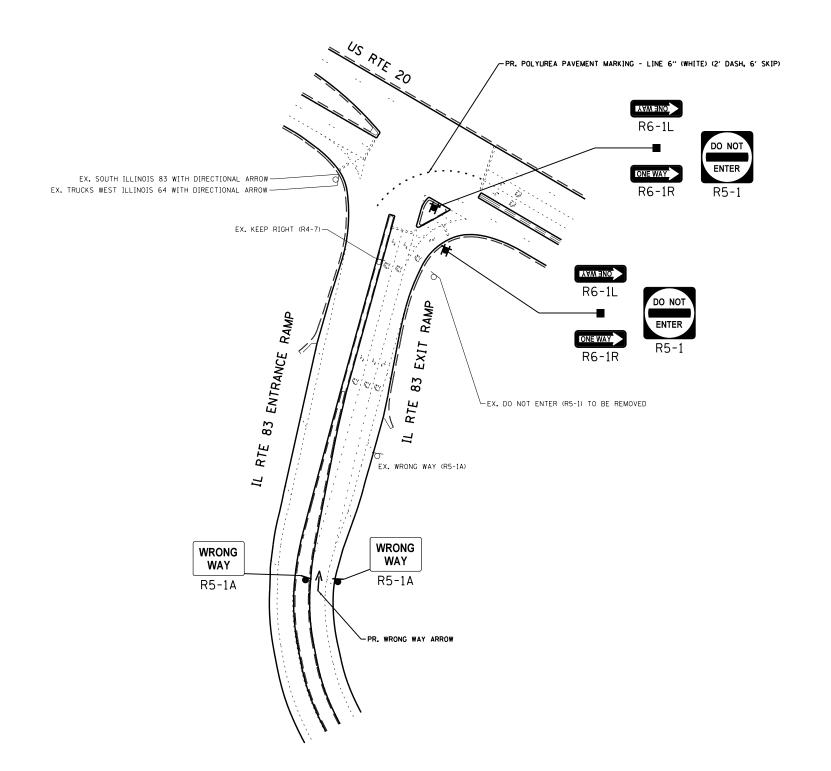
G:\Ow,work\ow,idot\smithc\\d0355785\Design-sht-\ARS-DuPage.dan DRAWN - REVISED - STATE OF ILLINOIS SOUTHROUND II RTF 8'		I RTF.	SECTION	COUNTY	TOTAL SHEET SHEETS NO.
cr\pw.work\pwidot\smithcj\d0355785\Design-sht-ARS-DuPage.dgn	3 TO 31st ST		2013-057SG	VARIOUS	50 26
PLOT SCALE = 100.0000 '/ In. CHECKED - REVISED - DEPARTMENT OF TRANSPORTATION					T NO. 60X31
Default PLOT DATE = 10/18/2013 DATE - REVISED - SCALE: SHEET OF SHEETS	STA. TO STA.		ILLINOIS FED.	AID PROJECT	



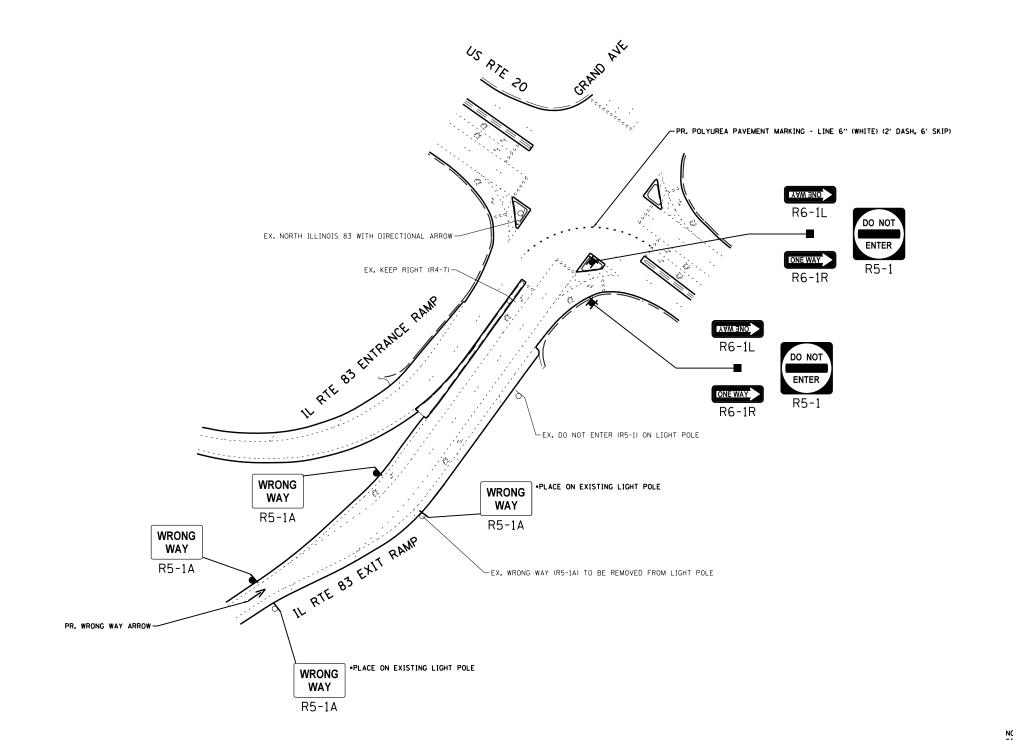
FILE NAME =	USER NAME = SMITHCJ	DESIGNED -	REVISED -								F.A.	SECTION	COUNTY	TOTAL SHEET
c:\pw_work\pwidot\smithcj\d0355785\Desig	n-sht-ARS-DuPage.dgn	DRAWN -	REVISED -	STATE OF ILLINOIS		NORTH	HBOUND	IL RTE 8	3 TO 31st ST			2013-057SG	VARIOUS	50 27
	PLOT SCALE = 100.0000 '/ in.	CHECKED -	REVISED -	DEPARTMENT OF TRANSPORTATION							i — —			CT NO. 60X31
Default	PLOT DATE = 10/18/2013	DATE -	REVISED -		SCALE:	SHEET	OF	SHEETS	STA.	TO STA.		ILLINOIS FED.		
Default	PLOT DATE = 10/18/2013	DATE -	REVISED -		SCALE:	SHEET	OF	SHEETS	STA.	TO STA.		ILLINOIS FED.	AID PROJECT	



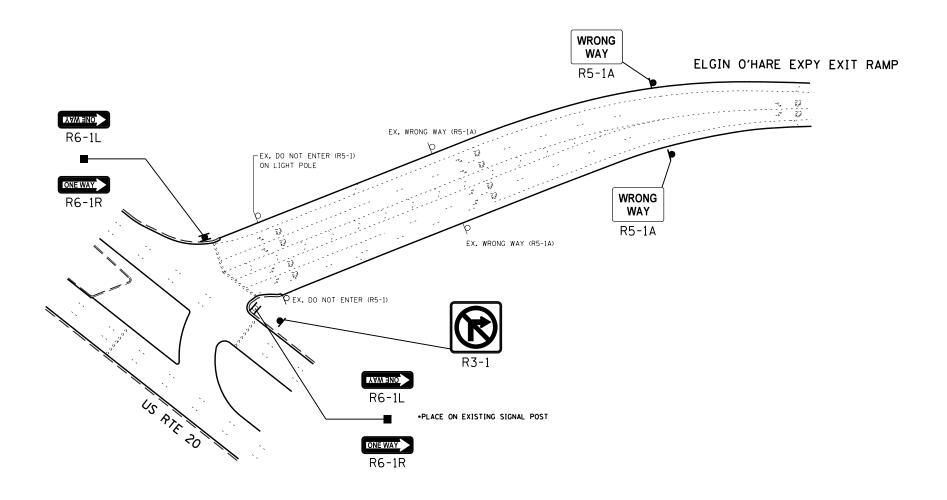
CITYPM_MORK\pmidot\smithcj\d0355785\Design-sht-ARS-DuPage.dgn	FILE NAME =	USER NAME = SMITHCJ	DESIGNED -	REVISED -						F.A. RTE.	SECTION	COUNTY	TOTAL SHEET	
PLOT SCALE = 100.00000 // in. CHECKED - REVISED - DEPARTMENT OF TRANSPORTATION CONTRACT NO. 60x3	c:\pw_work\pwidot\smithcj\d0355785\De	sign-sht-ARS-DuPage.dgn	DRAWN -	REVISED -	STATE OF ILLINOIS		SOUTHB	OUND I	IL RTE 83 TO U		2013-057SG	VARIOUS	50 28	
Default PLOT DATE = 10/18/2013 DATE - REVISED - SCALE: SHEET OF SHEETS STA. TO STA. III.INDISTRO. AID PROJECT		PLOT SCALE = 100.0000 ' / in.	CHECKED -	REVISED -	DEPARTMENT OF TRANSPORTATION								NO. 60X31	
	Default	PLOT DATE = 10/18/2013	DATE -	REVISED -		SCALE:	SHEET	0F	SHEETS STA.	TO STA.		ILLINOIS FED.		



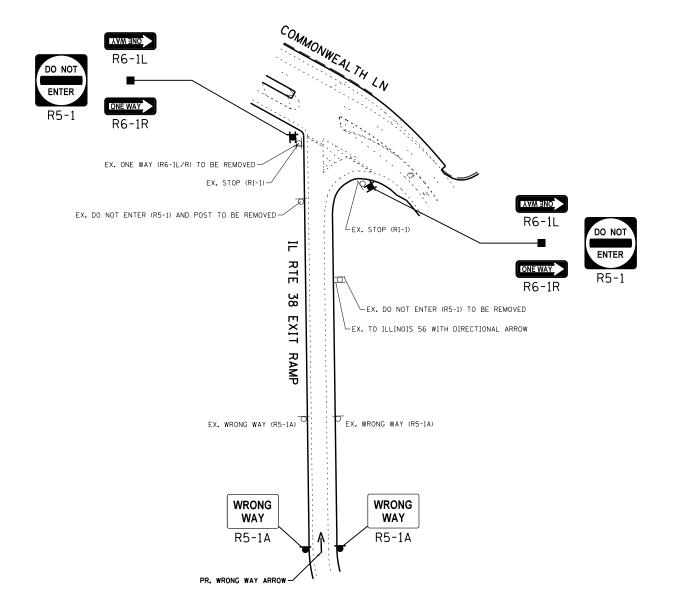
FILE	NAME =	USER NAME = SMITHCJ	DESIGNED -	REVISED -						F.A. RTÉ.	SECTION	COUNTY	TOTAL SHEET NO.		
c:\p	w_work\pwidot\smithcj\d0355785\Desig	n-sht-ARS-DuPage.dgn	DRAWN -	REVISED -	STATE OF ILLINOIS	NORTHBOUND IL RTE 83 TO US RTE 20							2013-057SG	VARIOUS	50 29
		PLOT SCALE = 100.0000 '/ in.	CHECKED -	REVISED -	DEPARTMENT OF TRANSPORTATION										T NO. 60X31
Defa	ult	PLOT DATE = 10/18/2013	DATE -	REVISED -		SCALE:	SHEET	OF	SHEETS	STA.	TO STA.		ILLINOIS FED. A	AID PROJECT	



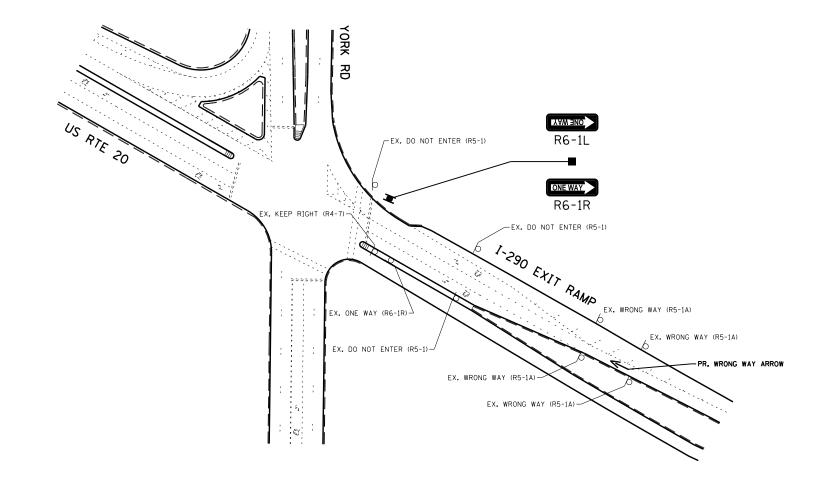
cr\pw.work\pwidot\smithcj\d0355785\Design-sht-ARS-DuPage.dgn	RTE. SECTION	
	2013-0575	SG VARIOUS 50 30
PLOT SCALE = 100.0000 1/ in. CHECKED - REVISED - DEPARTMENT OF TRANSPORTATION		CONTRACT NO. 60X31
Default PLOT DATE = 10/18/2013 DATE - REVISED - SCALE: SHEET OF SHEETS STA. TO STA.	ILLV	NOIS FED. AID PROJECT



	COUNTY TOTAL SHEET
	ARIOUS 50 31
DEFAILURENT OF TRANSFORTATION	ONTRACT NO. 60X31
Default PLOT DATE = 10/18/2013 DATE - REVISED - SCALE: SHEET OF SHEETS STA. TO STA. ILLINOIS FED. AID PROJ	



FILE NAME =	USER NAME = SMITHCJ	DESIGNED -	REVISED -							F.A.	SECTION	COUNTY TOTAL SHEE		
c:\pw_work\pwidot\smithcj\d0355785\Desig	n-sht-ARS-DuPage.dgn	DRAWN -	REVISED -	STATE OF ILLINOIS	EASTBOUND I-290 TO YORK RD							2013-057SG	VARIOUS 50 32	
	PLOT SCALE = 100.0000 '/ in.	CHECKED -	REVISED -	DEPARTMENT OF TRANSPORTATION							<u> </u>		CONTRACT NO. 60X3	
Default	PLOT DATE = 10/18/2013	DATE -	REVISED -		SCALE: SHEET OF SHE				STA.	TO STA.	ILLINOIS		FED. AID PROJECT	
		•	•		•									



	R6-1R DO NOT ENTER R5-1 R6-1L WRONG WAY R5-1A WRONG WAY R5-1A
	R5-1A IL RTE 56 EXIT RAMP
DO NOT ENTER	R6-1R DO NOT ENTER ONE WAY DE -1
R5-1 R6-1R R6-1R IL RTE 56 EXIT RAMP	R6-1L
WRONG WAY R5-1A	HIGHLAND AVE
R5-1A	R6-1L DO NOT ENTER R6-1R R5-1

										ASSEMBLIES GREATER	R THAN 16 SQUARE FE STEEL SIGN SUPPORTS	
									К	ANE COUNTY	LOCATION NO.	. 1
FILE NAME =	USER NAME = SMITHCJ	DESIGNED -	REVISED -		WESTROUM	UN IIS RT	F 30 TO II RT	TF 47	F.A.	SECTION	COUNTY TO	OTAL SHEET
F		DESIGNED - DRAWN -	REVISED - REVISED -	STATE OF ILLINOIS	WESTBOUN		E 30 TO IL RT	ΓE 47	F.A. RTE. VAR.			OTAL SHEET HEETS NO.
c:\pw_work\pwidot\smithcj\d0340446\Design				STATE OF ILLINOIS DEPARTMENT OF TRANSPORTATION	WESTBOUN	ND US RT Signagi		ΓE 47	F.A. RTE. VAR.	SECTION 2013-057SG		

•PLACE RELOCATED EX. DO NOT ENTER (R5-1)
ON PROP. POST

RELOCATE EX. DO NOT ENTER (R5-1)

R6-1R

PLACE ON EXIST. SIGN POST

STOP

R1-1

PLACE ON EXIST. POST
ONE MYA
R6-1L

ONE WAY R6-1R

•PLACE RELOCATED EX. DO NOT ENTER (R5-1) ON EX. LIGHT POLE

PROPOSE WRONG WAY ARROW - TYP.
THERMOPLASTIC LETTERS & SYMBOLS /

EX. WRONG WAY (R5-1A)

EX. WRONG WAY (R5-1A)-

WRONG

WAY R5-1A

> WRONG WAY R5-1A

US 30 EXIT RAMP

VAW BNO

R6-1L

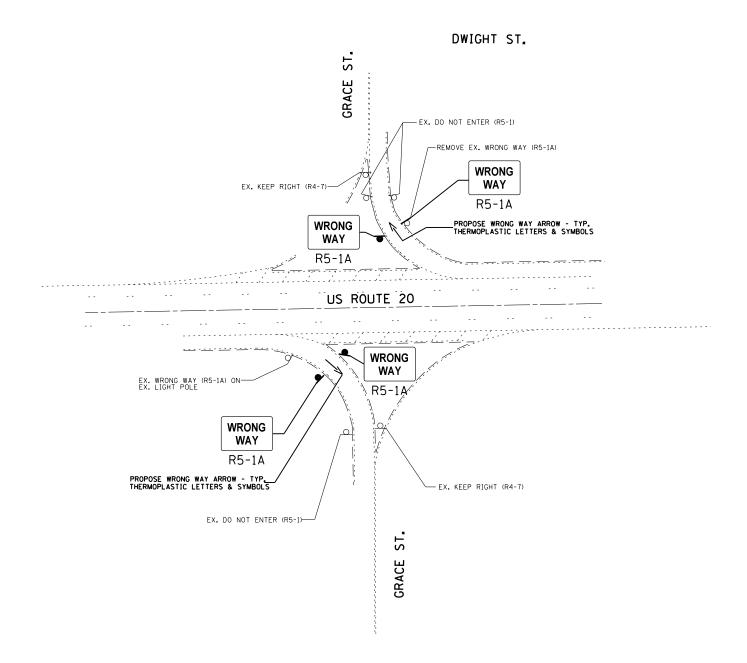
ONE WAY

RELOCATE EX. DO NOT ENTER (R5-1)/ EX. STOP SIGN (R1-1)

EX. DO NOT TURN RIGHT (R3-1)

EX. CARDINAL DIRECTION AUXILIARY (M3-1)
—EX. STATE ROUTE SIGN (M1-5)
EX. DIAGONAL ARROW AUXILIARY (M6-2L)

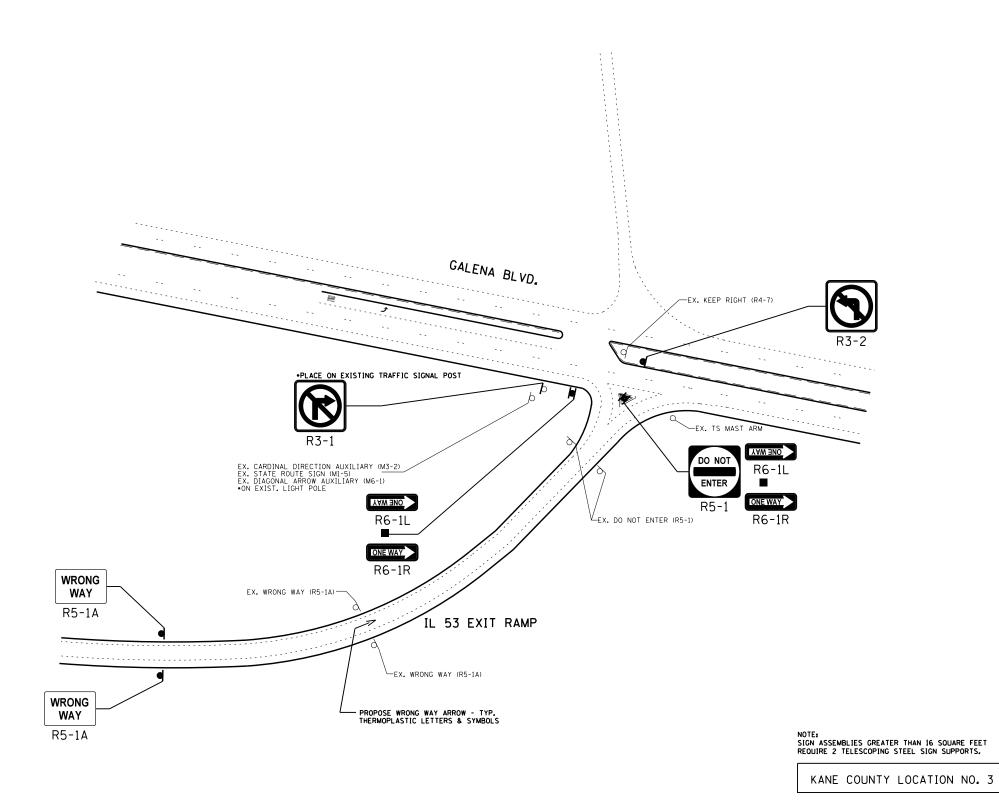
N



NOTE: SIGN ASSEMBLIES GREATER THAN 16 SOUARE FEET REOUIRE 2 TELESCOPING STEEL SIGN SUPPORTS.

KANE COUNTY LOCATION NO. 2

FILE NAME =	USER NAME = SMITHCJ	DESIGNED -	REVISED -		EB US RTE 20 TO GRACE ST. /WB US RTE 20 TO GRACE ST.						F.A.	SECTION	COUNTY	CHEETE	SHEET
c:\pw_work\pwidot\smithcj\d0340446\Desig	n-sht-RampSıgnage-KaneCo.dgn	DRAWN -	REVISED -	STATE OF ILLINOIS	SIGNAGE PLAN					VAR.	2013-057SG	VARIOUS	50	35	
	PLOT SCALE = 100.0000 '/ in.	CHECKED -	REVISED -	DEPARTMENT OF TRANSPORTATION								CONTRAC		60×31	
Default	PLOT DATE = 10/18/2013	DATE -	REVISED -		SCALE:	SHEET	OF	SHEETS	STA.	TO STA.		ILLINOIS FED. A			



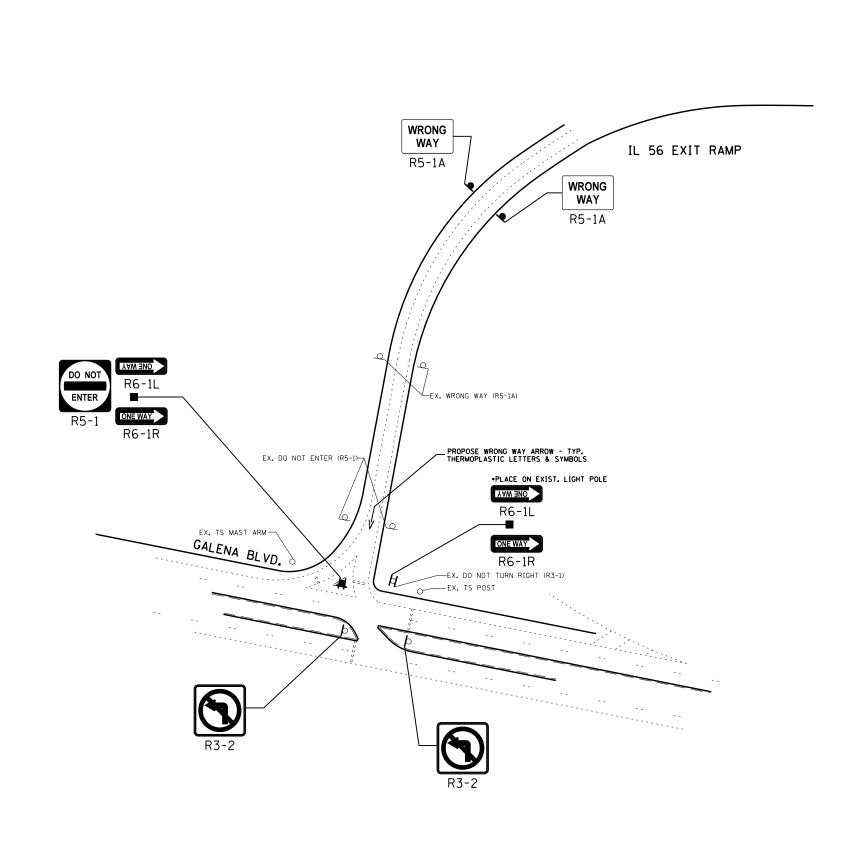
SCALE:

STATE OF ILLINOIS **DEPARTMENT OF TRANSPORTATION** EASTBOUND IL RTE 56 TO GALENA BLVD. SIGNAGE PLAN SHEET SHEETS STA. TO STA.

SECTION VAR. 2013-057SG

COUNTY TOTAL SHEET NO.

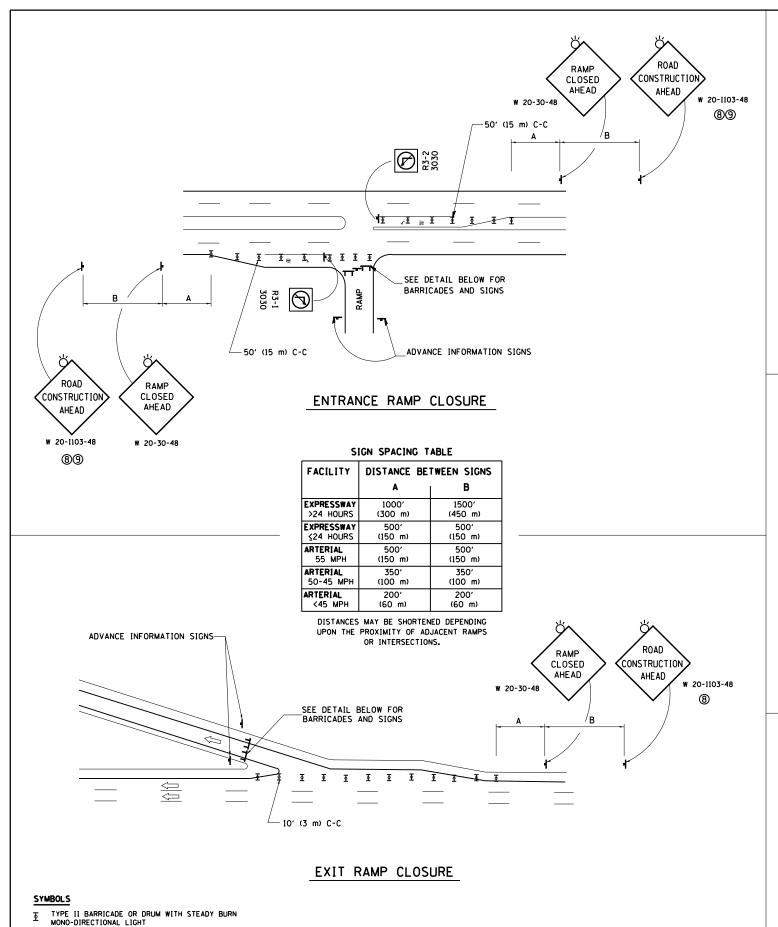
VARIOUS 50 36 CONTRACT NO. 60X31



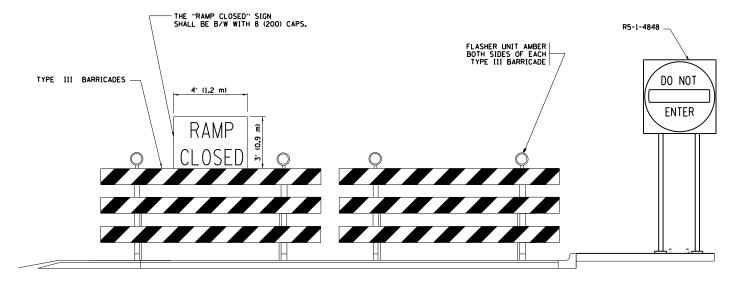
NOTE: SIGN ASSEMBLIES GREATER THAN 16 SOUARE FEET REQUIRE 2 TELESCOPING STEEL SIGN SUPPORTS.

KANE COUNTY LOCATION NO. 3

FILE NAME =	USER NAME = SMITHCJ	DESIGNED -	REVISED -			WESTBOU	IND II F	RTF 56 T	η GALENA	RIVD	F.A.	SECTION	COUNTY	TOTAL SHEETS	SHEET NO.
c:\pw_work\pwidot\smithcj\d0340446\Desi	n-sht-RampSıgnage-KaneCo.dgn	DRAWN -	REVISED -	STATE OF ILLINOIS		***************************************				DEVD.	VAR.	2013-057SG	VARIOUS	50	37
	PLOT SCALE = 100.0000 ' / in.	CHECKED -	REVISED -	DEPARTMENT OF TRANSPORTATION			216	NAGE PI	.AN				CONTRAC	T NO. 6	50X31
Default	PLOT DATE = 10/18/2013	DATE -	REVISED -		SCALE:	SHEET	OF	SHEETS	STA.	TO STA.		ILLINOIS FED.			

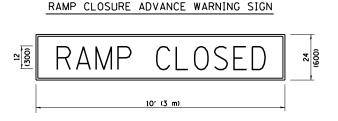


TYPE III BARRICADE WITH 2 FLASHING LIGHTS



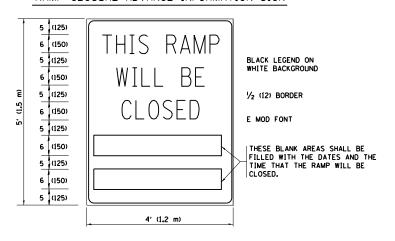
DETAIL FOR REQUIRED BARRICADES & SIGNS

RAMP CLOSURE ADVANCE INFORMATION SIGN



BLACK LEGEND ON ORANGE
BACKGROUND MOUNTED
DIAGONALLY
E MOD FONT
1 (25) BORDER
SIGNS ARE REQUIRED ON ALL THE EXIT

THESE SIGNS ARE REQUIRED ON ALL THE EXIT GUIDE SIGNS FOR EXIT RAMPS THAT WILL BE CLOSED FOR MORE THAN FOUR (4) CONSECUTIVE DAYS.



THESE SIGNS ARE REQUIRED ON BOTH SIDES OF THE RAMP, MINIMUM OF 1 WEEK IN ADVANCE OF THE CLOSURE.

THESE SIGNS SHALL BE FABRICATED AND PAID FOR ACCORDING TO THE TEMPORARY INFORMATION SIGNING SPECIAL PROVISION

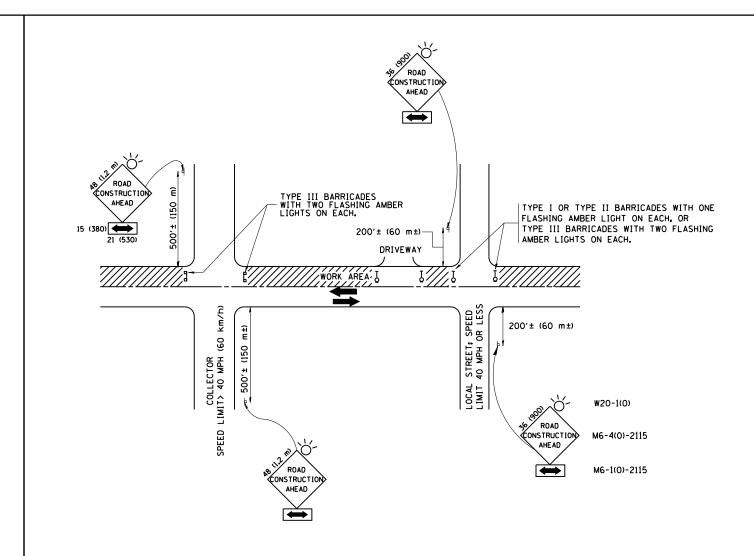
GENERAL NOTES:

- ① CONES MAY BE SUBSTITUTED FOR DRUMS OR TYPE II
 BARRICADES DURING DAY OPERATIONS. CONES SHALL BE
 A MINIMUM OF 28 (700) HIGH.
- 2) STEADY BURN LIGHTS WILL NOT BE REQUIRED FOR DAY OPERATIONS.
- 3 A FLAGGER SHALL BE POSITIONED AT EACH CLOSED RAMP THAT IS OPEN TO CONSTRUCTION VEHICLES, PRECEEDED BY A W20-7 FLAGGER WARNING SIGN.
- 4 ALL ROUTE MARKERS AND TRAILBLAZER ASSEMBLIES WHICH DIRECT MOTORISTS TO A CLOSED ENTRANCE RAMP SHALL BE COVERED WHEN THE RAMP IS CLOSED FOR MORE THAN FOUR (4) DAYS.
- (5) THE SIGNING AND BARRICADING WHICH IS REQUIRED BY THIS DETAIL SHALL BE INCLUDED IN THE COST OF TRAFFIC CONTROL AND PROTECTION (EXPRESSWAYS).

- 6 AUTHORIZATION FROM THE DISTRICT'S BUREAU OF TRAFFIC IS REQUIRED FOR ALL RAMP CLOSURES.
- (7) THE RAMP CLOSURE ADVANCE INFORMATION SIGNS SHALL BE ERECTED IF THE CLOSURE TIME EXCEEDS TWENTY-FOUR (24) HOURS. ADDITIONAL ADVANCE WARNING SIGNS ON EXIT GUIDE SIGNING WILL BE REQUIRED FOR EXIT RAMP CLOSURES THAT EXCEED FOUR (4) DAYS IN LENGTH
- (8) ROAD CONSTRUCTION AHEAD SIGNS MAY BE OMITTED WHEN THIS DETAIL IS USED IN CONJUNCTION WITH OTHER TRAFFIC CONTROL THAT ALREADY INCLUDES A ROAD CONSTRUCTION AHEAD SIGN.
- ARTERIAL ROAD CONSTRUCTION AHEAD SIGNS SHALL BE INSTALLED ON THE LEFT SIDE OF TRAFFIC IF THE MEDIAN IS MORE THAN 10 FT WIDE.

ALL DIMENSIONS ARE IN INCHES (MILLIMETERS)
UNLESS OTHERWISE SHOWN.

FILE NAME =	USER NAME = SMITHCJ	DESIGNED - DWS	REVISED - JAF 02-06		ENTRANCE AND EXIT RAMP	F.A.	SECTION	COUNTY TOTAL SHEET
c:\pw_work\pwidot\smithcj\d035	355785\DistStd.dgn	DRAWN -	REVISED - SPB 01-07	STATE OF ILLINOIS		11.12.	2013-057SG	VARIOUS 50 38
	PLOT SCALE = 100.0000 '/ in.	CHECKED -	REVISED - SPB 12-09	DEPARTMENT OF TRANSPORTATION	CLOSURE DETAILS		TC-08	CONTRACT NO. 60X31
	PLOT DATE = 10/18/2013	DATE - 02-83	REVISED - MD 06-13		SCALE: NONE SHEET NO. 1 OF 1 SHEETS STA. TO STA.	FED. ROAD	DIST, NO. 1 ILLINOIS FED.	



TRAFFIC CONTROL AND PROTECTION FOR SIDE ROADS, INTERSECTIONS, AND DRIVEWAYS

NOTES:

- A. FOR NO LANE RESTRICTION ON THE SIDE ROAD OR DRIVEWAYS
- 1. SIDE ROAD WITH A SPEED LIMIT OF 40 MPH (60 km/h) OR LESS AS SHOWN ON THE DRAWING AND AS DIRECTED BY THE ENGINEER:
- Q) ONE ROAD CONSTRUCTION AHEAD SIGN 36 x 36 (900x900) WITH A FLASHER AND FLAG MOUNTED ON IT APPROXIMATELY 200' (60 m) IN ADVANCE OF THE MAIN ROUTE.
- b) THE CLOSED PORTION OF THE MAIN ROUTE SHALL BE PROTECTED BY BLOCKING WITH TYPE I, TYPE II OR TYPE III BARRICADES, 1/3 OF THE CROSS SECTION OF THE CLOSED PORTION.
- 2. SIDE ROAD WITH A SPEED LIMIT GREATER THAN 40 MPH (60 km/h)
 AS SHOWN ON THE DRAWING AND AS DIRECTED BY THE ENGINEER:
- Q) ONE ROAD CONSTRUCTION AHEAD SIGN 48 x 48 (1.2 m x 1.2 m) WITH A FLASHER MOUNTED ON IT APPROXIMATELY 500' (150 m) IN ADVANCE OF THE MAIN ROUTE.
- b) THE CLOSED PORTION OF THE MAIN ROUTE SHALL BE PROTECTED BY BLOCKING WITH TYPE III BARRICADES, 1/2 OF THE CROSS SECTION OF THE CLOSED PORTION.
- WHEN THE SIDE ROAD LIES BETWEEN THE BEGINNING OF THE MAINLINE SIGNING AND THE WORK ZONE, A SINGLE HEADED ARROW (M6-1) SHALL BE USED IN LIEU OF THE DOUBLE HEADED ARROW (M6-4).

B. FOR A LANE CLOSURE ON A SIDE ROAD OR DRIVEWAY:

USE APPLICABLE PORTIONS OF THE TYPICAL APPLICATION OF TRAFFIC CONTROL DEVICES (STD. 701501, STD. 701606 OR THE APPROPRIATE STANDARD). THE SPACING OF SIGNS AND BARRICADES SHALL BE ADJUSTED FOR FIELD CONDITIONS AS DIRECTED BY THE ENGINEER. THE DIRECTIONAL ARROW SHALL BE COVERED OR REMOVED WHEN NO LONGER CONSISTENT WITH THE SIDE ROAD LANE CLOSURE.


- C. ADVANCE WARNING SIGNS ARE TO BE OMITTED ON DRIVEWAY UNLESS OTHERWISE NOTED.
- D. THE TRAFFIC CONTROL AND PROTECTION FOR SIDE ROADS, INTERSECTIONS, AND DRIVEWAYS SHALL BE INCIDENTAL TO THE COST OF SPECIFIED TRAFFIC CONTROL STANDARDS OR ITEMS.

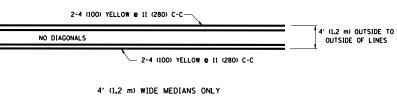
All dimensions are in millimeters (inches) unless otherwise shown.

FILE NAME =	USER NAME = SMITHCJ	DESIGNED - LHA	REVISED - J. OBERLE 10-18-95
c:\pw_work\pwidot\smithcj\d0355785\DistS	td.dgn	DRAWN -	REVISED - A. HOUSEH 03-06-96
l .	PLOT SCALE = 100.0000 '/ in.	CHECKED -	REVISED - A. HOUSEH 10-15-96
1	PLOT DATE = 10/18/2013	DATE - 06-89	REVISED -T. RAMMACHER 01-06-00

STATE	E OF	ILLINOIS
DEPARTMENT	0F	TRANSPORTATION

	TRAFFIC CONTR	OL AND P	ROTECTION	FOR	F.A RTÉ.	SI
	SIDE ROADS, INTER	Decetions	AND DON	/EWAVe		201
	SIDE NUADS, INTER	naculiulia	, AND DAIL	PENNATS	_	TC-
SCALE: NONE	SHEET NO. 1 OF 1	SHEETS	STA.	TO STA.	FED. R	OAD DIST. NO.

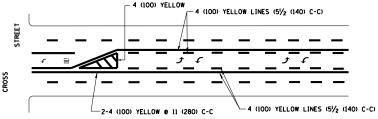




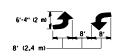
2-4 (100) © 11 (280) C-C 2-4 (100) © 11 (280) C-C MEDIAN LENGTH FOR MEDIAN LENGTHS WHERE DIAGONAL SPACING CANNOT BE ATTAINED, USE 5 (FIVE) EQUALLY SPACED

DIAGONAL LINE SPACING: 50' (15 m) C-C (LESS THAN 30MPH (50 km/h))
75' (25 m) C-C 30MPH (50 km/h) TO 45MPH (70 km/h))
150' (45 m) C-C (MORE THAN 45MPH (70 km/h))

MEDIANS OVER 4' (1.2 m) WIDE

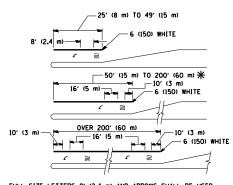


A MINIMUM OF TWO PAIRS OF TURN ARROWS SHALL BE USED, WHITE IN COLOR, ADDITIONAL PAIRS SHALL BE PLACED AT 200' (60 m) TO 300' (90 m) INTERVALS.



MEDIAN WITH TWO-WAY LEFT TURN LANE

TYPICAL PAINTED MEDIAN MARKING

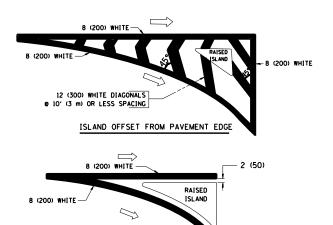


FULL SIZE LETTERS 8' (2.4 m) AND ARROWS SHALL BE USED. \P AREA = 15.6 SO. FT. (1.5 m²) \P AREA = 20.8 SO. FT. (1.9 m²)

* TURN LANES IN EXCESS OF 400' (120 m) IN LENGTH MAY HAVE AN ADDITIONAL SET OF ARROW - "ONLY" INSTALLED MIDWAY BETWEEN THE OTHER TWO SETS OF ARROW - "ONLY".

TYPICAL LEFT (OR RIGHT) TURN LANE

TYPICAL TURN LANE MARKING



TYPICAL ISLAND MARKING

ISLAND AT PAVEMENT EDGE

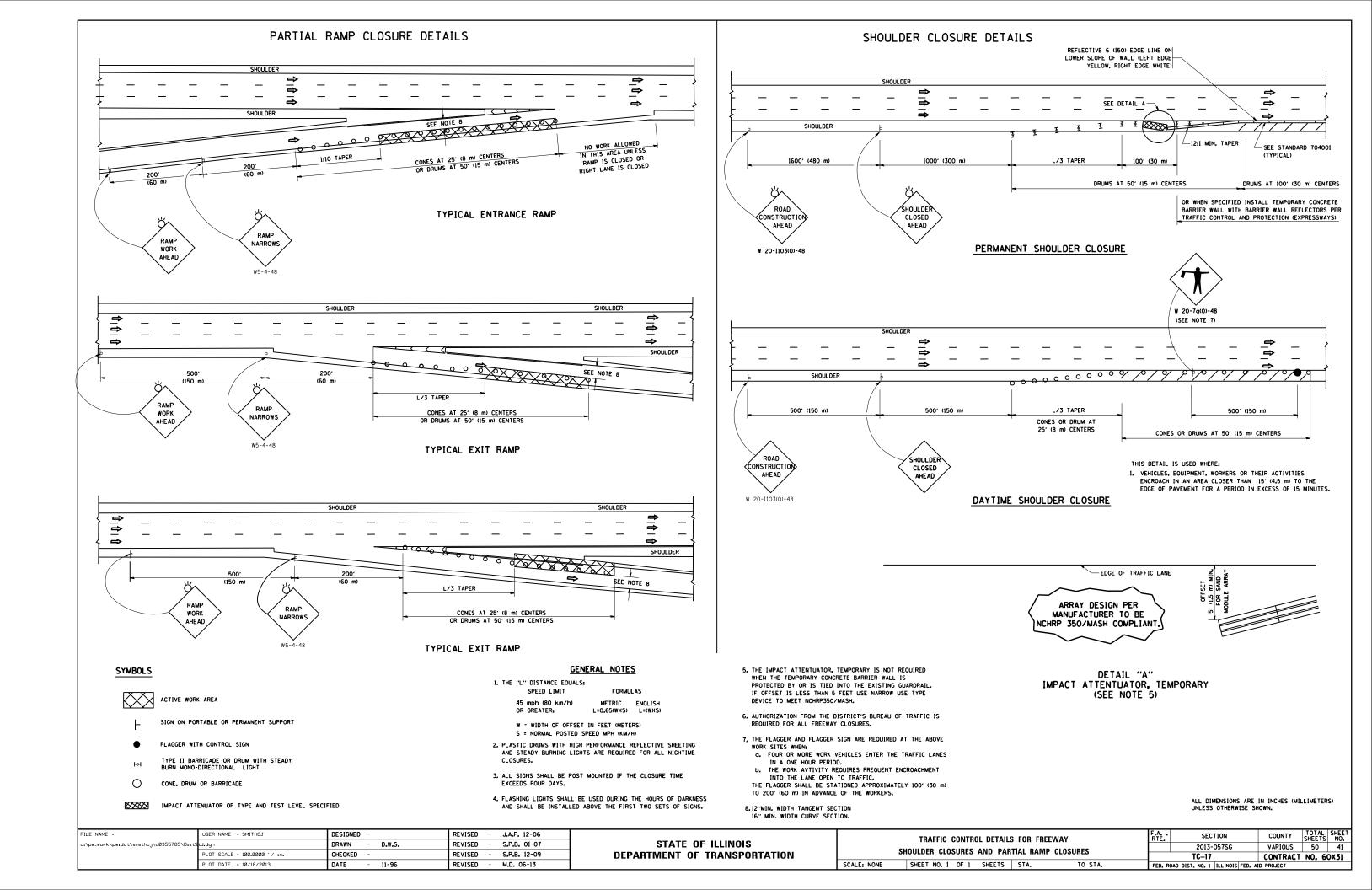
- 2 (50)

TYPE OF MARKING	WIDTH OF LINE	PATTERN	COLOR	SPACING / REMARKS
CENTERLINE ON 2 LANE PAVEMENT	4 (100)	SKIP-DASH	YELLOW	10' (3 m) LINE WITH 30' (9 m) SPACE
CENTERLINE ON MULTI-LANE UNDIVIDED PAVEMENT	2 @ 4 (100)	SOLID	YELLOW	11 (280) C-C
NO PASSING ZONE LINES: FOR ONE DIRECTION FOR BOTH DIRECTIONS	4 (100) 2 e 4 (100)	SOL ID SOL ID	YELLOW YELLOW	5½ (140) C-C FROM SKIP-DASH CENTERLINE 11 (280) C-C OMIT SKIP-DASH CENTERLINE BETWEEN
LANE LINES	4 (100) 5 (125) ON FREEWAYS	SKIP-DASH SKIP-DASH	WHITE WHITE	10' (3 m) LINE WITH 30' (9 m) SPACE
DOTTED LINES (EXTENSIONS OF CENTER, LANE OR TURN LANE MARKINGS)	SAME AS LINE BEING EXTENDED	SKIP-DASH	SAME AS LINE BEING EXTENDED	2' (600) LINE WITH 6' (1.8 m) SPACE
EDGE LINES	4 (100)	SOLID	YELLOW-LEFT WHITE-RIGHT	OUTLINE MOUNTABLE MEDIANS IN YELLOW: EDGE LINES ARE NOT USED NEXT TO BARRIER CURB
TURN LANE MARKINGS	6 (150) LINE; FULL SIZE LETTERS & SYMBOLS (8' (2,4m))	SOLID	WHITE	SEE TYPICAL TURN LANE MARKING DETAIL
TWO WAY LEFT TURN MARKING	2 @ 4 (100) EACH DIRECTION 8' (2.4m) LEFT ARROW	SKIP-DASH AND SOLID IN PAIRS	YELLOW	10' (3 m) LINE WITH 30' (9 m) SPACE FOR SKIP-DASH 5½ (140) C-C BETWEEN SOLID LINE AND SKIP-DASH LINE SEE TYPICAL TWO-WAY LEFT TURN MARKING DETAIL
CROSSWALK LINES (PEDESTRIAN) A. DIAGONALS (BIKE & EQUESTRIAN) B. LONGITUDINAL BARS (SCHOOL)	2 e 6 (150) 12 (300) e 45° 12 (300) e 90°	SOLID SOLID SOLID	WHITE WHITE WHITE	NOT LESS THAN 6' (1.8 m) APART 2' (600) APART 2' (600) APART SEE TYPICAL CROSSWALK MARKING DETAILS.
STOP LINES	24 (600)	SOLID	WHITE	PLACE 4' (1,2 m) IN ADVANCE OF AND PARALLEL TO CROSSWALK, IF PRESENT, OTHERWISE, PLACE AT DESIRED STOPPING POINT. PARALLEL TO CROSSROAD CENTERLINE, WHERE POSSIBLE
PAINTED MEDIANS	2 @ 4 (100) WITH 12 (300) DIAGONALS @ 45° NO DIAGONALS USED FOR 4' (1.2 m) WIDE MEDIANS	SOLID	YELLOW: TWO WAY TRAFFIC WHITE: ONE WAY TRAFFIC	11 (280) C-C FOR THE DOUBLE LINE SEE TYPICAL PAINTED MEDIAN MARKING.
CORE MARKING AND CHANNELIZING LINES	8 (200) WITH 12 (300) DIAGONALS @ 45°	SOLID	WHITE	DIAGONALS: 15' (4.5 m) C-C (LESS THAN 30MPH (50 km/h)) 20' (6 m) C-C 30MPH (50 km/h) TO 45MPH (70 km/h)) 30' (9 m) C-C (0VER 45MPH (70 km/h))
RAILROAD CROSSING	24 (600) TRANSVERSE LINES: "RR" IS 6' (1.8 m) LETTERS: 16 (400) LINE FOR "X"	SOLID	WHITE	SEE STATE STANDARD 780001 AREA OF: "R"=3.6 SQ. FT. (0.33 m²) EACH "X"=54.0 SQ. FT. (5.0 m²)
SHOULDER DIAGONALS	12 (300) e 45°	SOLID	WHITE - RIGHT YELLOW - LEFT	50' (15 m) C-C (LESS THAN 30MPH (50 km/h)) 75' (25 m) C-C (30 MPH (50 km/h) TO 45MPH (70 km/h)) 150' (45 m) C-C (0VER 45MPH (70 km/h))

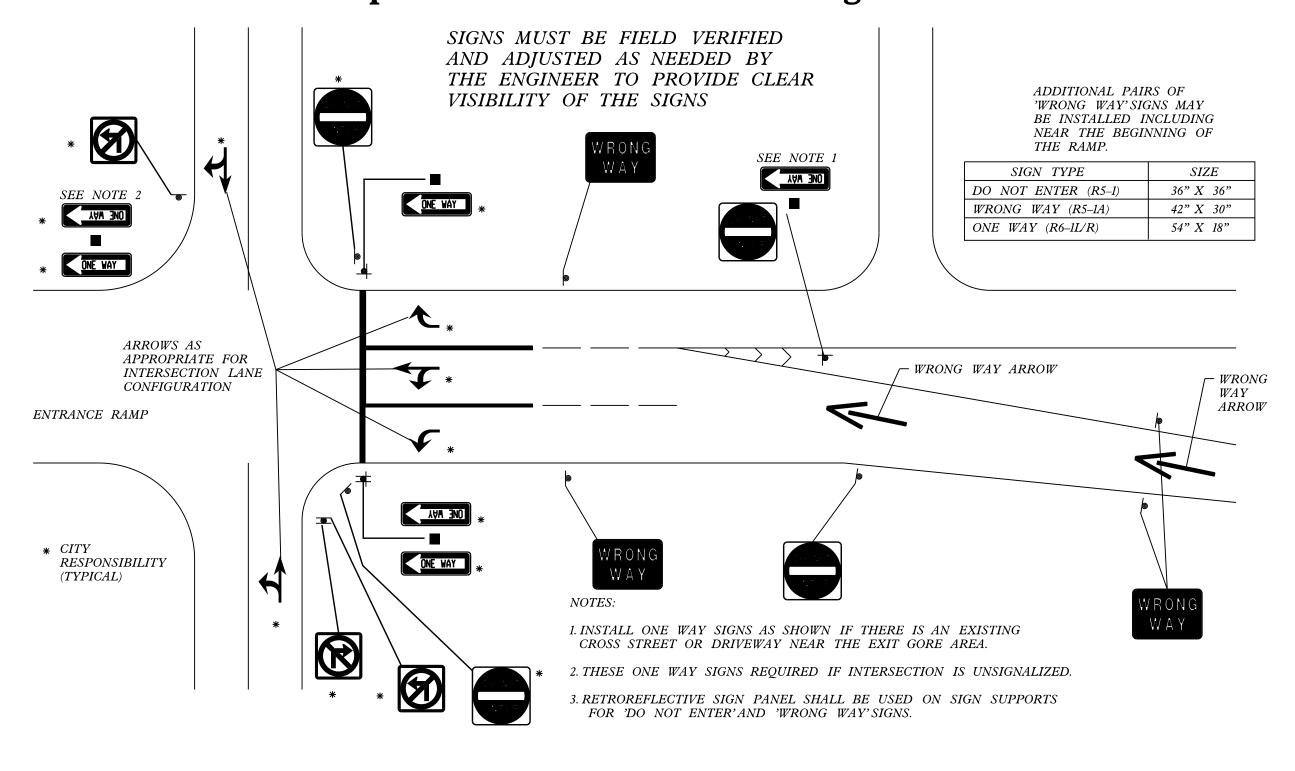
FOR FURTHER DETAILS ON PAVEMENT MARKING REFER TO STANDARD SPECIFICATIONS FOR ROAD AND BRIDGE CONSTRUCTION AND STATE STANDARD 780001.

All dimensions are in inches (millimeters) unless otherwise shown.

FILE NAME =	USER NAME = SMITHCJ	DESIGNED - EVERS	REVISED -T. RAMMACHER 10-27-94			DISTRICT ONE	F	A	SECTION	COUNTY	TOTAL SHEETS	SHEET NO.
c:\pw_work\pwidot\smithcj\d0355785\DistS	td.dgn	DRAWN -	REVISED -C. JUCIUS 09-09-09	STATE OF ILLINOIS					2013-057SG	VARIOUS	50	40
	PLOT SCALE = 100.0000 ' / in.	CHECKED -	REVISED -	DEPARTMENT OF TRANSPORTATION		TYPICAL PAVEMENT MARKINGS			TC-13	CONTRACT	I NO. 60)×31
	PLOT DATE = 10/18/2013	DATE - 03-19-90	REVISED -		SCALE: NONE	SHEET NO. 1 OF 1 SHEETS STA. TO STA.	F	FED. ROAD [DIST. NO. 1 ILLINOIS FED.	. AID PROJECT		

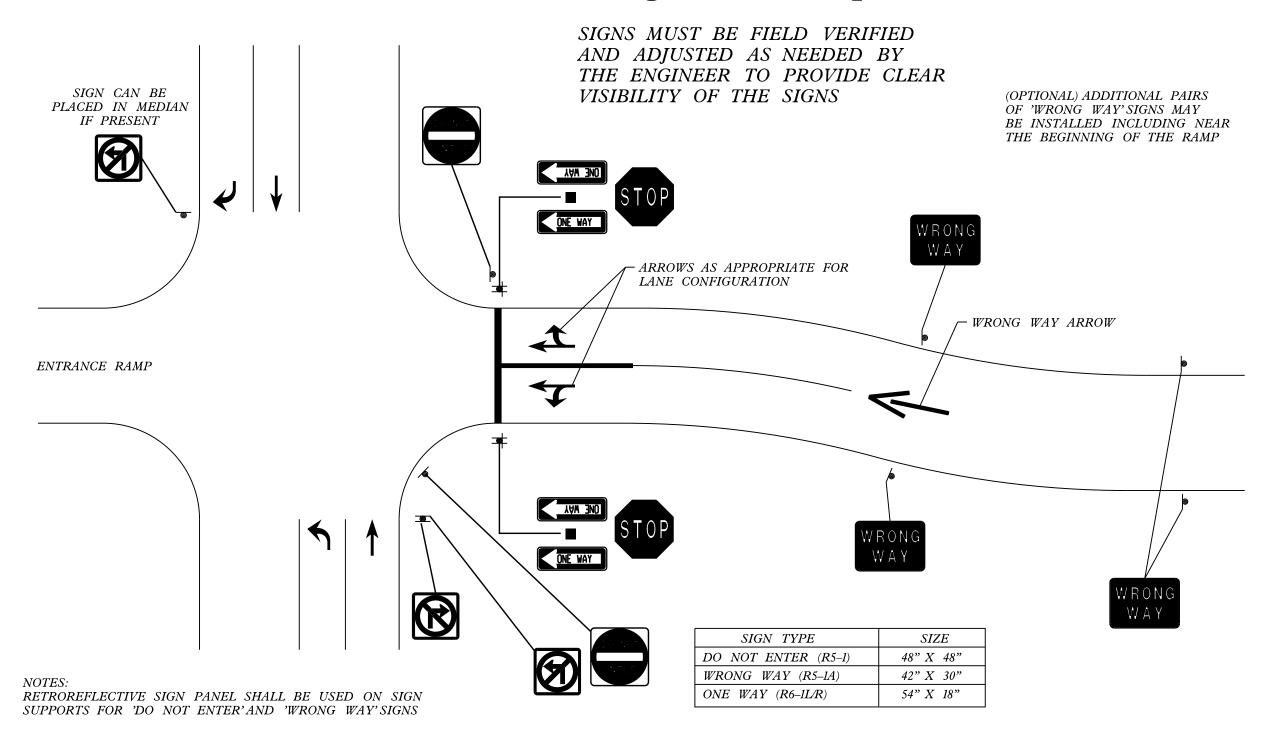


Wrong Way Traffic Control for Compressed Diamond Interchange



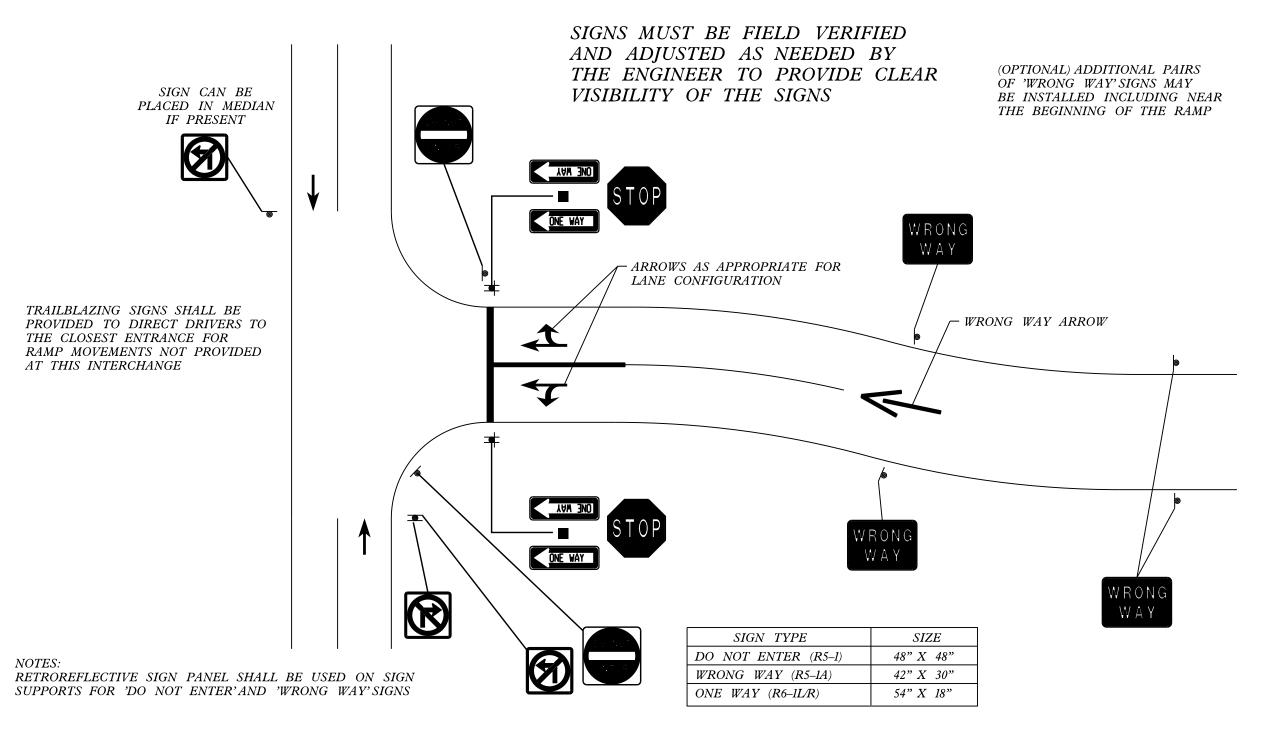
FILE NAME =	USER NAME = SMITHCJ	DESIGNED -	REVISED -			WROI	NG WAY	TRAFFIC	CONTROL	FOR	F.A.	SECTION	COUNTY	TOTAL SHEETS	SHEET
c:\pw_work\pwidot\smithcj\d0355785\Desi	gn-sht-ARS-Will.dgn	DRAWN -	REVISED -	STATE OF ILLINOIS							1,,,,,,	2013-057SG	VARIOUS	50	42
	PLOT SCALE = 100.0000 '/ in.	CHECKED -	REVISED -	DEPARTMENT OF TRANSPORTATION		C	UMPRESS	SED DIAM	MOND DETA	AIL		20.0 00.00		CT NO. 6	OX 31
Default	PLOT DATE = 10/18/2013	DATE -	REVISED -		SCALE:	SHEET	OF	SHEETS	STA.	TO STA.		ILLINOIS FEE	AID PROJECT	<u></u>	

Wrong Way Traffic Control for Diamond Interchange Exit Ramp



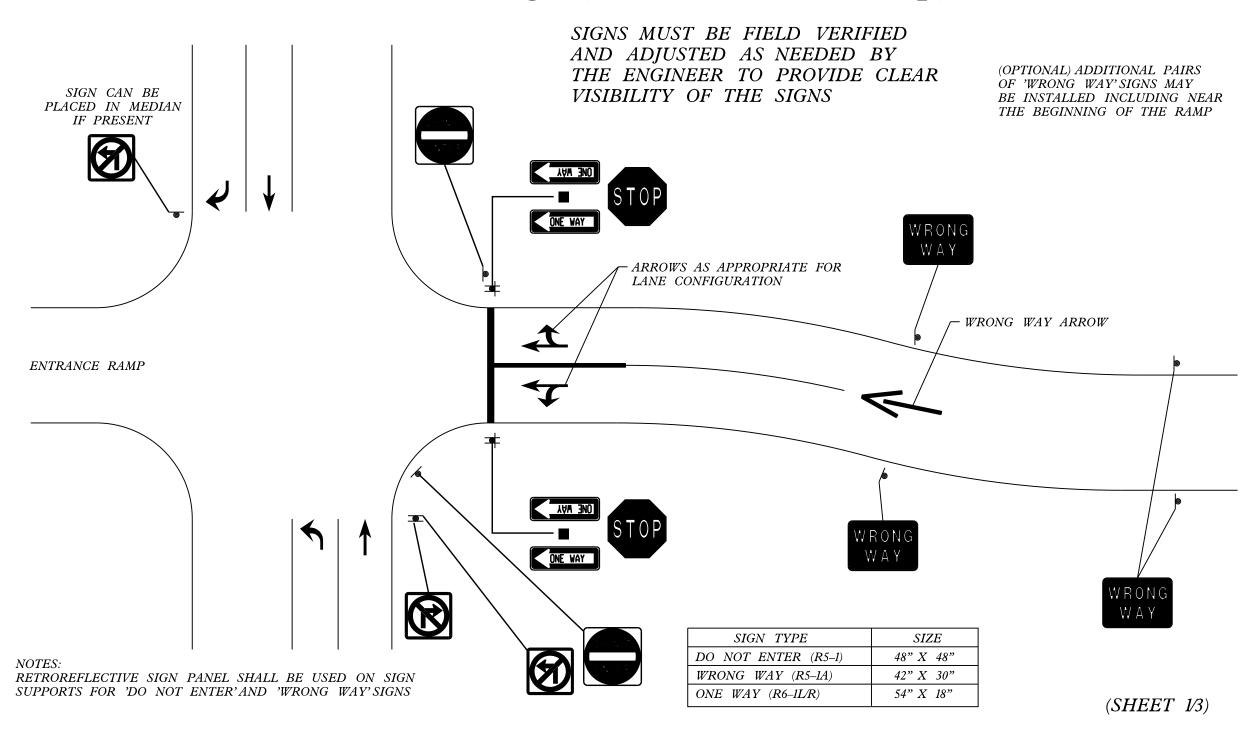
FILE NAME =	USER NAME = SMITHCJ	DESIGNED -	REVISED -			WROI	NG WAY	TRAFFIC	CONTROL F	:NR	F.A. RTE.	SECTION	COUNTY	TOTAL SHEET
c:\pw_work\pwidot\smithcj\d0355785\Desi	gn-sht-ARS-Will.dgn	DRAWN -	REVISED -	STATE OF ILLINOIS								2013-057SG	VARIOUS	50 43
	PLOT SCALE = 100.0000 '/ in.	CHECKED -	REVISED -	DEPARTMENT OF TRANSPORTATION		DIA	AIVIUND I	INTERCHAI	NGE DETAIL	•				T NO. 60X31
Default	PLOT DATE = 10/18/2013	DATE -	REVISED -		SCALE:	SHEET	OF	SHEETS	STA.	TO STA.		ILLINOIS FED. A		

Wrong Way Traffic Control for Half Diamond Interchange Exit Ramp



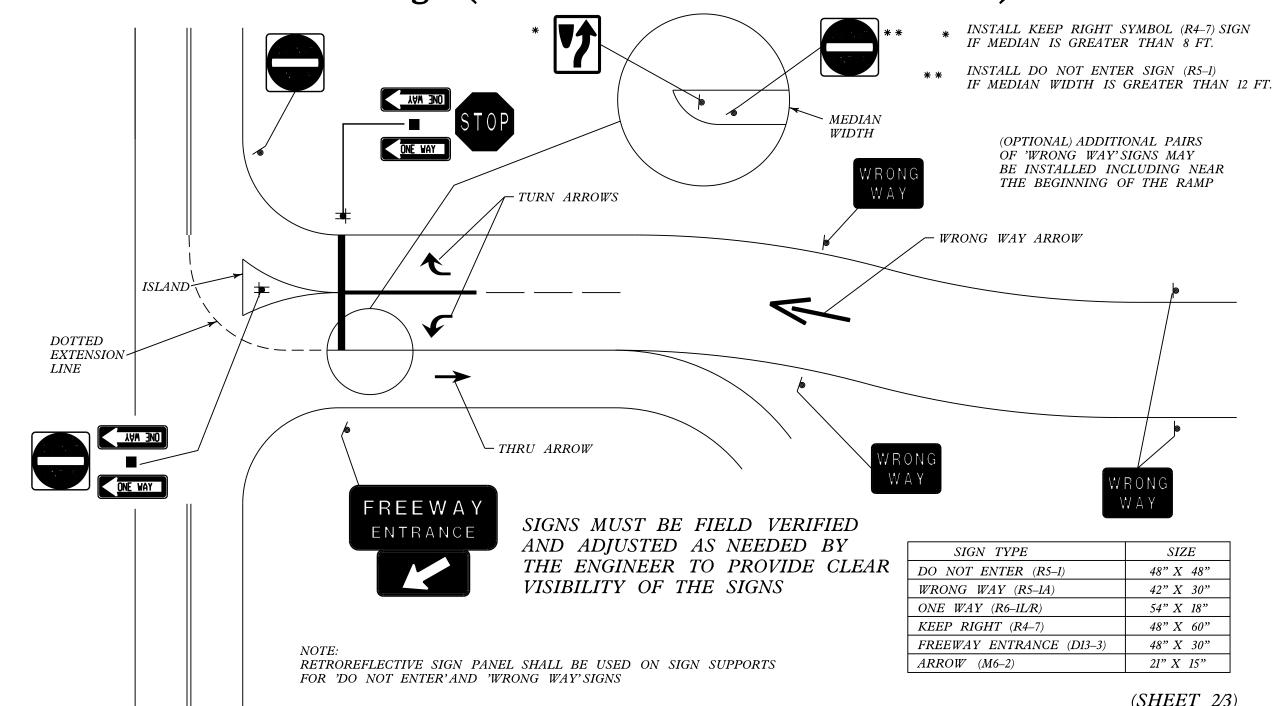
FILE NAME =	USER NAME = SMITHCJ	DESIGNED -	REVISED -			WROI	NG WAY	TRAFFIC	CONTROL	FOR	F.A.	SECTION	COUNTY	TOTAL SHEETS	SHEET NO.
c:\pw_work\pwidot\smithcj\d0355785\Des	ign-sht-ARS-Will.dgn	DRAWN -	REVISED -	STATE OF ILLINOIS		******				1011		2013-057SG	VARIOUS	50	44
	PLOT SCALE = 100.0000 ' / in.	CHECKED -	REVISED -	DEPARTMENT OF TRANSPORTATION			HALF	DIAMUN	D DETAIL				CONTRAC	T NO. 6	0X31
Default	PLOT DATE = 10/18/2013	DATE -	REVISED -		SCALE:	SHEET	OF	SHEETS	STA.	TO STA.		ILLINOIS FED.			

Wrong Way Traffic Control for Modified Diamond Interchange (Diamond Exit Ramp)



FILE NAME =	USER NAME = SMITHCJ	DESIGNED -	REVISED -			WRON	IG WAY	TRAFFIC	CONTROL	FOR	RTF.	SECTION	COUNTY	SHEETS	NO.
c:\pw_work\pwidot\smithcj\d0355785\Desig	n-sht-ARS-Will.dgn	DRAWN -	REVISED -	STATE OF ILLINOIS							1	2013-057SG	VARIOUS	50	45
	PLOT SCALE = 100.0000 ' / in.	CHECKED -	REVISED -	DEPARTMENT OF TRANSPORTATION			MODIFIED	DIAW	OND 1 OF 3				CONTRAC	T NO. 6	50×31
Oefault	PLOT DATE = 10/18/2013	DATE -	REVISED -		SCALE:	SHEET	OF	SHEETS	STA.	TO STA.		ILLINOIS FED. A			

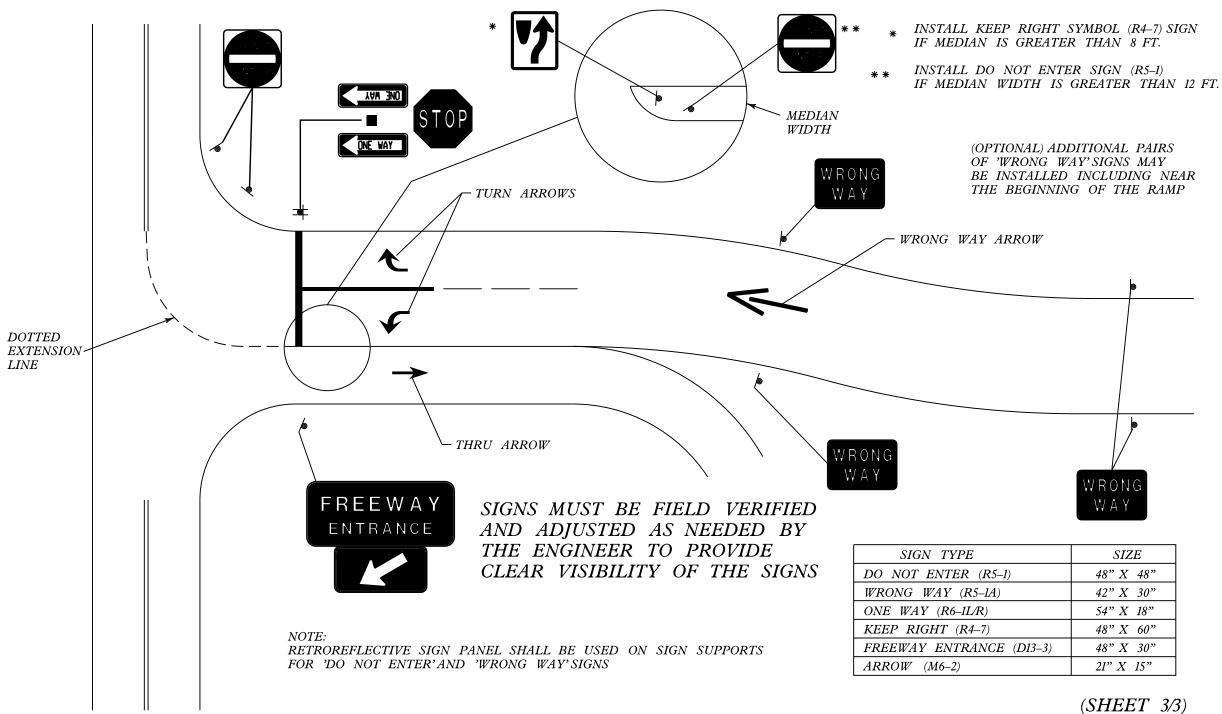
Wrong Way Traffic Control for Modified Diamond Interchange (Partial Cloverleafs With Island)



(SHEET 2/3)

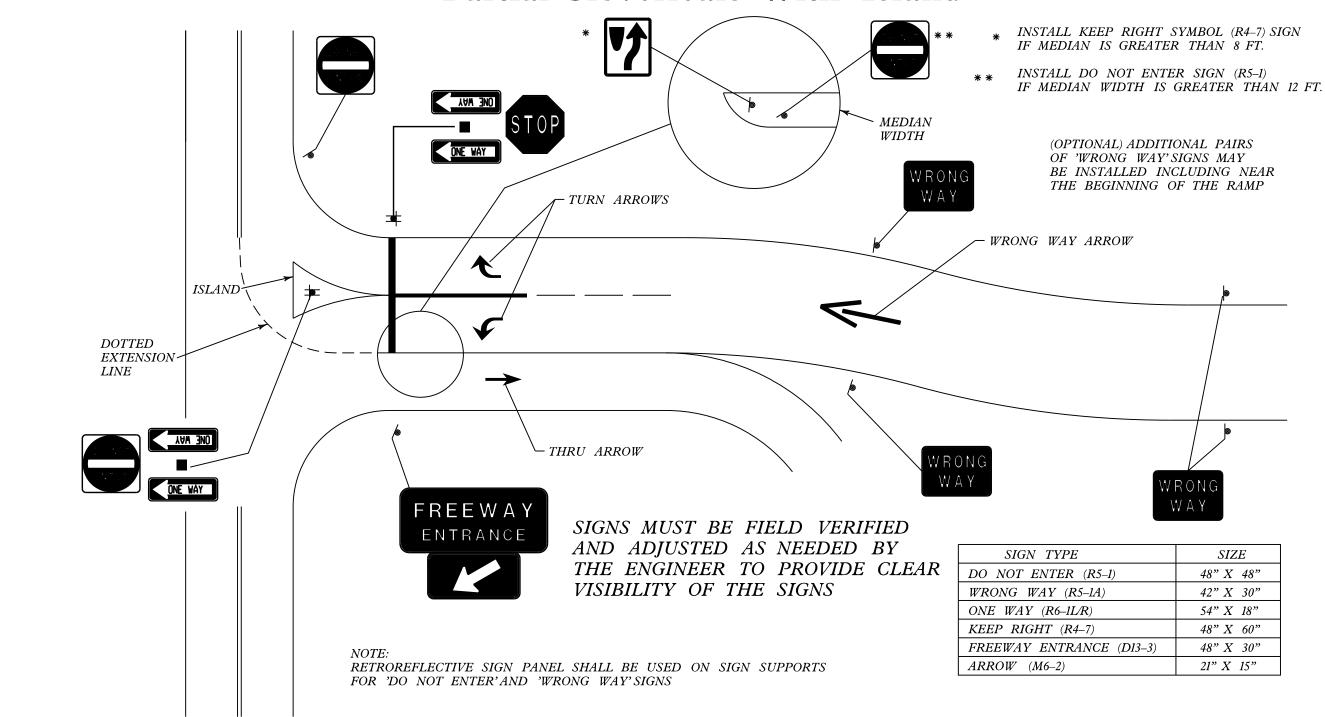
FILE NAME =	L	USER NAME = SMITHCJ	DESIGNED -	REVISED -			WRON	NG WAY	TRAFFIC	CONTROL F	:OR	l'eff.	SECTION	COUNTY	SHEETS	SHEE!
c:\pw_work\pwidot\smi	ithcj\d0355785\Desig	n-sht-ARS-Will.dgn	DRAWN -	REVISED -	STATE OF ILLINOIS								2013-057SG	VARIOUS	50	46
		PLOT SCALE = 100.0000 '/ in.	CHECKED -	REVISED -	DEPARTMENT OF TRANSPORTATION			MODIFIE	D DIANIC	OND 2 OF 3			2010 00100	CONTRACT	T NO. 6	60X31
Default		PLOT DATE = 10/18/2013	DATE -	REVISED -		SCALE:	SHEET	0F	SHEETS	STA.	TO STA.		ILLINOIS FED.			

Wrong Way Traffic Control for Modified Diamond Interchange (Partial Cloverleafs Without Island)



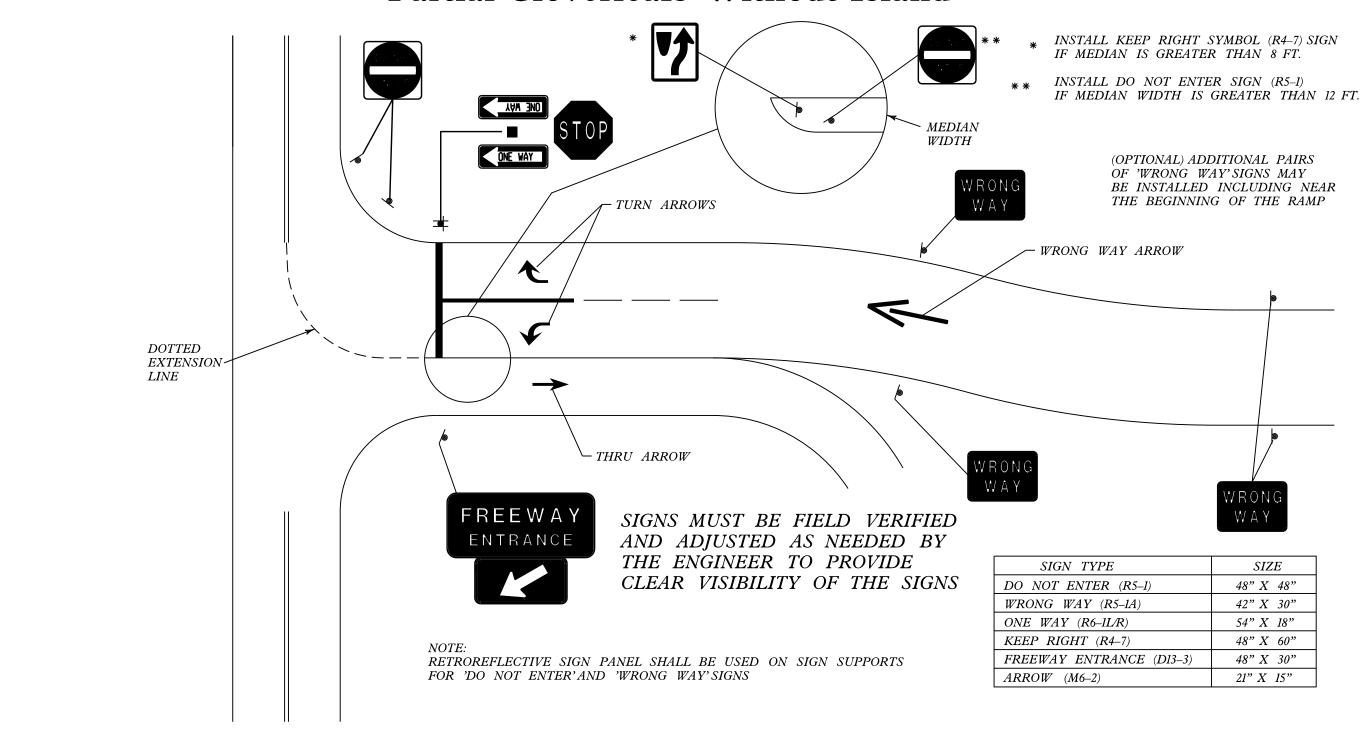
FILE NAME =	USER NAME = SMITHCJ	DESIGNED -	REVISED -		WRONG WAY TRAFFIC CO				WRONG WAY TRAFFIC CONTROL FOR				COUNTY	SHEETS	SHEET
c:\pw_work\pwidot\smithcj\d0355785\De	sign-sht-ARS-Will.dgn	DRAWN -	REVISED -	STATE OF ILLINOIS	MODIFIED DIAMOND 3 OF 3						2013-057SG	VARIOUS	50	47	
	PLOT SCALE = 100.0000 '/ in.	CHECKED -	REVISED -	DEPARTMENT OF TRANSPORTATION								CONTRAC	I NO. 6	0X31	
Default	PLOT DATE = 10/18/2013	DATE -	REVISED -			SHEET	OF	SHEETS	S STA.	TO STA.		ILLINOIS FED.	AID PROJECT		

Wrong Way Traffic Control for Partial Cloverleafs With Island

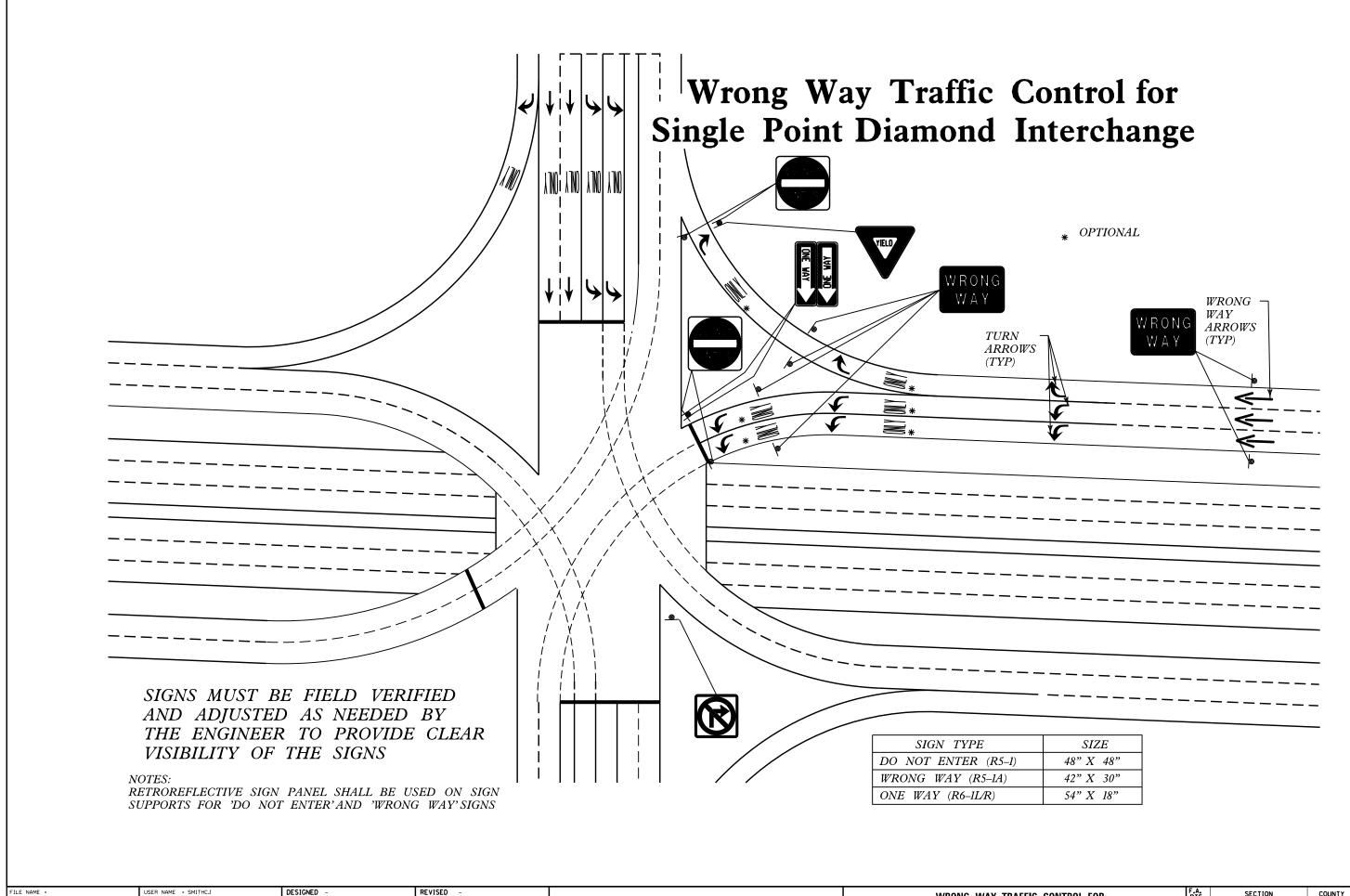


FILE NAME =	USER NAME = SMITHCJ	DESIGNED -	REVISED -		Whole two marrie contines for					Į.	F.A. RTF.	SECTION	COUNTY	TOTAL SHEET
c:\pw_work\pwidot\smithcj\d0355785\De	sign-sht-ARS-Will.dgn	DRAWN -	REVISED -	STATE OF ILLINOIS						l l	11122	2013-057SG	VARIOUS	50 48
	PLOT SCALE = 100.0000 ' / in.	CHECKED -	REVISED -	DEPARTMENT OF TRANSPORTATION	PARTIAL CLOVERLEAF WITH ISLAND							2777 7777		T NO. 60X31
Default	PLOT DATE = 10/18/2013	DATE -	REVISED -		SCALE:	SHEET	0F	SHEETS STA.	TO STA			ILLINOIS FED. AII		

Wrong Way Traffic Control for Partial Cloverleafs Without Island



FILE NAME =		USER NAME = SMITHCJ	DESIGNED -	REVISED -		WRONG WAY TRAFFIC CONTROL FOR PARTIAL CLOVERLEAF W/O ISLAND					RTE.	SECTION	COUNTY	SHEETS	SHEE!	
c:\pw_work\pwid	dot\smithcj\d0355785\Desig	n-sht-ARS-Will.dgn	DRAWN -	REVISED -	STATE OF ILLINOIS							2013-057SG	VARIOUS	50	49	
		PLOT SCALE = 100.0000 ' / in.	CHECKED -	REVISED -	DEPARTMENT OF TRANSPORTATION								CONTRAC	T NO. 6	OX31	
Default		PLOT DATE = 10/18/2013	DATE -	REVISED -		SCALE:	SHEET	OF	SHEETS	STA.	TO STA.		ILLINOIS FED.	AID PROJECT		



FILE NAME =	USER NAME = SMITHCJ	DESIGNED -	REVISED -		WRONG WAY TRAFFIC CONTROL FOR					F.A.	SECTION	COUNTY	TOTAL SHEET	
c:\pw_work\pwidot\smithcj\d0355785\Desig	n-sht-ARS-Will.dgn	DRAWN -	REVISED -	STATE OF ILLINOIS							2013-057SG	VARIOUS	50 50	
	PLOT SCALE = 100.0000 ' / in.	CHECKED -	REVISED -	DEPARTMENT OF TRANSPORTATION	SINGLE POINT DIAMOND DETAIL									T NO. 60X31
Default	PLOT DATE = 10/18/2013	DATE -	REVISED -		SCALE:	SHEET	OF	SHEETS	STA.	TO STA.		ILLINOIS FED. AI	D PROJECT	