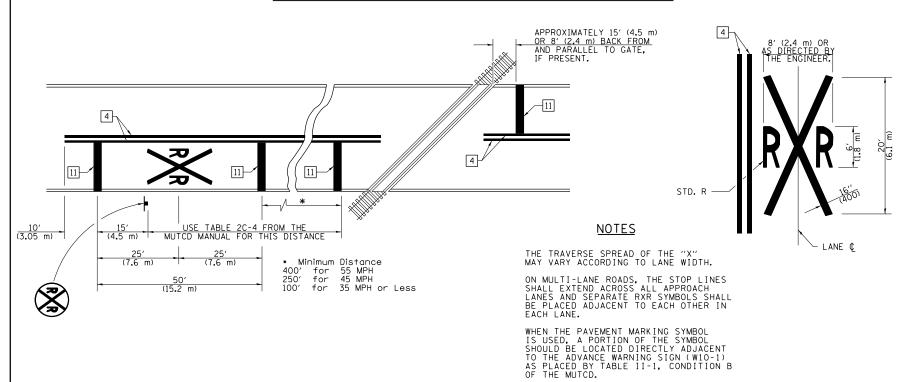
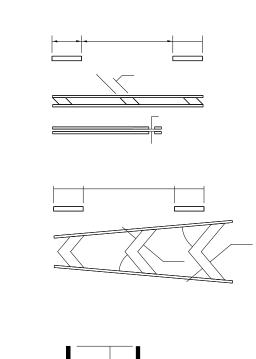
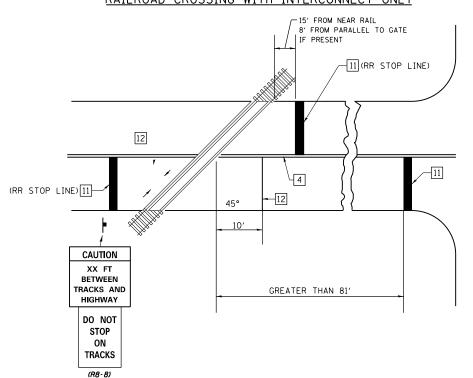
## PAVEMENT MARKINGS AT RAILROAD-HIGHWAY GRADE CROSSING

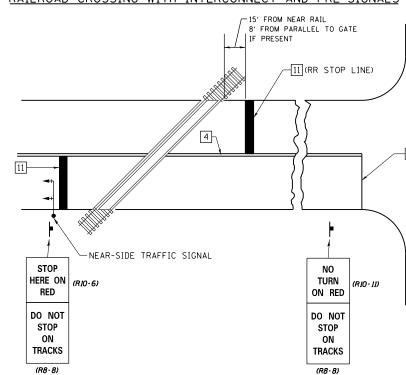




## RAILROAD CROSSING WITH INTERCONNECT ONLY



## RAILROAD CROSSING WITH INTERCONNECT AND PRE-SIGNALS



## SUPPLEMENTAL PAVEMENT MARKING TREATMENT FOR RAILROAD-HIGHWAY GRADE CROSSING

GENERAL NOTES

NOT TO SCALE

Note: All dimensions are in INCHES (millimeters) unless otherwise shown.

						DISTRICT 7 DETAIL NO. 78000001
FILE NAME =	USER NAME = steffenmk	DESIGNED -	REVISED -		PAVEMENT MARKING AND RAISED REFLECTIVE PAVEMENT MARKERS	F.A.P. SECTION COUNTY SHEETS NO.
c:\pw_work\pwidot\steffenmk\d0348246\D7	74633-sht-details.dgn	DRAWN -	REVISED -	STATE OF ILLINOIS		777 D7 HMA RESURF 2014-3 FAYETTE 17 17
	PLOT SCALE = 100.0000 ' / in.	CHECKED -	REVISED -	DEPARTMENT OF TRANSPORTATION	(RURAL & URBAN APPLICATIONS)	CONTRACT NO. 74633
	PLOT DATE = 10/15/2013	DATE -	REVISED -		SCALE: N/A SHEET NO. 4 OF 4 SHEETS STA. TO STA.	ILLINOIS FED. AID PROJECT