01-17-2020 LETTING ITEM 014

1

FOR INDEX OF SHEETS, SEE SHEET NO. 2

IMPROVEMENTS ARE LOCATED IN THE CITY OF DES PLAINES

TRAFFIC DATA:

WOLF RD

Z018 ADT = 9650 POSTED SPEED LIMIT = 35 MPH

TOUHY AVE

2014 ADT = 32600 POSTED SPEED LIMIT = 40 MPH

014

0

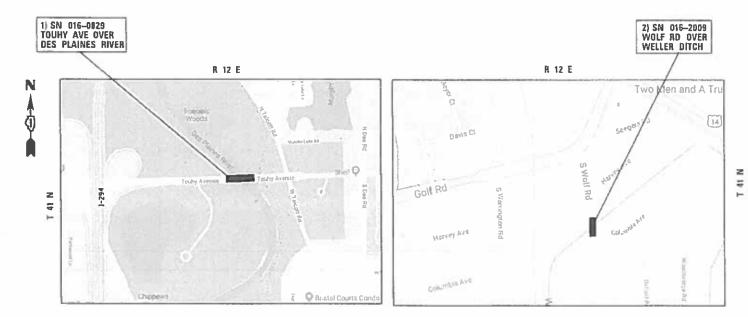
0

0

STATE OF ILLINOIS DEPARTMENT OF TRANSPORTATION

PROPOSED HIGHWAY PLANS

1) FAP ROUTE 341: TOUHY AVE OVER DES PLAINES RIVER 2) FAU ROUTE 2691: WOLF RD OVER WELLER DITCH SECTION 2019–071–BP PROJECT: STP–NHPP–HTU8(885) BRIDGE PAINTING COOK COUNTY C-91-440-19



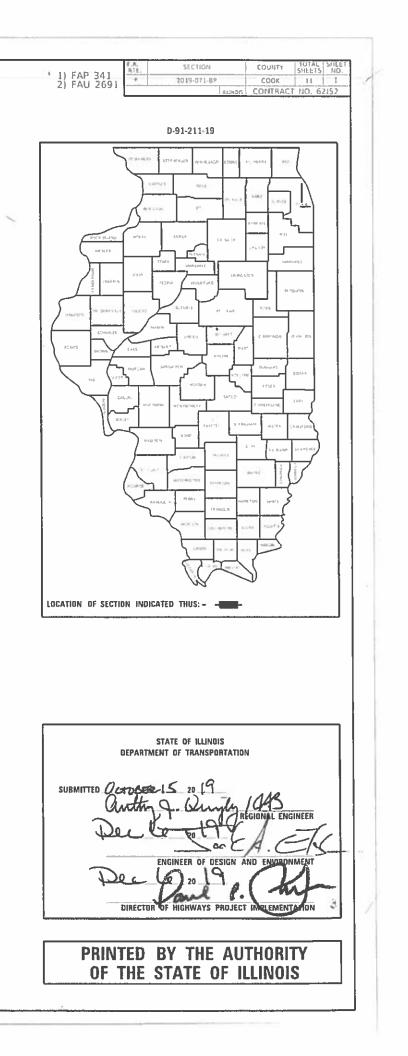
MAINE TOWNSHIP

FULL SIZE PLANS HAVE BEEN PREPARED USING STANDARD ENGINEERING SCALES, REDUCED SIZED PLANS WILL NOT CONFORM TO STANDARD SCALES. IN MAKING MEASUREMENTS ON REDUCED PLANS, THE ABOVE SCALES MAY BE USED.

J.U.L.1.E. JOINT UTILITY LOCATION INFORMATION FOR EXCAVATORS 1-800-892-0123 OR 811

PROJECT ENGINEER: MIDY, J. ALAIN (847) 221–3056 PROJECT MANAGER: AQUEEL, FAWAD (847) 705–4247

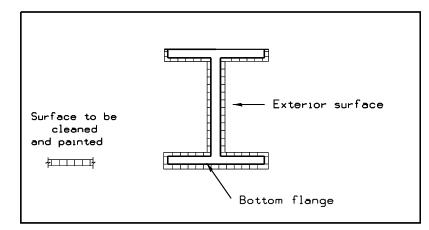
CONTRACT NO. 62J52



INDEX OF SHEETS

SHEET NO. DESCRIPTION

- COVER SHEET 1.
- 2. INDEX OF SHEETS, STATE STANDARDS, AND GENERAL NOTES
- з. SUMMARY OF QUANTITIES
- BRIDGE DETAILS SN 016-0829 4-7.
- 8-9. BRIDGE DETAILS SN 016-2009
- TRAFFIC CONTROL AND PROTECTION FOR SIDE ROADS. INTERSECTIONS. 10. AND DRIVEWAYS (TC-10)
- 11. ARTERIAL ROAD INFORMATION SIGN (TC-22)



STATE STANDARDS

STD. NO. DESCRIPTION

701001-02	OFF-RD OPERATIONS, 2L, 2W,MORE THAN 15' AWAY
701006-05	OFF-RD OPERATIONS, 2L, 2W, 15' TO 24' FROM PAVEMENT EDGE
701101-05	OFF-RD OPERATIONS, MULTILANE, 15' TO 24' FROM PAVEMENT EDGE
701106-02	OFF-RD OPERATIONS, MULTILANE, MORE THAN 15' AWAY
701501-06	URBAN LANE CLOSURE, 2L, 2W, UNDIVIDED
701606-10	URBAN LANE CLOSURE, MULTILANE, 2W WITH MOUNTABLE MEDIAN
701801-06	SIDEWALK, CORNER OR CROSSWALK CLOSURE
701901-08	TRAFFIC CONTROL DEVICES

THE CONTRACTOR SHALL COORDINATE CONSTRUCTION ACTIVITIES WITH UTILITY COMPANIES, AND THE CITY OF DES PLAINES.

THE CONTRACTOR WILL NOT BE ALLOWED TO SET UP A YARD OR FIELD OFFICE ON STATE PROPERTY WITHOUT WRITTEN PERMISSION FROM THE DEPARTMENT.

THE CONTRACTOR SHALL CONTACT THE DISTRICT ONE TRAFFIC CONTROL SUPERVISOR AT (847) 705-4470 A MINIMUM OF 72 HOURS IN ADVANCE OF BEGINING WORK.

PLAN DIMENSIONS AND DETAILS RELATIVE TO EXISTING PLANS ARE SUBJECT TO NOMINAL CONSTRUCTION VARIATIONS. THE CONTRACTOR SHALL FIELD VERIFY EXISTING DIMENSIONS AND DETAILS AFFECTING NEW CONSTRUCTION AND MAKE NECESSARY APPROVED ADJUSTMENTS PRIOR TO CONSTRUCTION OR ORDERING OF MATERIALS. SUCH VARIATIONS SHALL NOT BE CAUSE FOR ADDITIONAL COMPENSATION FOR A CHANGE IN SCOPE OF THE WORK. HOWEVER, THE CONTRACTOR WILL BE PAID FOR THE QUANTITY ACTUALLY FURNISHED BASED AT THE UNIT PRICE BID FOR THE WORK.

ALL VERTICAL CLEARANCE SIGNAGE, IF EXISTING, SHALL BE RESTORED TO THE CONDITION EXISTING PRIOR TO THE START OF WORK ASSOCIATED WITH THIS CONTRACT.

THE CONTRACTOR SHALL BE REQUIRED TO PROVIDE ACCESS TO ABUTTING PROPERTY AT ALL TIMES DURING THE CONSTRUCTION OF THIS PROJECT.

DO NOT SCALE PLANS FOR CONSTRUCTION DIMENSIONS.

ADJACENT TO AN AREA TO BE CLEANED AND PAINTED.

CLEANING AND PAINTING OF THE EXISTING STRUCTURAL STEEL SHALL BE AS SPECIFIED IN THE SPECIAL PROVISION FOR 'CLEANING AND PAINTING EXISTING STEEL STRUCTURES'.

SN Ø16-Ø829

ALL BEAMS, BEARINGS AND OTHER STRUCTURAL STEEL SHALL BE CLEANED PER NEAR WHITE BLAST CLEANING - SSPC-SP10 THESE AREAS SHALL BE PAINTED ACORDING TO THE REQUIREMENTS OF PAINT SYSTEM 1 -OZ/E/U. THE COLOR OF THE FINAL FINISH COAT FOR ALL INTERIOR STEEL SURFACES SHALL BE GRAY, MUNSELL NO 5B 7/1. THE COLOR OF THE FINAL FINISH COAT FOR THE EXTERIOR AND BOTTOM FLANGE OF THE FASCIA BEAMS SHALL BE REDDISH BROWN, MUNSELL NO 2.5YR 3/4.

ALL ITEMS (SUCH AS, BUT NOT LIMITED TO; CONDUITS, BRACKETS AND DECK DRAINS) ATTACHED TO OUTSIDE OF THE FASCIA BEAMS SHOULD BE CLEANED AND PAINTED

SN 016-2009

HANDRAIL ONLY SHALL BE CLEANED PER NEAR WHITE BLAST CLEANING - SSPC-SP10. THE AREA OF HANDRAIL SHALL BE PAINTED ACORDING TO THE REQUIREMENTS OF PAINT SYSTEM 1 -OZ/E/U, THE COLOR OF THE FINISH COAT SHALL BE GRAY, MUNSELL NO 5B 7/1.

A MINIMUM OF ONE (1) AIR MONITOR FOR SN 016-0829 WILL BE REQUIRED TO MONITOR ABRASIVE BLASTING AND A MINIMUM OF FOUR (4) FOR SN 016-2009.

CLEANING RESIDUES.

USER NAME = gorengautab	DESIGNED -	REVISED -								F.A. BTE	SECTION	COUNTY TOTAL SHE SHEETS N	IEET NO.
	DRAWN -	REVISED -	STATE OF ILLINOIS							*	2018-071-BP	СООК 11 2	2
PLOT SCALE = 100.0000 ' / in.	CHECKED -	REVISED -	DEPARTMENT OF TRANSPORTATION									CONTRACT NO. 62J52	2
PLOT DATE = 7/25/2019	DATE -	REVISED -		SCALE:	SHEET	OF	SHEETS	STA.	TO STA.		ILLINOIS FED.	AID PROJECT	

GENERAL NOTES

BEFORE STARTING ANY EXCAVATION, THE CONTRACTOR SHALL CALL 'J.U.L.I.E.' AT (800) 892-0123 OR 811 FOR FIELD LOCATIONS OF BURIED ELECTRIC, TELEPHONE AND GAS UTILITIES. (48 HOUR NOTIFICATION IS REQUIRED)

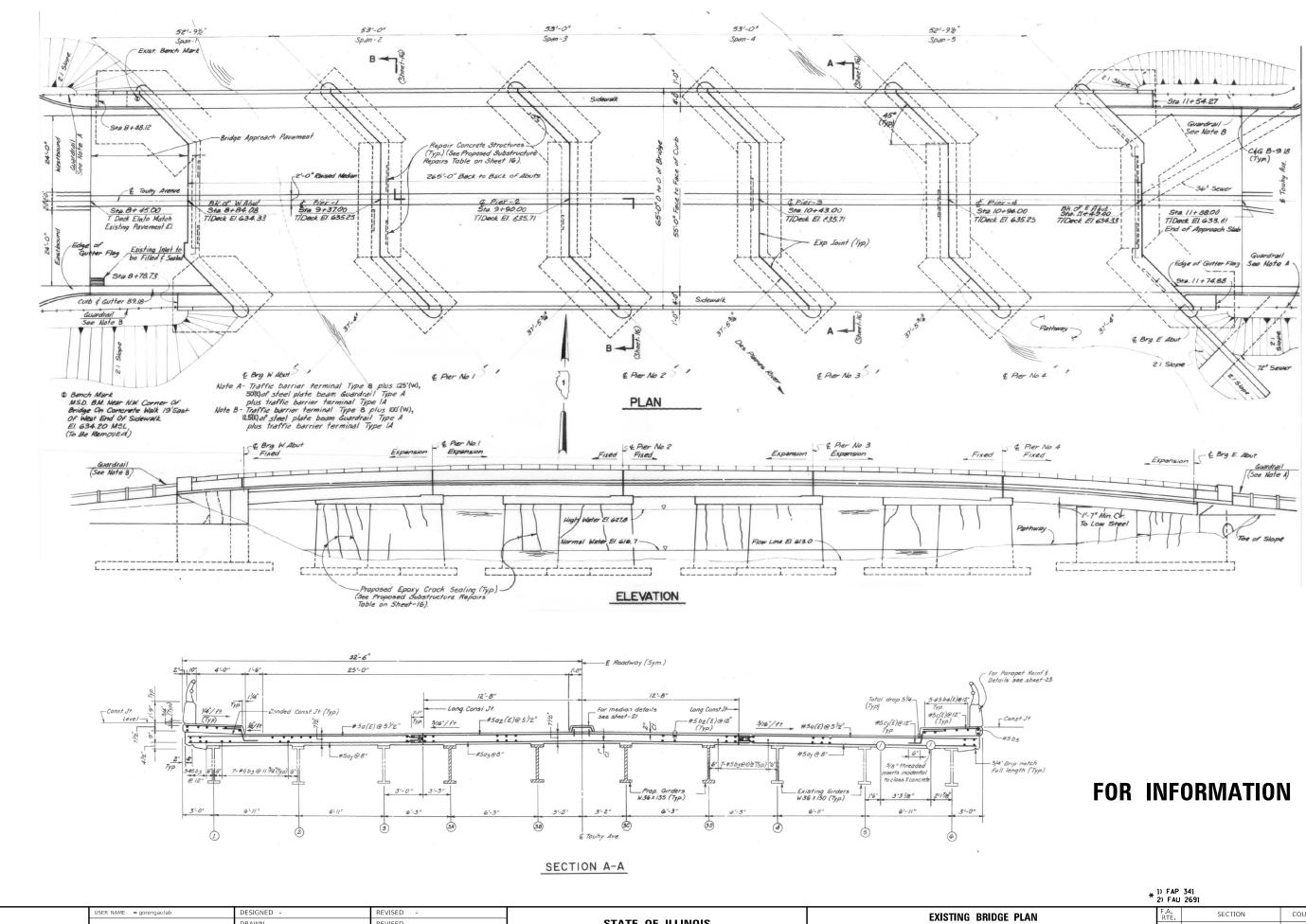
IT SHALL BE THE CONTRACTOR'S RESPONSIBILITY TO PROTECT AND PRESERVE THE EXISTING BRIDGE LIGHTING AT ANY LOCATIONS THAT LIGHTING IS ENCOUNTERED

GENERAL PAINT NOTES

OPERATIONS. SEE SPECIAL PROVISIONS FOR "CONTAINMENT AND DISPOSAL OF LEAD PAINT

* 1) FAP 341 2) FAU 2691

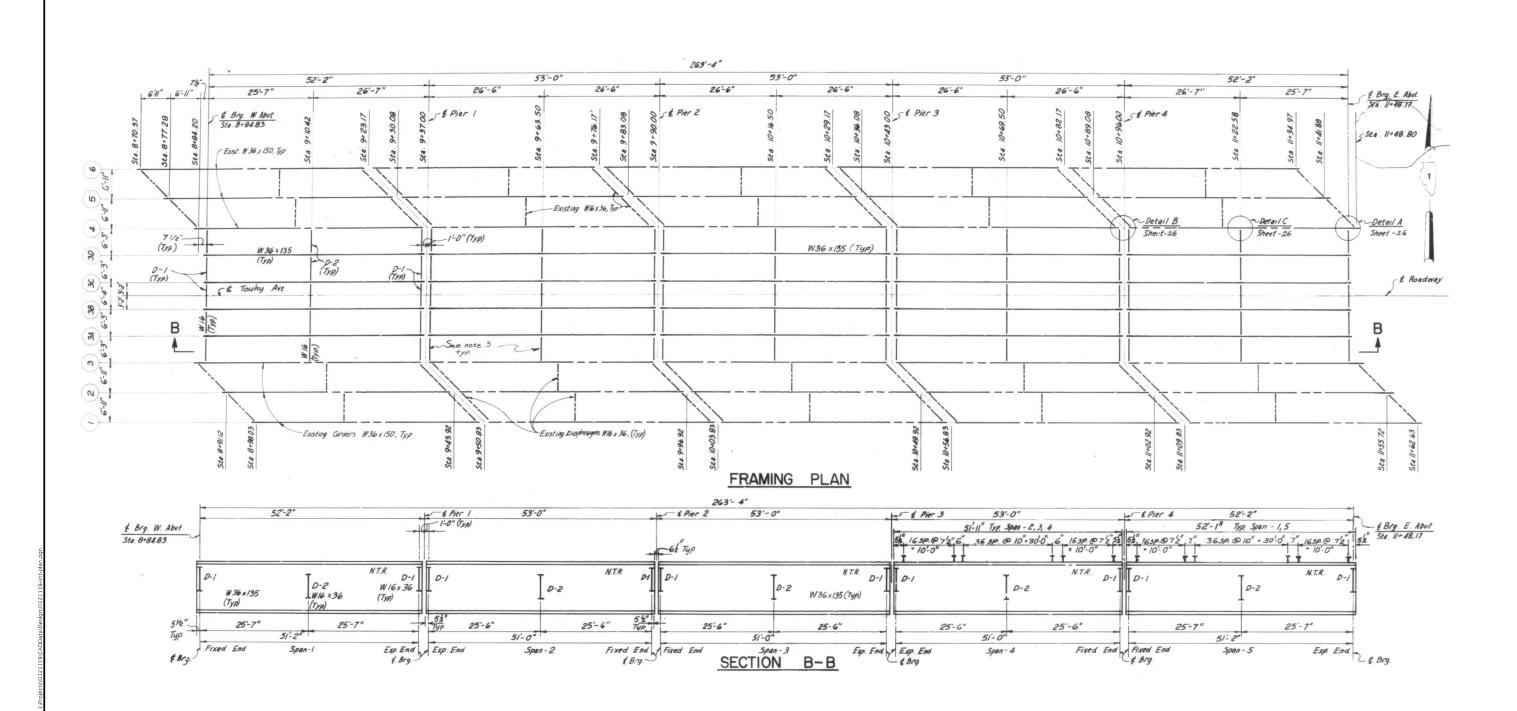
	SUMMARY OF QUANTITIES		URBAN		CO	NSTRUCTION TYPE C	CODE 0047		SUMMA	RY OF QUANTITIES				CO	NSTRUCT IO	N TYPE CO	DE	
CODE NO	ITEM	UNIT	TOTAL QUANTITIES	NHPP 80% FED 20% STATE 1) SN 016-0829	STP 80% FED 20% STATE 2) SN 016-2009			CODE NO		ITEM	UNIT	TOTAL QUANTITIES						
67000400	ENGINEER'S FIELD OFFICE, TYPE A	CAL MO	3	2	1													
67100100	MOBILIZATION	LSUM	1	0.5	0. 5													
70102625	TRAFFIC CONTROL AND PROTECTION, STANDARD 701606	L SUM	1	1														
70102640	TRAFFIC CONTROL AND PROTECTION, STANDARD 701801	L SUM	1	0. 5	0. 5													
20007112	CONTAINMENT AND DISPOSAL OF LEAD PAINT CLEANING RESIDUES	L SUM	1	0. 5	0. 5													
Z0010501	CLEANING AND PAINTING STEEL BRIDGE NO. 1	LSUM	1	1														
20010502	CLEANING AND PAINTING STEEL BRIDGE NO. 2	L SUM	1		1													
20030850	TEMPORARY INFORMATION SIGNING	SO FT	102. 8	51.4	51.4													
FILE NAME = pw:\\planroom.datJillnol	s.gov;PWID0T\Documents\D0T_01f1ces\D1str1ct_I\Projects\D121II9\CADData\Destgn\D121II9-sht-S PDR1			REVISED	- -		STATE OF I	LINOIS		SUMMARY Touhy ave over des plaines ri	OF QUANT			F.A RTE.	*1) FAP 341 2) FAU 2691 SECTIO 2019-07	-BP	COUNTY TO SHE	MS Ital sheet eets no. 11 3
	PLOT SCALE = 100.0000 '/ In. CHE PLOT DATE = 10/18/2019 DAT	ECKED - Te -		REVISED REVISED	-	D	PEPARTMENT OF TR	ANSPORTA	IION	SCALE: SHEET NO. OF			D STA.		D DIST. NO. 1 IL	LINOIS FED. AID F	CONTRACT N	0. 62J52



<i>y</i>	D E OTOTTE D				FX	ISTING B	BRIDGE
	DRAWN -	REVISED -	STATE OF ILLINOIS	тония			
PLOT SCALE = 100.0000 ' / in.	CHECKED -	REVISED -	DEPARTMENT OF TRANSPORTATION	TOUH	Y AVE OVER	DE2 PL	AINES
PLOT DATE = 7/26/2019	DATE -	REVISED -		SCALE:	SHEET 1	OF 4 5	SHEETS
						-	/

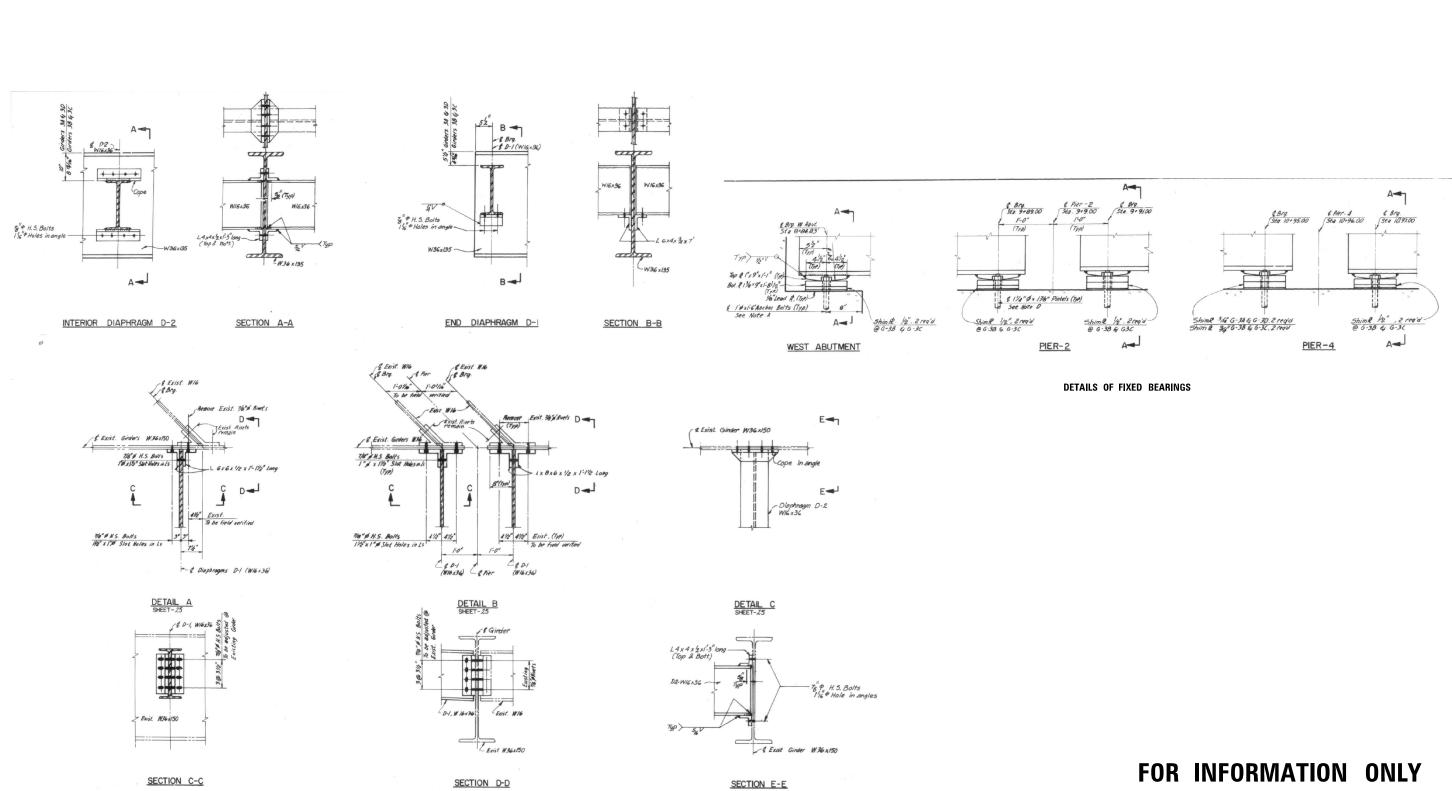
FOR INFORMATION ONLY

			* 1) FAP * 2) FAU	341 2691					
DGI	e plan		F.A. RTE	SECTIO	ОN		COUNTY	TOTAL SHEETS	SHEET NO.
ES	ES RIVER (SN 016–0829)			2019-07	1-BP		СООК 11 4		
		(0.0 0.0 0020)	CONTRACT NO. 62J52						2J52
TS	STA.	TO STA.		IL	LINOIS	FED. AI	D PROJECT		

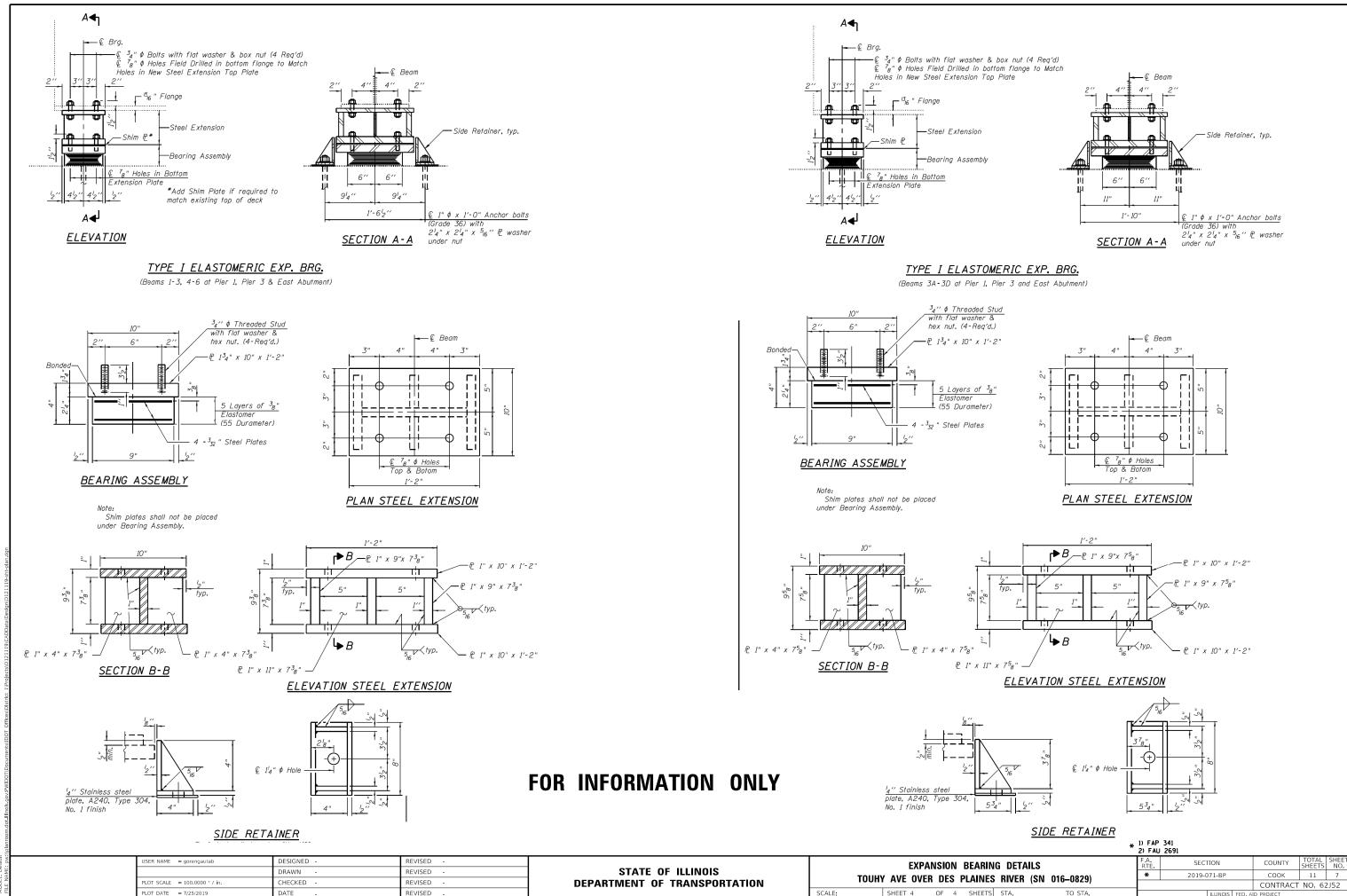


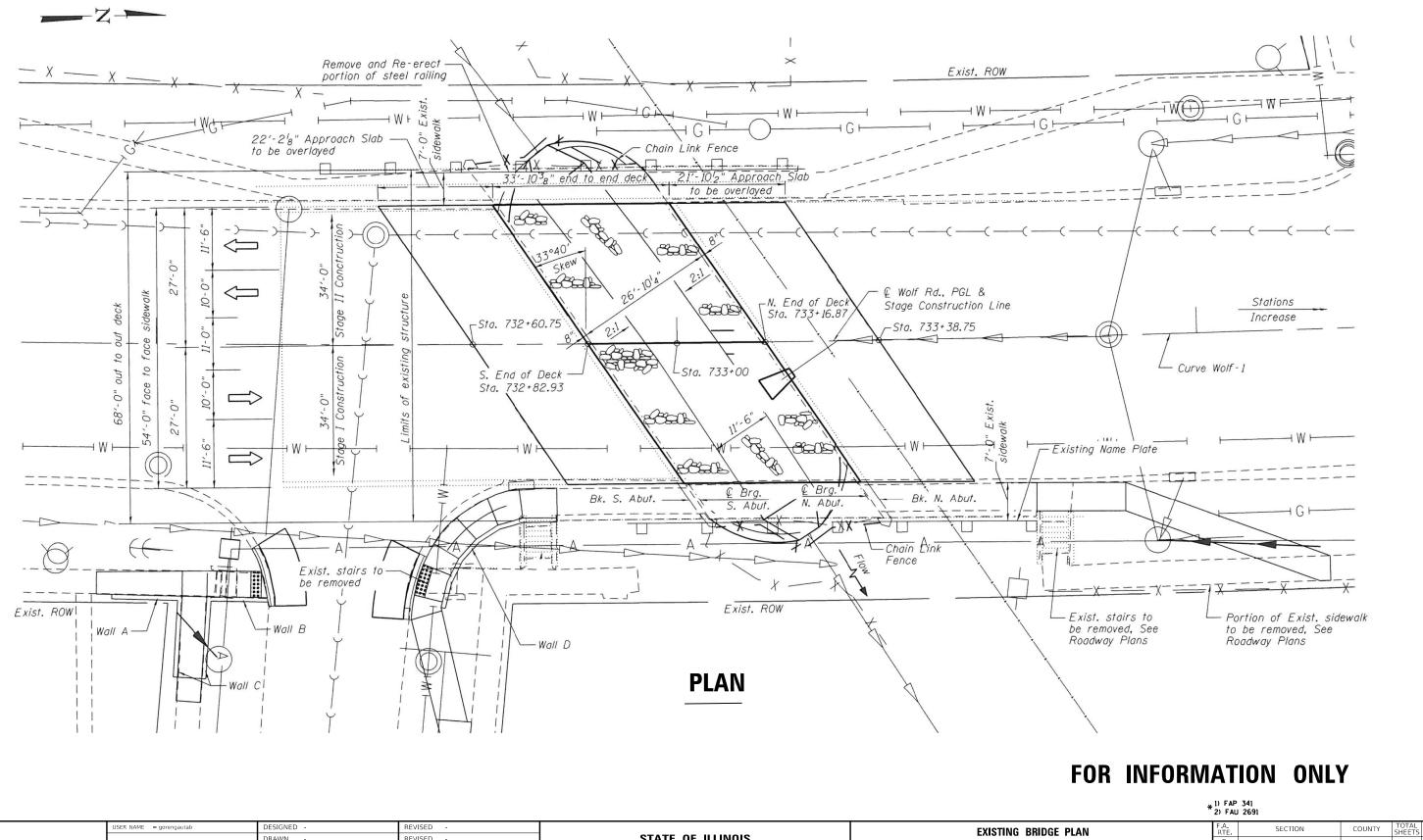
					* 1) FAP 341 2) FAU 2691	
USER NAME = gorengautab	DESIGNED -	REVISED -		EXISTING BRIDGE FRAMING PLAN	F.A. SECTION COUNTY TOTAL SHEETS	_ SHEET
	DRAWN -	REVISED -	STATE OF ILLINOIS	TOUHY AVE OVER DES PLAINES RIVER (SN 016-0829)	* 2019-070-BP COOK 11	5
PLOT SCALE = 100.0000 ' / in.	CHECKED -	REVISED -	DEPARTMENT OF TRANSPORTATION	TUUHT AVE UVER DES PLAINES RIVER (SIN UTO-0629)	CONTRACT NO. 6	62J52
PLOT DATE = 7/25/2019	DATE -	REVISED -		SCALE: SHEET 2 OF 4 SHEETS STA. TO STA.	ILLINOIS FED. AID PROJECT	

FOR INFORMATION ONLY



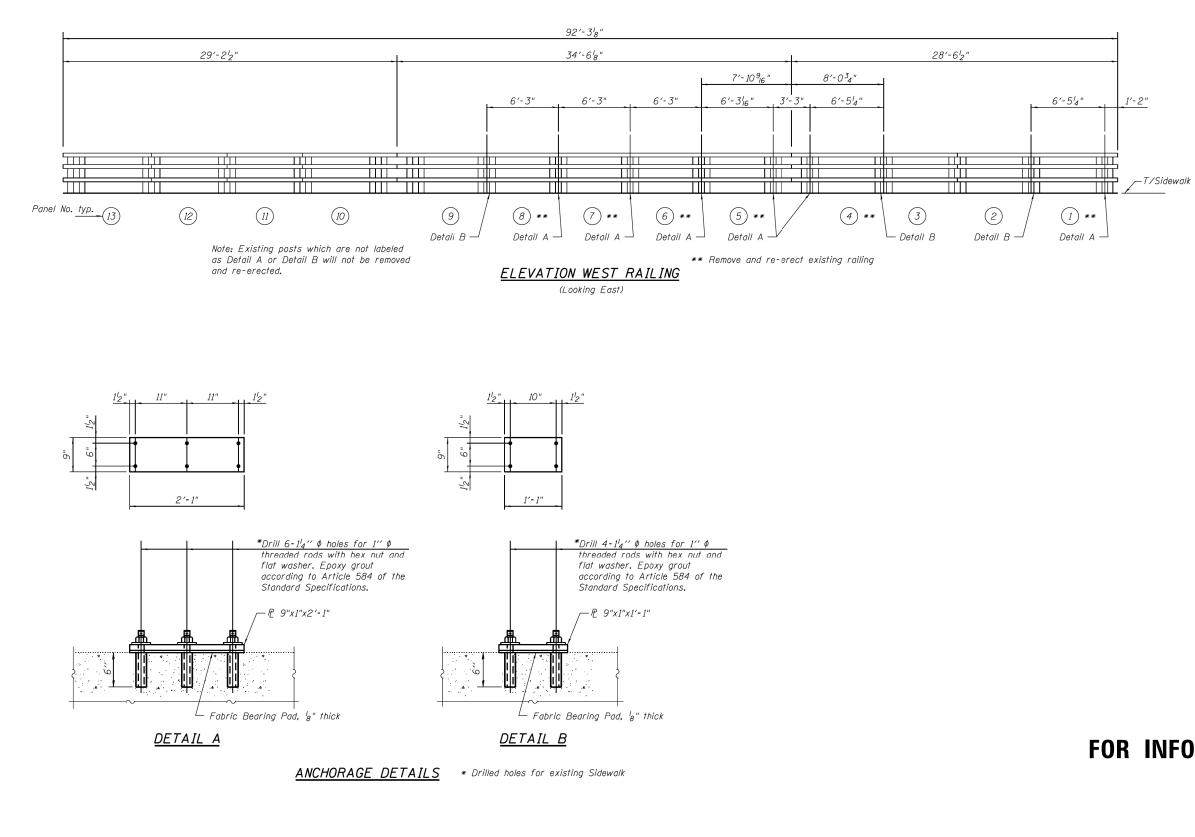
						* 1) FAP 2) FAU			
USER NAME = gorengautab	DESIGNED -	REVISED -		FXIST	NG DIAPHRAGMS AND FIXED BEARINGS DETALS	F.A. BTE	SECTION	COUNTY	TOTAL SHEET SHEETS NO.
	DRAWN -	REVISED -	STATE OF ILLINOIS	TOUHY AVE OVER DES PLAINES RIVER (SN 016–0829)		*	2119-071-BP	соок	11 6
PLOT SCALE = 100.0000 ' / in.	CHECKED -	REVISED -	DEPARTMENT OF TRANSPORTATION	1004	T AVE OVER DES PLAINES RIVER (SIN 010-0629)			CONTRACT	NO 62J52
PLOT DATE = 7/25/2019	DATE -	REVISED -		SCALE:	SHEET 3 OF 4 SHEETS STA. TO STA.		ILLINOIS FED. A	ID PROJECT	





USER NAME = gorengautab	DESIGNED -	REVISED -			EXISTING BRIDGE	F.A. BTE	SECTION	COUNTY TOTAL SHEETS	SHEET NO.	
	DRAWN -	REVISED -	STATE OF ILLINOIS	WOLF RD OVER WELLER'S DITCH (SN 016–2009)			*	2019-071-BP	COOK 11	8
PLOT SCALE = 100.0000 ' / in.	CHECKED -	REVISED -	DEPARTMENT OF TRANSPORTATION						CONTRACT NO. 62	2J52
PLOT DATE = 7/25/2019	DATE -	REVISED -		SCALE:	SHEET 1 OF 2 SHEETS	STA. TO STA.	ILLINOIS FED. AID PROJECT		ID PROJECT	

'DEL: Default = NAME: ow'

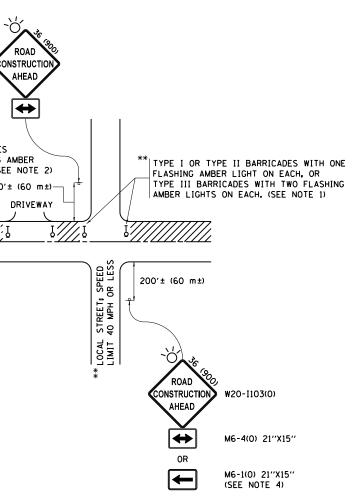


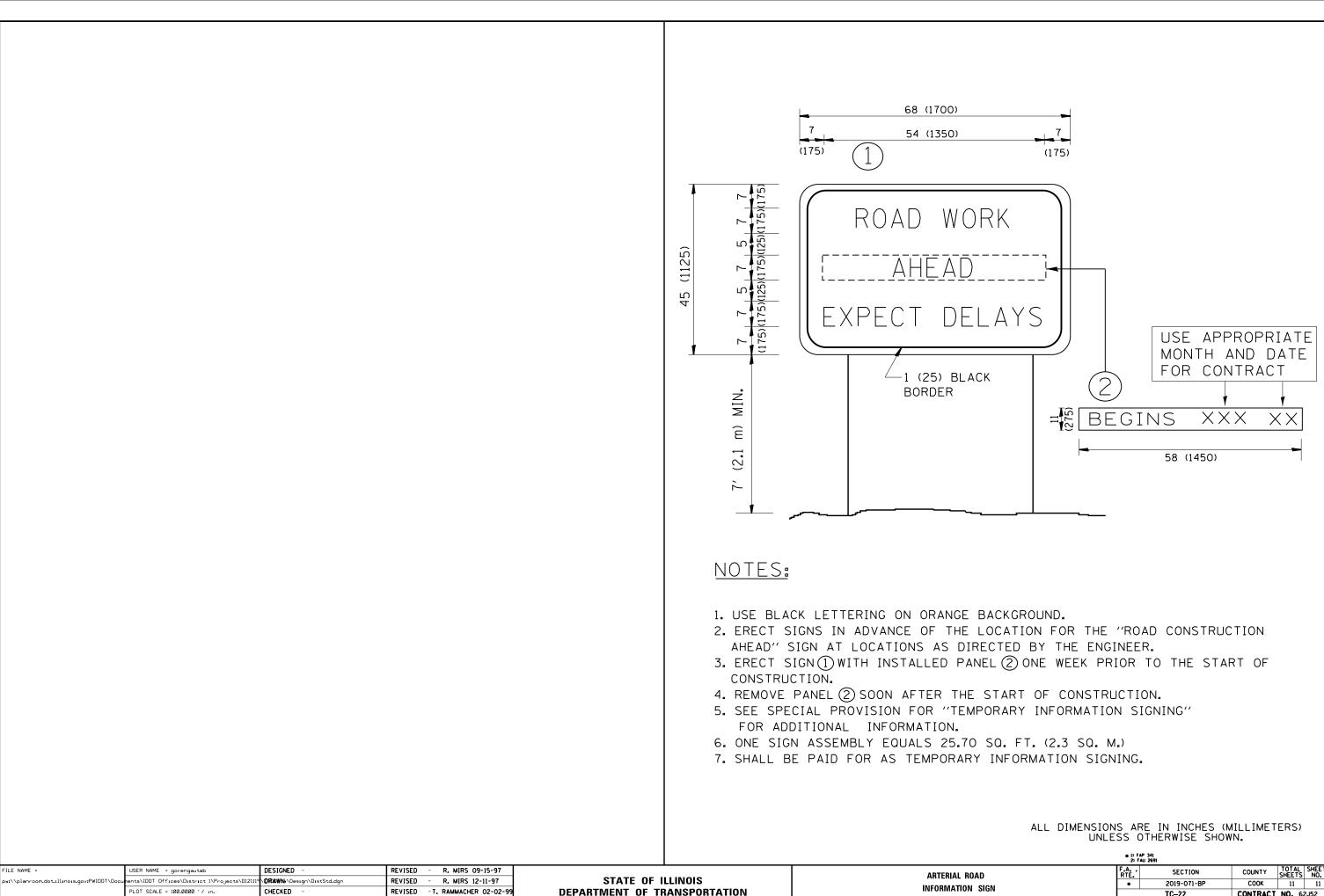
ANCHORAGE DETAILS

		_			1) FAP 341 * 2) FAU 2691	
USER NAME = gorengautab	DESIGNED -	REVISED -		EXISTING RAILING	F.A. SECTION	COUNTY TOTAL SHEET
	DRAWN -	REVISED -	STATE OF ILLINOIS		* 2019-071-BP	COOK 11 9
PLOT SCALE = 100.0000 / in.	CHECKED -	REVISED -	DEPARTMENT OF TRANSPORTATION	WOLF RD OVER WELLER'S DITCH (SN 016-2009)		CONTRACT NO. 62J52
PLOT DATE = 7/25/2019	DATE -	REVISED -		SCALE SHEET 2 OF 2 SHEETS STA. TO STA.	ILLINOIS FED	D. AID PROJECT

FOR INFORMATION ONLY

	TYPE I OP TYPE II BAPPICADES WITH ONE TYPE I OP TYPE II BAPPICADES WITH ONE TYPE I OP TYPE II BAPPICADES WITH ONE TIPE II OP TYPE II BAPPICADES WITH ONE TYPE II OP TYPE II OP TYPE II BAPPICADES WITH ONE TYPE II OP TYPE II OP TYPE II BAPPICADES WITH ONE TYPE II OP TYPE II OP TYPE II BAPPICADES WITH ONE TYPE II OP TYPE II OP TYPE II BAPPICADES WITH ONE TYPE II OP TYPE II OP TYPE II BAPPICADES WITH ONE TYPE II OP TYPE II OP TYPE II BAPPICADES WITH ONE TYPE II OP TYPE II OP TYP
	 NOTES: 1. SIDE ROAD WITH A SPEED LIMIT OF 40 MPH (60 km/h) OR LESS AS SHOWN ON THE DRAWING AND AS DIRECTED BY THE ENGINEER: a) ONE "ROAD CONSTRUCTION AHEAD" SIGN 36 × 36 (900×900) WITH A FLASHER MOUNTED ON IT APPROXIMATELY 200' (60 m) IN ADVANCE OF THE MAIN ROUTE. b) THE CLOSED PORTION OF THE MAIN ROUTE SHALL BE PROTECTED BY ELOCKING WITH A SPEED LIMIT GREATER THAN 40 MPH (60 km/h) AS SHOWN ON THE DRAWING AND AS DIRECTED BY THE ENGINEER: c) ONE "ROAD CONSTRUCTION AHEAD" SIGN 48 × 48 (1,2 m × 1,2 m) WITH A FLASHER MOUNTED ON IT APPROXIMATELY 500' (150 m) IN ADVANCE OF THE MAIN ROUTE. c) ONE "ROAD CONSTRUCTION AHEAD" SIGN 48 × 48 (1,2 m × 1,2 m) WITH A FLASHER MOUNTED ON IT APPROXIMATELY 500' (150 m) IN ADVANCE OF THE CLOSED PORTION OF THE MAIN ROUTE SHALL BE PROTECTED BY BLOCKING WITH TYPE I. IT BARRICADES, 1/2 OF THE CROSS SECTION OF THE CLOSED PORTION. c) ONE "ROAD CONSTRUCTION AHEAD" SIGN 48 × 48 (1,2 m × 1,2 m) WITH A FLASHER MOUNTED. c) THE CLOSED PORTION. OF THE MAIN ROUTE SHALL BE PROTECTED BY BLOCKING WITH TYPE III BARRICADES ON DRUMS AT HALF THE SPACING DURING DAT OPERATIONS. CONES SHALL BE A MINIMUM OF 28 (710) IN HEIGHT. when THE SIDE ROAD LIES BETWEEN THE BEGINNING OF THE MAINING S28 (710) IN HEIGHT. when THE SIDE ROAD LIES BETWEEN THE BEGINNING OF THE MAININE SIGNING AND THE WORK ZONE, A SINCLE HEADED ARROW (M6-4).
FILE NAME = USER NAME = gorengautab DESIGNED - L.H.A. REVISED - A. HOUSEH 10-15-96	All dimensions are in inches (millimeters) unless otherwise shown. ************************************
pwt\lplanroom.dot.illinois.gov:PWIDDT\Documents\IDDT Offices\District I\Projects\DI2III ORAWNA\Design\DistStd.dgn REVISED - T. RAMMACHER 01-06-00 PLOT SCALE = 100.0000 // in. CHECKED - REVISED - A. SCHUETZE 07-01-13 Default PLOT DATE = 7/26/2019 DATE - 06-89 REVISED - A. SCHUETZE 09-15-16	ILLINUIS SIDE DOADS INTERSECTIONS AND DRIVEWAYS • 2019-071-BP COOK 11 10





REVISED - T. RAMMACHER 02-02-99 **DEPARTMENT OF TRANSPORTATION** REVISED - C. JUCIUS 01-31-07 SCALE: NONE SHEET NO. 1 OF 1 SHEETS

PLOT DATE = 7/26/2019

DATE

ALL	DIMENSIONS	ARE	IN	INCHES	(MILLIMETERS)
	UNLESS	5 OTH	IER	WISE S⊦	IOWN.

	2) FAU 2691										
RO	AD		F.A RTE.	SECTION	COUNTY	TOTAL SHEETS	SHEET NO.				
N SIGN		•	2019-071-BP	COOK	11	11					
114			TC-22 CONTRACT NO. 62J5								
	STA.	TO STA.	FED. ROAD DIST. NO. 1 ILLINOIS FED. AID PROJECT								