01-17-2020 LETTING ITEM 079

INDEX OF SHEETS

- **COVER SHEET** GENERAL NOTES
- SUMMARY OF QUANTITIES
- EXAMPLE WORK SHEETS PAVEMENT MARKING DETAILS

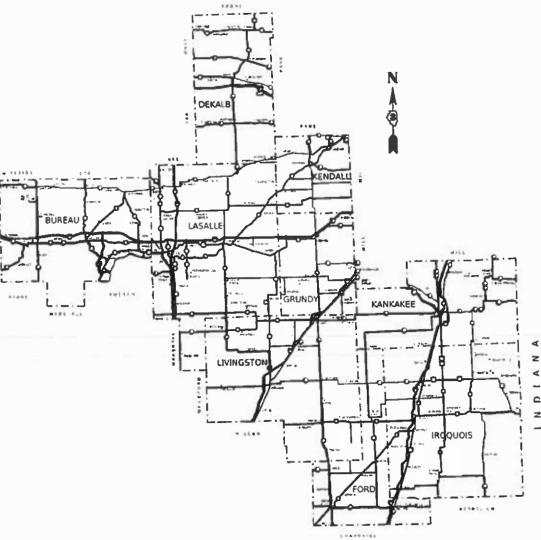
STATE OF ILLINOIS

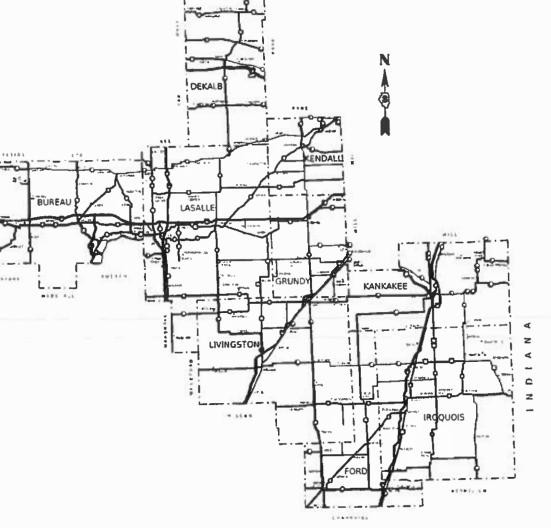
DEPARTMENT OF TRANSPORTATION

PROPOSED HIGHWAY PLANS

VARIOUS ROUTES SECTION D3 GRVD PVMNT MRKG 20-21 HIGH TYPE PAVEMENT MARKING VARIOUS COUNTIES


M-60-014-20





RUNCIS CONTRACT NO 46533





PRINTED BY THE AUTHORITY OF THE STATE OF ILLINOIS

STANDARDS

701006-05 " OFF-RD OPERATIONS, 2L, 2W, 15' (4.5 m) TO 24" (600 mm) FROM PAVEMENT EDGE OFF-RD OPERATIONS, MULTILANE, 15' (4.5 mm) TO 24" (600 mm) FROM 701101-05 PAVEMENT EDGE LANE CLOSURE, 2L. 2W, DAY ONLY, FOR SPEEDS ≥ 45 MPH 701201-05 701301-04 LANE CLOSURE, 2L. 2W, SHORT TIME OPERATIONS 701311-03 LANE CLOSURE 2L, 2W MOVING OPERATIONS-DAY ONLY 701400-09 APPROACH TO LANE CLOSURE, FREEWAY/EXPRESSWAY

701401-12 LANE CLOSURE, FREEWAY/EXPRESSWAY 701406-12 LANE CLOSURE, FREEWAY/EXPRESSWAY, DAY OPERATIONS ONLY

LANE CLOSURE, MULTILANE, AT ENTERANCE OR EXIT RAMP, FOR 701411-09 SPEEDS ≥ 45 MPH

LANE CLOSURE, MULTILANE, INTERMITTENT OR MOVING OPER, FOR 701426-09 SPEEDS ≥ 45 MPH LANE CLOSURE. MULTILANE, INTERMITTENT OR MOVING OPER., FOR

701427-05 SPEEDS ≤ 40 MPH TRAFFIC CONTROL SETUP AND REMOVAL FREEWAY/EXPRESSWAY 701428-01

URBAN LANE CLOSURE, 2L, 2W, UNDIVIDED 701501-06

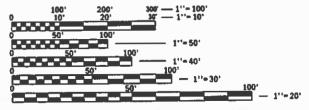
URBAN LANE CLOSURE, 2L, 2W, WITH BIDIRECTIONAL LEFT TURN LANE 701502-09

URBAN LANE CLOSURE, MULTILANE, IW OR 2W WITH NONTRAVERSABLE 701601-09

URBAN LANE CLOSURE, MULTILANE, 2W WITH BIDIRECTIONAL LEFT TURN LANE 701602-10

URBAN LANE CLOSURE, MULTILANE INTERSECTION

TRAFFIC CONTROL DEVICES



FULL SIZE PLANS HAVE BEEN PREPARED USING STANDARD ENGINEERING SCALES. REDUCED SIZED PLANS WILL NOT CONFORM TO STANDARD SCALES. IN MAKING MEASUREMENTS ON REDUCED PLANS, THE ABOVE SCALES MAY BE USED.

JOINT LITILITY LOCATION INFORMATION FOR EXCAVATION 1-800-892-0123

PROJECT ENGINEER: THOMAS SCHAEFER, P.E. **UNIT CHIEF: RON WOODSHANK** DISTRICT 3 NO. (815) 434-6131 **CONTRACT NO. 46533**

GENERAL NOTES

PLAN DIMENSIONS AND DETAILS RELATIVE TO EXISTING PLANS ARE SUBJECT TO NOMINAL CONSTRUCTION VARIATIONS. THE CONTRACTOR SHALL FIELD VERIFY EXISTING DIMENSIONS AND DETAILS AFFECTING NEW CONSTRUCTION AND MAKE NECESSARY APPROVED ADJUSTMENTS PRIOR TO CONSTRUCTION OR ORDERING OF MATERIALS. SUCH VARIATIONS SHALL NOT BE CAUSE FOR ADDITIONAL COMPENSATION FOR A CHANGE IN SCOPE OF WORK; HOWEVER, THE CONTRACTOR WILL BE PAID FOR THE QUANTITY ACTUALLY FURNISHED AT THE UNIT PRICE BID FOR THE WORK.

FOR STABILIZATION, ALL TYPE III BARRICADES WILL REQUIRE A MINIMUM OF FOUR SAND BAGS PER BARRICADE.

ANY REFERENCE TO A STANDARD IN THESE PLANS SHALL BE INTERPRETED TO MEAN THE EDITION AS INDICATED BY THE SUBNUMBER SHOWN IN THE LIST OF STANDARDS OR THE COPY INCLUDED IN THESE PLANS.

COMMITMENTS

STATE OF ILLINOIS
DEPARTMENT OF TRANSPORTATION
DISTRICT THREE
AS BUILT INFORMATION

AS BUILT INFORMATION

STATE OF ILLINOIS
DEPARTMENT OF TRANSPORTATION
DISTRICT THREE

SUPERVISING CONSTRUCTION FIELD ENGINEER
PREPARED BY:

RESIDENT ENGINEER / TECHNICIAN

DISTRICT STUDIES & PLANS ENGINEER

DATE: 10-16-17

START & END DATES OF CONSTRUCTION:

INSPECTORS:

EXAMINED BY:

DISTRICT CONSTRUCTION ENGINEER

DISTRICT MATERIALS ENGINEER

DISTRICT OPERATIONS ENGINEER

ı	FILE NAME	USER NAME : woodshanket	DESIGNED - EM	REVISED	0				ROUTE	SECTION	COUNTY	TOTAL	SHEET NO.
_	pwt planroom.dot.illinois.gov:PWIDDI Docu	ments 1001 Offices\District 3 Projects 03465	33DRADBIN o D346533-GM/er.dgn	REVISED	STATE OF ILLINOIS		GENERAL NOTES		VARIOUS	D3 GRVD PVMNT MRKG 20-21	VARIOUS	15	2
		PLDT SCALE = 100.0000 1/ 10.	CHECKED - RW	REVISED -	DEPARTMENT OF TRANSPORTATION					· · · · · · · · · · · · · · · · · · ·	CONTRA	CT NO. 4/	533
- 1	Default	PLOT DATE = 10/8/2019	DATE - 7/2/19	REVISED		SCALE:	SHEET 1 OF 1 SHEETS STA.	TO STA.		ILLINOIS FED. AI	D PROJECT		

				CONSTR. CODE
				100%
				STATE
				PAVEMENT MARKING
CODE			TOTAL	0021
NO.	ITEM	UNIT	QUANTITY	NONE
78000100	THERMOPLASTIC PAVEMENT MARKING - LETTERS AND SYMBOLS	SQ FT	4,000	4,000
78000200	THERMOPLASTIC PAVEMENT MARKING - LINE 4"	FOOT	5,000	5 , 000
78000400	THERMOPLASTIC PAVEMENT MARKING - LINE 6"	FOOT	1,000	1,000
70000400	THE MICH EAST TO TAVENENT MAINTING - LINE 0	1001	1,000	1,000
70000500	THERMODIA CTIC DAVEMENT MARKING LINE OF	F00T	2,000	2.000
78000500	THERMOPLASTIC PAVEMENT MARKING - LINE 8"	FOOT	3,000	3,000
78000600	THERMOPLASTIC PAVEMENT MARKING - LINE 12"	FOOT	1,000	1,000
78000650	THERMOPLASTIC PAVEMENT MARKING - LINE 24"	FOOT	1,000	1,000
78001110	PAINT PAVEMENT MARKING - LINE 4"	FOOT	70,000	70,000
78001130	PAINT PAVEMENT MARKING - LINE 6"	FOOT	29,000	29,000
78003130	PREFORMED PLASTIC PAVEMENT MARKING, TYPE B - LINE 6"	FOOT	3,000	3,000
78003180	PREFORMED PLASTIC PAVEMENT MARKING, TYPE B - LINE 24"	FOOT	1,000	1,000
78008210	POLYUREA PAVEMENT MARKING TYPE I - LINE 4"	FOOT	800,000	800,000
	The state of the s			200,000
78008230	POLYUREA PAVEMENT MARKING TYPE I - LINE 6"	FOOT	75,000	75,000
, 0000230	TOUTONES TAVEMENT MANKING THE 1 - LINE 0	1001	73,000	75,000
70000000	DOLVHDEA DAVEMENT MADIZING TYPE I LIVE C''		25.000	25, 000
78008240	POLYUREA PAVEMENT MARKING TYPE I - LINE 8"	FOOT	25,000	25,000
78009000	MODIFIED URETHANE PAVEMENT MARKING - LETTERS AND SYMBOLS	SQ FT	8,000	8,000

SCALE:

FILE NAME =	USER NAME = woodshankrl	DESIGNED - EM	REVISED -
pw:\\planroom.dot.illinois.gov:PWIDOT\Docu	ments\IDOT Offices\District 3\Projects\D3465	33 DBADDUN a\D346533 -E Mver.dgn	REVISED -
	PLOT SCALE = 100.0000 '/ in.	CHECKED - RW	REVISED -
Default	PLOT DATE = 10/10/2019	DATE - 7/2/19	REVISED -

					ROUTE SECTION				COUNTY	TOTAL SHEETS			
SUMMARY OF QUANTITIES			ES	VARIOUS	D3 GRVD PVMN	NT MRKG	20-21	VARIOUS	15				
											CONTRAC	T NO.	465
	SHEET	1	OF 3	SHEET	STA.	TO STA.			ILLINOIS	FED. A	ID PROJECT		

CONSTR. CODE

				100%
				STATE
				PAVEMENT MARKING
CODE			TOTAL	0021
NO.	ITEM	UNIT	QUANTITY	NONE
78009004	MODIFIED URETHANE PAVEMENT MARKING - LINE 4"	FOOT	600,000	600,000
78009006	MODIFIED URETHANE PAVEMENT MARKING - LINE 6"	FOOT	80,000	80,000
78009008	MODIFIED URETHANE PAVEMENT MARKING - LINE 8"	FOOT	60,000	60,000
78009012	MODIFIED URETHANE PAVEMENT MARKING - LINE 12"	FOOT	8,000	8,000
78009024	MODIFIED URETHANE PAVEMENT MARKING - LINE 24"	FOOT	3,000	3,000
X0327979	PAVEMENT MARKING REMOVAL - GRINDING	SQ FT	500	500
X0327980	PAVEMENT MARKING REMOVAL - WATER BLASTING	SQ FT	500	500
X2700002	PREFORMED PLASTIC PAVEMENT MARKING, TYPE B - LINE 8", SPECIAL	FOOT	10,000	10,000
X7800815	HOT SPRAY THERMOPLASTIC PAVEMENT MARKING LINE - 4 INCH	FOOT	200,000	200,000
X7800835	HOT SPRAY THERMOPLASTIC PAVEMENT MARKING LINE - 6 INCH	FOOT	30,000	30,000
X7800845	HOT SPRAY THERMOPLASTIC PAVEMENT MARKING LINE - 8 INCH	FOOT	5,000	5,000
X7830068	GROOVING FOR RECESSED PAVEMENT MARKING, LETTERS, NUMBERS AND SYMBOLS	SQ FT	4,000	4,000
X7830070	GROOVING FOR RECESSED PAVEMENT MARKING 5"	FOOT	30,000	30,000
X7830074	GROOVING FOR RECESSED PAVEMENT MARKING 7"	FOOT	25,000	25,000

SCALE:

FILE NAME =	USER NAME = woodshankrl	DESIGNED -	EM	REVISED -
pw:\\planroom.dot.illinois.gov:PWIDOT\Documents\I	DOT Offices\District 3\Projects\D346533\CADData\D3465	33 ⊡√RoAAN/M gn –	EM	REVISED -
	PLOT SCALE = 100.0000 ' / in.	CHECKED -	RW	REVISED -
Default	PLOT DATE = 10/8/2019	DATE -	7/2/19	REVISED -

STATE OF ILLINOIS DEPARTMENT OF TRANSPORTATION

611		A D\/	05.011	A B ITIT	IEO			ROUTE	ROUTE SECTION			COUNTY	TOTAL SHEETS	SHEET NO.
SUMMARY OF QUANTITIES					VARIOUS D3 GRVD PVMNT MRKG 20-21			VARIOUS	15	4				
												CONTRAC	T NO. 4	6533
SHEET	2	OF 3	SHEETS	STA.		TO STA.				ILLINOIS	FED. AI	D PROJECT		

CONSTR. CODE 100%

			[CONSTR. CODE
				100%
				STATE
				PAVEMENT MARKING
CODE			TOTAL	0021
NO.	ITEM	UNIT	QUANT I TY	NONE
X7830076	GROOVING FOR RECESSED PAVEMENT MARKING 9"	FOOT	3,000	3,000
X7830078	GROOVING FOR RECESSED PAVEMENT MARKING 13"	FOOT	500	500
X7830090	GROOVING FOR RECESSED PAVEMENT MARKING 25"	FOOT	1,000	1,000
Z0008758	AERIAL SPEED CHECK MARKING	FOOT	200	200

SCALE:

FILE NAME =	USER NAME = woodshankrl	DESIGNED -	EM	REVISED -
pw:\\planroom.dot.illinois.gov:PWIDOT\Documents\I	DOT Offices\District 3\Projects\D346533\CADData\D3465	33ÐRoAAMMgn –	EM	REVISED -
	PLOT SCALE = 100.0000 / in.	CHECKED -	RW	REVISED -
Default	PLOT DATE = 10/8/2019	DATE -	7/2/19	REVISED -

CLIBARA A DV OF OLIANITITIES	CHMMADVOFOHANTITIES					
SUMMARY OF QUANTITIES	VARIOUS	D3 GRVD PVMNT MRKG 20-21	VARIOUS	15	5	
				CONTRAC	T NO. 4	6533
SHEET 3 OF 3 SHEETS STA.	TO STA.		ILLINOIS FED. A	ID PROJECT		

WORK ORDER D3 H-T PVMT MRK RPR 19-08

WORK ORDER NUMBER	DATE OF ISSUE	ROUTE
LOCATION DESCRIPTION		
CONTRACT NO.	JOB NO.	
		

CODE				UNIT	ITEM
NUMBER	ITEM	UNIT	QUANT I TY	PRICE	COST
78000100	THERMOPLASTIC PAVEMENT MARKING - LETTERS AND SYMBOLS	SQ FT	4,000		
78000200	THERMOPLASTIC PAVEMENT MARKING - LINE 4"	FOOT	5,000		
78000400	THERMOPLASTIC PAVEMENT MARKING - LINE 6"	FOOT	1,000		
78000500	THERMOPLASTIC PAVEMENT MARKING - LINE 8"	FOOT	3,000		
78000600	THERMOPLASTIC PAVEMENT MARKING - LINE 12"	FOOT	1,000		
78000650	THERMOPLASTIC PAVEMENT MARKING - LINE 24"	FOOT	1,000		
78001110	PAINT PAVEMENT MARKING - LINE 4"	FOOT	70,000		
78001130	PAINT PAVEMENT MARKING - LINE 6"	FOOT	29,000		
78003130	PREFORMED PLASTIC PAVEMENT MARKING, TYPE B - LINE 6"	FOOT	3,000		
78003180	PREFORMED PLASTIC PAVEMENT MARKING, TYPE B - LINE 24"	FOOT	1,000		
78008210	POLYUREA PAVEMENT MARKING TYPE I - LINE 4"	FOOT	800,000		
78008230	POLYUREA PAVEMENT MARKING TYPE I - LINE 6"	FOOT	75,000		
78008240	POLYUREA PAVEMENT MARKING TYPE I - LINE 8"	FOOT	25,000		
78009000	MODIFIED URETHANE PAVEMENT MARKING - LETTERS AND SYMBOLS	SQ FT	8,000		
78009004	MODIFIED URETHANE PAVEMENT MARKING - LINE 4"	FOOT	600,000		
78009006	MODIFIED URETHANE PAVEMENT MARKING - LINE 6"	FOOT	80,000		
78009008	MODIFIED URETHANE PAVEMENT MARKING - LINE 8"	FOOT	60,000		
78009012	MODIFIED URETHANE PAVEMENT MARKING - LINE 12"	FOOT	8,000		
78009024	MODIFIED URETHANE PAVEMENT MARKING - LINE 24"	FOOT	3,000		
X0327979	PAVEMENT MARKING REMOVAL - GRINDING	SQ FT	500		
X0327980	PAVEMENT MARKING REMOVAL - WATER BLASTING	SQ FT	500		
X2700002	PREFORMED PLASTIC PAVEMENT MARKING, TYPE B - LINE 8", SPECIAL	FOOT	10,000		
X7800815	HOT SPRAY THERMOPLASTIC PAVEMENT MARKING LINE - 4 INCH	FOOT	200,000		
X7800835	HOT SPRAY THERMOPLASTIC PAVEMENT MARKING LINE - 6 INCH	FOOT	30,000		
X7800845	HOT SPRAY THERMOPLASTIC PAVEMENT MARKING LINE - 8 INCH	FOOT	5,000		
X7830068	GROOVING FOR RECESSED PAVEMENT MARKING, LETTERS, NUMBERS & SYMBOLS	SQ FT	4,000		
X7830070	GROOVING FOR RECESSED PAVEMENT MARKING 5"	FOOT	30,000		
X7830074	GROOVING FOR RECESSED PAVEMENT MARKING 7"	FOOT	25,000		
X7830076	GROOVING FOR RECESSED PAVEMENT MARKING 9"	FOOT	3,000		
X7830078	GROOVING FOR RECESSED PAVEMENT MARKING 13"	FOOT	500		
X7830090	GROOVING FOR RECESSED PAVEMENT MARKING 25"	FOOT	1,000		
Z0008758	AERIAL SPEED CHECK MARKING	FOOT	200		

DISTRICT CONTACT

	SUBMITTED BY:	NAME :
REGIONAL ENGINEER		
	DATE :	TELEPHONE NO.
	APPROVED BY:	CELL PHONE NO.
TRAFFIC ENGINEER OF OPERATIONS		
	DATE.	

DATE:

FILE NAME =	USER NAME = woodshankri	DESIGNED - EM	REVISED -					ROUTE	SECTION	COUNTY TOTAL SHEET
pw:\\planroom.dot.lillinois.gov:PWIDOT\Documents\IDOT	Offices\District 3\Projects\D346533\CADData\D346533-cover.dgr	DRAWN - EM	REVISED -	STATE OF ILLINOIS	EXAMPLE WORK ORDER			VARIOUS	D3 GRVD PVMNT MRKG 20-21	VARIOUS 15 6
	PLOT SCALE = 100.0000 '/in.	CHECKED - RW	REVISED -	DEPARTMENT OF TRANSPORTATION						CONTRACT NO. 46533
Default	PLOT DATE = 10/8/2019	DATE - 7/2/19	REVISED -		SCALE:	SHEET 1 OF 2 SHEETS	STA. TO STA.		ILLINOIS FED. AID PRO	OJECT

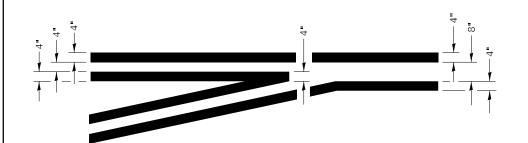
PAVEMENT MARKING SUMMARY

ON ROUTE		SUMMA	TION OF QU	ANIIIIES:	46533 (N	1-60-014-2	0)		Work Order #		
(LOCAL DESCRIPTION) COUNTY	LETTERS & SYMBOLS	4"	4"	6"	8"	12"	12"	24"	PAVEMENT GROOVING L&S	PAVEMENT GROOVING	AERIAL SPEED CHECK MARKING
	SQ FT	FOOT (WHITE)	FOOT (YELLOW)	FOOT	FOOT	FOOT (WHITE)	FOOT (YELLOW)	FOOT	SQ FT	FOOT	Foot
USER NAME = woodshankrl uments\nDOT \(\frac{1}{2} \) (Ffloes\nDistrict 3\Projects\nD346533\CADData\nD346533-cover.dg	DESIGNED - EM	REVISED -			STATE OF IL	LINOIS		FX	AMPLE WORK ORDER SHEET	ROL	ITE SECTION COUNT OUS D3 GRVD PVMNT MRKG 20-21 VARIOU

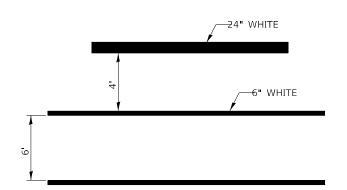
FILE NAME =	USER NAME = woodshankrii	DESIGNED -	EM	REVISED -
pw:\\planroom.dot.llllnols.gov:PWIDOT\Documents\IDOT (ffices\District 3\Projects\D346533\CADData\D346533-cover.dgn	DRAWN -	EM	REVISED -
	PLOT SCALE = 100.0000'/in.	CHECKED -	RW	REVISED -
Default	PLOT DATE = 10/8/2019	DATE -	7/2/19	REVISED -

STATE OF ILLINOIS
DEPARTMENT OF TRANSPORTATION

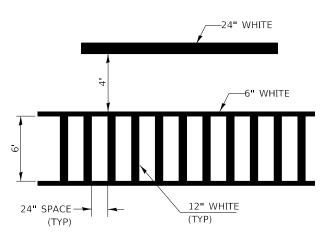
	=>/4.4					ROUTE	
	EXAM	PLE W	ORK OF	RDER SH	IEEI	VARIOUS	D3 GRVD
SCALE:	SHEET 2	OF 2	SHEETS	STA.	TO STA.		



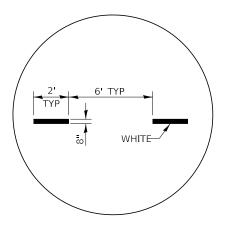
<u>LEFT TURN LANE</u> TYPICAL APPLICATION



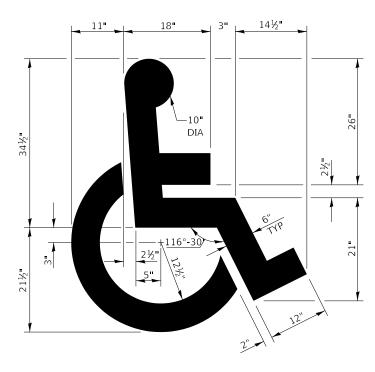
TYPICAL SPACING DETAIL FOR CROSSWALKS AND STOP BARS



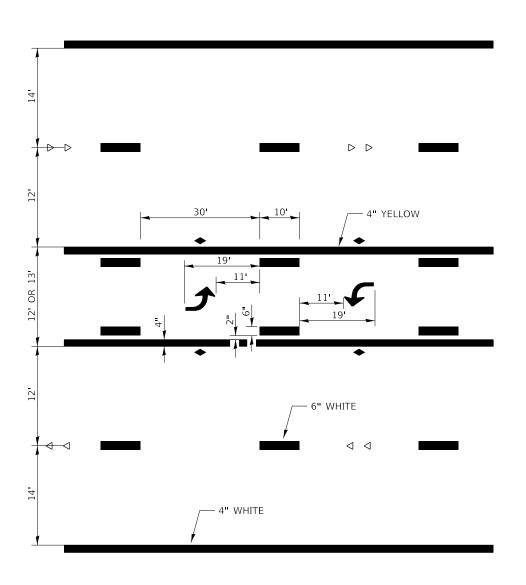
TYPICAL SPACING DETAIL FOR CROSSWALKS AND STOP BARS



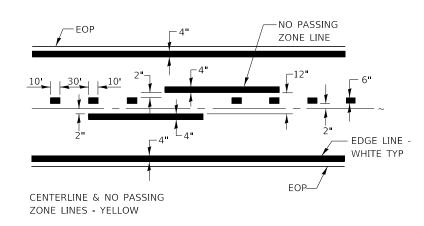
ADVANCE AND INTERSECTION LANE
DIVIDER, INTERSTATE RAMP
TRANSITION LINES LINES



TYPICAL DETAIL FOR PAINTING HANDICAP MARKINGS

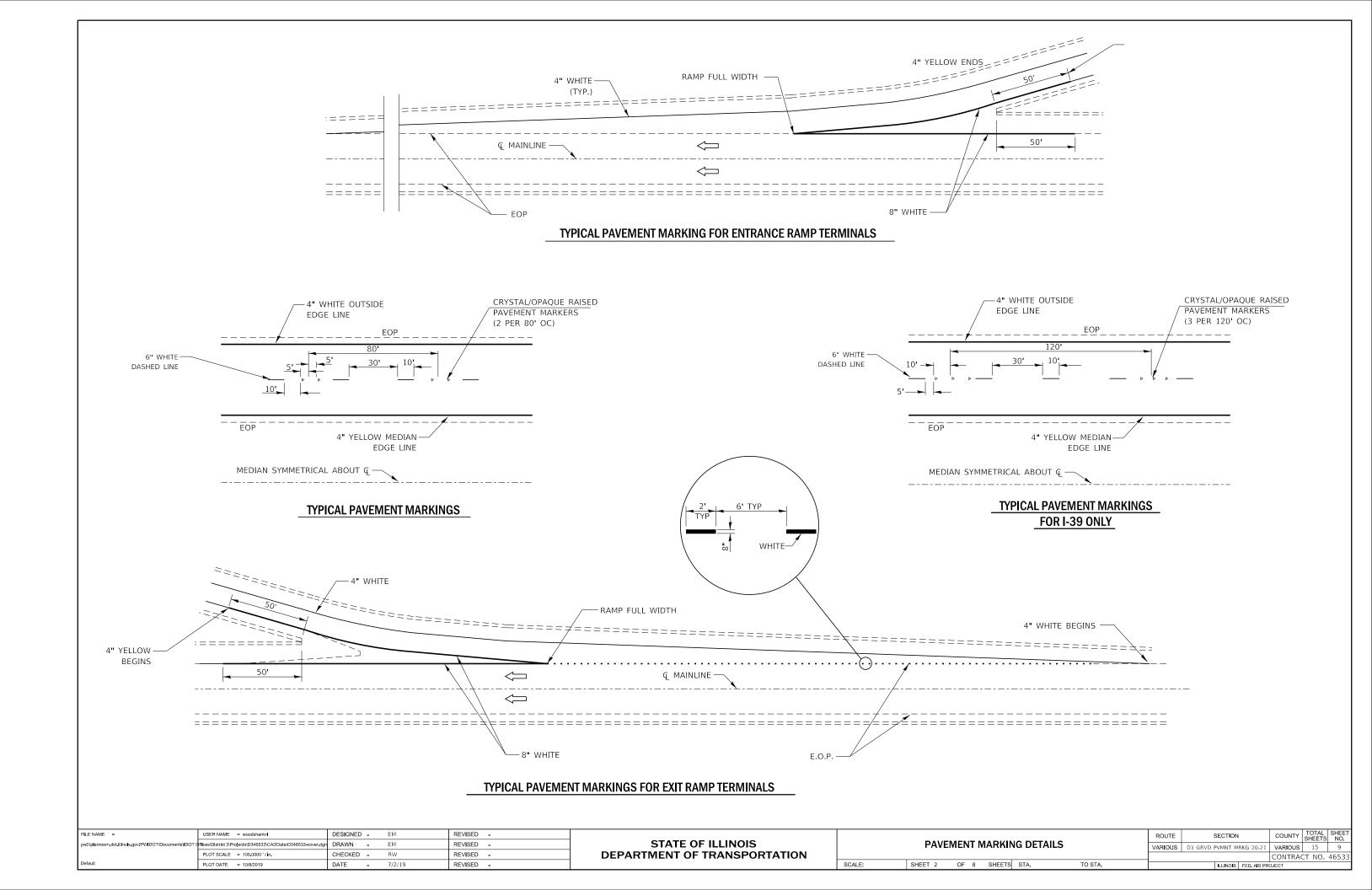


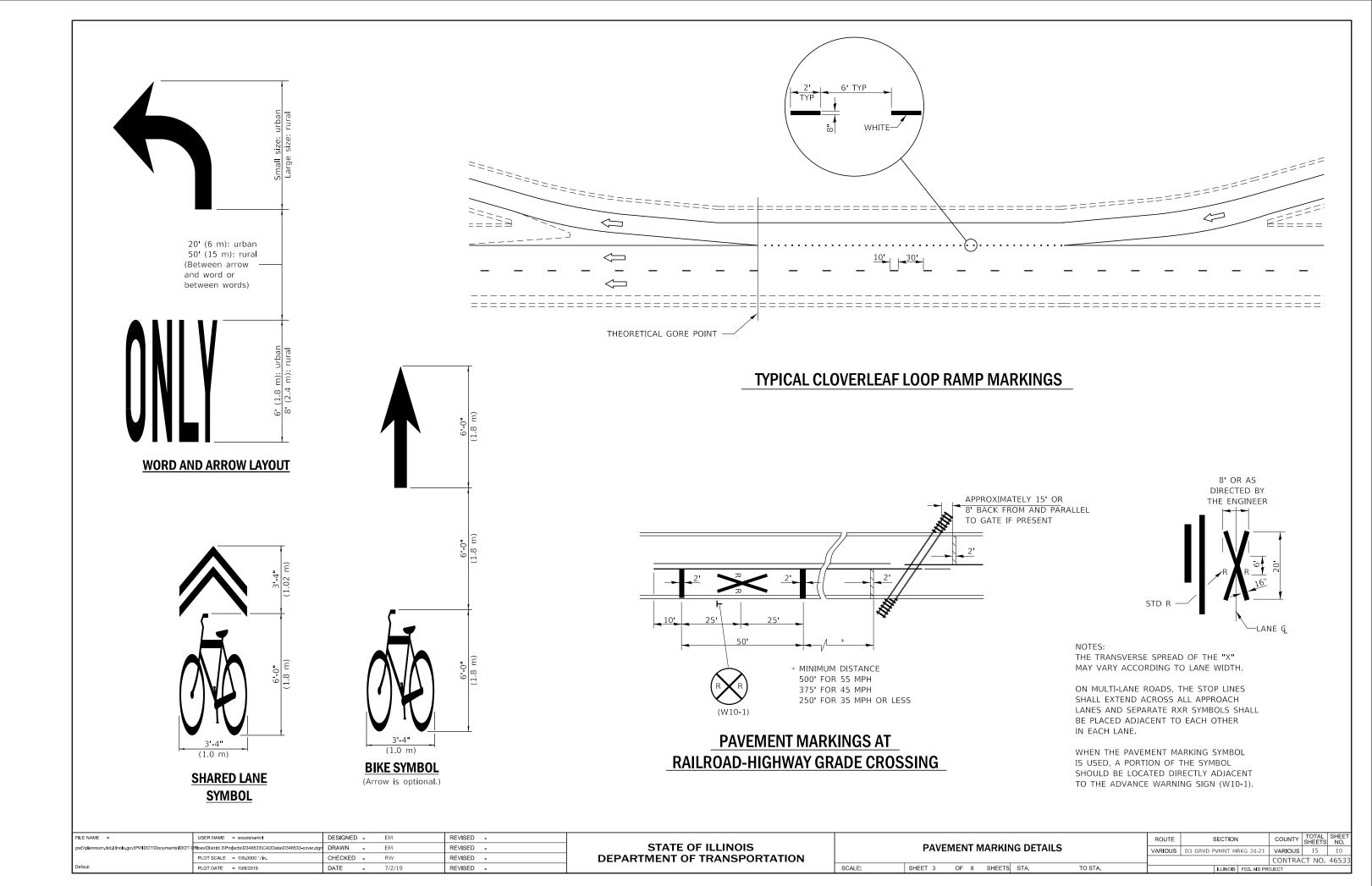
TYPICAL APPLICATION @ TWO WAY LEFT TURN LANE (TWLTL)

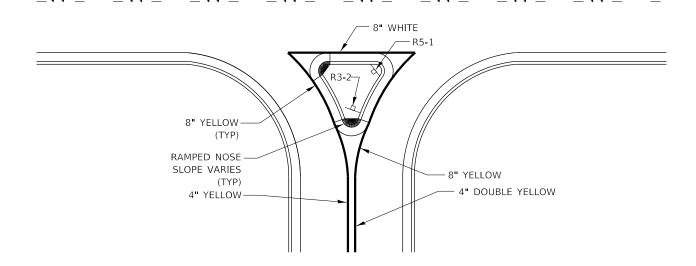


PAVEMENT MARKING

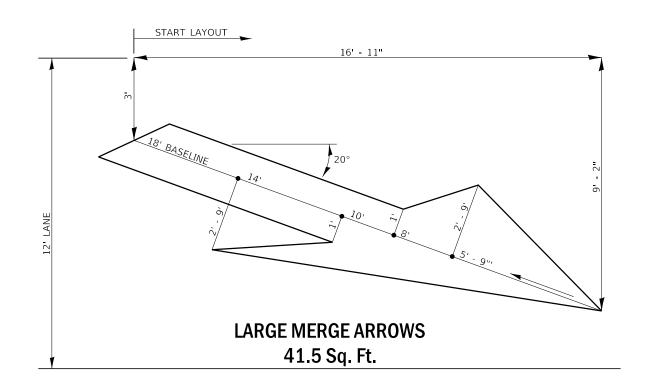
FILE NAME =	USER NAME = woodshankri	DESIGNED -	EM	REVISED -				ROUTE	SECTION	COUNTY TOTAL SHEET SHEETS NO.
pw:\\planroom.dot.lillnois.gov:PWIDOT\Documents\IDOT (ffices\District 3\Projects\D346533\CADData\D346533-cover.dg	DRAWN -	EM	REVISED -	STATE OF ILLINOIS		PAVEMENT MARKING DETAILS	VARIOUS	D3 GRVD PVMNT MRKG 20-	21 VARIOUS 15 8
	PLOT SCALE = 100.0000 '/in.	CHECKED -	RW	REVISED -	DEPARTMENT OF TRANSPORTATION					CONTRACT NO. 46533
Default	PLOT DATE = 10/8/2019	DATE -	7/2/19	REVISED -		SCALE:	SHEET 1 OF 8 SHEETS STA. TO STA.		ILLINOIS FED. AID	D PROJECT

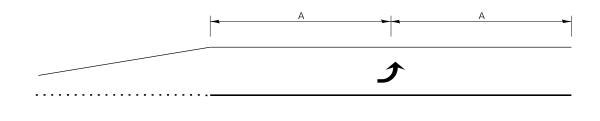




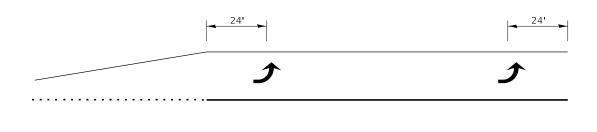


RIGHT IN RIGHT OUT ACCESS PAVEMENT MARKING

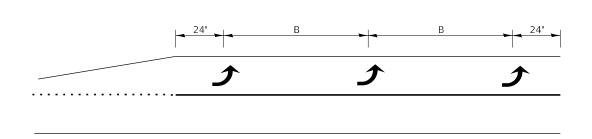




99' AND UNDER



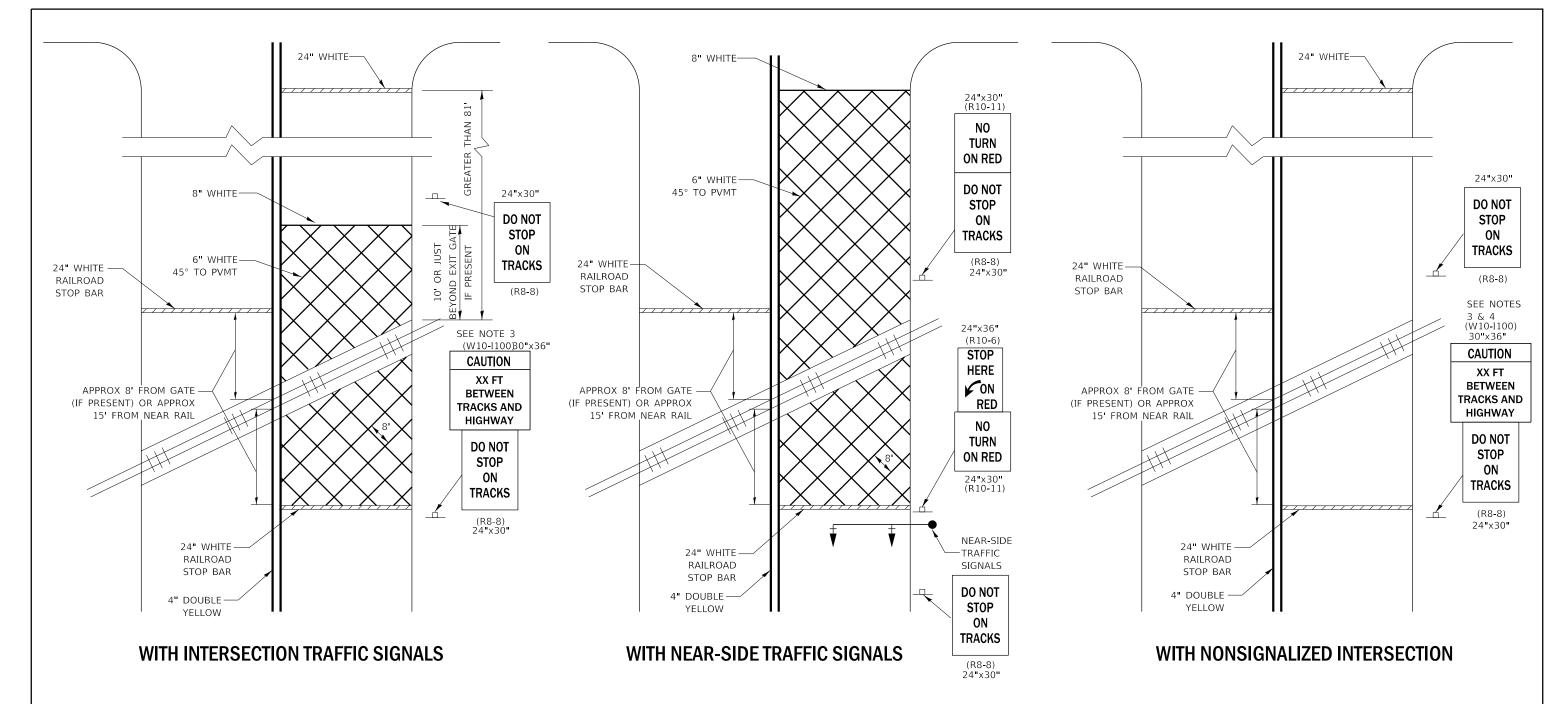
100' TO 149'



150' AND LONGER

TYPICAL PLACEMENT OF ARROWS IN TURN LANES

FILE NAME =	USER NAME = woodshankri	DESIGNED -	EM	REVISED -					ROUTE	SECTION	COUNTY ,	TOTAL S	HEET
pw:\\planroom.dot.iiilinois.gov:PWIDOT\Documents\IDOT (ffices\District 3\Projects\D346533\CADData\D346533-cover.dgn	DRAWN -	EM	REVISED -	STATE OF ILLINOIS		PAVEMENT MARKING DETAILS		VARIOUS	D3 GRVD PVMNT MRKG 20-21	VARIOUS	15	11
	PLOT SCALE = 100.0000'/in.	CHECKED -	RW	REVISED -	DEPARTMENT OF TRANSPORTATION					-	CONTRAC	T NO. 4	6533
Default	PLOT DATE = 10/8/2019	DATE -	7/2/19	REVISED -		SCALE:	SHEET 4 OF 8 SHEETS STA.	TO STA.		ILLINOIS FED. AID PRO	OJECT		

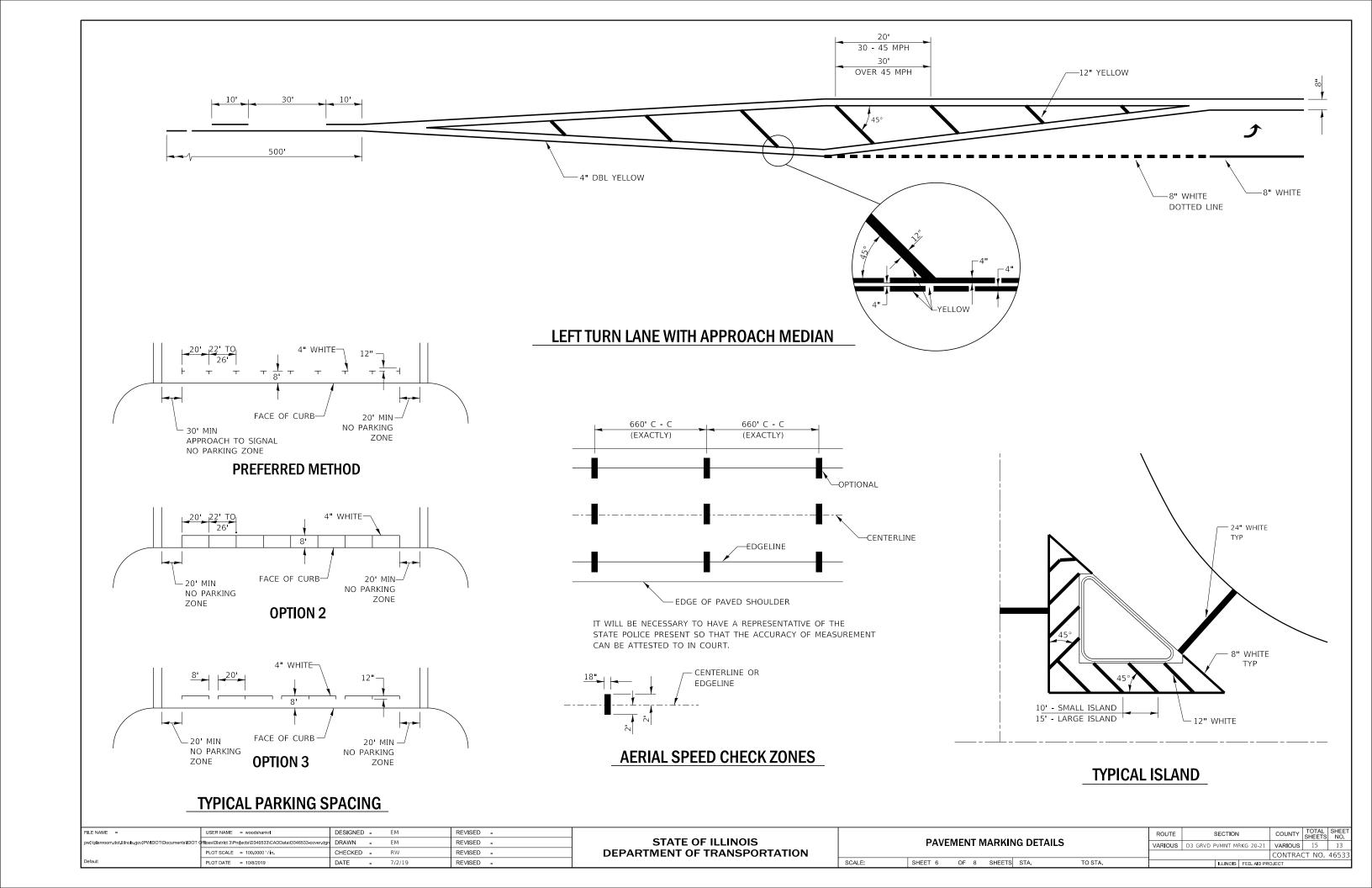


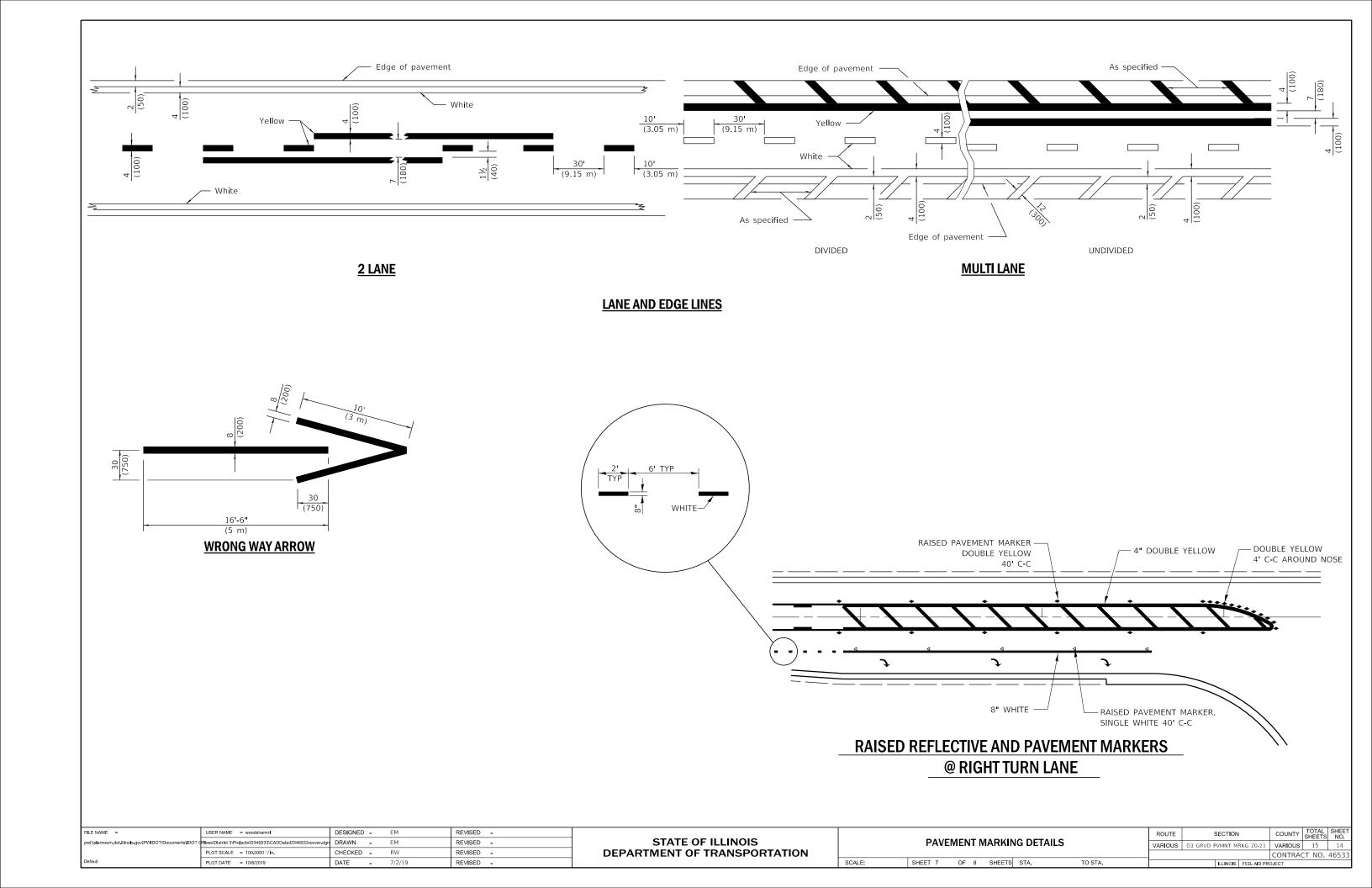
- NOTE: 1. PAVEMENT MARKINGS TO BE INSTALLED ONLY ON APPROACHES TO INTERSECTIONS CONTROLLED BY TRAFFIC SIGNALS WHICH ARE INTERCONNECTED WITH THE RAILROAD WARNING SIGNALS.
 - 2. WHERE NEAR-SIDE TRAFFIC SIGNALS ARE USED THE PAVEMENT MARKINGS EXTEND TO THE INTERSECTION.
 - 3. DISTANCE TO BE SHOWN ON SIGN MEASURED FROM A POINT 6 FEET FROM THE RAIL CLOSEST TO THE INTERSECTION OR FROM THE CLOSEST POINT ALONG THE EXIT GATE IF PRESENT OVER THE ROADWAY WHEN IN THE LOWERED POSITION TO THE STOP BAR OR CROSSWALK, WHICH EVER IS CLOSEST, ROUNDED DOWN TO NEAREST 5 FEET. WHERE THERE IS NO STOP LINE, MEASURE TO POINT WHERE DRIVER HAS A VIEW OF APPROACHING TRAFFIC.
 - 4. THE CLEARANCE SIGN IS ALSO TO BE USED AS AN INTERIM MEASURE AT LOCATIONS WITH INTERCONNECTED INTERSECTION TRAFFIC SIGNALS WHERE IT IS PLANNED TO CHANGE THEM TO NEAR-SIDE SIGNALS AT A FUTURE TIME. IN THIS CASE, THE DISTANCE TO BE SHOWN ON THE SIGN IS MEASURED FROM THE EDGE OF THE STRIPED-OUT AREA INSTEAD OF 6 FEET FROM THE RAIL. THE SIGN IS TO BE REMOVED WHEN THE NEAR-SIDE SIGNALS ARE INSTALLED AND THE PAVEMENT MARKINGS EXTEND TO THE INTERSECTION.

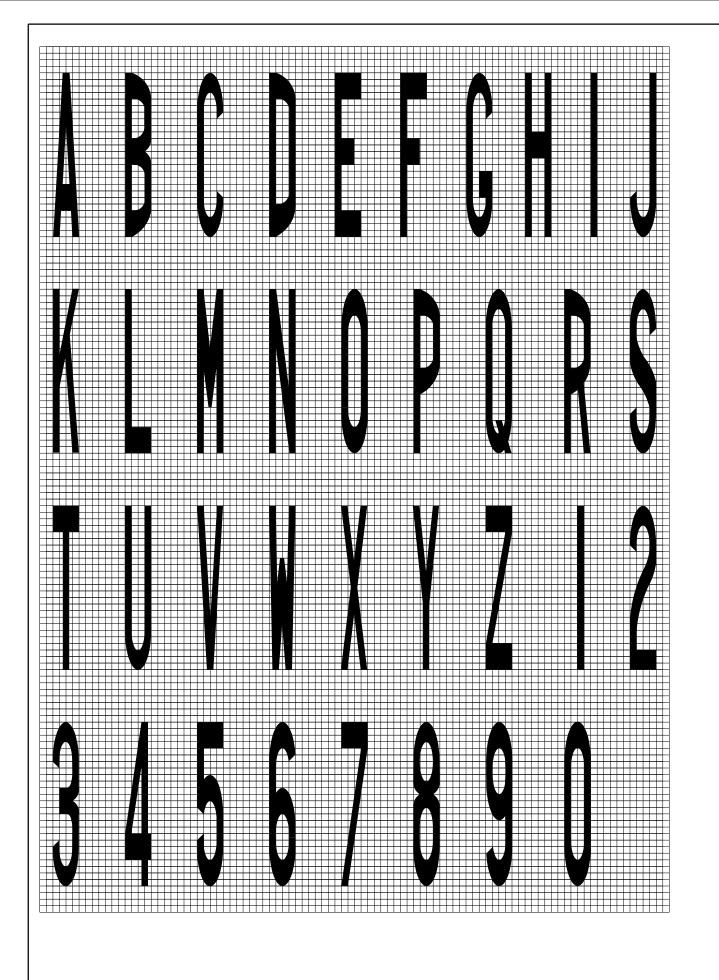
FILE NAME =	USER NAME = woodshankri	DESIGNED -	EM	REVISED -	
pw:\\planroom.dot.llllnols.gov:PWIDOT\Documents\IDOT	ffices\District 3\Projects\D346533\CADData\D346533-cover.dgn	DRAWN -	EM	REVISED -	i
	PLOT SCALE = 100.0000'/in.	CHECKED -	RW	REVISED -	i
Default	PLOT DATE = 10/8/2019	DATE -	7/2/19	REVISED -	


STATE OF ILLINOIS
DEPARTMENT OF TRANSPORTATION

	5.4					IO DETA		ROUTE	SE	ECTION		COUNTY	TOTAL SHEETS	SHEET NO.
	PA	VEIN	ΕN	I IV	IAKKIN	IG DETA	ILS	VARIOUS	D3 GRVD PV	/MNT ME	RKG 20-21	VARIOUS	15	12
												CONTRAC	CT NO.	46533
ALE:	SHEET 5	(OF	8	SHEETS	STA.	TO STA.		1	ILLINOIS	FED. AID PRO	DJECT		









	a	
		a

Legend Height	Arrow Size	a			
6' (1.8 m)	Small	2.9 (74)			
8' (2.4 m)	Large	3.8 (96)			

The space between adjacent letters or numerals should be approximately 3 (75) for 6' (1.8 m) legend and 4 (100) for 8' (2.4 m) legend.

LETTER AND ARROW GRID SCALE

FILE NAME =	USER NAME = woodshankri	DESIGNED -	EM	REVISED -		PAVEMENT MARKING DETAILS PAVEMENT MARKING DETAILS SCALE: SHEET 8 OF 8 SHEETS STA. TO STA.		ROUTE	SECTION	COUNTY	TOTAL SHEE
pw:\\planroom.dot.llllnois.gov:PWIDOT\Documents\IDOT	Offices\District 3\Projects\D346533\CADData\D346533-cover.dgn	DRAWN -	EM	REVISED -	STATE OF ILLINOIS			VARIOUS	D3 GRVD PVMNT MRKG 20-21	VARIOUS	15 15
	PLOT SCALE = 100.0000 '/in.	CHECKED -	RW	REVISED -	DEPARTMENT OF TRANSPORTATION					CONTRAC	T NO. 4653
Default	PLOT DATE = 10/8/2019	DATE -	7/2/19	REVISED -				ILLINOIS FED. AID PR	ED. AID PROJECT		