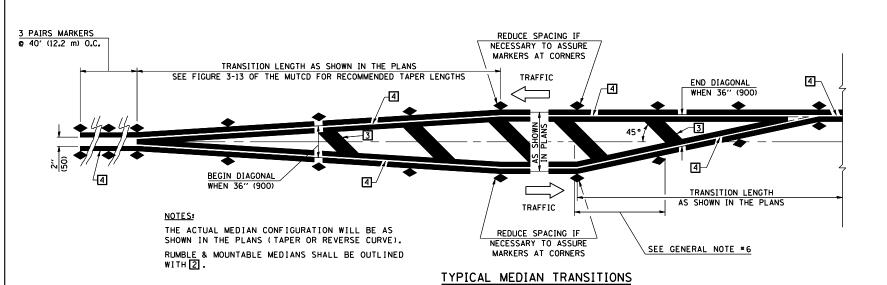
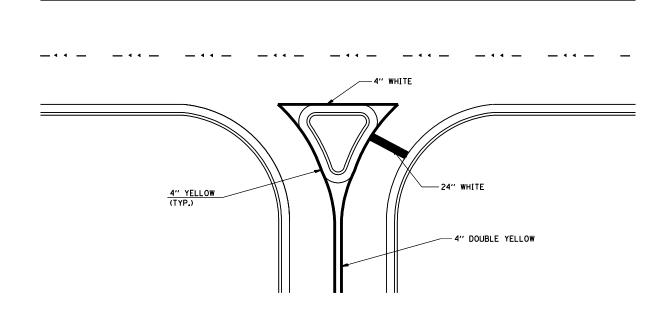
COUNTY NO. 70128

COUNTY SHEETS NO. F.A.P. SECTION 840 (121,122)RS-3 VERMILION 89 67

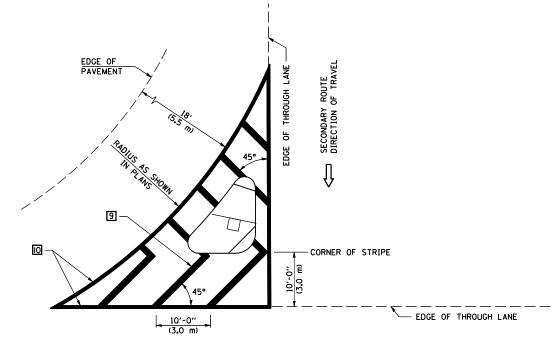


GENERAL NOTES

- 1. WHEN MEDIANS ARE PRESENT, PAVEMENT MARKINGS ARE TO BE PLACED ADJACENT TO MEDIANS.
- SOME OF THE INFORMATION INCLUDED WITH THIS DETAIL MAY NOT BE APPLICABLE TO THIS IMPROVEMENT.
- 3. PAVEMENT MARKINGS ARE TO BE EXTENDED THROUGH OMISSIONS WHEN APPLICABLE.
- 4. A STRIPING KEY IS AVAILABLE ELSEWHERE AND SHALL BE SHOWN WHERE THE QUANTITIES ARE LISTED.
- 5. FINAL PAVEMENT MARKINGS SHALL BE IN PLACE PRIOR TO PLACING ANY RAISED REFLECTIVE PAVEMENT MARKERS.
- 6. THE FOLLOWING CRITERIA SHALL BE USED FOR SELECTING THE DIAGONAL PAVEMENT MARKING SPACING, <30 MPH USE 15' (<50 km/h USE 4.5 m) 30-45 MPH USE 20' (50-75 km/h USE 6.0 m) >45 MPH USE 30' (>75 km/h USE 9.0 m)







PRIMARY ROUTE DIRECTION OF TRAVEL

<u>ISL AND</u>

Note: All dimensions are in INCHES (millimeters) unless otherwise shown.

			DISTRICT 5 DETAIL NO. 7800AAAA
			511B7111 111 1 2 2 5 1 1 1 5 1 1 5 1
			URBAN APPLICATIONS)
			WARNERS IRURAL &
			MARKERS (RURAL &
			PAVEMENT MARKING AND
			PAVEMENT MARKING AND
9	REFLACED DETAIL F-5.25	136	
ATE 06	REPLACED DETAIL F-5.25	TJB	ILLINOIS DEPARTMENT OF TRANSPORTATION
ATF I	REVISIONS	NAME	to those ordered or thousands the