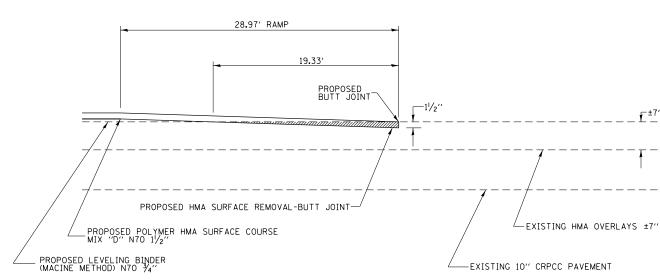
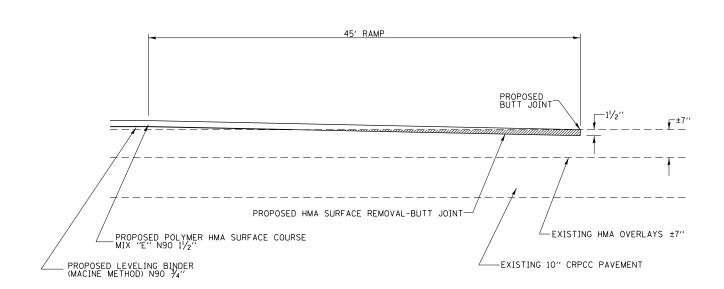


BUTT JOINT DETAIL
STA. 123+34.50-123+84.50
JEFFERSON STREET

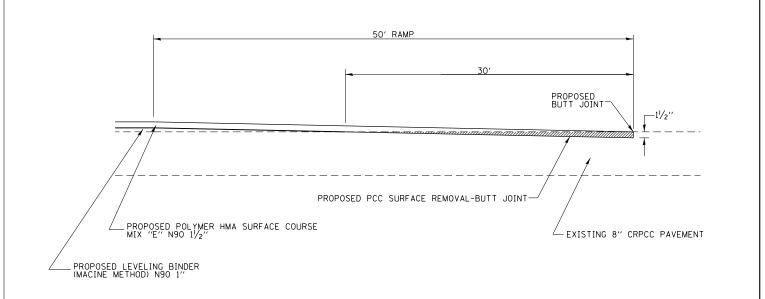


BUTT JOINT DETAIL
STA. 10+14.01-10+42.98
KOKE MILL RD.



BUTT JOINT DETAIL
STA. 79+00-79+45

JEFFERSON STREET



BUTT JOINT DETAIL

11+05.12-11+55.12

WINCH LANE

FILE	FILE NAME = ::\pw_work\pwidot\sparksgw\d0290859\D672F	USER NAME = sparksgw	DESIGNED -	REVISED -	STATE OF ILLINOIS DEPARTMENT OF TRANSPORTATION	BUTT JOINT DETAILS					F.A.P.	SECTION	COUNTY	TOTA	L SHE
c:/p		2F23-sht-details.dgn	DRAWN -	REVISED -						••	1(RS),2(RS),S(RS-6)	SANGAMON	116	11	
		PLOT SCALE = 100.0000 ' / in.	CHECKED -	REVISED -		FAP 662/67 (IL 4/97)							CONTRAC	T NO.	72F2
Def	ult	PLOT DATE = Oct-19-2012 03:56:35PM	DATE -	REVISED -		SCALE:	SHEET	OF	SHEETS STA.	TO STA.		ILLINOIS FED. A	ID PROJECT		