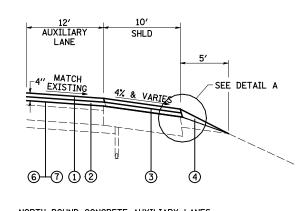
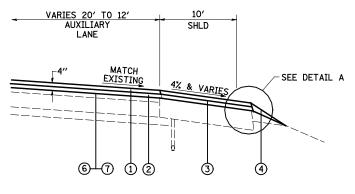


STA 1280+00 TO STA 1282+25 (MIDDLE LANE)

STA 1298+70 TO STA 1301+22 (2 OUTER LANES)





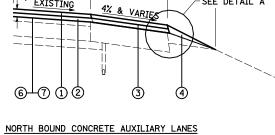
STA 1261+30 TO STA 1280+88

LEGEND

- 1 PROPOSED POLYMERIZED HOT-MIX ASPHALT SURFACE COURSE, STONE MATRIX ASPHALT, N80, 2" AND VARIES
- 2 PROPOSED POLYMERIZED HOT-MIX ASPHALT SURFACE COURSE, STONE MATRIX ASPHALT, N80, 2" (LOWER LIFT)
- 3 PROPOSED HOT-MIX ASPHALT SHOULDERS, 4" AND VARIES
- 4 PROPOSED AGGREGATE WEDGE SHOULDERS, TYPE B, VARIES 4" TO 0"

STA 1246+52 TO STA 1257+25

- 5 PROPOSED AGGREGATE SHOULDERS, TYPE B, VARIES 4" TO 0"
- 6 PROPOSED BITUMINOUS MATERIALS (PRIME COAT)
- 7 PROPOSED AGGREGATE (PRIME COAT)
- 8 PROPOSED HOT-MIX ASPHALT SHOULDER CURB
- 9 PROPOSED HOT-MIX ASPHALT SHOULDERS, 2" AND VARIES



NORTH BOUND AUXILIARY LANES STA 1257+30 TO STA 1261+30

STA 1295+91 TO STA 1301+48 (2 OUTER LANES)

REMOVAL ITEMS

NOTE: FOR LIMITS OF REMOVAL ITEMS SEE REMOVAL SHEETS

FOR DETAIL A SEE SHEET 2 OF 9

FILE NAME =	USER NAME = Paul	DESIGNED -	ESW	REVISED -		PROPOSED TYPICAL SECTIONS FAI ROUTE 255		F.A.I RTE	SECTION	COUNTY	TOTAL SHEET	
\$FILEL\$		DRAWN -	PDB	REVISED -	STATE OF ILLINOIS				255	60-(7.8)RS-2	MADISON	261 25
	PLOT SCALE = 100.00000 '/ IN.	CHECKED -	BRM	REVISED -	DEPARTMENT OF TRANSPORTATION					CONTRACT NO. 76A89		
	PLOT DATE = 7/31/2012	DATE -	8-29-11	REVISED -		SCALE:	SHEET NO. 3 OF 9 SHEETS STA.	TO STA.	ILLINOIS FED. AID PROJECT			