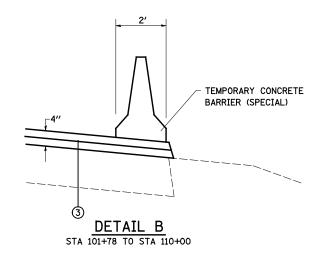


RAMP 7 (COLLINSVILLE RD.)

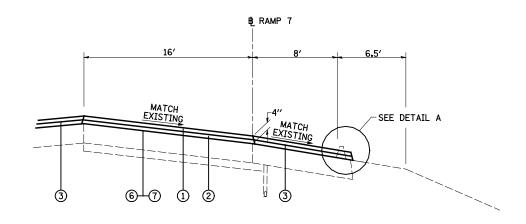
STA 100+34 TO STA 108+34

• SHOULDER WIDTH VARIES TO STA 101+90



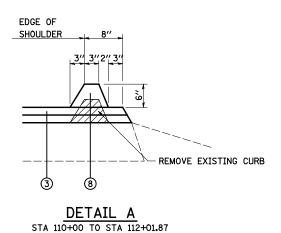
LEGEND

- ① PROPOSED POLYMERIZED HOT-MIX ASPHALT SURFACE COURSE, STONE MATRIX ASPHALT, N80, 2" AND VARIES
- ② PROPOSED POLYMERIZED HOT-MIX ASPHALT SURFACE COURSE, STONE MATRIX ASPHALT, N80, 2" (LOWER LIFT)
- 3 PROPOSED HOT-MIX ASPHALT SHOULDERS, 4" AND VARIES
- 4 PROPOSED AGGREGATE WEDGE SHOULDERS, TYPE B, VARIES 4" TO 0"
- 5 PROPOSED AGGREGATE SHOULDERS, TYPE B, VARIES 4" TO 0"
- 6 PROPOSED BITUMINOUS MATERIALS (PRIME COAT)
- 7 PROPOSED AGGREGATE (PRIME COAT)
- 8 PROPOSED HOT-MIX ASPHALT SHOULDER CURB
- 9 PROPOSED HOT-MIX ASPHALT SHOULDERS, 2" AND VARIES



RAMP 7 (COLLINSVILLE RD.)

STA 108+34 TO STA 112+01.87



REMOVAL ITEMS

NOTE: FOR LIMITS OF REMOVAL ITEMS
SEE REMOVAL SHEETS

	FILE NAME =	USER NAME = Paul	DESIGNED - ESW	REVISED -			PROPOSED TYPICAL SECTIONS	F.A.I RTE.	SECTION	COUNTY	TOTAL	SHEET
•	\$FILEL\$		DRAWN - PDB	REVISED -	STATE OF ILLINOIS	FAI ROUTE 255 RAMP 7 AT COLLINSVILLE ROAD		255	60-(7,8)RS-2	MADISON	261	28
		PLOT SCALE = 100.0000 '/ IN.	CHECKED - BRM	REVISED -	DEPARTMENT OF TRANSPORTATION				•	CONTRACT	NO. 7	6A89
		PLOT DATE = 8/3/2012	DATE - 8-29-11	REVISED -		SCALE	SHEET NO. 6 OF 9 SHEETS STA. TO STA.		ILLINOIS FED.	AID PROJECT		