01-18-2019 LETTING ITEM 082

INDEX OF SHEETS

1 COVER SHEET

- 2 HIGHWAY STANDARDS, GENERAL NOTES AND COMMITMENTS
- SUMMARY OF QUANTITIES
- TYPICAL SECTIONS
- S SCHEDULE OF QUANTITIES
- LOCATION MAP

TRAFFIC DATA

MU: 7.4%

0

FUNCTIONAL CLASSIFICATION: MINOR ARTERIAL

<u>IL 140 TO SHADY GROVE AVE.</u> 2017 ADT (ACTUAL): 2700 2018 ADT (ESTIMATED): 2750 SU: 6.3% MU: 4.8%

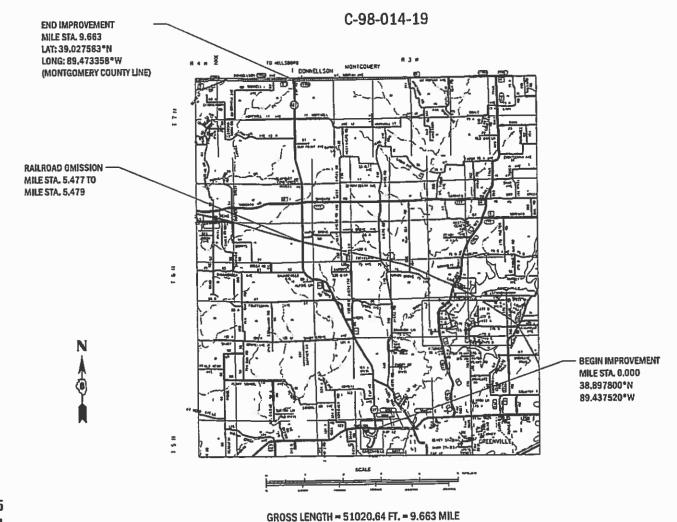
SHADY GROVE AVE. TO MONTGOMERY CO, LINE

2017 ADT (ACTUAL): 2300 2018 ADT (ESTIMATED): 2350 SU: 8.5%

STATE OF ILLINOIS DEPARTMENT OF TRANSPORTATION

PROPOSED HIGHWAY PLANS


FAP ROUTE 42 (IL 127)
SECTION 107PP-1
PATCHING FROM MONTGOMERY
COUNTY LINE TO IL 140
BOND COUNTY



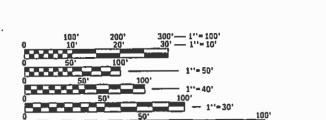
NET LENGTH = 51010.08 FT. = 9.661 MILE

D-98-011-19





PRINTED BY THE AUTHORITY OF THE STATE OF ILLINOIS



FULL SIZE PLANS HAVE BEEN PREPARED USING STANDARD ENGINEERING SCALES. REDUCED SIZED PLANS WILL NOT CONFORM TO STANDARD SCALES. IN MAKING MEASUREMENTS ON REDUCED PLANS, THE ABOVE SCALES MAY BE USED.

J.U.L.I.E.
JOINT UTILITY LOCATION INFORMATION FOR EXCAVATION
1-800-892-0123
OR 811

PROJECT ENGINEER: TIM PADGETT (618)346-3325 PROJECT MANAGER: DREW RUHOLL (618)346-3454

CONTRACT NO. 76M06

HIGHWAY STANDARDS

000001-07	STANDARD SYMBOLS, ABBREVIATIONS AND PATTERNS
001006	DECIMAL OF AN INCH AND OF A FOOT
420001-09	PAVEMENT JOINTS
420701-03	PAVEMENT WELDED WIRE REINFORCEMENT
442101-09	CLASS B PATCHES
701011-04	OFF-RD MOVING OPERATIONS, 2L, 2W, DAY ONLY
701201-05	LANE CLOSURE, 2L, 2W, DAY ONLY, FOR SPEEDS ≥ 45 MPH
701301-04	LANE CLOSURE, 2L, 2W, SHORT TIME OPERATIONS
701311-03	LANE CLOSURE, 2L, 2W, MOVING OPERATIONS - DAY ONLY
701336-07	LANE CLOSURE, 2L, 2W, WORK AREAS IN SERIES, FOR SPEEDS ≥ 45 MPH
701901-08	TRAFFIC CONTROL DEVICES
780001-05	TYPICAL PAVEMENT MARKINGS

GENERAL NOTES

(1) ILLINOIS STATE LAW REQUIRES A 48-HOUR NOTICE TO BE GIVEN TO ALL UTILITIES WITHIN THE PROJECT AREA BEFORE DIGGING. FIELD MARKING OF FACILITIES MAY BE OBTAINED BY CONTACTING J.U.L.I.E. OR FOR NON-MEMBERS, THE UTILITY COMPANY DIRECTLY. AGENCIES KNOWN TO HAVE FACILITIES WITHIN THE PROJECT AREA ARE AS FOLLOWS:

	AERIAL	BURIED
*AMEREN ILLINOIS (GAS & ELECTRIC)	x	×
*AT&T ILLINOIS (COMMUNICATIONS)	x	x
*BOND MADISON WATER COMPANY (WATER)		x
*BUCKEYE PANTHERS L.PWOOD RIVER PIPELINE (PIPELINE)		x
*VILLAGE OF DONNELLSON (WATER & SANITARY SEWER)		x
*FRONTIER COMMUNICATIONS (COMMUNICATIONS)	x	x
*NEWWAVE COMMUNICATIONS (CABLE TV)	x	X
*SOUTHWESTERN ELECTRIC COOPERATIVE INC. (ELECTRIC)	х	X

MEMBERS OF J.U.L.I.E. CALL TOLL FREE (800) 892-0123 OR 811 AND ARE INDICATED BY *. NON-J.U.L.I.E. MEMBERS MUST BE NOTIFIED INDIVIDUALLY.

- THE CONTRACTOR AND THE ENGINEER SHALL BE AWARE THAT NO SURVEY WAS PERFORMED FOR THIS PROJECT. THE STATIONING, TOPOGRAPHY, AND QUANTITIES SHOWN IN THE PLANS WERE CREATED USING MICROFILM AND FIELD MEASUREMENTS. ALL SHALL BE ASSUMED TO BE APPROXIMATE. THE CONTRACTOR SHALL VERIFY DIMENSIONS AND CONDITIONS IN THE FIELD PRIOR TO CONSTRUCTION AND ORDERING OF MATERIALS.
- THE PROPOSED PAVEMENT MARKINGS SHALL MATCH THE LOCATIONS OF THE EXISTING PAVEMENT MARKINGS, AS DIRECTED BY THE ENGINEER. THE EXISTING THERMOPLASTIC PAVEMENT MARKINGS LOCATED BETWEEN MI. STA. 0.000 AND 0.057 SHALL NOT BE PAINTED. TEMPORARY PAVEMENT MARKING SHALL ONLY BE PAINTED FROM MI. STA. 4.286 TO 4.343 AND MI. STA. 4.697 TO 4.754, AS DIRECTED BY THE ENGINEER.
- 4 PAVEMENT PATCHING MAY OCCUR ABOVE EXISTING CULVERTS. THE DEPTH OF PAVEMENT PATCHING SHALL BE TO THE DEPTH SPECIFIED IN THE PLANS OR TO THE TOP OF THE EXISTING CULVERTS, WHICHEVER IS LESS.
- (5) NO OVERNIGHT LANE CLOSURES WILL BE PERMITTED.
- 6 THE CONTRACTOR SHALL PROVIDE POSITIVE AND ADEQUATE DRAINAGE AT ALL TIMES.
- PAVEMENT PATCHING SHALL NOT BE WITHIN 50 FT OF THE RAILROAD LOCATED BETWEEN MI. STA. 5.477 AND 5.479

USER NAME = estevesst	DESIGNED	-	 REVISED	-	
	DRAWN	-	 REVISED	-	
PLOT SCALE = 100.0000 ' / in.	CHECKED	-	 REVISED	-	
PLOT DATE = 10/1/2018	DATE	-	REVISED	-	

STATE OF ILLINOIS DEPARTMENT OF TRANSPORTATION

THE FOLLOWING MIXTURE REQUIREMENTS ARE APPLICABLE FOR THIS PROJECT:

MIXTURE USE	PATCHING
AC / PG	PG 64-22
RAP % (MAX)	SEE SPECIAL PROVISION
DESIGN AIR VOIDS	4.0% @ Ndes=70
MIX COMPOSITION	IL 19.0
FRICTION AGG	MIXTURE "B"
QUALITY MGMT PROGRAM	QC / QA

PLAN QUANTITIES FOR HMA ITEMS ARE CALCULATED USING A UNIT WEIGHT OF 112 LB/SQ YD/IN

COMMITMENTS

SCALE:

MIXTURE REQUIREMENTS

NONE

MODEL: Default

100% STATE CONSTR. CODE

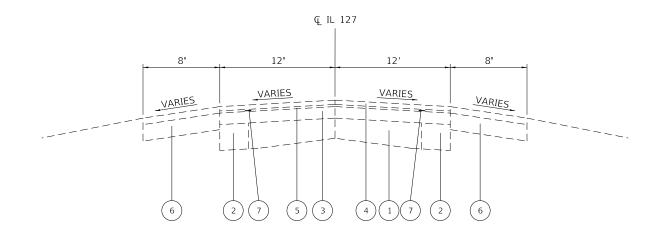
CODE NO.	ITEM	UNIT	TOTAL QUANT I TY	ROADWAY 0006 RURAL
42000060	WELDED WIRE REINFORCEMENT	SQ YD	1739	1739
44201007	CLASS B PATCHES, TYPE II, 13 INCH	SQ YD	540	540
44201011	CLASS B PATCHES, TYPE III, 13 INCH	SQ YD	175	175
44201013	CLASS B PATCHES, TYPE IV, 13 INCH	SQ YD	1565	1565
44201299	DOWEL BARS 1 1/2"	EACH	1702	1702
44213200	SAW CUTS	FOOT	6482	6482
44213204	TIE BARS 3/4"	EACH	486	486
67100100	MOBILIZATION	L SUM	1	1
70100450	TRAFFIC CONTROL AND PROTECTION, STANDARD 701201	L SUM	1	1
70100600	TRAFFIC CONTROL AND PROTECTION, STANDARD 701336	L SUM	1	1
70300220	TEMPORARY PAVEMENT MARKING - LINE 4"	FOOT	750	750
78001110	PAINT PAVEMENT MARKING - LINE 4"	FOOT	127600	127600
X7030005	TEMPORARY PAVEMENT MARKING REMOVAL	SQ FT	250	250

★ SPECIALTY ITEM

USER NAME = estevesst	DESIGNED	REVISED	
	DRAWN	REVISED	STATE OF
PLOT SCALE = 100.0000 ' / in.	CHECKED	REVISED	DEPARTMENT OF T
PLOT DATE = 10/1/2018	DATE -	REVISED -	

SCALE

					F.A.P RTE SECTION			COUNTY	TOTAL SHEETS	SHEET NO.
SUMMARY OF QUANTITIES				42	107PP-1		BOND	6	3	
							(CONTRACT	NO. 76	5M06
SHEET 1	OF 1	SHEETS	STA.	TO STA.		ILLINOIS				



EXISTING TYPICAL SECTION

MI. STA. 0.000 TO 5.477 (RAILROAD OMISSION MI. STA 5.477 TO 5.479) MI. STA. 5.479 TO 9.663

LEGEND

- 1 EXISTING CONCRETE PAVEMENT (9"-7"-9")
 2 EXISTING BASE COURSE WIDENING (BITUMINOUS) 9"

- 3 EXISTING BASE COURSE WIDENING (BITOMINOCE)

 4 EXISTING HMA RESURFACING 2"

 5 EXISTING HMA SURFACE COURSE 1½"

 5 EXISTING HMA LEVELING BINDER ¾"

 6 EXISTING STABILIZED SHOULDER 8"

 7 EXISTING STRIP REFLECTIVE CRACK CONTROL

USER NAME = estevesst	DESIGNED	REVISED						F.A.P.	SECTION	COUNTY	TOTAL	SHEET
	DRAWN	REVISED	STATE OF ILLINOIS			TYPICAL SECTION	S	42	107PP-1	BOND	6	4
PLOT SCALE = 100.0000 ' / in.	CHECKED	REVISED	DEPARTMENT OF TRANSPORTATION							CONTRACT	NO. 76	M06
PLOT DATE = 9/24/2018	DATE	REVISED		SCALE:	SHEET 1	OF 1 SHEETS ST.	A TO STA		ILLINOIS			-

PAVEMENT MARKING SCHEDULE							
			PAINT PAVEMENT MARKING:				
1.	OCATIO	NC			_INE - 4"		
_	OCATIO	514	SOLID	SOL I D	SOLID DOUBLE	SKIP-DASH	
			WHITE	YELLOW	YELLOW	YELLOW	
MI. STA.	TO	MI. STA.	(FT)	(FT)	(FT)	(FT)	
0.057	TO	0.388	3,495	1,748		437	
0.388	TO	1.478	11,265			1,439	
1.478	TO	1.684	2,175	1,088		272	
1.684	TO	1.740	591		591		
1.740	TO	1.955	2,270	1,135		284	
1.955	TO	3.753	18,652			2,373	
3.753	TO	3.985	2,415	1,225		306	
3.985	TO	4.118	1,404		1,404		
4.118	TO	4.311	1,983			255	
4.311	TO	5.374	11,130			1,403	
5.374	TO	5.465	961	480		120	
5.465	TO	5.477	127		127		
5.477	TO	5.479		RAILF	ROAD OMISSION		
5.479	TO	5.490	116		116		
5.490	TO	5.572	866	433		108	
5.572	TO	6.759	12,390			1,567	
6.759	TO	6.880	1,278	639		160	
6.880	TO	6.977	1,024			128	
6.977	TO	7.092	1,214	607		152	
7.092	TO	7.203	1,172			147	
7.203	TO	7.413	2,218	1,109		277	
7.413	TO	7.601	1,985		1,985		
7.601	TO	7.807	2,175	1,088		272	
7.807	TO	8.105	3,117			393	
8.105	TO	8.245	1,408	739		185	
8.245	ТО	8.340	1,003			125	
8.340	TO	8.453	1,193	597		149	
8.453	TO	9.663	12,713			1,597	
	ЈВ - ТОТ		100,340	10,888	4,223	12,149	
GR/	AND TO	TAL			127,600		

1 SEE SIDE ROAD SCHEDULE FOR SIDE ROAD OMMISIONS

TEMPORARY PAVEMENT MARKING2								
LINE		TEMPORARY						
SOLID								
WHITE	YELLOW	REMOVAL						
(FT)	(FT)	(SQ FT)						
300	75	125						
300	75	125						
600	150	250						
7	50	250						
	LINE SOLID WHITE (FT) 300 300	LINE - 4" SOLID SKIP-DASH WHITE YELLOW (FT) (FT) 300 75 300 75						

² THE INTENT OF THE TEMPORARY PAVEMENT MARKING IS TO REESTABLISH THE CENTER LINE AND EDGE LINE AT MI. STA. 4.286 AND 4.697 DUE TO THE LOCATION AND LENGTH OF THE PATCH.

SIDE ROA	D SCHED	JLE	
LOCATI	ON		WIDTH
NAME	MI. STA.	RT/LT	(FT)
COYOTE AVE.	0.752	LT	60
HAZEL DELL RD.	1.264	RT	155
SCHAUFELBERGER BLVD		LT	30
SHADY GROVE AVE.	2.404	LT	70
W AYERS	2.544	RT	125
OLD IL 127	3.000	RT	35
OLD IL 127	3.065	RT	30
OLD IL 127	3.484	RT	15
OLD IL 127	3.491	LT	15
OLD IL 127	3.664	LT	20
OLD IL 127	3.682	RT	25
OLD IL 127	3.796	RT	20
OLD IL 127	3.799	LT	15
OLD IL 127	4.190	LT	55
ALPINE LN.	4.380	LT	45
BAUMBERGER RD.	4.721	LT	50
SORENTO AVE.	6.463	LT	80
SORENTO AVE.	6.470	RT	65
ELM POINT AVE	8.024	RT	30
POWDER AVE./1850 N	8.169	LT	70
HOPEWELL AVE.	8.666	RT	30
HOPEWELL AVE.	8.668	LT	35

USER NAME = estevesst	DESIGNED	REVISED
	DRAWN	REVISED
PLOT SCALE = 100.0000 ' / in.	CHECKED	REVISED
PLOT DATE = 10/4/2018	DATE -	REVISED -

SCALE:

SCHEDULE OF QUANTITIES					F.A.P RTE	SECTION	COUNTY	TOTAL SHEETS	SHEET NO.
					42	107PP-1	BOND	6	5
							CONTRACT	NO. 76	5M06
SHEET 1	OF 1	SHEETS	STA	TO STA		TUTNOIS	•		

