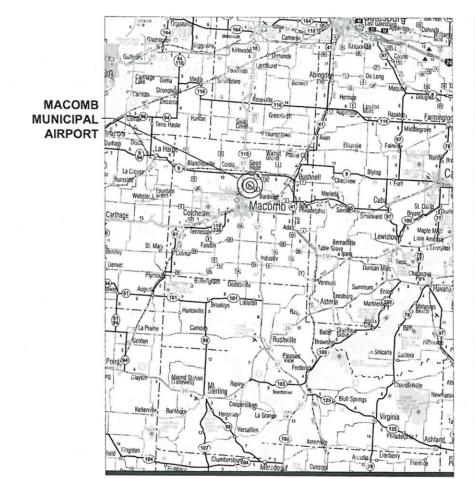
CONSTRUCTION PLANS

RECONSTRUCT ACCESS TAXIWAY PAVEMENTS

MACOMB MUNICIPAL AIRPORT (MQB) MACOMB AIRPORT AUTHORITY MACOMB, McDONOUGH COUNTY, ILLINOIS

IDA PROJECT NO.: MQB-4638

NOVEMBER 16, 2018



VICINITY MAP


NOTICE TO CONTRACTORS AND BIDDERS

THESE CONSTRUCTION PLANS RELY UPON THE SPECIAL PROVISIONS AND THE SPECIFICATIONS TO PROVIDE FOR A COMPLETE DESCRIPTION OF THE WORK AND CONSTRUCTION REQUIREMENTS. THE PLANS SHALL ONLY BE USED IN COMBINATION WITH ALL CONTRACT DOCUMENTS.

 	 	_
	 	-

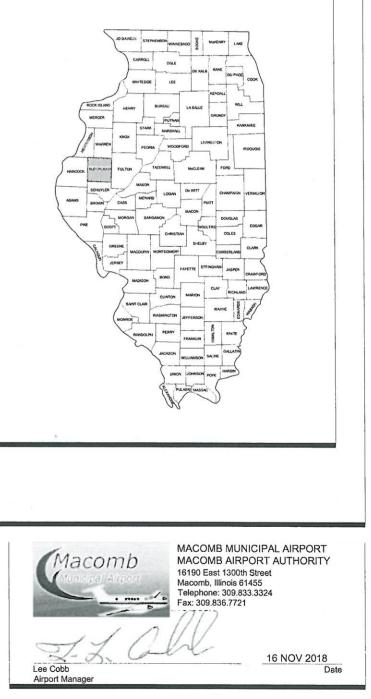
PLANS PREPARED BY:

HANSON PROFESSIONAL SERVICES INC. 1525 S. Sixth St. Springfield, Illinois 62703 Telephone: 217.788.2450 Fax: 217.788.2503



MB032 TOTAL SHEETS = 15

LOCATION MAP



INDEX OF SHEETS
TITLE
COVER SHEET
SHEET INDEX AND SUMMARY OF QUANTITIES
SITE & SAFETY PLAN
SITE & SAFETY PLAN NOTES
CONSTRUCTION SAFETY NOTES AND DETAILS
ALIGNMENT DATA & TYPICAL SECTION
STORMWATER POLLUTION PREVENTION PLAN & DETAIL
REMOVAL PLAN
PROPOSED PLAN
UNDERDRAIN DETAILS AND SCHEDULE
JOINTING PLAN
JOINTING DETAILS
STAKING PLAN
MARKING PLAN
LANDSCAPING PLAN

	SUMMARY OF QUANTI	TIES	
ITEM NO.	DESCRIPTION	UNIT	QUA
AR150510	ENGINEER'S FIELD OFFICE	LUMP SUM	
AR150520	MOBILIZATION	LUMP SUM	
AR150530	TRAFFIC MAINTENANCE	LUMP SUM	
AR152410	UNCLASSIFIED EXCAVATION	CUBIC YARD	
AR152480	SHOULDER ADJUSTMENT	SQUARE YARD	
AR152540	SOIL STABILIZATION FABRIC	SQUARE YARD	
AR154606	GRANULAR DRAINAGE SUBBASE - 6"	SQUARE YARD	
AR156520	INLET PROTECTION	EACH	
AR401900	REMOVE BITUMINOUS PAVEMENT	SQUARE YARD	
AR501506	6" PCC PAVEMENT	SQUARE YARD	
AR501530	PCC TEST BATCH	EACH	
AR501900	REMOVE PCC PAVEMENT	SQUARE YARD	
AR620525	PAVEMENT MARKING - BLACK BORDER	SQUARE FOOT	
AR620530	PAVEMENT MARKING - EPOXY	SQUARE FOOT	
AR705506	6" PERFORATED UNDERDRAIN	LINEAR FOOT	
AR705640	UNDERDRAIN CLEANOUT	EACH	
AR904510	SODDING	SQUARE YARD	

JANTITY
1.00
1.00
1.00
489.00
60.00
2,093.00
2,093.00
4.00
1,085.00
2,077.00
1.00
929.00
300.00
300.00
216.00
2.00
60.00

HANSON

Englneering | Architecture | Planning | Allied Services Offices Nationwide www.hanson-inc.com

Hanson Professional Services Inc. 1525 S. 6th Street Springfield, IL 62568 phone: 217-788-2450 fax: 217-788-2503

Illinois Licensed Professional Service Corporation #184-001084



MACOMB MUNICIPAL AIRPORT 16190 East 1300th Street Macomb, Illinois 61455 Telephone: 309.833.3324 Fax: 309.836.7721

RECONSTRUCT ACCESS TAXIWAY PAVEMENTS

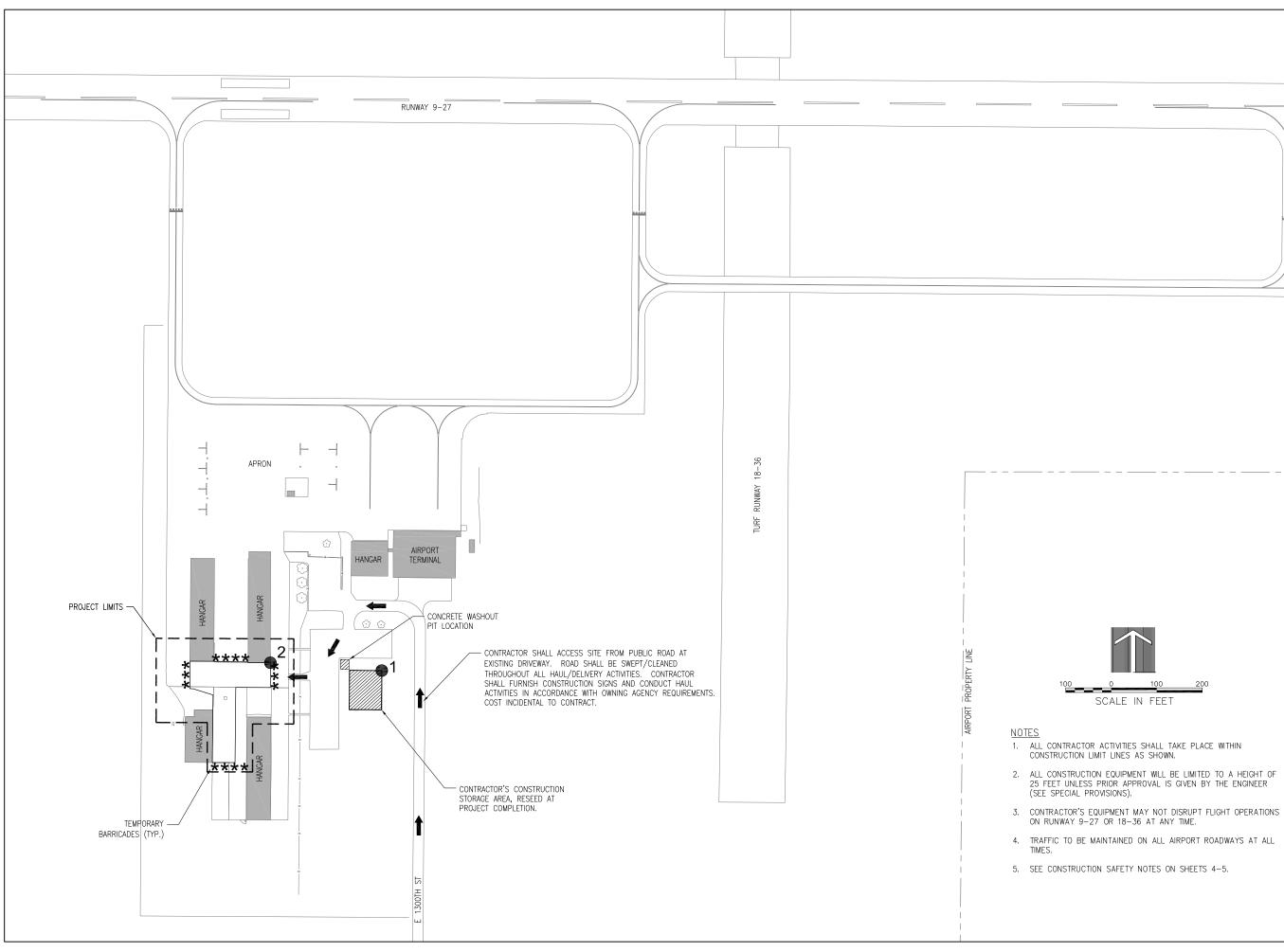
IDA No: MQB-4638

Contract No.: MB032

NO.	DATE	DES	CRIPT	ION
NO.	DATE	DES	DWN	REV
ISSUE:	NOVEN	IBER 1	6, 201	В
PROJE	CT NO: 1	8A008	4	
CAD F	LE: 02-SOC	DWG		
DESIG	N BY: LD	H 8/2	8/18	
DRAW	N BY: LDI	H 8/28	8/18	
REVIE	WED BY:	KMS '	10/16/1	8

SHEET TITLE

SHEET INDEX AND SUMMARY OF QUANTITIES





Engineering | Architecture | Offices Nationwide www.hanson-inc.com

Hanson Professional Services Inc. 1525 S. 6th Street Springfield, IL 62568 phone: 217-788-2450 fax: 217-788-2503

Illinois Licensed Professional Service Corporation #184-001084



MACOMB MUNICIPAL AIRPORT 16190 East 1300th Street Macomb, Illinois 61455 Telephone: 309.833.3324 Fax: 309.836.7721

RECONSTRUCT ACCESS TAXIWAY PAVEMENTS

IDA No: MQB-4638

Contract No.: MB032



SHEET TITLE

SITE & SAFETY PLAN

GENERAL NOTES

PROJECT DESCRIPTION

- THIS PROJECT IS TO RECONSTRUCT HANGAR ACCESS TAXIWAY PAVEMENTS AT MACOMB MUNICIPAL AIRPORT INCLUDING, AMONG OTHER INCIDENTAL WORK, THE FOLLOWING ITEMS:
- PLACEMENT OF TEMPORARY SOIL FROSION CONTROL MEASURES.
- REMOVAL OF EXISTING PAVEMENTS.
- INSTALLATION OF UNDERDRAIN.
- INSTALLATION OF AGGREGATE DRAINAGE LAYER.
- PLACEMENT OF PCC PAVEMENT.
- PLACEMENT OF PAVEMENT MARKINGS.
- SHOULDER ADJUSTMENT AND SODDING ALONG NEW PAVEMENT EDGES

PROTECTION OF EXISTING AIRPORT FACILITIES.

THE CONTRACTOR IS TO BE RESPONSIBLE FOR THE PROTECTION OF EXISTING UNDERGROUND AND OVERHEAD UTILITIES AND LIGHTING EQUIPMENT; DRIVEWAY AND ROAD PAVEMENT AND SHOULDERS; RUNWAY, TAXIWAY AND APRON PAVEMENTS AND SHOULDERS; RUNWAY, TAXIWAY AND AIRPORT LIGHTING EQUIPMENT; AND SEEDED AND TURFED AREAS THAT ARE UTILIZED IN OR AFFECTED BY THE CONTRACTOR'S ACTIVITIES. ITEMS DAMAGED BY THE CONTRACTOR ARE TO BE REPAIRED AT CONTRACTOR'S EXPENSE AND TO THE SATISFACTION OF THE AIRPORT MANAGER AND THE OWNER'S REPRESENTATIVE

IN ADDITION, WHEN CONDITIONS DICTATE OR AS DETERMINED BY THE AIRPORT MANAGER OR THE OWNER'S REPRESENTATIVE, THE CONTRACTOR SHALL BE REQUIRED TO USE A PICK-UP TYPE SWEEPER IN ALL ACTIVE CONSTRUCTION AIRFIELD PAVEMENT AREAS. THE CONTRACTOR WILL BE REQUIRED TO HAVE A SWEEPER AVAILABLE FOR USE AT ALL TIMES. THE COST OF SWEEPING SHALL BE CONSIDERED INCIDENTAL TO THE CONTRACT.

CONTRACTOR'S ACCESS AND TEMPORARY FACILITIES

CONTRACTOR'S ACCESS TO THE PROJECT WHEN ON AIRPORT PROPERTY IS SHOWN ON SHEET 3. CONTRACTOR'S ACCESS TO THE AIRPORT ITSELF IS TO BE PROVIDED BY PUBLIC RIGHTS-OF-WAY. THE CONTRACTOR IS TO SECURE ALL NECESSARY PERMITS FOR THE USE OF ANY PUBLIC RIGHTS-OF-WAY AND IS TO MAINTAIN TRAFFIC ON THESE PUBLIC ROADS AT ALL TIMES, WITH THE COSTS OF PERMITTING, CLEANING AND REPAIRING OF PAVEMENT DAMAGED BY CONTRACTOR'S ACTIVITIES INCIDENTAL TO THE CONTRACT. USE OF AND REPAIRS TO ANY PUBLIC FACILITIES ARE TO BE COMPLETED TO THE SATISFACTION OF THE FACILITY'S OWNER

THE CONTRACTOR IS TO PROVIDE TEMPORARY CONSTRUCTION ROADS WITHIN THE CONSTRUCTION LIMIT LINES AS MAY BE REQUIRED BY HIS ACTIVITIES. HEAVY VEHICLES SHALL NOT CROSS EXISTING PAVEMENT SURFACES EXCEPT AS APPROVED BY THE AIRPORT MANAGER AND THE OWNER'S REPRESENTATIVE. ANY DAMAGE TO PAVEMENTS THAT MAY OCCUR BY THE CONTRACTOR'S ACTIVITIES SHALL BE REPAIRED AT THE CONTRACTOR'S EXPENSE AND TO THE SATISFACTION OF THE AIRPORT MANAGER AND THE OWNER'S REPRESENTATIVE. FOR HAUL ROUTES MADE BY THE CONTRACTOR THROUGH GRASSED AREAS, CONTRACTOR SHALL GRADE, LEVEL, TOPSOIL, SEED AND MULCH AT THE END OF THE PROJECT, COST INCIDENTAL TO THE CONTRACT.

THE CONTRACTOR IS TO PROVIDE AN EQUIPMENT STORAGE AND PARKING AREA AT THE LOCATIONS SHOWN ON SHEET 3. IT IS THE CONTRACTOR'S RESPONSIBILITY TO MAINTAIN THE ACCESS ROADS AND THE STORAGE AREA DURING CONSTRUCTION AND TO RESTORE THE AREAS AT PROJECT COMPLETION TO CONDITIONS SUITABLE TO THE AIRPORT MANAGER AND THE OWNER'S REPRESENTATIVE. AT THE AIRPORT MANAGER'S DISCRETION, THE TEMPORARY FACILITIES MAY REMAIN, BUT THEY MUST BE LEFT IN CONDITIONS SUITABLE TO THE AIRPORT MANAGER. THE COST OF PROVIDING, MAINTAINING AND RESTORING THE TEMPORARY FACILITIES IS INCIDENTAL TO THE CONTRACT.

RESPONSIBILITY FOR EXISTING UTILITIES

THE LOCATION, SIZE AND/OR TYPE OF MATERIAL OF EXISTING UNDERGROUND OR OVERHEAD UTILITIES AS MAY BE INDICATED ON THESE CONSTRUCTION PLANS IS NOT REPRESENTED AS BEING ACCURATE, SUFFICIENT OR COMPLETE. NEITHER THE OWNER NOR THE PROJECT ENGINEER HAVE INDEPENDENTLY VERIFIED THIS INFORMATION AND NEITHER ASSUMES ANY RESPONSIBILITY WHATSOEVER IN RESPECT TO THE ACCURACY. SUFFICIENCY OR COMPLETENESS OF THE INFORMATION AND GIVE NO EXPRESSED OR IMPLIED GUARANTEE THAT ANY CONDITIONS INDICATED ARE REPRESENTATIVE OF ACTUAL CONDITIONS TO BE ENCOUNTERED

IT SHALL BE THE CONTRACTOR'S RESPONSIBILITY TO DETERMINE THE ACTUAL LOCATION OF ALL SUCH FACILITIES, INCLUDING SERVICE CONNECTIONS TO UNDERGROUND UTILITIES. PRIOR TO CONSTRUCTION, THE CONTRACTOR SHALL NOTIFY ALL UTILITY COMPANIES AND AGENCIES OF HIS CONSTRUCTION PLANS AND SHALL OBTAIN FROM EACH PARTY DETAILED INFORMATION AND ASSISTANCE RELATIVE TO THE LOCATION OF ALL UTILITIES AND THE WORKING SCHEDULE OF ANY REMOVALS OR ADJUSTMENTS REQUIRED OF THE UTILITY. THE CONTRACTOR SHALL CONTACT J.U.L.I.E. (PHONE 800-892-0123) TO ASSIST IN THE ABOVE.

THE CONTRACTOR SHALL PROTECT ANY FACILITIES TO THE SATISFACTION OF THE UTILITY OR OWNING-AGENCY WITH THE COST OF ANY REQUIRED PROTECTION TO BE INCIDENTAL TO THE CONTRACT. IN THE EVENT A UTILITY LINE OR SERVICE IS UNEXPECTEDLY ENCOUNTERED DURING CONSTRUCTION, THE CONTRACTOR SHALL IMMEDIATELY NOTIFY THE OWNER'S REPRESENTATIVE AND THE UTILITY COMPANY OR AGENCY OF JURISDICTION. ANY SUCH UTILITIES DISTURBED BY THE CONTRACTOR'S OPERATIONS SHALL BE RESTORED TO SERVICE AT ONCE.

EXISTING BENCHMARKS

PROJECT BENCHMARKS ARE AS FOLLOWS:

"MACPORT" NGS MONUMENT	N 1,403,476.08 E 2,161,141.29
"MACPORT AZ MK 2" NGS MONUMENT	N 1,403,420.68 E 2,164,095.73
ILDOT D4 7118	N 1,381,375.75 E 2,167,759.56 ELEV. 692.80



<u>NOTES</u>

- 1. VERTICAL COORDINATES ARE IN NGVD 29. ILLINOIS WEST

- 4 APPROÁCH.

DESCRIPTION	LATITUDE	LONGITUDE	RUNWAY STATION	RUNWAY ELEVATION
RUNWAY 9 END RUNWAY 27 END RUNWAY 18 END RUNWAY 36 END	40°31'10.8340" N 40°31'33.6546" N	90°39'39.7660" W 90°38'33.7256" W 90°39'11.2089" W 90°39'11.2927" W		705.8 679.2 691.3 681.6

	OBJECT INFORMATION											
ITEM NO.	DESCRIPTION	MOBILITY	GROUND ELEVATION	OBJECT ELEVATION	LATITUDE	LONGITUDE	RUNWAY 9-27 STATION	RUNWAY 9-27 OFFSET	RUNWAY 9-27 EXIST EL.	RUNWAY 18-36 STATION	RUNWAY 18-36 OFFSET	RUNWAY 18-36 EXIST EL.
1	CONSTRUCTION EQUIPMENT	STATIONARY	684.0	709.0	40° 30' 58.4917" N	90° 39' 21.8903" W	113+82.24	1,255.0	692.0	22+72.54	820.6	680.0
2	CONSTRUCTION EQUIPMENT	MOVING	687.8	712.8	40° 30' 58.6476" N	90° 39' 25.0598" W	111+37.43	1,239.6	692.0	22+87.96	1,065.4	680.0

PROJECT IS LOCATED IN SOUTHEAST 1/4 OF SECTION 7, MACOMB TOWNSHIP. McDONOUGH COUNTY

HORIZONTAL COORDINATES ARE IN STATE PLANE NAD 83

2. STATIONS, OFFSETS AND ELEVATIONS SHOWN ARE IN FEET.

3. THE AIRPORT REFERENCE CODE FOR RUNWAY 9-27 IS C-II. BOTH RUNWAY 9 AND 27 HAVE A NON-PRECISION APPROACH WITH VISIBILITY MINIMUM OF 1 MILE.

THE AIRPORT REFERENCE CODE FOR RUNWAY 18-36 IS A-I (SMALL). BOTH RUNWAY 18 AND 36 HAVE A VISUAL

RUNWAY END COORDINATES



Offices Nationwide www.hanson-inc.com

Hanson Professional Services Inc. 1525 S. 6th Street Springfield, IL 62568 phone: 217-788-2450 fax: 217-788-2503

Illinois Licensed Professional Service Corporation #184-001084



MACOMB MUNICIPAL AIRPORT 16190 East 1300th Street Macomb, Illinois 61455 Telephone: 309.833.3324 Fax: 309 836 7721

RECONSTRUCT ACCESS TAXIWAY PAVEMENTS

IDA No: MQB-4638

Contract No.: MB032

NO.	DATE	<u> </u>	CRIPT	
		DES	DWN	REV
SSUE:	NOVEM	IBER 1	6, 201	8
PROJEC	CT NO: 1	8A008	4	
CAD FIL	.E: 04-GEN	EALNOTE	S.DWG	
DESIGN	IBY: LD	H 8/2	4/18	
DRAWN	BY: LDI	H 8/24	/18	
REVIEW	/ED BY:	KMS '	10/16/1	8

SHEET TITLE

SITE & SAFETY PLAN NOTES

CONSTRUCTION AND SAFETY NOTES

SAFETY IS REQUIRED

CONSTRUCTION OF THE PROJECT SHALL BE PERFORMED BY THE CONTRACTOR IN ACCORDANCE WITH THE GUIDELINES SPECIFIED IN FAA ADVISORY CIRCULAR 150/5370-2 (CURRENT ISSUE) AND THE ARPORT RULES AND REGULATIONS. ANY CONTRACTOR ACTIVITIES REQUIRED FOR PROJECT SAFETY SHALL BE PROVIDED BY THE CONTRACTOR AND BE INCIDENTAL TO THE CONTRACT

SEQUENCE OF CONSTRUCTION

THE CONTRACTOR SHALL EXPEDITE WORK AT THOSE STAGES WHERE ACTIVE TAXIWAYS, HANGAR ACCESS, APRONS, ROADWAYS OR PARKING LOTS MUST BE CLOSED, TO MINIMIZE THE LENGTH OF TIME THAT AIRPORT OPERATIONS ARE RESTRICTED.

RUNWAY CLOSURE

NO RUNWAY CLOSURES WILL BE ALLOWED AS PART OF THIS PROJECT.

TEMPORARY BARRICADES

THE CONTRACTOR SHALL FURNISH BARRICADES FOR ANY AIRFIELD OR ROADWAY PAVEMENT TO BE CLOSED BY HIS WORK. IT WILL BE THE CONTRACTOR'S RESPONSIBILITY TO FURNISH, PLACE AND MAINTAIN BARRICADES AS SHOWN IN DETAIL B, THIS SHEET, AND AS DIRECTED BY THE RESIDENT ENGINEER AND AIRPORT DIRECTOR. THE COST OF THESE ITEMS, AND THEIR MAINTENANCE, IS TO BE PAID FOR UNDER AR150530 TRAFFIC MAINTENANCE. ANY WORK THAT REQUIRES PORTIONS OF AN ACTIVE TAXIWAY OR APRON TO BE CLOSED MUST BE COMPLETED EXPEDITIOUSLY TO MINIMIZE DISRUPTION TO AIRCRAFT OPERATIONS.

VEHICULAR TRAFFIC CONTROL

THE CONTRACTOR SHALL ERECT AND MAINTAIN, AT NO COST TO THE CONTRACT, DIRECTIONAL AND INFORMATIONAL SIGNS FOR THE CONTRACTOR'S ACCESS ROUTES AT THE EXISTING CONSTRUCTION ENTRANCES AND FOR THE CONTRACTOR'S ROUTE WITHIN THE AIRPORT OPERATIONS AREA, AS NOTED ON THE PLANS OR AS DIRECTED BY THE RESIDENT ENGINEER. WHERE CONTRACTOR EQUIPMENT IS OPERATING WITHIN ACTIVE AIRCRAFT OPERATIONS AREAS, RADIO-EQUIPED FLAGGERS SHALL BE FURNISHED BY THE CONTRACTOR. CONTINUOUS PAVEMENT SWEEPING SHALL BE FURNISHED TO REMOVE DEBRIS FROM ACTIVE AIRCRAFT MOVEMENT PATHS. THE COST OF TRAFFIC CONTROL/FLAGGERS AND PAVEMENT SWEEPING SHALL BE PAID UNDER ITEM AR150530 TRAFFIC MAINTENANCE.

AIRFIELD OPERATIONAL SAFETY DURING CONSTRUCTION

THE CONTRACTOR SHALL NOT HAVE ACCESS TO ANY PART OF THE ACTIVE AIRFIELD (RUNWAYS, TAXIWAYS OR APRONS) FOR ANY EQUIPMENT OR PERSONNEL WITHOUT THE APPROVAL OF THE RESIDENT ENGINEER AND THE AIRPORT OWNER. ACTIVITIES WITHIN THE AIRPORT OPERATIONS AREA (AOA) ARE SUBJECT TO FEDERAL ACCESS CONTROL. BECAUSE OF THE HIGH REQUIREMENTS FOR AIRPORT SECURITY AND SAFETY, THE FOLLOWING REQUIREMENTS MUST BE ADHERED TO:

- ALL EMPLOYEES OF THE CONTRACTOR SHALL PARK THEIR PERSONAL VEHICLES IN THE DESIGNATED EQUIPMENT PARKING AND STORAGE AREA. EACH PERSON OR VEHICLE ENTERING THE CONTRACTOR AREA SHALL DO SO IN ACCORDANCE WITH THE POLICIES AND PROCEDURES OF THE AIRPORT OWNER. THE CONTRACTOR WILL TRANSPORT THE WORKERS FROM THE PARKING AREAS TO THE WORK AREA. ONLY CONTRACTOR VEHICLES WILL BE ALLOWED OUTSIDE OF THE PROPOSED
- SHOULD ANY CONTRACTOR PERSONNEL BE IDENTIFIED AS NONCOMPLIANT WITH ANY VEHICLE DRIVING SAFETY REQUIREMENTS IN THIS PROJECT SAFETY PLAN OR IN THE AIRPORT VEHICLE OPERATIONS REGULATIONS, SUCH DRIVERS SHALL BE PENALIZED BY RESCISSION OF THEIR ON-AIRPORT DRIVING PRIVILEGES, AND THEIR ACCESS TO THE CONSTRUCTION LIMIT AREA WHEN OPERATING VEHICLES SHALL BE REVOKED.
- THE CONTRACTOR WILL BE REQUIRED TO BE IN CONTACT WITH AIRPORT OPERATIONS. THIS WILL KEEP THE CONTRACTOR IN CONTACT WITH AIRPORT PERSONNEL AND ENABLE THE AIRPORT PERSONNEL TO IMMEDIATELY CONTACT THE CONTRACTOR IN CASE OF AN AERONAUTICAL EMERGENCY THAT WOULD REQUIRE ACTION BY THE CONTRACTOR AND/OR HIS PERSONNEL

THE CONTRACTOR SHALL REMAIN WITHIN THE CONSTRUCTION LIMIT LINE SHOWN IN THE PLANS. WHEN OUTSIDE THESE LIMITS, ALL CONTRACTOR ACTIVITIES SHALL REMAIN MORE THAN 250 FEET FROM THE CENTERLINE AND 300 FEET FROM THE END OF ACTIVE RUNWAY 9-27, AND 125 FEET FROM THE CENTERLINE AND 240 FEET FROM THE END OF ACTIVE RUNWAY 18-36. FOR WORK NEAR TAXIWAYS AND APRONS, THE CONTRACTOR'S PERSONNEL AND EQUIPMENT MUST REMAIN AT LEAST 44.5 FEET FROM CENTERLINE OF ACTIVE CATEGORY I TAXIWAYS, 65.5 FEET FROM ACTIVE CATEGORY II TAXIWAYS, AND TEN (10) FEET FROM ACTIVE APRONS. WHEN CONSTRUCTION OPERATIONS MUST BE CONDUCTED WITHIN THESE SEPARATIONS, THE PAVEMENT MUST BE CLOSED TO AIRCRAFT ACTIVITY BY THE CONTRACTOR BY PROVIDING TEMPORARY BARRICADES AS SHOWN IN THE PLANS, AND IN THE CASE OF RUNWAY PAVEMENTS, CLOSED RUNWAY MARKERS. WHEN HAUL VEHICLES ARE PERMITTED TO CROSS ACTIVE AIRFIELD PAVEMENTS, THE CONTRACTOR WILL PROVIDE POSITIVE CONTROL OF CONSTRUCTION VEHICLES USING RADIO-EQUIPPED FLAGGERS. CONTRACTOR SHALL ESTABLISH AND MAINTAIN RADIO CONTACT WITH MACOMB AIRPORT CTAF/UNICOM (122.8 MHz). ALL CONTRACTOR'S EQUIPMENT USED IN ACTIVE AIRPORT OPERATIONS AREAS SHALL BE EQUIPPED WITH A FAA-STANDARD FLAG, AS REFERENCED IN FAA AC 150/5370-2, CURRENT ISSUE. AIRCRAFT SHALL HAVE THE RIGHT-OF-WAY

THE CONTRACTOR SHALL KEEP ALL OF HIS EQUIPMENT AND PERSONNEL AT LEAST 15 FEET FROM THE EDGE OF ANY ACTIVE ROADWAY OR AUTO PARKING PAVEMENT. WHEN HIS ACTIVITIES REQUIRE WORKING WITHIN 15 FEET OF THE ROAD/PAVEMENT EDGE. THE CONTRACTOR SHALL PROVIDE FOR TRAFFIC CONTROL IN ACCORDANCE WITH IDOT SPECIFICATIONS (HIGHWAY STANDARDS).

OPEN TRENCHES, EXCAVATIONS AND STOCKPILED MATERIAL AT THE CONSTRUCTION SITE SHALL BE DELINEATED WITH THE USE OF BARRICADES DURING HOURS OF RESTRICTED VISIBILITY AND/OR DARKNESS. NO OPEN TRENCHES SHALL BE ALLOWED WITHIN THE RUNWAY SAFETY AREA (RSA) OR THE TAXIWAY SAFETY AREA (TSA) when the runway or taxiway is open to air traffic (including overnight). The RSA is defined as 75 feet from the centerline and 300 feet from THE END OF RUNWAY 9-27, AND 60 FEET FROM THE CENTERLINE AND 240 FEET FROM THE END OF RUNWAY 18-36. THE TSA IS MEASURED AT 24.5 FEET FROM THE CATEGORY I TAXIWAY CENTERLINE AND 39.5 FEET FROM THE CATEGORY II TAXIWAY CENTERLINE. NO VERTICAL DROP OF GREATER THAN 3-INCHES IN HEIGHT FROM PAVEMENT EDGE TO EARTH GRADE OR EARTH GRADE TO EARTH GRADE WITHIN THE RSA OR TSA WILL BE PERMITTED WHEN THE RUNWAY OR TAXIWAY IS OPEN TO AIR TRAFFIC. THE CONTRACTOR WILL HAVE STEEL PLATES ON-SITE TO ALLOW FOR THE RAPID COVERING OF TRENCHES OR EARTH DROPS IN THE EVENT OF UNEXPECTED WORK STOPPAGES FOR WEATHER OR AIRPORT EMERGENCIES.

WHEN NOT IN USE AND DURING NONWORKING HOURS, CONTRACTOR'S EQUIPMENT SHALL BE PARKED WITHIN THE CONTRACTOR'S EQUIPMENT STORAGE AND PARKING AREAS. THE EQUIPMENT STORAGE AND PARKING AREAS ARE TO BE LOCATED AS SHOWN ON THE SITE PLAN. THE CONTRACTOR WILL BE RESPONSIBLE FOR MAINTAINING THE CONSTRUCTION ENTRANCES IN GOOD CONDITION. THE COST OF MAINTAINING THE CONSTRUCTION ENTRANCE AND CONTRACTOR AREAS IS TO BE INCIDENTAL TO THE CONTRACT. THE CONTRACTOR SHALL PROTECT ALL EXISTING PAVEMENT EDGES FROM DAMAGE FROM CONSTRUCTION EQUIPMENT AND HAUL VEHICLES

AT NO TIME SHALL THE CONTRACTOR CONDUCT ANY ACTIVITIES OR OPERATE OR PARK EQUIPMENT SO AS TO OBSTRUCT ACTIVE PART 77 AIRPORT IMAGINARY SURFACES OR THE RUNWAY PROTECTION ZONES (RPZ) AS DELINEATED IN THE PLANS. CONTRACTOR'S EQUIPMENT SHALL EXTEND NO HIGHER THAN 25 FEET. CRANES SHALL NOT BE USED DURING INSTRUMENT WEATHER CONDITIONS OR AT NIGHT. CRANES SHALL BE LOWERED WHEN NOT IN USE.

BEFORE REOPENING TEMPORARILY CLOSED PAVEMENTS, THE CONTRACTOR SHALL INSPECT AND CLEAN, AS NECESSARY, THE PAVEMENT TO ASSURE THAT NO MATERIALS OR OBJECTS THAT MAY DAMAGE AIRCRAFT OR VEHICLES REMAIN. ANY REQUIRED CLEANING SHALL BE TO THE SATISFACTION OF THE RESIDENT ENGINEER AND AIRPORT OWNER AND IS INCIDENTAL TO THE CONTRACT.

ALL WORK SHALL BE COMPLETED IN ACCORDANCE WITH THE APPROVED PROJECT SAFETY PLAN. ISSUED BY THE ILLINOIS DIVISION OF AERONAUTICS.

FAILURE TO USE THESE PRESCRIBED PROCEDURES OR ADHERE TO THE SAFETY REQUIREMENTS WILL RESULT IN THE SUSPENSION OF WORK.

NOTIFICATIONS BY CONTRACTOR

THE CONTRACTOR MUST NOTIFY THE RESIDENT ENGINEER AND THE AIRPORT OWNER 3 DAYS IN ADVANCE OF ANY REQUIRED PARTIAL OR COMPLETE CLOSING OF ANY RUNWAY, TAXIWAY OR APRON. THE DATE, TIME AND SCHEDULED DURATION OF THE CLOSING MUST BE APPROVED BY THE RESIDENT ENGINEER AND THE AIRPORT OWNER. THE CONTRACTOR SHALL NOTIFY THE RESIDENT ENGINEER AND AIRPORT OWNER 3 DAYS IN ADVANCE OF THE CONTRACTOR'S CLOSING OF OTHER ACTIVE ROADWAYS, AIRFIELD OR ROADWAY LIGHTING CIRCUITS. OR OTHER AIRPORT FACILITIES.

CONTRACTOR'S USE OF SITE

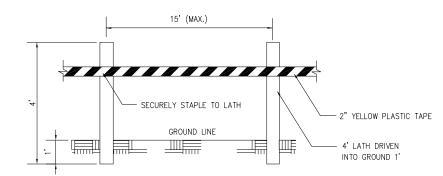
CONTRACTOR'S ACCESS TO THE PROJECT WHEN ON AIRPORT PROPERTY IS SHOWN IN THE PLANS. CONTRACTOR'S ACCESS TO THE AIRPORT ITSELF IS TO BE PROVIDED BY PUBLIC RIGHTS-OF-WAY. THE CONTRACTOR IS TO SECURE ALL NECESSARY PERMITS FOR THE USE OF ANY PUBLIC RIGHTS-OF-WAY AND IS TO MAINTAIN TRAFFIC ON THESE PUBLIC ROADS AT ALL TIMES, WITH THE COSTS OF PERMITTING, CLEANING AND REPAIRING OF PAVEMENT DAMAGED BY CONTRACTOR'S ACTIVITIES INCIDENTAL TO THE CONTRACT. USE OF AND REPAIRS TO ANY PUBLIC FACILITIES ARE TO BE COMPLETED TO THE SATISFACTION OF THE FACILITY'S OWNER.

THE CONTRACTOR IS TO PROVIDE TEMPORARY CONSTRUCTION ROADS WITHIN THE CONSTRUCTION LIMIT LINES AS MAY BE REQUIRED BY HIS ACTIVITIES. HEAVY VEHICLES SHALL NOT CROSS EXISTING PAVEMENT SURFACES EXCEPT AS APPROVED BY THE AIRPORT OWNER AND THE RESIDENT ENGINEER. ANY DAMAGE TO PAVEMENTS THAT MAY OCCUR BY THE CONTRACTOR'S ACTIVITIES SHALL BE REPAIRED AT THE CONTRACTOR'S EXPENSE AND TO THE SATISFACTION OF THE AIRPORT OWNER AND THE RESIDENT ENGINEER. FOR HAUL ROUTES MADE BY CONTRACTOR THROUGH GRASSED AREAS, CONTRACTOR SHALL GRADE, LEVEL, TOPSOIL, SEED AND MULCH AT THE END OF THE PROJECT, COST INCIDENTAL TO THE CONTRACT.

THE CONTRACTOR IS TO PROVIDE AN EQUIPMENT STORAGE AND PARKING AREA AT THE LOCATIONS SHOWN IN THE PLANS. IT IS THE CONTRACTOR'S RESPONSIBILITY TO MAINTAIN THE ACCESS ROADS AND THE STORAGE AREA DURING CONSTRUCTION AND TO RESTORE THE AREAS AT PROJECT COMPLETION TO CONDITIONS SUITABLE TO THE AIRPORT OWNER AND THE RESIDENT ENGINEER. AT THE AIRPORT OWNER'S DISCRETION, THE TEMPORARY FACILITIES MAY REMAIN, BUT THEY MUST BE LEFT IN CONDITIONS SUITABLE TO THE AIRPORT OWNER. THE COST OF PROVIDING, MAINTAINING AND RESTORING THE TEMPORARY FACILITIES IS INCIDENTAL TO THE CONTRACT

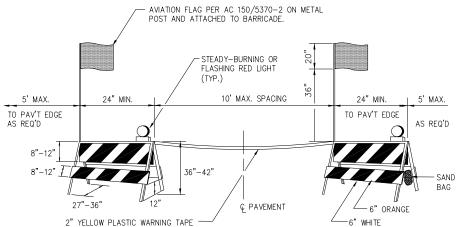
UTILITY OUTAGES AND SHUTDOWNS

THE CONTRACTOR SHALL PROVIDE 3 DAYS PRIOR NOTICE OF ANY OUTAGES OR SHUTDOWNS TO THE OWNER AND THE AGENCY OWNING THE AFFECTED UTILITY. THE CONTRACTOR SHALL PROVIDE ANY TEMPORARY CONNECTIONS OR OTHER MEASURES AS MAY BE REQUIRED TO MAINTAIN SERVICE AS MAY BE REQUIRED BY THE OWNING AGENCY AT NO COST TO THE OWNER.



MATERIALS ARE TO BE APPROVED BY ENGINEER PRIOR TO INSTALLATION. COST OF MATERIALS, INSTALLATION, RELOCATION AND MAINTENANCE OF LATHING AND WARNING TAPE IS TO BE INCIDENTAL TO THE CONTRACT.

DETAIL A LATHING AND WARNING TAPE



BARRICADES ARE TO BE OF IDOT TYPE II. A STEADY-BURNING OR FLASHING RED LIGHT FACING PASSING TRAFFIC IS TO BE MOUNTED ABOVE THE TOP OF EACH BARRICADE FRAME. THE BARRICADE IS TO BE STABILIZED FROM WIND BY SANDBAGS PLACED ON THE FRAME OR OTHER METHODS APPROVED BY THE RESIDENT ENGINEER. NO PART OF THE REFLECTORIZED PORTION OF THE BARRICADE IS TO BE OBSTRUCTED IN ANY MANNER. COST OF FURNISHING, INSTALLING, RELOCATING, MAINTAINING AND REMOVING BARRICADES IS TO BE PAID FOR UNDER ITEM AR150530 TRAFFIC MAINTENANCE.

DETAIL B STANDARD PAVEMENT BARRICADES





Offices Nationwide www.hanson-inc.com

Hanson Professional Services Inc. 1525 S. 6th Street Springfield, IL 62568 phone: 217-788-2450 fax: 217-788-2503

Illinois Licensed Professional Service Corporation #184-001084




MACOMB MUNICIPAL AIRPORT 16190 East 1300th Street Macomb, Illinois 61455 Telephone: 309.833.3324 Fax: 309.836.7721

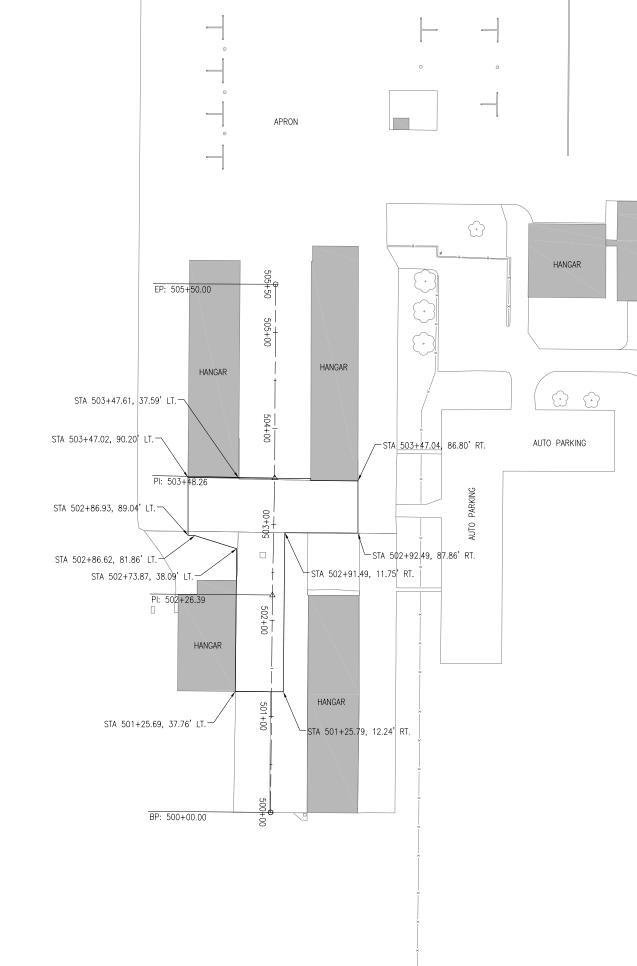
RECONSTRUCT ACCESS TAXIWAY PAVEMENTS

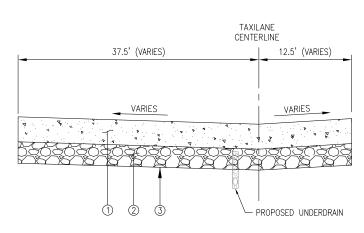
IDA No: MQB-4638

Contract No.: MB032



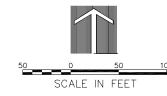
CONSTRUCTION SAFETY NOTES AND DETAILS





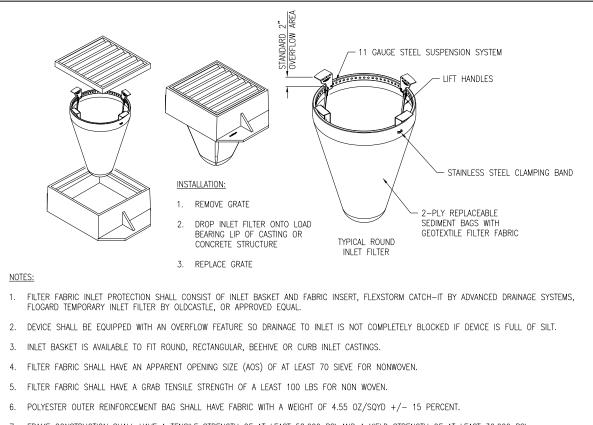
TYPICAL SECTION ACCESS TAXILANE

- 1 PROPOSED 6.0 INCH PCC PAVEMENT, ITEM AR501506
- (2) PROPOSED 6.0 INCH GRANULAR DRAINAGE SUBBASE, ITEM AR154606
- (3) PROPOSED SOIL STABILIZATION FABRIC, ITEM AR152540



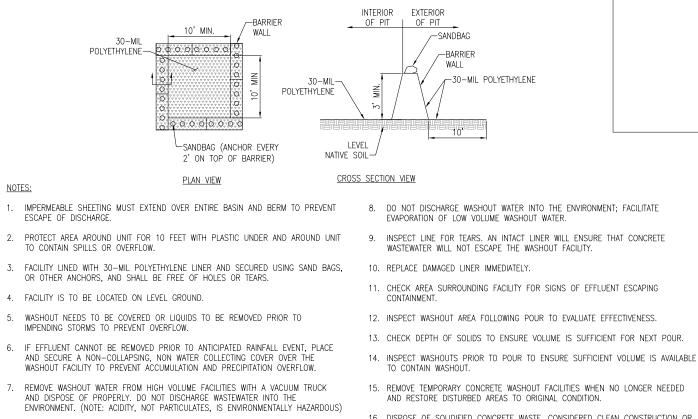
Alignment	Description	Station	Project Coordinates		
Alignment	Description	Station	Northing	Easting	
Access Taxilane	Beginning of Alignment	500+00.00	1401976.8938	2160177.8287	
	PI	502+26.39	1402203.2733	2160179.7062	
	PI	503+48.26	1402325.1237	2160182.0837	
	End of Alignment	505+50.00	1402526.8605	2160183.0569	

AIRPORT TERMINAL	Explored in a construction of the c
	RECONSTRUCT ACCESS TAXIWAY PAVEMENTS IDA No: MQB-4638 Contract No.: MB032
	NO. DATE DESCRIPTION DES DWN REV ISSUE: NOVEMBER 16, 2018 PROJECT NO: 18A0084 CAD FILE: 0#ALIGNDWG DESIGN BY: LDH 8/28/18 DRAWN BY: LDH 8/28/18 REVIEWED BY: KMS 10/16/18 SHEET TITLE ALIGNMENT DATA & TYPICAL SECTION
	6

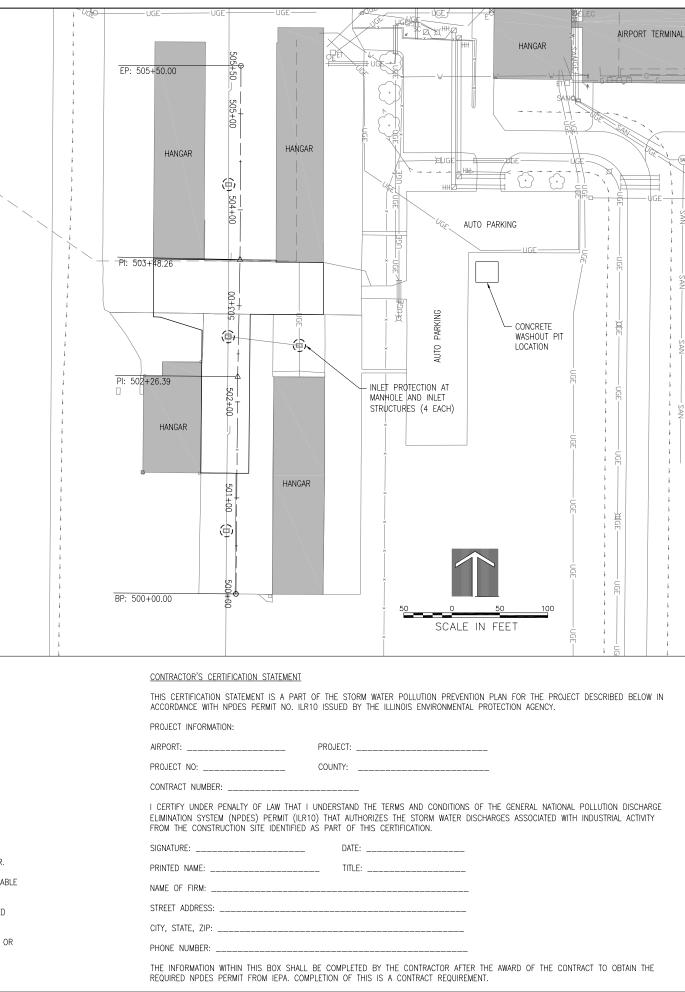


- 7. FRAME CONSTRUCTION SHALL HAVE A TENSILE STRENGTH OF AT LEAST 58,000 PSI AND A YIELD STRENGTH OF AT LEAST 36,000 PSI.
- 8. MAINTENANCE SHALL BE PERFORMED AS NEEDED. REMOVE SILT FROM FABRIC INSERT WHEN 50% OF CAPACITY IS REACHED. REMOVE SILT FROM INTERIOR AND EXTERIOR OF INLET DAM WHEN 50% OF DAM HEIGHT IS REACHED.
- 9. PAYMENT FOR INLET PROTECTION MAINTENANCE SHALL BE INCIDENTAL TO INLET PROTECTION.





16. DISPOSE OF SOLIDIFIED CONCRETE WASTE, CONSIDERED CLEAN CONSTRUCTION OR DEMOLITION DEBRIS (CCDD) AS PER THE IEPA ACT (415 ILCSS).



FRUJECI	INFORMATION.		
AIRPORT:		PROJECT:	

U	UNIRACI	NUMBE	.r					-			
L	CERTIFY	UNDER	PENALTY	OF LAW	/ THAT	I UN	IDERSTAND) THE	TERMS	AND	CO
r					UT /ILD	10)	TUAT AUT	כוססנו		CTO	DM

SIGNATURE:	DATE:
PRINTED NAME:	TITLE:
NAME OF FIRM:	
STREET ADDRESS:	
CITY, STATE, ZIP:	
PHONE NUMBER:	
THE INFORMATION WITHIN THIS BOX SHAL	L BE COMPLETED BY THE CONTRACTOR





Offices Nationwide www.hanson-inc.com

Hanson Professional Services Inc. 1525 S. 6th Street Springfield, IL 62568 phone: 217-788-2450 fax: 217-788-2503

Illinois Licensed Professional Service Corporation #184-001084



MACOMB MUNICIPAL AIRPORT 16190 East 1300th Street Macomb, Illinois 61455 Telephone: 309.833.3324 Fax: 309.836.7721

RECONSTRUCT ACCESS TAXIWAY PAVEMENTS

IDA No: MQB-4638

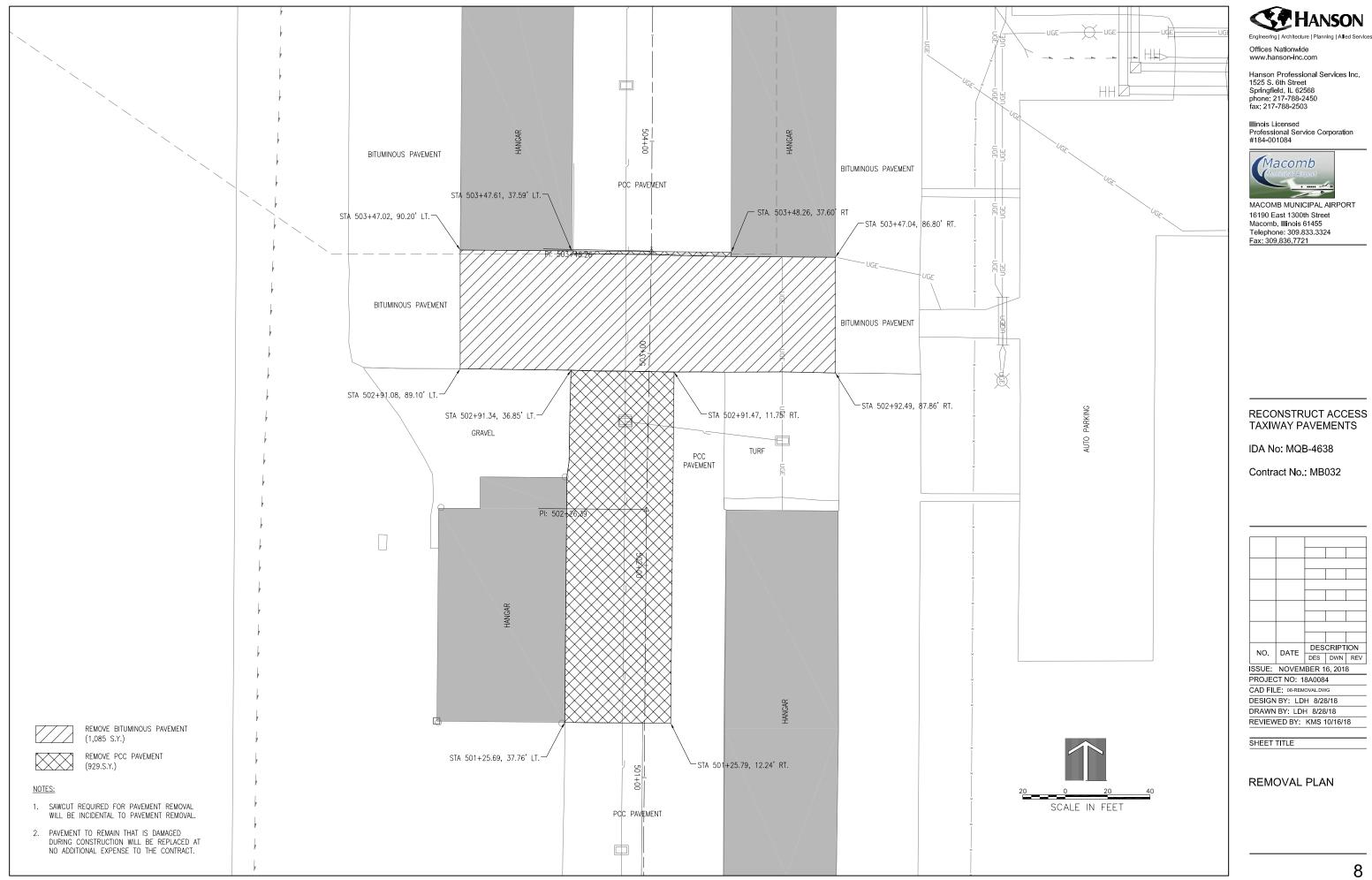
Contract No.: MB032

NO. DATE DES DWN REV ISSUE: NOVEMBER 16, 2018 PROJECT NO: 18A0084 CAD FILE: 07-SWPPP.DWG DESIGN BY: I DH 8/28/18 DRAWN BY: LDH 8/28/18 REVIEWED BY: KMS 10/16/18

SHEET TITLE

STORMWATER POLLUTION **PREVENTION PLAN &** DETAIL

7



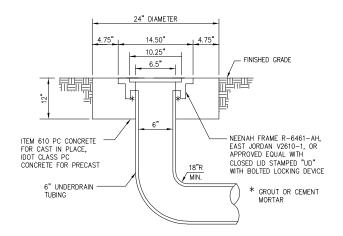


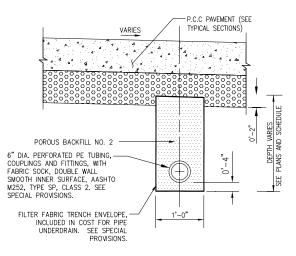
Contract No.: MB032

NO. DATE DESUM REV ISSUE: NOVEMBER 16, 2018 PROJECT NO: 18A0084 CAD FILE: 09-PROPPLAN.DWG DESIGN BY: LDH 8/28/18 DRAWN BY: LDH 8/28/18 REVIEWED BY: KMS 10/16/18

PROPOSED PLAN

9









	UNDERDRAIN SCHEDULE								
STRUCTURE	STATION	OFFSET		TYPE	RIM EL.	INVERT EL.	PAY LENGTH	SLOPE %	
U1	503+41.04	22.78	LT	CLEANOUT	687.57	685.07			
							78.3	0.50%	
	502+67.74	10.77	LT	EXISTING MANHOLE	686.66	684.68			
						684.22			
							137.5	0.40%	
U2	501+31.30	12.76	LT	CLEANOUT	686.77	684.77			



-@_UNDERDRAIN

TUBING

1.

CONCRETE PIPE OR MANHOLE

CORE HOLE IN CONCRETE PIPE/MANHOLE, REMOVE REINFORCING, AND GROUT AROUND TUBING.

- ITEM 610 PC CONCRETE OR NON-SHRINK GROUT

STORM SEWER CONCRETE COLLAR AND GROUT CONNECTION



Engineering | Architecture | Planning | Allied Services Offices Nationwide www.hanson-inc.com

Hanson Professional Services Inc. Hanson Professional 1525 S. 6th Street Springfield, IL 62568 phone: 217-788-2450 fax: 217-788-2503

Illinois Licensed Professional Service Corporation #184-001084



MACOMB MUNICIPAL AIRPORT 16190 East 1300th Street Macomb, Illinois 61455 Telephone: 309.833.3324 Fax: 309.836.7721

RECONSTRUCT ACCESS TAXIWAY PAVEMENTS

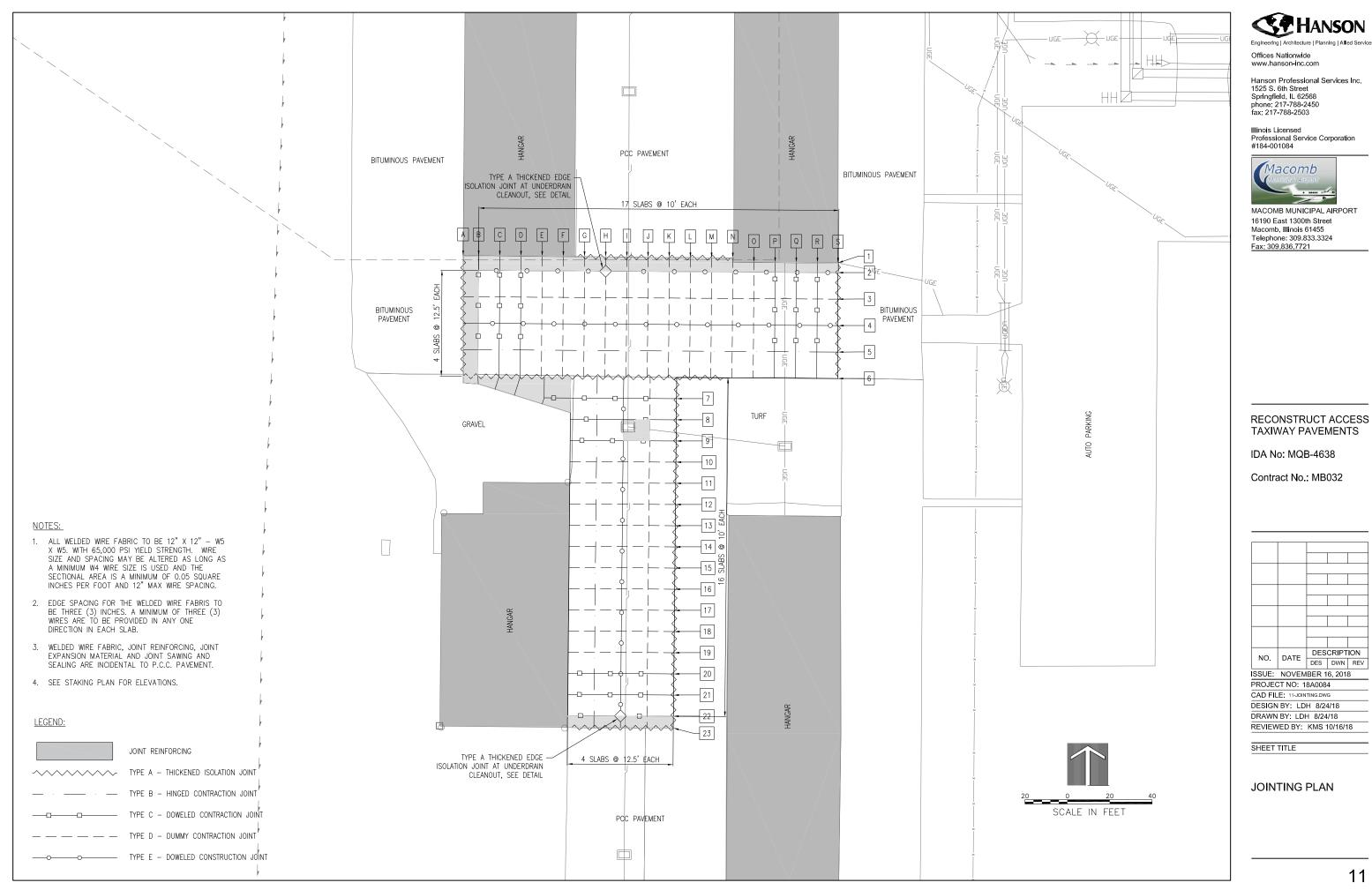
IDA No: MQB-4638

Contract No.: MB032

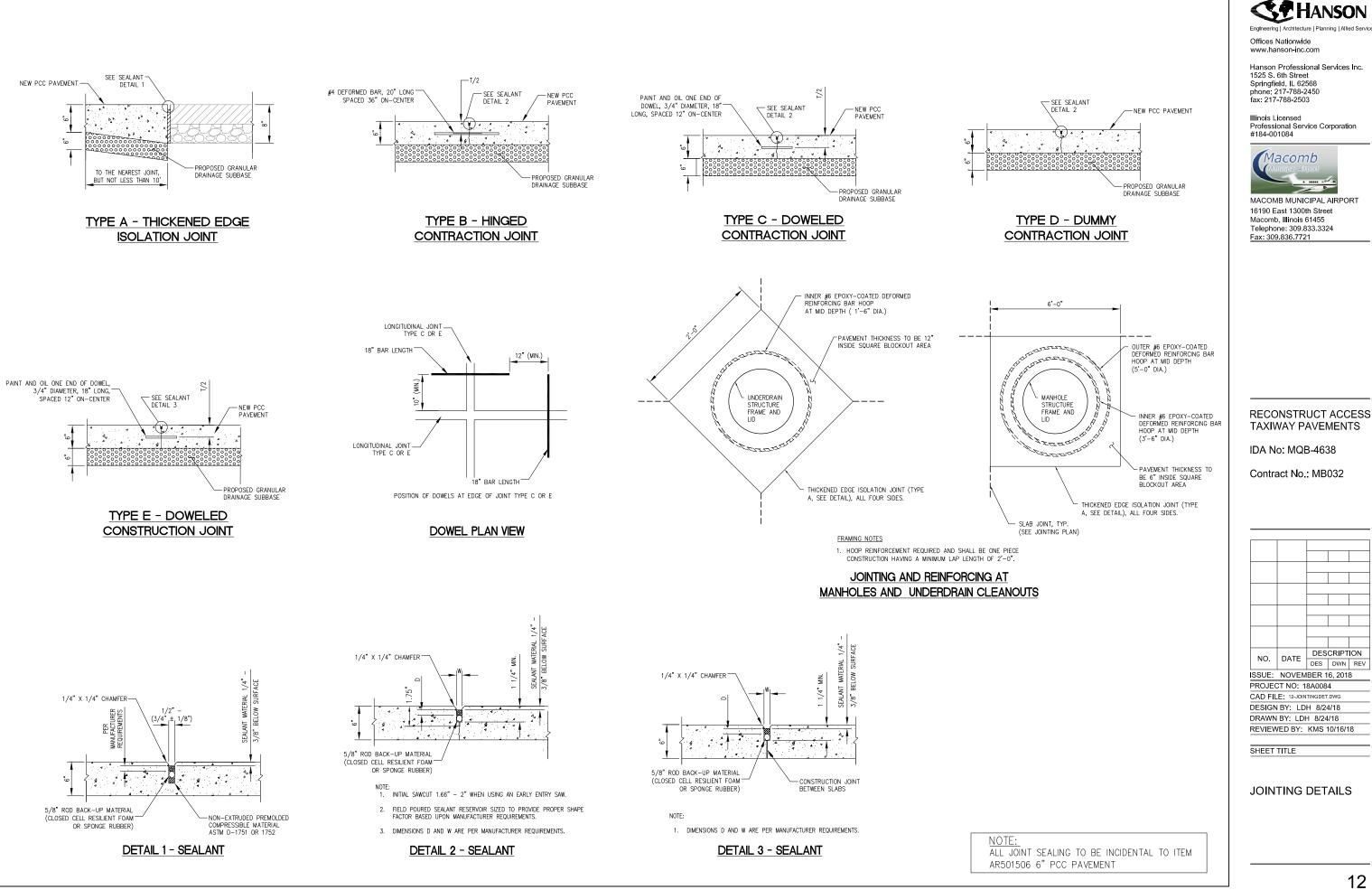
	NO.	DATE	DES	CRIPT	ION			
	NO.	DATE	DES	DWN	REV			
IS	ISSUE: NOVEMBER 16, 2018							
P	ROJEC	CT NO: 1	8A008	4				
С	CAD FILE: 10-DRNDET.DWG							
D	DESIGN BY: LDH 8/28/18							
D	DRAWN BY: LDH 8/28/18							
R	REVIEWED BY: KMS 10/16/18							

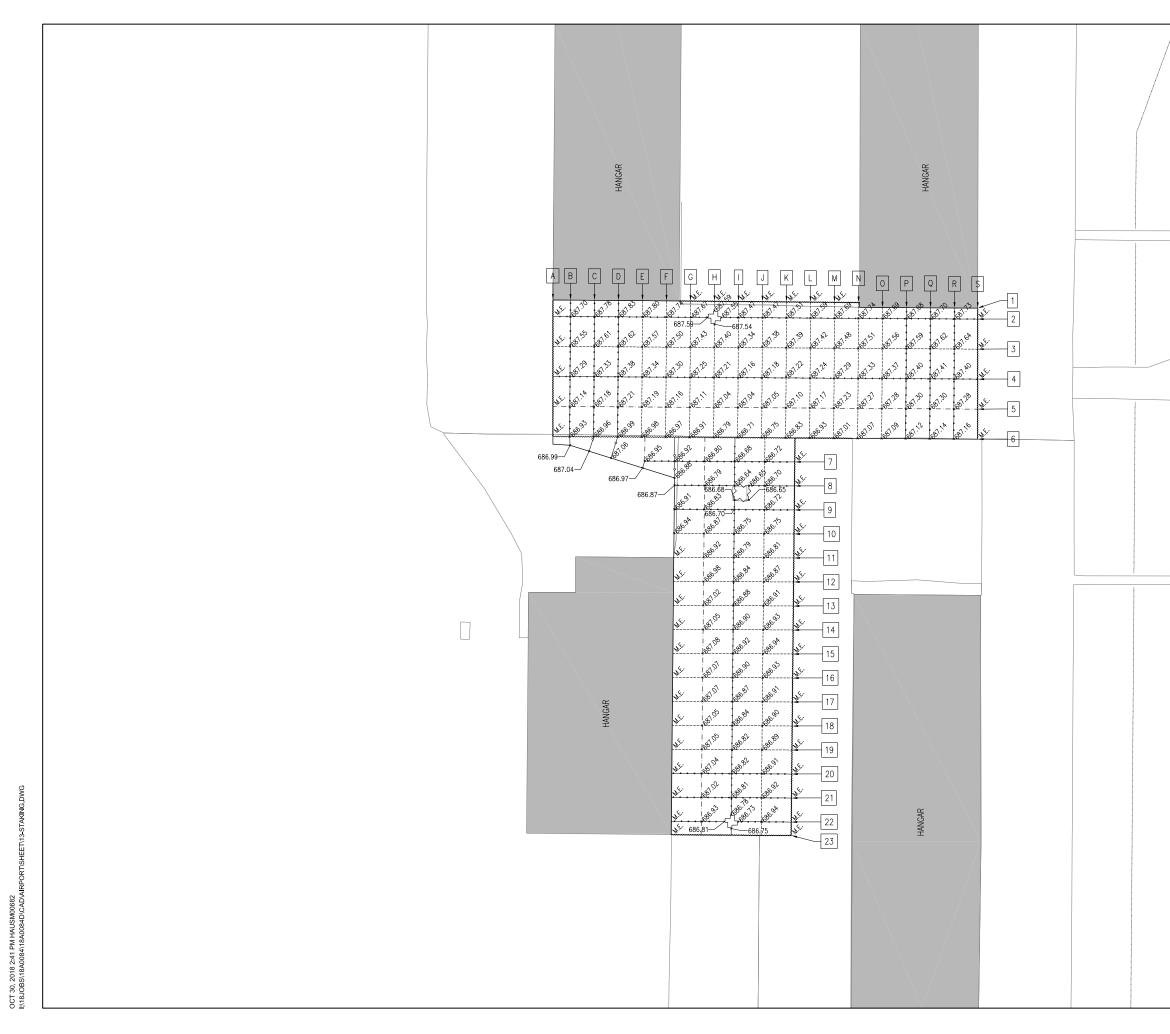
SHEET TITLE

UNDERDRAIN DETAILS AND SCHEDULE

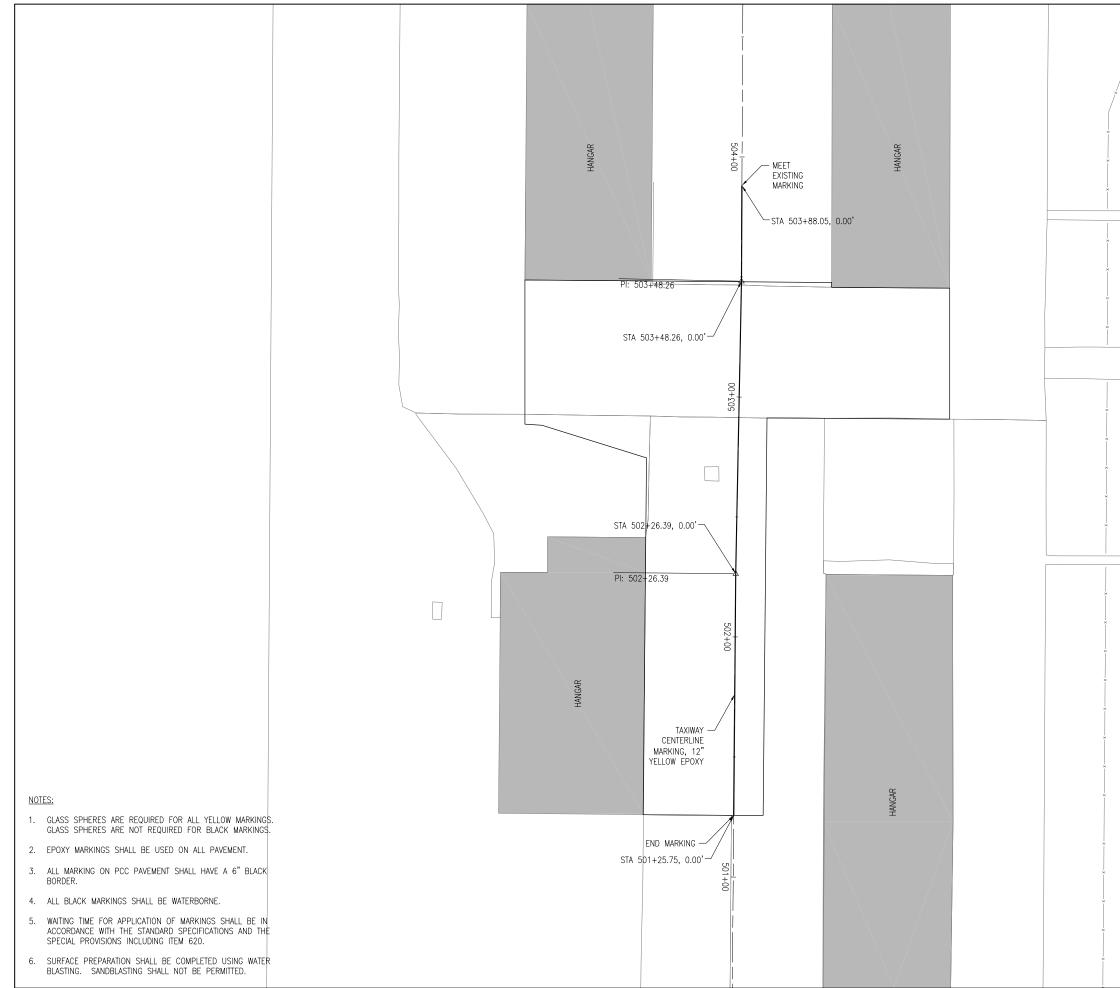


HAUSM00682 10084D\CAD\A 8 2:41 3A008 °, d OCT I/18





nc. n
ı
:Τ
ESS S
ON
REV



KING.DWG

	Hanson
	Engineering Architecture Planning Ailled Services Offices Nationwide www.hanson-inc.com
	Hanson Professional Services Inc. 1525 S. 6th Street Springfield, IL 62568 phone: 217-788-2450 fax: 217-788-2503
	Illinois Licensed Professional Service Corporation #184-001084
	Macomb Municipali Airport
	MACOMB MUNICIPAL AIRPORT 16190 East 1300th Street Macomb, Illinois 61455 Telephone: 309.833.3324 Fax: 309.836.7721
AUTO PARKING	RECONSTRUCT ACCESS TAXIWAY PAVEMENTS
AUT	IDA No: MQB-4638
	Contract No.: MB032
	NO. DATE DESCRIPTION
	ISSUE: NOVEMBER 16, 2018 PROJECT NO: 18A0084 CAD FILE: 14-MARKING.DWG
	DESIGN BY: LDH 8/28/18 DRAWN BY: LDH 8/28/18 REVIEWED BY: KMS 10/16/18
	SHEET TITLE
20 <u>0</u> 20 <u>4</u> 0 Scale in Feet	MARKING PLAN
JUALE IN TELT	



HANSON

Hanson Professional Services Inc. 1525 S. 6th Street Springfield, IL 62568 phone: 217-788-2450 fax: 217-788-2503

Illinois Licensed Professional Service Corporation #184-001084

MACOMB MUNICIPAL AIRPORT

RECONSTRUCT ACCESS TAXIWAY PAVEMENTS

Contract No.: MB032

NO.	DATE	DESCRIPTION					
NO.	DATE	DES	DWN	REV			
ISSUE:	NOVEM	IBER 1	6, 201	8			
PROJE	CT NO: 1	8A008	4				
CAD FIL	CAD FILE: 15-LANDSCAPING.DWG						
DESIGN BY: LDH 8/28/18							
DRAWN BY: LDH 8/28/18							
REVIEWED BY: KMS 10/16/18							

LANDSCAPING PLAN