01-20-2017 LETTING ITEM 017

IMPROVEMENTS ARE LOCATED IN MANHATTAN TOWNSHIP.

SHOREWOOD, CHANNAHON, ROCKDALE, MANHATTAN AND THE

THE VILLAGES OF ROMEOVILLE, MONEE, PEOTONE, PLAINFIELD,

FOR INDEX OF SHEETS, SEE SHEET NO. 2

CITIES OF JOLIET AND CREST HILL.

 $\circ$ 

0

# STATE OF ILLINOIS DEPARTMENT OF TRANSPORTATION

### 

## D-91-406-16



## PROPOSED HIGHWAY PLANS

ROUTE: VARIOUS
VARIOUS LOCATIONS
SECTION: 2016–036I
SHOULDER REPAIR
WILL COUNTY
C-91–406–16


SEE LOCATION MAPS SHEETS 5 - 8

FULL SIZE PLANS HAVE BEEN PREPARED USING STANDARD ENGINEERING SCALES, REDUCED SIZED PLANS WILL NOT CONFORM TO STANDARD SCALES. IN MAKING MEASUREMENTS ON REDUCED PLANS, THE ABOVE SCALES MAY BE USED.

J.U.L.I.E.
JOINT UTILITY LOCATION INFORMATION FOR EXCAVATION
1-800-892-0123
OR 811

PROJECT MANAGER - ISSAM RAYYAN (847) 705-4178 PROJECT ENGINEER - J. ALAIN MIDY (847) 221-3056

CONTRACT NO. 62C89



PRINTED BY THE AUTHORITY OF THE STATE OF ILLINOIS

#### INDEX OF SHEETS

SHEET NO.	DESCRIPTION		
3	TITLE SHEET	STANDARD NO.	DESCRIPTION
2	INDEX OF SHEETS, STATE STANDARDS, AND GENERAL NOTES	701006-05	OFF-ROAD OPERATION 2L, 2W, 15' TO 2' FROM PAVEMENT EDGE
3	SUMMARY OF QUANTITIES	701011-04	OFF-ROAD OPERATIONS 2L, 2W DAY ONLY
4	SCHEDULE OF QUANTITIES	701101-05	OFF-ROAD OPERATIONS, MULTILANE, 15' TO 2' FROM PAVEMENT EDGE
5 ~ 8	LOCATION MAPS	701301-04	LANE CLOSURE, 2L, 2W, SHORT TIME OPERATIONS
9	TYPICAL SECTIONS	701306-03	LANE CLOSURE 2L, 2W, SLOW MOVING OPERATIONS, DAY ONLY, FOR SPEEDS > 45 MPH
10	TRAFFIC CONTROL AND PROTECTION FOR SIDE ROADS, INTERSECTIONS, AND DRIVEWAYS (TC-10)	701426-09	LANE CLOSURE, MULTILANE, INTERMITTENT OR MOVING OPERATION, FOR SPEEDS 2 45 MPH
11	TRAFFIC CONTROL DETAILS FOR FREEWAY SHOULDER CLOSURES AND PARTIAL RAMP CLOSURES (TC-17)	701427-05	LANE CLOSURE, MULTILANE, INTERMITTENT OR MOVING OPERATION, FOR SPEEDS & 40 MPH
12	ARTERIAL ROAD AND INFORMATION SIGN (TC-22)	701901-06	TRAFFIC CONTROL DEVICES

LIST OF STATE STANDARDS

#### GENERAL NOTES

BEFORE STARTING ANY EXCAVATION, THE CONTRACTOR SHALL CALL "J.U.L.I.E." AT 1-800-892-0123 OR 811 FOR FIELD LOCATIONS OF BURIED ELECTRIC, TELEPHONE AND GAS FACILITIES. 48 HOURS NOTIFICATION IS REQUIRED.

THE CONTRACTOR SHALL COORDINATE CONSTRUCTION ACTIVITIES WITH UTILITY COMPANIES AND THE CITY OF JOLIET AND CREST HILL, THE VILLAGE OF CHANNAHON, ROMEOVILLE, MONEE, PEOTONE, PLAINFIELD, SHOREHOOD, ROCKDALE, MANHATTAN AND MANHATTAN TOWNSHIP

THE CONTRACTOR SHALL BE REQUIRED TO PROVIDE ACCESS TO ABUTTING PROPERTY AT ALL TIMES DURING THE CONSTRUCTION OF THIS PROJECT.

IT SHALL BE THE CONTRACTOR'S RESPONSIBILITY TO VERIFY ALL DIMENSIONS AND CONDITIONS EXISTING IN THE FIELD PRIOR TO CONSTRUCTION AND ORDERING OF MATERIALS.

THE CONTRACTOR SHALL CONTACT THE DISTRICT ONE TRAFFIC CONTROL SUPERVISOR AT (847) 705-4470. A MINIMUM OF 72 HOURS PRIOR TO THE INSTALLATION OF ANY TEMPORARY TRAFFIC CONTROL DEVICES

DO NOT SCALE PLANS FOR CONSTRUCTION DIMENSIONS

THE CONTRACTOR WILL NOT BE ALLOWED TO SET UP A YARD OR FIELD OFFICE ON STATE PROPERTY WITHOUT WRITTEN PERMISSION FROM THE DEPARTMENT

THESE PLANS HAVE BEEN PREPARED FROM NOTES RECEIVED FROM THE BUREAU OF MAINTENANCE

FILE NAME =	USER NAME = guilloumofp	DESIGNED ~	REVISED -
pwi\\ILBB4E8IDINTEG.ilitnot#.goviPWIDOT\Do	umanta\1007 Officas\0;strict 1\Projects\0148	<b>6®RMON</b> ata\Da≥ign\Dl486l6^≥ht~plandgn	REVISED -
	PLOT SCALE > 5000.0000 '/ in.	CHECKED -	REVISED -
Defeult.	PLOT DATE . 11/4/2816	DATE ~	REVISED -

STATI	E OI	F ILLINOIS
DEPARTMENT	OF	TRANSPORTATION

SCALE:

						VAR	SECTION	COUNTY	TOTAL SHEETS	SHEE NO.
NDEX 0	IF SHEETS,	STATE	STANUA	HDS &	GENERAL NOTES	YAR	2016-0361	WILL	12	2
			,					CONTRACT	NO. 6	52C89
	SHEET	0F	SHEETS	STA.	TO STA.		ILLINOIS FED. AL	D PROJECT		***********

				1021		***************************************	**************************************	***************************************	· · · · · · · · · · · · · · · · · · ·						,				
	SUMMARY OF QUANTITIES		**************************************	1740-1	C	ONSTRUCT	ION TYPE	CODE; 0014	1		SUMMA	ARY OF QUANTITIES	······································			(	ONSTRUCTION	ON TYPE C	ODE
CODE: NO	TYPE ITEM	UNIT	TOTAL QUANTITIES	100% STATE TOTAL URBAN			***************************************	ann marachannachantaint diskin tarkin ta	***************************************	CODE NO		ITEM	UNIT	TOTAL QUANTITIES	marum di mundi mindi maruminin Antonio Arrondo				
48102100	AGGREGATE WEDGE SHOULDER, TYPE B	TON	29546	29546				The second secon		and the state of t					A				
67000400	ENGINEER'S FIELD OFFICE. TYPE A	CAL MO	3	3															
		and the second s						derer Arabiner van der Greek v	***************************************							draini every every designative every		-	
67100100	MOBILIZATION	LSUM	4-4					***************************************	Artinianiste control of the control										
70100460	TRAFFIC CONTROL AND PROTECTION,	LSUM	1	1															
	STANDARD 701306			The second secon			Andrew Vertical and Andrew	A STATE OF THE STA		enterente de la constante de l			and the second s	<u> </u>					1
X7011015		LSUM	1																
	(EXPRESSWAY)		The second secon						Season of the se		<del></del>		merenne merenn						
X2020110	GRADING AND SHAPING SHOULDERS	UNIT	4203	4203					THE PROPERTY AND ADDRESS OF THE PROPERTY ADDRESS OF THE PROPERTY AND ADDRESS OF THE PROPERTY A										
			New Security of Security Secur					The state of the s	union manipularity of the state				in the same of the						
				-									And the second s						
				***************************************						Andrew Programme Control of the Cont				***************************************			in the state of th		
																A PART OF THE PART			
					<b></b>														
									Per a de la constitución de la c										
													And a season of the season of						
								and the state of t	THE PROPERTY OF THE PROPERTY O				manufactura de proceso de conse						
											· · · · · · · · · · · · · · · · · · ·		**************************************						
													***************************************						
FILE NAME :  pri/VLOB4EBIDINTEGI	Illind 2 por PHIOOT Documents 100" Offices District NProjects D406/5/CAD0 at Design D406 PLOT SCALE > 5000,0000 * / In.	DESIGNED		REVISED REVISED REVISED REVISED				S DEPARTM	TATE OF ENT OF T	ILLINOIS RANSPORTA	TION		JMMARY OF QUANT		O STA.	VAR VAR FED.		1950	COUNTY SHEETS NO. WILL 12 3 CONTRACT NO. 62C89 PROJECT

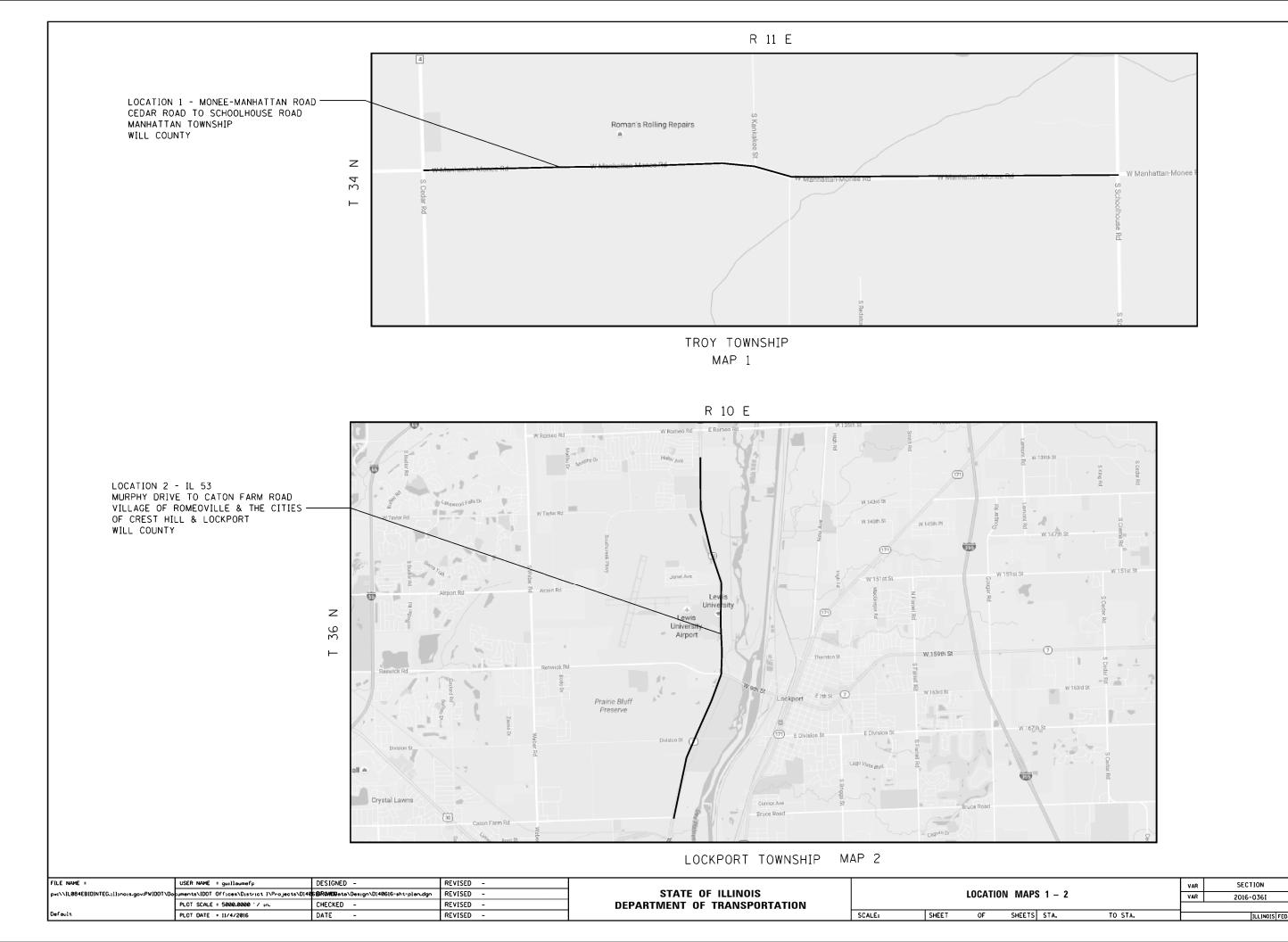
		Shoulder	Shoulder	
Location	Length	Width	Miles	Remarks
1) Monee-Manhattan Rd – Cedar Rd to Schoolhouse Rd	2.1 Miles	Left & Right 12 ft	4.2 Miles	
2) Ill 53 – Murphy Dr to Caton Farm Rd	4.7 Miles	Left & Right - 6 ft	9.4 Miles	(gap the IL 7 intersection.)
3) Ill 50 – Governors Hwy to Kankakee/Will Co Line	9.4 Miles	Left & Right 5 ft	18.8 Miles	(gap Monee from Main to north of Wilson.)
4) Ill 126 – Kendall Co Line to Wallin Rd	1.9 Miles	Left & Right 4 ft	3.8 Miles	
5) US 52 – County Line Rd to River Rd	2.0 Miles	Left & Right 6 ft	4.0 Miles	
6) US 6 – Grundy/Will Co Line to West of DuPage River	1.0 Miles	Left & Right 3 ft	2.0 Miles	
7) US 6/III 7 – West of Terry Drive to I-55	3.4 Miles	Left & Right 4 ft	6.8 Miles	Use US 6.
	N - 3.8 Miles	N - L & R 8 ft	N - 7.6 Miles	Gan Manhattan from North of S. Foyugod to South of 2nd
8) US 52 – Laraway Rd to US 45	C - 4.8 Miles	C - L & R 3 ft	C - 9.6 Miles	Gap Manhattan from North of S. Foxwood to South of 2nd
	S - 3.4 Miles	S - L & R 3 ft	S - 6.8 Miles	St; also gap in Wilton Center 0.7 M curb & gutter
9) I-80 @ Briggs St SW Ramp	0.3 Miles	Right & Left - 3 ft	0.6 Miles	
10) I-80 @ Briggs St SE Ramp	0.3 Miles	Right & Left - 3 ft	0.6 Miles	
11) I-80 @ Briggs St to NW Ramp	0.3 Miles	Right only - 3 ft	0.3 Miles	
12) I-80 @ III 7 SW Ramp	0.3 Miles	Right only - 2 ft	0.3 Miles	South to West Ramp
13) I-80 @ Ill 7 SE Ramp	0.2 Miles	Right only - 2ft	0.2 Miles	South to East Ramp
14) EB I-80 to III 7 NB	0.2 Miles	Right only - 2ft	0.2 Miles	EB I-80 to NB IL 7
15) WB I-80 to III 7 NB	0.3 Miles	Right only - 2 ft	0.3 Miles	WB I-80 to NB IL 7
16) I-80 @ III 7 NW Ramp	0.1 Miles	Right only - 2 ft	0.1 Miles	North to West Ramp
17) WB I-80 to III 7 SB	0.2 Miles	Right only - 3 ft	0.2 Miles	WB I-80 to SB IL 7
18) I-80 @ I-55 SE Ramp	0.2 Miles	Right only - 6 ft	0.2 Miles	SB 55 to 80 EB
19) WB I-80 to I-55 SB	0.2 Miles	Right only - 6 ft	0.2 Miles	WB 80 to 55 SB
20) WB I-80 to I-55 NB	0.5 Miles	Right only - 4 ft	0.5 Miles	WB 80 to 55 NB
21) EB I-80 to I-55 NB	0.5 Miles	Right only - 6 ft	0.5 Miles	EB 80 to 55 NB
22) I-80 @ I-55 NE Ramp	0.5 Miles	Right only - 4 ft	0.5 Miles	NB 55 to EB 80
23) I-80 @ I-55 NW Ramp	0.2 Miles	Right only - 6 ft	0.2 Miles	NB 55 to WB 80
24) EB I-80 to I-55 SB	0.3 Miles	Right only - 4 ft	0.3 Miles	EB 80 to 55 SB
25) I-80 @ I-55 SW Ramp	0.2 Miles	Right only - 4 ft	0.2 Miles	SB 55 to 80 WB
Total			78.4 Miles	

FILE NAME =	USER NAME = guillaumefp	DESIGNED -	REVISED -
pw:\\ILØ84EBIDINTEG.:ll:no:s.gov:PWIDOT\Do	cuments\IDOT Offices\District 1\Projects\D140	61 <b>6R0AND</b> ata\Design\D140616-sht-plan.dgn	REVISED -
	PLOT SCALE = 5000.0000 '/ in.	CHECKED -	REVISED -
Default	PLOT DATE = 11/7/2016	DATE -	REVISED -

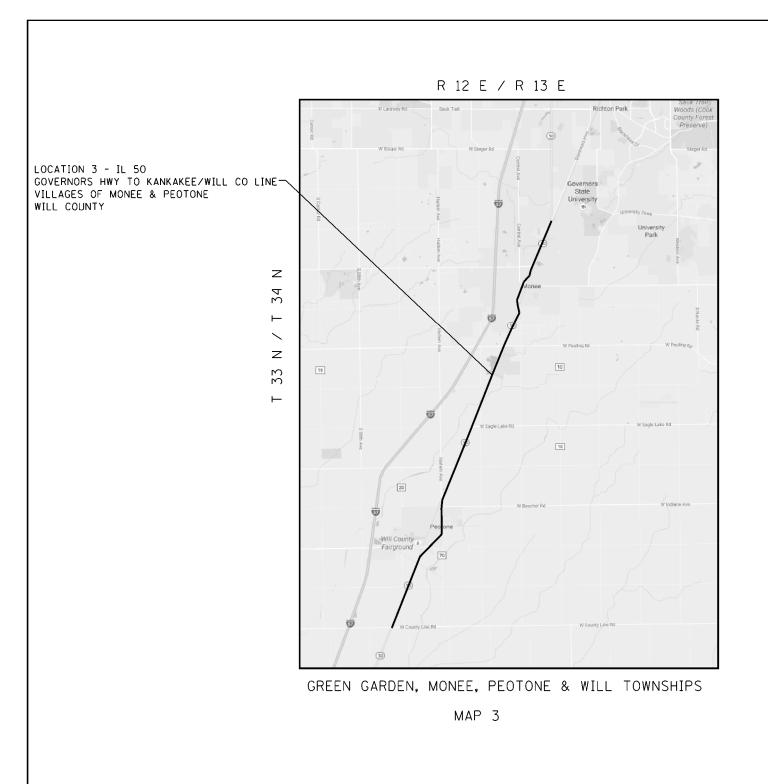
STATE OF	ILLINOIS
DEPARTMENT OF	TRANSPORTATION

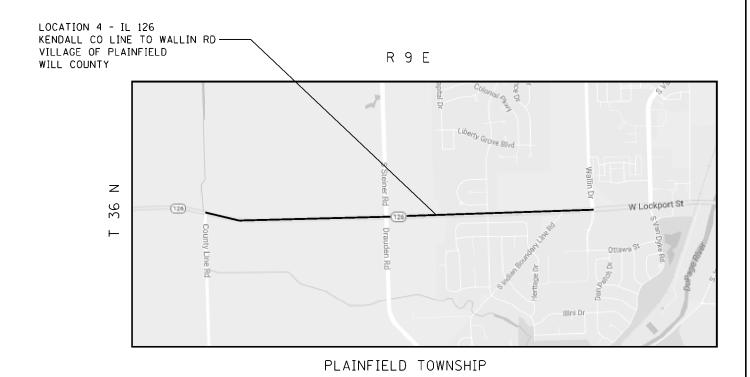
SCALE:

						VAR	SECTION	COUNTY	TOTAL SHEETS	SHEET NO.
		SCHEDUL	E OF QUA	ANTITIES		VAR	2016-0361	WILL	12	4
								CONTRACT	NO. 6	2C89
SHEET OF SHEETS STA.			STA.	TO STA.		ILLINOIS FED. A	ID PROJECT			

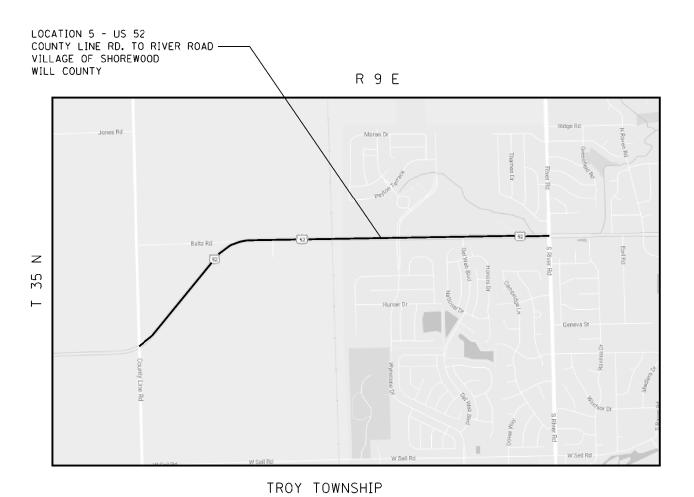


COUNTY | TOTAL SHEET NO. | NILL | 12 | 5 | | CONTRACT NO. | 62C89





MAP 4

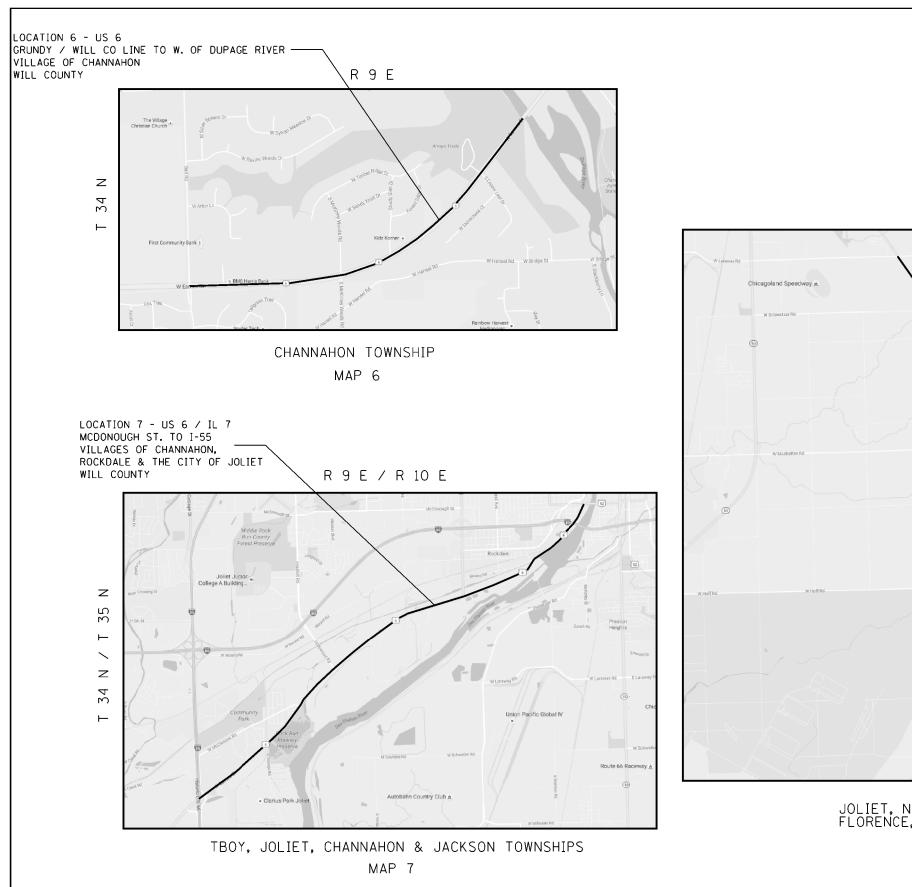


MAP 5

COUNTY TOTAL SHEET NO.

WILL 12 6

CONTRACT NO. 62C89 FILE NAME = USER NAME = guillaumefp DESIGNED -REVISED -SECTION STATE OF ILLINOIS LOCATION MAPS 3 - 5 ments\[DDT\_Offices\District\_1\Projects\D1406[BROADDota\Design\D1406[6-sht-plan.dgn pw:\\[L084EB[O]NTEG.:111:no: REVISED -2016-0361 VAR **DEPARTMENT OF TRANSPORTATION** PLOT SCALE = 5000.0000 '/ in-CHECKED -REVISED -PLOT DATE = 11/4/2016 DATE -REVISED -SCALE: SHEET OF SHEETS STA. TO STA.



JOLIET, NEW LENOX, FRANKFORT, JACKSON, MANHATTAN, GREEN GARDEN, FLORENCE, WILTON & PEOTONE TOWNSHIPS

MAP 8

R 10 E / R 11 E / R 12 E

LOCATION 8 - US 52 \_LARAWAY RD. TO US 45 VILLAGE OF MANHATTAN

35 N

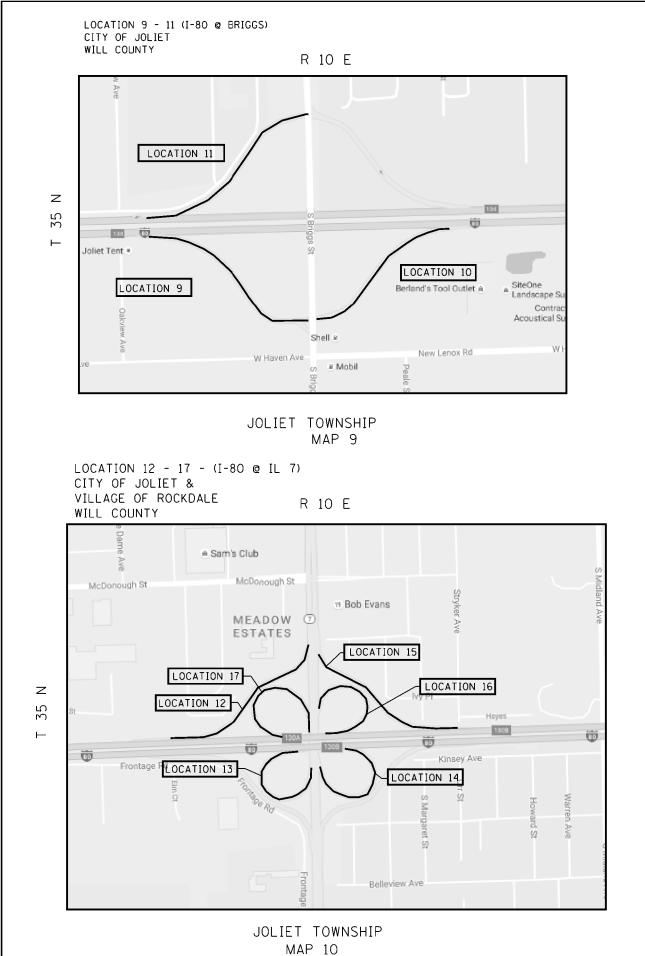
Z

34

33 N

WILL COUNTY

COUNTY TOTAL SHEET NO.
WILL 12 7
CONTRACT NO. 62C89 FILE NAME : USER NAME = guillaumefp DESIGNED -REVISED -SECTION STATE OF ILLINOIS LOCATION MAPS 6 - 8 ments\IDOT Offices\District I\Projects\Di406IBROADData\Design\Di406I6-sht-plan.dgn DW:\\[LØ84EB[D]NTEG.:1]):00 REVISED -VAR 2016-0361 PLOT SCALE = 5000.0000 '/ in-CHECKED -REVISED -**DEPARTMENT OF TRANSPORTATION** PLOT DATE = 11/4/2016 DATE REVISED -SCALE: SHEET OF SHEETS STA. TO STA.



DESIGNED -

CHECKED -

DATE -

ments\IDOT Offices\District I\Projects\DI40616R04000ata\Design\DI40616-sht-plan.dgn

REVISED -

REVISED -

REVISED -

REVISED -

USER NAME = guillaumefp

PLOT DATE = 11/4/2016

PLOT SCALE = 5000.0000 ' / in.

FILE NAME :

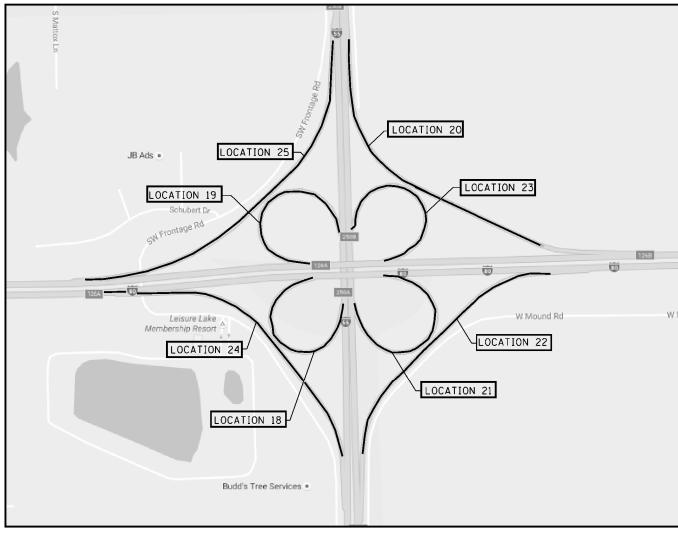
pw:\\IL084EBIDINTEG.:111no:

LOCATION 18 - 25 - (I-80 @ I-55) CITY OF JOLIET & VILLAGE OF CHANNAHON WILL COUNTY

Z

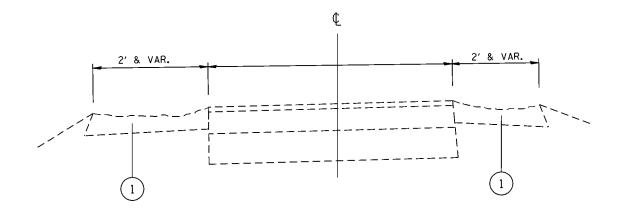
35

R 9 E

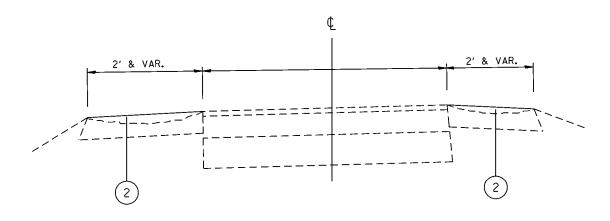


TBOY TOWNSHIP
MAP 11

						VAR	SECTION	COUNTY		NO.	
		LOCATIO	N MAPS 9 -	11		VAR	2016-0361	WILL	12	8	
								CONTRACT	T NO. 6	52C89	
SCALE:	SHEET	OF	SHEETS STA.	T0	STA.		ILLINOIS FED. A	D PROJECT			
	SCALE:	SCALE: SHEET					LOCATION MAPS 9 - 11	LOCATION MAPS 9 - 11  VAR 2016-0361	LOCATION MAPS 9 - 11  VAR SECTION COUNTY  VAR 2016-0361 WILL  CONTRACT	LOCATION MAPS 9 - 11    VAR   SECTION   COUNTY   SHEETS     VAR   2016-0361   WILL   12     CONTRACT NO. (6)	LOCATION MAPS 9 - 11    VAR   SECTION   COUNTY   SHEETS   NO.     VAR   2016-0361   WILL   12   8     CONTRACT NO. 62C89



EXISTING TYPICAL SECTION FOR VARIOUS LOCATIONS (SEE SHEET 4)

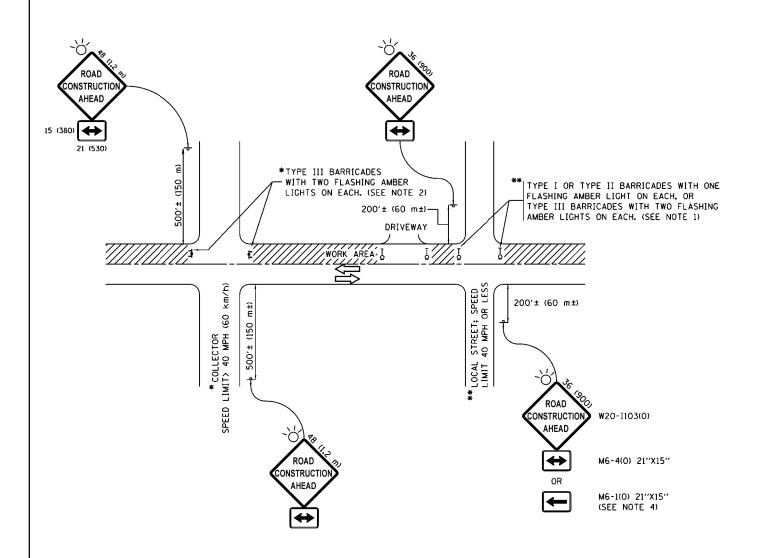


PROPOSED TYPICAL SECTION FOR VARIOUS LOCATIONS (SEE SHEET 4)

#### LEGEND

- 1 EXISTING AGGREGATE SHOULDER
- 2) PROPOSED AGGREGATE WEDGE SHOULDER, 21/2" ±

FILE NAME =	USER NAME = guilloumefp	DESIGNED -	REVISED -								VAR	SECTION	COUNTY	TOT.
pwi\\[L084EB[0]NTEG.1]]1no1s.gov:PWI00T\0o	cuments\IDOT Offices\District 1\Projects\D140	SIGRIGATOSata\Design\D140616-sht-plan.dgn	REVISED -	STATE OF ILLINOIS			TYPIC	AL SECTI	ONS		VAR	2016-036I	WILL	12
	PLOT SCALE = 5000.0000 ' / in.	CHECKED -	REVISED -	DEPARTMENT OF TRANSPORTATION								2010 0001	CONTRACT	T NO
Default	PLOT DATE = 11/4/2016	DATE -	REVISED -		SCALE:	SHEET	OF	SHEETS	STA.	TO STA.		ILLINOIS FED. A		



#### NOTES:

- SIDE ROAD WITH A SPEED LIMIT OF 40 MPH (60 km/h) OR LESS AS SHOWN ON THE DRAWING AND AS DIRECTED BY THE ENGINEER;
  - ONE "ROAD CONSTRUCTION AHEAD" SIGN 36 x 36 (900x900) WITH A FLASHER MOUNTED ON IT APPROXIMATELY 200" (60 m) IN ADVANCE OF THE MAIN ROUTE.
  - b) THE CLOSED PORTION OF THE MAIN ROUTE SHALL BE PROTECTED BY BLOCKING WITH TYPE I, TYPE II OR TYPE III BARRICADES, 1/3 OF THE CROSS SECTION OF THE CLOSED PORTION.
- 2. SIDE ROAD WITH A SPEED LIMIT GREATER THAN 40 MPH (60 km/h) AS SHOWN ON THE DRAWING AND AS DIRECTED BY THE ENGINEER:
  - O) ONE "ROAD CONSTRUCTION AHEAD" SIGN 48 x 48 (1.2 m x 1.2 m) WITH A FLASHER MOUNTED ON IT APPROXIMATELY 500" (150 m) IN ADVANCE OF THE MAIN ROUTE.
  - b) THE CLOSED PORTION OF THE MAIN ROUTE SHALL BE PROTECTED BY BLOCKING WITH TYPE III BARRICADES, 1/2 OF THE CROSS SECTION OF THE CLOSED PORTION.
- 3. CONES MAY BE SUBSTITUTED FOR BARRICADES OR DRUMS AT HALF THE SPACING DURING DAY OPERATIONS. CONES SHALL BE A MINIMUM OF 28 (710)
- 4. WHEN THE SIDE ROAD LIES BETWEEN THE BEGINNING OF THE MAINLINE SIGNING AND THE WORK ZONE, A SINGLE HEADED ARROW (M6-1) SHALL BE USED IN LIEU OF THE DOUBLE HEADED ARROW (M6-4).

SCALE: NONE

- 5. WHEN WORK IS BEING PERFORMED ON A SIDE ROAD OR DRIVEWAY, FOLLOW THE APPLICABLE STANDARD(S). THE DIRECTIONAL ARROW (MG-1 OR MG-4) SHALL BE COVERED OR REMOVED WHEN NO LONGER CONSISTENT WITH THE TRAFFIC CONTROL SET-UP.
- 6. ADVANCE WARNING SIGNS ARE TO BE OMITTED ON DRIVEWAYS UNLESS OTHERWISE SPECIFIED IN THE PLANS OR BY THE ENGINEER.
- THE TRAFFIC CONTROL AND PROTECTION FOR SIDE ROADS, INTERSECTIONS, AND DRIVEWAYS SHALL BE INCLUDED IN THE COST OF SPECIFIED TRAFFIC CONTROL STANDARDS OR ITEMS.

All dimensions are in inches (millimeters) unless otherwise shown.

FILE NAME :	USER NAME = guillaumefp	DESIGNED - L.H.A.	REVISED	- A, HOUSEH 10-15-96
pwt\\[L984EBI0INTEG.1]]1no1s.gov:PWI00T\0o	cuments\IDOT Offices\District 1\Projects\D140	61 <b>GRØMDR</b> ete\Design\Diststd.dgn	REVISED	-T, RAMMACHER 01-06-00
	PLOT SCALE = 100.0000 ' / 104	CHECKED -	REVISED	- A. SCHUETZE 07-01-13
Default	PLOT DATE = 11/4/2016	DATE - 06-89	REVISED	- A. SCHUETZE 09-15-16

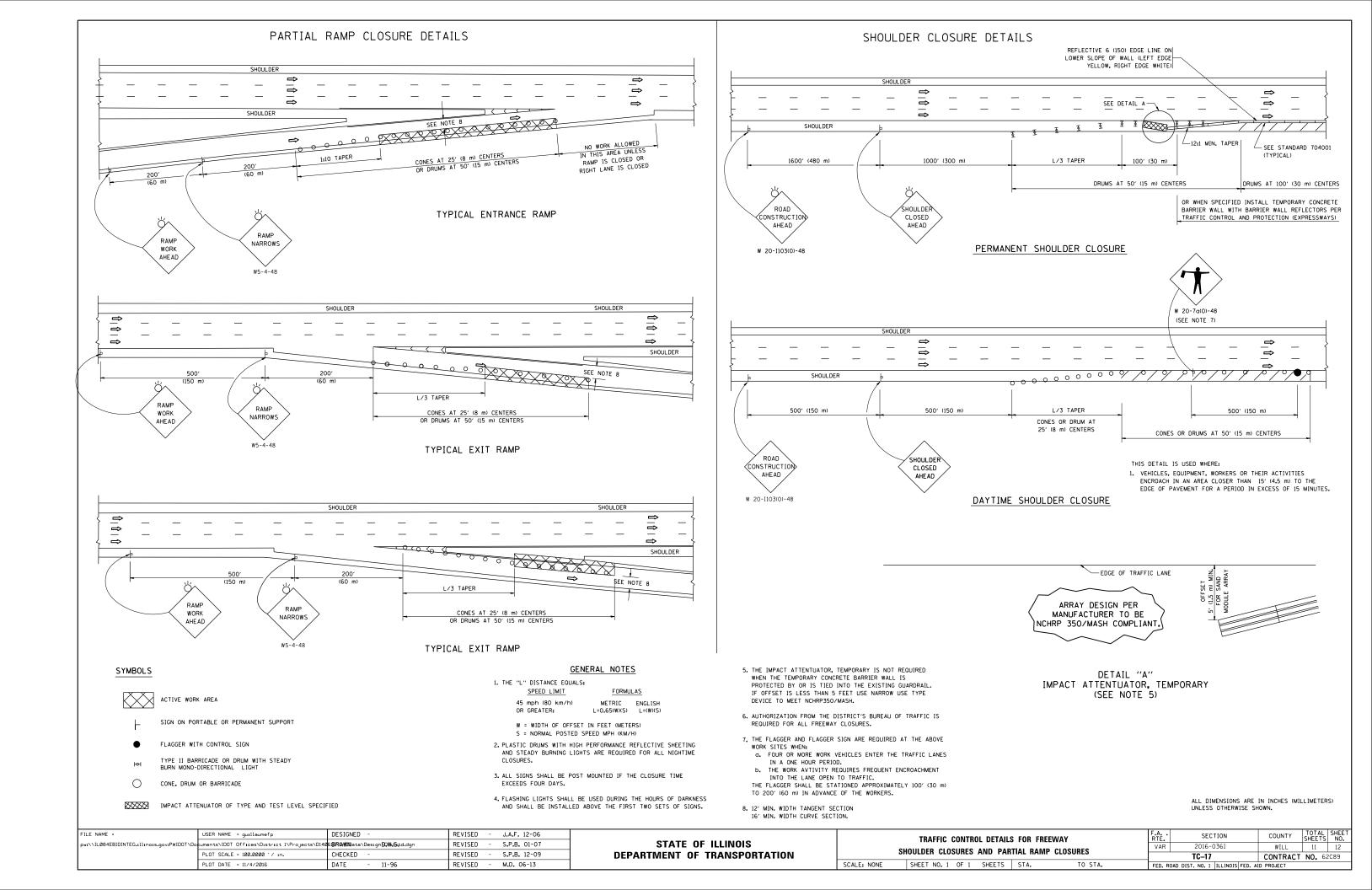
STATE OF ILLINOIS						
DEPARTMENT	0F	TRANSPORTATION				

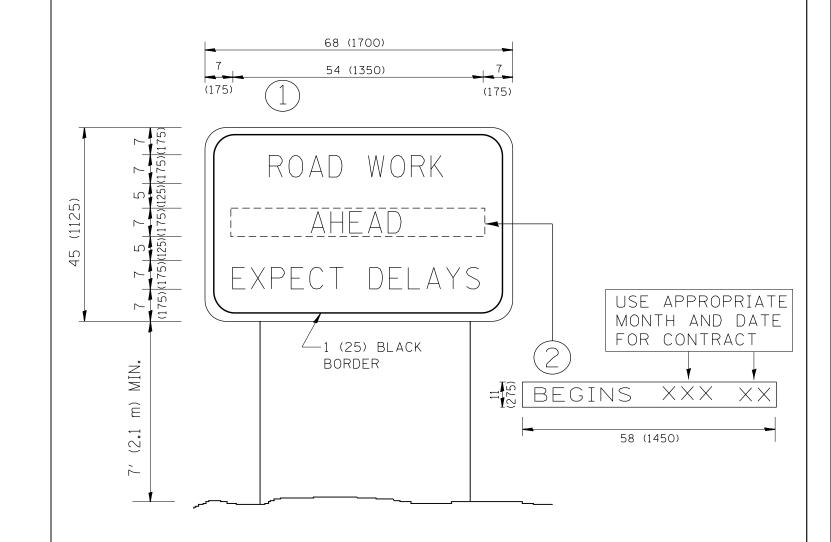
TRAFFIC CONTROL AND PROTECTION FOR SIDE ROADS, INTERSECTIONS, AND DRIVEWAYS					F.A. RTE.	SECTION	
					VAR	2016-0361	
SIDE NUADS, INTERSECTIONS, AND DRIVEWAYS			TC-10				
	SHEET 1	OF 1	SHEETS	STA.	TO STA.		ILLINOIS

F.A. SECTION COUNTY TOTAL SHEETS NO.

VAR 2016-0361 WILL 10 12

TC-10 CONTRACT NO. 62C89





## NOTES:

- 1. USE BLACK LETTERING ON ORANGE BACKGROUND.
- 2. ERECT SIGNS IN ADVANCE OF THE LOCATION FOR THE "ROAD CONSTRUCTION AHEAD" SIGN AT LOCATIONS AS DIRECTED BY THE ENGINEER.
- 3. ERECT SIGN (1) WITH INSTALLED PANEL (2) ONE WEEK PRIOR TO THE START OF CONSTRUCTION.
- 4. REMOVE PANEL (2) SOON AFTER THE START OF CONSTRUCTION.
- 5. SEE SPECIAL PROVISION FOR "TEMPORARY INFORMATION SIGNING" FOR ADDITIONAL INFORMATION.
- 6. ONE SIGN ASSEMBLY EQUALS 25.70 SQ. FT. (2.3 SQ. M.)
- 7. SHALL BE PAID FOR AS TEMPORARY INFORMATION SIGNING.

ALL DIMENSIONS ARE IN INCHES (MILLIMETERS) UNLESS OTHERWISE SHOWN.

Γ	FILE NAME =	USER NAME = guillaumefp	DESIGNED -	REVISED - R. MIRS 09-15-97	·	ARTERIAL ROAD		F.A	SECTION	COUNTY	TOTAL SHEE	П	
	ow:\\ILØ84EBIDINTEG.:ll:no:s.gov:PWIDOT\Do	cuments\IDOT Offices\District 1\Projects\D140	· · · · · · · · · · · · · · · · · · ·	REVISED - R. MIRS 12-11-97	STATE OF ILLINOIS				VAR	2016-0361	WILL	12 12	_
		PLOT SCALE = 100.0000 '/ in.	CHECKED -	REVISED -T. RAMMACHER 02-02-99	DEPARTMENT OF TRANSPORTATION	INFORMATION SIGN			TC-22	CONTRACT	NO. 62C89	П	
- 1		PLOT DATE = 11/4/2016	DATE -	REVISED - C. JUCIUS 01-31-07		SCALE: NONE SHEET NO. 1 OF 1 SHEETS STA. TO STA.		FED. ROAD DIST. NO. 1 ILLINOIS FED. A		. AID PROJECT			