01-20-2017 LETTING ITEM 092

INDEX OF SHEETS

- 1 COVER SHEET
- 2 GENERAL NOTES
- SUMMARY OF QUANTITIES
- 4-7 SCHEDULES

8-23 DETAILS

PROPOSED HIGHWAY PLANS

STATE OF ILLINOIS

DEPARTMENT OF TRANSPORTATION

FAI 57 (I-57) 2017-1 TREE REMOVAL EAB CONT

TREE REMOVAL FORD, IROQUOIS AND KANKAKEE COUNTIES


HIGHWAY STANDARDS

000001-06 STANDARD SYMBOLS, ABBREVIATIONS AND PATTERNS DECIMAL OF AN INCH AND OF A FOOT 001006 OFF-ROAD OPERATIONS, MULTILANE, 15' (4.5 m) TO 24" (600 mm) FROM 701101-05 PAVEMENT EDGE 701106-02 OFF-ROAD OPERATIONS, MULTILANE, MORE THAN 15' (4.5 m) AWAY 701301-04 LANE CLOSURE, 2L, 2W, SHORT TIME OPERATIONS PARTIAL EXIT RAMP CLOSURE FREEWAY/EXPRESSWAY 701456-04

701901-06 TRAFFIC CONTROL DEVICES

)

)

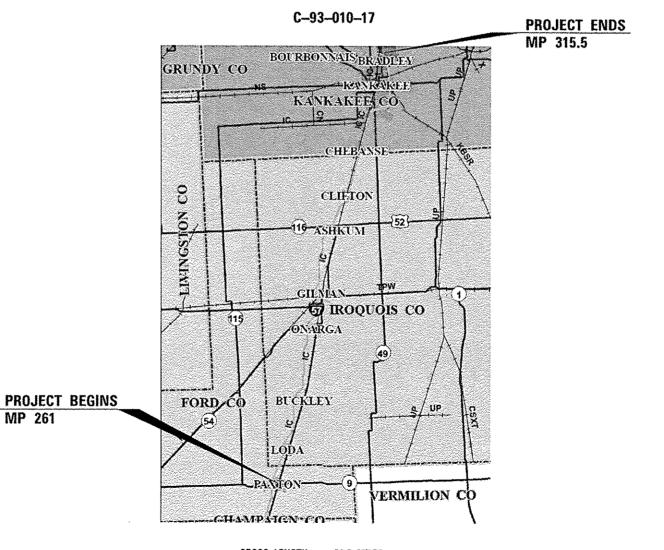


FULL SIZE PLANS HAVE BEEN PREPARED USING STANDARD ENGINEERING SCALES. REDUCED SIZED PLANS WILL NOT CONFORM TO STANDARD SCALES, IN MAKING MEASUREMENTS ON REDUCED PLANS, THE ABOVE SCALES MAY BE USED.

MP 261

JOINT UTILITY LOCATION INFORMATION FOR EXCAVATION 1-800-892-0123

PROJECT ENGINEER: DAVE ALEXANDER, PE **UNIT CHIEF: DARCY CARPENTER** DISTRICT 3 NO. (815) 434-6131 CONTRACT NO. 66F84

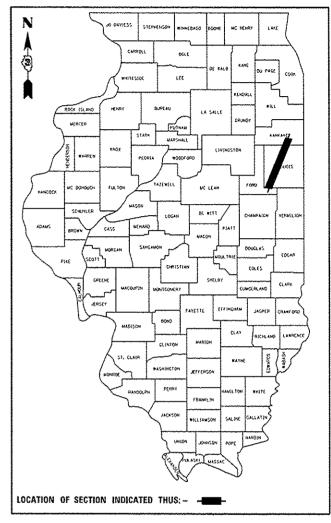


GROSS LENGTH = 54.5 MILES

57 23 1 ILLINOIS CONTRACT NO. 66F84

• 2017-1 TREE REMOVAL EAB CONTROL
•• FORD, IROQUOIS & KANKAKEE

D-93-016-17



FUNCTIONAL CLASSIFICATION - INTERSTATE 2015 ADT = 16,700 P.V. = 63.6% S.U. = 4.6%M.U. = 31.8%

STATE OF ILLINOIS DEPARTMENT OF TRANSPORTATION
SUBMITTED October 21 20 16 Therin Mardal P. G.
REGIONAL ENGINEER
De 7 2016
ENGINEER OF DESIGN AND ENVIRONMENT
Deef 9 20 le 10
DIRECTOR OF PROGRAM DEVELOPMENT

PRINTED BY THE AUTHORITY OF THE STATE OF ILLINOIS

GENERAL NOTES

FOR STABILIZATION, ALL TYPE III BARRICADES WILL REQUIRE A MINIMUM OF FOUR SAND BAGS PER BARRICADE.

SEEDING WILL NOT BE PERMITTED AT ANY TIME WHEN THE GROUND IS FROZEN, WET, OR IN AN UNTILLABLE CONDITION. LOCATIONS TO BE SEEDED WILL BE DETERMINED BY THE ENGINEER.

ONLY THOSE TREES DESIGNATED BY THE ENGINEER OR LISTED IN THE TREE REMOVAL SCHEDULE SHALL BE REMOVED. THE CONTRACTOR SHALL PROTECT ALL REMAINING TREES AND SHRUBS FROM DAMAGE DUE TO HIS OPERATIONS.

THE FINISHED EARTHWORK SHALL HAVE A VEGETATION SUSTAINING SOIL COVERING THE TOP FOUR INCHES (100 MILLIMETERS) IN AREAS TO BE SEEDED OR SODDED. THE VEGETATION SUSTAINING SOIL REQUIRED WILL NOT BE PAID FOR SEPARATELY BUT WILL BE INCLUDED IN THE COST OF THE TREE REMOVAL PAY ITEMS.

ALL EXCAVATED MATERIAL, WHICH INCLUDES DIGGING OR GRADING OF ANY SOIL OR FILL MATERIAL, WITH THE EXCEPTION OF AGGREGATE FILLS, MUST BE INCORPORATED WITHIN THE IDOT RIGHT OF WAY DUE TO ENVIRONMENTAL DOCUMENTATION REQUIREMENTS.

ANY REFERENCE TO A STANDARD IN THESE PLANS SHALL BE INTERPRETED TO MEAN THE EDITION AS INDICATED BY THE SUBNUMBER SHOWN IN THE LIST OF STANDARDS OR THE COPY INCLUDED IN THESE PLANS.

THE CONTRACTOR'S ATTENTION IS DIRECTED TO THE PRESENCE OF DEPARTMENT-OWNED UNDERGROUND UTILITIES WITHIN THE LIMITS OF THE PROPOSED IMPROVEMENT. THE CONTRACTOR SHALL REDUEST THE ILLINOIS DEPARTMENT OF TRANSPORTATION, BUREAU OF OPERATIONS IN OTTAWA (815-434-8505 or 815-434-8506) TO LOCATE THE UNDERGROUND FACILITIES, PROVIDING A MINIMUM OF 72 HOURS NOTICE. THE DEPARTMENT IS NOT A MEMBER OF THE JOINT UTILITY LOCATING INFORMATION FOR EXCAVATORS (JULIE) SYSTEM.

ALL DAMAGE TO DEPARTMENT OWNED UNDERGROUND FACILITIES, CAUSED BY THE CONTRACTOR SHALL BE REPAIRED TO THE SATISFACTION OF THE DEPARTMENT AT THE CONTRACTOR'S EXPENSE. THIS SHALL INCLUDE ALL TEMPORARY REPAIRS REQUIRED TO KEEP THE FACILITY OPERATIONAL WHILE MATERIAL IS BEING OBTAINED TO MAKE PERMANENT REPAIRS.

ANY OUESTIONS ABOUT THIS CONTRACT SHALL BE DIRECTED TO TO THE LANDSCAPE ARCHITECT. KATHY CINDRICH AT 815-434-8445

THE CONTRACTOR SHALL CONTACT JULIE AT LEAST 48 HOURS PRIOR TO EXCAVATION TO DETERMINE WHICH UTILITIES ARE IN THE AREA.

STATE OF ILLINOIS
DEPARTMENT OF TRANSPORTATION
DISTRICT THREE
AS BUILT INFORMATION

STATE OF ILLINOIS
DEPARTMENT OF TRANSPORTATION
DISTRICT THREE

	SUPERVISING CONSTRUCTION FIELD ENGINEER	PREPARED BY: DISTRICT STUDIES & PLANS ENGINEER
START & END DATES	RESIDENT ENGINEER / TECHNICIAN	DATE: October 21, 2016
OF CONSTRUCTION:		EXAMINED BY: Harbert Augus
INSPECTORS:		DISTRICT CONSTRUCTION ENGINEER Warne J. Philips and
		DISTRICT MATERIALS ENGINEER
		OF TRICT OPERATIONS ENGINEER

* 2017-1 TREE REMOVAL EAB CONTROL ** FORD, IROQUOIS & KANKAKEE

FILE	E NAME :	USER NAME : carpenterd;	DESIGNED	REVISED -			F.A.I. SECTION	COUNTY TOT	TAL SH	EE1
pw:\	\\[L084E8IDINTEG.:Hinois.gov;PWI001\0a	umanss/1001 Offices/District 3/Projects/036	FDRAWADete\0366F84-eht-cover.dgn	REVISEO -	STATE OF ILLINOIS	GENERAL NOTES	57	2	23	2
		PLOT SCALE x 100,0000 1/10,	CHECKED -	REVISED -	DEPARTMENT OF TRANSPORTATION			CONTRACT NO	O. 66F	84
Der	oult	PLOT DATE : 18/21/2016	DATE	REVISED		SCALE: SHEET OF SHEETS STA TO STA	ILLINOIS FEO. A	ID PROJECT		

8100 & \$ 100°

				CONST	RUCTION C	ODE
	**************************************		100% STATE	FORD		KANKAKEE
CODE		A SECTION AND A SECTION ASSESSMENT ASSESSMEN	TOTAL	ROADWAY 0031	ROADWAY 0031	ROADWAY 0031
NO.	ITEM	UNIT	QUANTITY	RURAL	RURAL	RURAL
			And the state of t			
20100110	TREE REMOVAL (6 TO 15 UNITS DIAMETER)	UNIT	1911	128	1472	311
20100210	TREE REMOVAL (OVER 15 UNITS DIAMETER)	UNIT	956	18	656	282
20100500	TREE REMOVAL, ACRES	ACRE	27.4	0.4	26.5	0.5
67100100	MOBILIZATION	LSUM	1	0.15	0.6	0, 25
70100350	TRAFFIC CONTROL AND PROTECTION, STANDARD 701101	EACH	9		7	2
70100825	TRAFFIC CONTROL AND PROTECTION, STANDARD 701456	LSUM	1	0. 15	0.6	0, 25
X2010310	TREE REMOVAL (SPECIAL)	UNIT	286	38	239	9

• 2017-1 TREE REMOVAL EAB CONTROL
•- FORD, IROQUOIS & KANKAKEE

FILE NAME =	USER NAME & corporterd;	DESIGNED -	REVISED -			F.A.I.	SECTION	COUNTY TOTAL	SHEET
p=i\\iL@84EBIDINTEG.:llino:s.gov:PWIQQT\Do	SCOrespectant 3/Projects/036	FBRXXXXIOoto\9366F84-sht-details.dgn	REVISED -	STATE OF ILLINOIS	LOCATION DETAILS	67 67		3 37	100-
	PLOT SCALE * 188.8888 ' / 1/2.	CHECKED -	REVISED -	DEPARTMENT OF TRANSPORTATION		1-3,		CONTRACT NO. 6	56584
Gefault	PLOT DATE = 12/21/2016	DATE -	REVISED -		SCALE: SHEET OF SHEETS STA TO STA	1	ILLINOIS F	EO. AID PROJECT	20, 0,

	IL	17 INTERCHAN	IGE - KANKAKEE COL	JNTY	
		TREE	TREE REMOVAL	TREE REMOVAL	TREE REMOVAL
	NUMBER	REMOVAL	DIAMETER	DIAMETER	
	OF TREES	SPECIAL	6-15	OVER 15	
LOCATION	AND SIZE	UNIT	UNIT	UNIT	ACRES
NW INFIELD	1 TREE		6		
NW INFIELD	1 IREE		6		
SE INFIELD	5 TREES (6-6-6-6)		30		
SE INFIELD	5 TREES (10-10-10-10)		50		
SE GORE AREA	1 TREE		12		
	1 TREE		12		
OUTER OFF RAMP	1 TREE			16	
ROW LINE SB 57 @ IL 17					0.5
		0	110	16	0.5

	US 52 INTER	RCHANGE - KAN	KAKEE COUNTY	
		TREE	TREE REMOVAL	TREE REMOVAL
	NUMBER	REMOVAL	DIAMETER	DIAMETER
	OF TREES	SPECIAL	6-15	OVER 15
LOCATION				
LOCATION	AND SIZE	UNIT	UNIT	UNIT
SE INFIELD	1 TREE		12	
SE INFIELD	1 TREE		12	
SE OUTER RAMP	1 TREE		12	
SE OUTER RAMP	1 TREE		12	22
SE OBTER RAW	1 TIVLE			22
SE GORE AREA	1 TREE		9	
SE GORE AREA	2 TREES (6-6)		12	
SE GORE AREA	1 TREE		10	
SE GORE AREA	1 TREE		6	
SE GORE AREA	3 TREES (6-5-4)	9	6	
SE GORE AREA	1 TREE		8	
SE GORE AREA	2 TREES (6-6)		12	
NW INFIELD	1 TREE			22
NW INFIELD	1 TREE			22
NW INFIELD	1 TREE			30
NW INFIELD	1 TREE			26
NW INFIELD NW INFIELD	1 TREE 1 TREE			26
NW INFIELD	1 TREE			21 20
NW INFIELD	1 TREE			20
NW INFIELD	2 TREES (6-10)		16	21
NW INFIELD	4 TREES (6-6-6-6)		24	
NW INFIELD	1 TREE		12	
WW TWITEED	TINEE		12	
NW OUTER RAMP	1 TREE		14	
NW OUTER RAMP	1 TREE			16
NW OUTER RAMP	1 TREE			20
NW OUTER RAMP	2 TREES (6-6)		12	
NW OUTER RAMP	4 TREES (6-6-6-6)		24	
NW OUTER RAMP	1 TREE			20
		9	201	266

	CHEBANSE INTERCHANGE - IROQUOIS COUNTY								
		TREE	TREE REMOVAL	TREE REMOVAL					
	NUMBER	REMOVAL	DIAMETER	DIAMETER					
	OF TREES	SPECIAL	6-15	OVER 15					
LOCATION	AND SIZE	UNIT	UNIT	UNIT					
NW QUADRANT	2 TREE (6-12)		18						
NW QUADRANT	1 TREE			17					
NW QUADRANT	2 TREES (5-3)	8							
NW QUADRANT	1 TREE			18					
NW RAMP	4 TREES (6-7-5-4)	9	13						
NW RAMP	3 TREES (10-10-10)		30						
NW RAMP	2 TREES (10-10)		20						
NE QUADRANT	1 TREE			19					
NE QUADRANT	7 TREES(5-5-5-5-5-5)	35							
NE RAMP	1 TREE			17					
SE QUADRANT	1 TREE		13						
SE QUADRANT	1 TREE		15						
SE QUADRANT	SE QUADRANT 1 TREE		12						
		52	121	71					

• 2017-1 TREE REMOVAL EAB CONTROL
•• FORD, IROQUOIS & KANKAKEE

FILE NAME =	USER NAME = carpenterdy	DESIGNED	REVISED -					F.A.I.	SECTION	COUNTY	TOTAL SHEET		
pw:\\IL084EBIDINTEG.:111:no1s.gov:PWIDOT\Do	cuments\IDOT Offices\District 3\Projects\D36	FBRXXXXXX	REVISED	STATE OF ILLINOIS			LOCATION I			57	•	••	23 4
	PLOT SCALE = 100.0000 ' / in.	CHECKED	REVISED	DEPARTMENT OF TRANSPORTATION								CONTRAC	T NO. 66F84
Default	PLOT DATE = 10/21/2016	DATE	REVISED		SCALE:	SHEET	OF SHEE	TS STA.	TO STA		ILLINOIS FE	D. AID PROJECT	

	CLIFTON	N INTERCHANGE	E - IROQUOIS COUNT	- Y	
		TREE	TREE REMOVAL	TREE REMOVAL	TREE REMOVAL
	NUMBER .				THEE HEMOVAL
	NUMBER	REMOVAL	DIAMETER	DIAMETER	
	OF TREES	SPECIAL	6-15	OVER 15	
LOCATION	AND SIZE	UNIT	UNIT	UNIT	ACRES
SW QUADRANT	4 TREES (6-6-6-6)		24		
SW QUADRANT	4 TREES (8-8-8-8)		32		
SW QUADRANT	1 TREE		6		
SW QUADRANT	2 TREES (4-6)	4	6		
SW QUADRANT	1 TREE		6		
SW QUADRANT	1 TREE		6		
SW QUADRANT	1 TREE		6		
SW QUADRANT	1 TREE	4			
SW QUADRANT	1 TREE		6		
SW QUADRANT	1 TREE		8		
SW QUADRANT	1 TREE		7		
SW QUADRANT	1 TREE	4			
SW QUADRANT	1 TREE		7		
SW QUADRANT	1 TREE	5			
SW QUADRANT	1 TREE		6		
SW QUADRANT	1 TREE		9		
SW QUADRANT	1 TREE		9		
SW QUADRANT	1 TREE		9		
SW QUADRANT	1 TREE		8		
SW QUADRANT SW QUADRANT	5 TREES (8-8-6-6) 1 TREE		36 6		
SW QUADRANT	1 TREE		6		
SW QUADRANT	1 TREE		6		
SW QUADRANT	1 TREE		7		
SW QUADRANT	1 TREE		6		
SW QUADRANT	1 TREE		7		
311 QUADITAIT	111122		'		
I-57 NB SOUTH OF EXIT	1 TREE			18	
I-57 NB SOUTH OF EXIT	1 TREE			16	
I-57 NB SOUTH OF EXIT	1 TREE			18	
I-57 NB SOUTH OF EXIT	ALONG FENCE ROW			-	0.4
1-57 SB NORTH OF EXIT	1 TREE		14		
1-57 SB NORTH OF EXIT	2 TREES (12-17)	·	12	17	
NE QUADRANT	LEAVE EVERGREENS AND SHRUBS				3.6
			_		
NE QUADRANT GORE AREA	6 TREES (6-6-6-6-6)		36		
NE QUADRANT GORE AREA	1 TREE		7		
NE QUADRANT GORE AREA	1 TREE		8		
NE QUADRANT GORE AREA	1 TREE		9		
NE QUADRANT GORE AREA	1 TREE		10		
NE QUADRANT GORE AREA	1 TREE		10		
NE QUADRANT GORE AREA	1 TREE		12		
		1.7	7.47	60	4
		17	347	69	4

	ONARGA INTER	CHANGE - II	ROQUOIS COUNTY		
		TREE	TREE REMOVAL	TREE REMOVAL	TREE REMOVAL
	NUMBER	REMOVAL	DIAMETER	DIAMETER	
	OF TREES	SPECIAL	6-15	OVER 15	
LOCATION	AND SIZE	UNIT	UNIT	UNIT	ACRES
NW INFIELD	REMOVE ALL DECIDUOUS TREES AND SAPLINGS				1.5
NE INFIELD		21			
NE INFIELD			13		
NE INFIELD				20	
NE INFIELD		20			
NE INFIELD			13		
NE OUTER RAMP				16	
SW INFIELD	REMOVE ALL DECIDUOUS TREES AND SAPLINGS (SEE DETIAIL)				1.5
SW OUTER RAMP	REMOVE ALL DECIDUOUS TREES AND SAPLINGS (SEE DETIAIL)				0.36
SW GORE AREA	REMOVE ALL DECIDUOUS TREES AND SAPLINGS (SEE DETIAIL)				0.6
SE INFIELD	REMOVE ALL DECIDUOUS TREES AND SAPLINGS				5.2
		41	26	36	9.2

• 2017-1 TREE REMOVAL EAB CONTROL
• FORD, IROQUOIS & KANKAKEE

FILE NAME =	USER NAME = carpenterdj	DESIGNED	REVISED			F.A.I.	SECTION	COUNTY	TOTAL SHEET SHEETS NO.
pw:\\ILØ84EBIDINTEG.:ll:no:s.gov:PWIDOT\Do	puments\IDOT Offices\District 3\Projects\D36	6F BRXXWN Data\8366F8 <u>4-sht-details</u> .dgn	REVISED	STATE OF ILLINOIS	LOCATION DETAILS	57	•	•••	23 5
	PLOT SCALE = 100.0000 '/ in.	CHECKED	REVISED	DEPARTMENT OF TRANSPORTATION				CONTRAC	
Default	PLOT DATE = 10/21/2016	DATE	REVISED		SCALE: SHEET OF SHEETS STA TO STA		ILLINOIS F	ED. AID PROJECT	

		TREE REMOVAL	TREE REMOVAL	TREE REMOVAL
	NUMBER			THEE HEIMOVAL
	NUMBER	DIAMETER	DIAMETER	
	OF TREES	6-15	OVER 15	
LOCATION	AND SIZE	UNIT	UNIT	ACRES
NW QUADRANT BETWEEN RAMP AND FRONTAGE ROAD	3 TREES (8-8-12)	28		
NW QUADRANT BETWEEN RAMP AND FRONTAGE ROAD	1 TREE		26	
NW QUADRANT BETWEEN RAMP AND FRONTAGE ROAD	1 TREE		34	
NW QUADRANT BETWEEN RAMP AND FRONTAGE ROAD	2 TREES (8-10)	18		
NW QUADRANT	1 TREE		18	
NW QUADRANT	1 TREE		36	
NW QUADRANT	1 TREE		18	
NW QUADRANT	1 TREE		22	
NW QUADRANT	1 TREE	14		
NW QUADRANT	1 TREE 1 TREE	14	0.0	
NW QUADRANT NW QUADRANT	2 TREES (10-12)	22	26	
NW QUADRANT	2 TREES (10-12)	22		
NE QUADRANT	1 TREE	12		
NE QUADRANT	1 TREE		30	
NE QUADRANT	1 TREE	8		
NE QUADRANT	1 TREE	10		
NE QUADRANT	2 TREES (12-12)	24		
NE QUADRANT OUTSIDE OF RAMP	2 TREES (12-14)	26		
NE QUADRANT OUTSIDE OF RAMP	1 TREE		18	
SW QUADRANT OUTSIDE ALONG RAMP	1 TREE	15		
SW QUADRANT OUTSIDE ALONG RAMP	1 TREE	14		
SW QUADRANT OUTSIDE ALONG RAMP	1 TREE		16	
SW QUADRANT	1 TREE	8		
SW QUADRANT	1 TREE	15		
SW QUADRANT	1 TREE	_	22	
SW QUADRANT	1 TREE	15		
SW QUADRANT	1 TREE		16	
SE QUADRANT OUTSIDE RAMP ALONG FENCE				0.6
SE QUADRANT	1 TREE	14		
SE QUADRANT	1 TREE		32	
SE QUADRANT	1 TREE		24	
SE QUADRANT	1 TREE		20	
		257	358	0.6

	GILMAN INTERCHA	NGE - IROQUOIS COL	JNTY	
		TREE REMOVAL	TREE REMOVAL	TREE REMOVAL
	NUMBER	DIAMETER	DIAMETER	
	OF TREES	6-15	OVER 15	
LOCATION	AND SIZE	UNIT	UNIT	ACRES
NW	1 TREE		16	
NW	3 TREES		20	
NW	1 TREE	13		
NW	1 TREE	10		
NW	1 TREE	10		
NW	1 TREE	10		
NE	1 TREE (LEAVE EVERGREENS)		16	
SW	SEE DETAIL (OUTER RAMP)			0.35
SW	12 TREES	96		
SE	SEE DETAIL (OUTER RAMP)	56	18	
SE	REMOVE ALL DECIDUOUS TREES AND SAPLINGS			6
		195	70	6.35

ASHKUM YARD - I	ROQUOIS COUN	TY
	TREE	TREE REMOVAL
NUMBER	REMOVAL	DIAMETER
OF TREES	SPECIAL	6-15
AND SIZE	UNIT	UNIT
30 TREES © 4"	120	
30 TREES @ 6"	120	180
10 TREES @8"		80
	120	260

FILE NAME =	USER NAME = carpenterdj	DESIGNED	REVISED			RTF SECTION	COUNTY
pw:\\IL084EBIDINTEG.:ll:no:s.gov:PWIDOT\Do	puments\IDOT Offices\District 3\Projects\D36	F BRXXWAN Data\8366F8 <u>4-sht-details</u> .dgn	REVISED	STATE OF ILLINOIS	LOCATION DETAILS	57 •	•••
	PLOT SCALE = 100.0000 ' / in.	CHECKED	REVISED	DEPARTMENT OF TRANSPORTATION			CONTRAC
Default	PLOT DATE = 10/21/2016	DATE	REVISED		SCALE: SHEET OF SHEETS STA TO STA	ILLINOIS FED.	AID PROJECT

	BUCKLEY IN	TERCHANGE -	IROQUOIS COUNTY		
		TREE	TREE REMOVAL	TREE REMOVAL	TREE REMOVAL
	NUMBER	REMOVAL	DIAMETER	DIAMETER	
	OF TREES	SPECIAL	6-15	OVER 15	
LOCATION	AND SIZE	UNIT	UNIT	UNIT	ACRES
SE	1		6		
SE	1		14		
SE	1		14		
SE	2 TREES (8-10)		18		
SE	1		8		
SE	1		14		
SE	1		6		
SE	2 TREES (6-3)	9			
SE	1		6		
SE SE	1		10		
SE SE	1		10		
SE SE	1		15		
SE	1		15		
NW	REMOVE ALL DECIDUOUS TREES AND SAPLINGS				3.5
SW	REMOVE ALL DECIDUOUS TREES AND SAPLINGS				1.4
		9	146	0	4.9

MAINL	INE STATION REST	AREAS - IROQUOIS	COUNTY
		TREE REMOVAL	TREE REMOVAL
	NUMBER	DIAMETER	DIAMETER
	OF TREES	6-15	OVER 15
LOCATION	AND SIZE	UNIT	UNIT
SOUTHBOUND	SEE DETAIL	13	
NORTHBOUND	SEE DETAIL		18
BEHIND BUILDING	1 TREE	11	
	1 TREE	10	
	1 TREE	14	
SOUTH OF BUILDING	1 TREE	10	
	1 TREE		18
EXIT RAMP AREA	5 TREES (10-8-5-5-6)	34	
		92	36

	I-	-57 - IROQUOIS COU	NTY	
		TREE REMOVAL	TREE REMOVAL	TREE REMOVAL
	NUMBER	DIAMETER	DIAMETER	
	OF TREES	6-15	OVER 15	
LOCATION	AND SIZE	UNIT	UNIT	ACRES
IROQUOIS COUNTY				
MP 270.6 (SB)				0.5
MP 270.1 (SB)				0.5
MP 293.5 (NB)	2 GROUPS OF TREES			0.4
MP 297.0 (NB)	1 TREE		16	
MP 297.0 (NB)	1 TREE	13		
MP 297.1 (NB)	1 TREE	15		
		28	16	1.4

	F	PAXTON INTER	CHANGE - FORD COU	NTY	
		TREE	TREE REMOVAL	TREE REMOVAL	TREE REMOVAL
	NUMBER	REMOVAL	DIAMETER	DIAMETER	
	OF TREES	SPECIAL	6-15	OVER 15	
LOCATION	AND SIZE	UNIT	UNIT	UNIT	ACRES
SW INFIELD	1 TREE		15		
SW INFIELD	1 TREE		7		
SW INFIELD	3 TREES (4-4-5)	13			
SW INFIELD	1 TREE		9		
SW INFIELD	1 TREE		6		
SW INFIELD	1 TREE			18	
SW INFIELD	6 TREES (3-3-4-5-5-5)	25			
SW INFIELD	1 TREE		9		
SW INFIELD	1 TREE		10		
SW INFIELD	1 TREE		12		
SW INFIELD	1 TREE		12		
SE INFIELD	2 TREES (6-10)		16		
SE INFIELD	2 TREES (10-10)		20		
NE INFIELD	1 TREE		12		
NE INFIELD	SEE DETAIL				0.4
		38	128	18	0.4

• 2017-1 TREE REMOVAL EAB CONTROL
• FORD, IROQUOIS & KANKAKEE

FILE NAME =	USER NAME = carpenterdj	DESIGNED	REVISED			F.A.I.	SECTION	COUNTY	TOTAL SHEET
pw:\\IL084EBIDINTEG.:1ll:no:s.gov:PWIDOT\Do	cuments\IDOT Offices\District 3\Projects\D36	GF BRXXWN Data\ 0 366F8 <u>4-sht-details</u> .dgn	REVISED	STATE OF ILLINOIS	LOCATION DETAILS	57			23 7
	PLOT SCALE = 100.0000 '/ 10.	CHECKED	REVISED	DEPARTMENT OF TRANSPORTATION		· · · ·		CONTRAC	
Default	PLOT DATE = 10/21/2016	DATE -	REVISED -		SCALE: SHEET OF SHEETS STA. TO STA.		ILL INOIS F	ED. AID PROJECT	



SOUTH PAXTON INTERCHANGE

INDIVIDUAL TREES ARE MARKED IN THE FIELD

• 2017-1 TREE REMOVAL EAB CONTROL

•• FORD, IROQUOIS & KANKAKEE

FILE NAME =	USER NAME = carpenterdj	DESIGNED	REVISED -			F.	A.I. SECTION	COUNTY TOTAL SHEE
pw:\\ILØ84EBIDINTEG.ıllınoıs.gov:PWIDOT\Do	cuments\IDOT Offices\District 3\Projects\D36	GF BRXXWN Data\8366F8 <u>4-sht-details</u> .dgn	REVISED	STATE OF ILLINOIS	LOCATION DETAILS	1.5	57 •	•• 23 8
	PLOT SCALE = 40.0000 ' / in.	CHECKED	REVISED	DEPARTMENT OF TRANSPORTATION				CONTRACT NO. 66F84
Default	PLOT DATE = 10/21/2016	DATE	REVISED		SCALE: SHEET OF SHEETS STA	TO STA	ILLINOIS FED. A	

PAXTON INTERCHANGE NORTHEAST QUADRANT

INDIVIDUAL TREES ARE MARKED IN THE FIELD

• 2017-1 TREE REMOVAL EAB CONTROL

•• FORD, IROQUOIS & KANKAKEE

FILE NAME : OPPORTUNITY OF STATE OF ILLINOIS PRANKFORMOUT OF TRANSPORTATION

FILE NAME : OPPORTUNITY OF TRANSPO

MP 261





MAINLINE STATION REST AREA SOUTHBOUND

INDIVIDUAL TREES ARE MARKED IN THE FIELD

MAINLINE STATION REST AREA NORTHBOUND

• 2017-1 TREE REMOVAL EAB CONTROL
•• FORD, IROQUOIS & KANKAKEE

FILE NAME =	USER NAME = carpenterdj	DESIGNED	REVISED						F.A.I.	SECTION	COUNTY	TOTAL	SHEET	
pw:\\ILØ84EBIDINTEG.:1l1:no1s.gov:PWIDOT\Do	cuments\IDOT Offices\District 3\Projects\D36	GF BRXXMN Data\B366F <u>84-sht-details</u> .dgn	REVISED	STATE OF ILLINOIS			LOCAT	TON DETAILS		57	•	••	23	10
	PLOT SCALE = 40.0000 ' / in.	CHECKED	REVISED	DEPARTMENT OF TRANSPORTATION								CONTRAC		6F84
Default	PLOT DATE = 10/21/2016	DATE -	REVISED -		SCALE:	SHEET	OF	SHEETS STA.	TO STA.		ILL INOIS FF	D. AID PROJECT		



NW QUADRANT BUCKLEY INTERCHANGE

INDIVIDUAL TREES ARE MARKED IN THE FIELD

• 2017-1 TREE REMOVAL EAB CONTROL
•• FORD, IROQUOIS & KANKAKEE

FILE NAME = USER NAME = carpenterd; DESIGNED -REVISED STATE OF ILLINOIS LOCATION DETAILS uments\IDOT Offices\District 3\Projects\D36**FBRXWN**Data\B366F<u>84-sht-details</u>.dgn REVISED •• 23 11 CONTRACT NO. 66F84 **DEPARTMENT OF TRANSPORTATION** CHECKED -REVISED PLOT DATE = 10/21/2016 SHEET OF ____ SHEETS STA. TO STA.



SOUTH QUADRANTS BUCKLEY INTERCHANGE

INDIVIDUAL TREES ARE MARKED IN THE FIELD

• 2017-1 TREE REMOVAL EAB CONTROL
•• FORD, IROOUOIS & KANKAKEE

FILE NAME =	USER NAME = carpenterdj	DESIGNED	REVISED			F.A.I. RTF.	SECTION	COUNTY TOTAL SHEET
pw:\\IL084EBIDINTEG.:111:nois.gov:PWIDOT\Do	cuments\IDOT Offices\District 3\Projects\D36	FBRXXXXIData\9366F8 <u>4-sht-details</u> .dgn	REVISED	STATE OF ILLINOIS	LOCATION DETAILS	57	•	•• 23 12
	PLOT SCALE = 40.0000 ' / in.	CHECKED	REVISED	DEPARTMENT OF TRANSPORTATION				CONTRACT NO. 66F84
Default	PLOT DATE = 10/21/2016	DATE	REVISED		SCALE: SHEET OF SHEETS STA TO STA		ILLINOIS FED. A	ID PROJECT







NE QUADRANT ONARGA INTERCHANGE

INDIVIDUAL TREES ARE MARKED IN THE FIELD

- 2017-1 TREE REMOVAL EAB CONTROL
- •• FORD, IROQUOIS & KANKAKEE

FILE NAME =	USER NAME = carpenterdj	DESIGNED -	REVISED			F.A.I. RTF	SECTION	COUNTY TOTAL SHEE
pw:\\IL084EBIDINTEG.:111:no:s.gov:PWIDOT\Do	cuments\IDOT Offices\District 3\Projects\D36	FBRXXXXIData\8366F8 <u>4-sht-details</u> .dgn	REVISED	STATE OF ILLINOIS	LOCATION DETAILS	57	•	•• 23 13
	PLOT SCALE = 40.0000 '/ in.	CHECKED	REVISED	DEPARTMENT OF TRANSPORTATION				CONTRACT NO. 66F8
Default	PLOT DATE = 10/21/2016	DATE	REVISED		SCALE: SHEET OF SHEETS STA TO STA		ILLINOIS FED. AI	D PROJECT



SW QUADRANT ONARGA INTERCHANGE



SE QUADRANT ONARGA INTERCHANGE

INDIVIDUAL TREES ARE MARKED IN THE FIELD

• 2017-1 TREE REMOVAL EAB CONTROL
•• FORD, IROQUOIS & KANKAKEE

FILE NAME =	USER NAME = carpenterd;	DESIGNED	REVISED			F.A.I.	SECTION	COUNTY TOTAL SHEET
pw:\\ILØ84EBIDINTEG.ıllınoıs.	.gov:PWIDOT\Documents\IDOT Offices\District 3\Projects\D3	66F BRXXXXX Data\8366F8 <u>4-sht-details</u> .dgn	REVISED	STATE OF ILLINOIS	LOCATION DETAILS	57	•	•• 23 14
	PLOT SCALE = 40.0000 ' / 10.	CHECKED	REVISED	DEPARTMENT OF TRANSPORTATION				CONTRACT NO. 66F84
Default	PLOT DATE = 10/21/2016	DATE	REVISED		SCALE: SHEET OF SHEETS STA TO STA		ILLINOIS FED. A	ID PROJECT



SW & SE QUADRANT GILMAN INTERCHANGE

INDIVIDUAL TREES ARE MARKED IN THE FIELD

- 2017-1 TREE REMOVAL EAB CONTROL
 •• FORD, IROOUOIS & KANKAKEE

FILE NAME	E =	USER NAME = carpenterdj	DESIGNED	REVISED			F.A.I. RTF	SECTION	COUNTY TOTAL SHEET
pw:\\ILØ8	4EBIDINTEG.:111:nois.gov:PWIDOT\Do	cuments\IDOT Offices\District 3\Projects\D36	FBRXXXXXIData\8366F8 <u>4-sht-details</u> .dgn	REVISED	STATE OF ILLINOIS	LOCATION DETAILS	57	•	•• 23 15
		PLOT SCALE = 40.0000 '/ in.	CHECKED	REVISED	DEPARTMENT OF TRANSPORTATION				CONTRACT NO. 66F84
Default		PLOT DATE = 10/21/2016	DATE	REVISED		SCALE: SHEET OF SHEETS STA TO STA		ILLINOIS FED. A	D PROJECT



SW & SE QUADRANT GILMAN INTERCHANGE

INDIVIDUAL TREES ARE MARKED IN THE FIELD

- 2017-1 TREE REMOVAL EAB CONTROL
 •• FORD, IROQUOIS & KANKAKEE

FILE NAME =	USER NAME = carpenterdj	DESIGNED	REVISED			F.A.I.	SECTION	COUNTY	TOTAL SHEE
pw:\\IL084EBIDINTEG.:111:nois.gov:PWIDOT\Do	cuments\IDOT Offices\District 3\Projects\D36	FBRXXXXIData\8366F8 <u>4-sht-details</u> .dgn	REVISED	STATE OF ILLINOIS	LOCATION DETAILS	57	•	••	23 1€
	PLOT SCALE = 40.0000 '/ in.	CHECKED	REVISED	DEPARTMENT OF TRANSPORTATION				CONTRAC	T NO. 66F8
Default	PLOT DATE = 10/21/2016	DATE	REVISED		SCALE: SHEET OF SHEETS STA TO STA		ILLINOIS FED. A	ID PROJECT	
								-	-



NW & NE QUADRANT ASHKUM INTERCHANGE

INDIVIDUAL TREES ARE MARKED IN THE FIELD

- 2017-1 TREE REMOVAL EAB CONTROL
- •• FORD, IROQUOIS & KANKAKEE

FILE NAME =	USER NAME = carpenterd;	DESIGNED	REVISED			F.A.I. RTF	SECTION	COUNTY TOTAL SHEET
pw:\\ILØ84EBIDINTEG.:ll:nois.gov:PWIDOT\Do	cuments\IDOT Offices\District 3\Projects\D36	FBRXIMNData\9366F84-sht-details.dgn	REVISED	STATE OF ILLINOIS	LOCATION DETAILS	57	•	•• 23 17
	PLOT SCALE = 40.0000 '/ in.	CHECKED	REVISED	DEPARTMENT OF TRANSPORTATION				CONTRACT NO. 66F84
Default	PLOT DATE = 10/21/2016	DATE	REVISED		SCALE: SHEET OF SHEETS STA TO STA	_	ILLINOIS FED. A	D PROJECT



SW & SE QUADRANT ASHKUM INTERCHANGE

INDIVIDUAL TREES ARE MARKED IN THE FIELD

• 2017-1 TREE REMOVAL EAB CONTROL

•• FORD, IROQUOIS & KANKAKEE

ſ	FILE NAME =	USER NAME = carpenterdj	DESIGNED	REVISED			F.A.I.	SECTION	COUNTY	TOTAL	SHEET
	pw:\\ILØ84EBIDINTEG.:ll:nois.gov:PWIDOT\Do	cuments\IDOT Offices\District 3\Projects\D36	SF BRXXWN Data\8366F8 <u>4-sht-details</u> .dgn	REVISED	STATE OF ILLINOIS	LOCATION DETAILS	57	•		23	18
		PLOT SCALE = 40.0000 ' / in.	CHECKED	REVISED	DEPARTMENT OF TRANSPORTATION				CONTRACT	T NO. 6	6F84
	Default	PLOT DATE = 10/21/2016	DATE	REVISED		SCALE: SHEET OF SHEETS STA TO STA		ILL INOIS F	ED. AID PROJECT		







NE QUADRANT CLIFTON INTERCHANGE

INDIVIDUAL TREES ARE MARKED IN THE FIELD

• 2017-1 TREE REMOVAL EAB CONTROL
•• FORD, IROQUOIS & KANKAKEE

	FILE NAME =	USER NAME = carpenterdy	DESIGNED	REVISED -	CTATE OF HILINOIS	LOCATION DETAILS	RTE. SECTION	COUNTY SHEETS NO
	pw:\\ILØ84EBIDINTEG.:111:no:s.gov:PWIDDT\Do	cuments\IDOT Offices\District 3\Projects\D36	FBRXXXXXIData\8366F8 <u>4-sht-details</u> .dgn	REVISED	STATE OF ILLINOIS	LOCATION DETAILS	57 •	•• 23 19
		PLOT SCALE = 40.0000 '/ in.	CHECKED	REVISED	DEPARTMENT OF TRANSPORTATION			CONTRACT NO. 66F8
L	Default	PLOT DATE = 10/21/2016	DATE	REVISED		SCALE: SHEET OF SHEETS STA TO STA	ILLINOIS	FED. AID PROJECT







SOUTH SIDE CHEBANSE INTERCHANGE

INDIVIDUAL TREES ARE MARKED IN THE FIELD

• 2017-1 TREE REMOVAL EAB CONTROL

•• FORD, IROQUOIS & KANKAKEE

FIL	E NAME =	USER NAME = carpenterdj	DESIGNED	REVISED -			F.A.I. RTF	SECTION	COUNTY	TOTAL	SHEE	Ē
pw:	\\IL084EBIDINTEG.ıllınoıs.gov:PWIDOT\Do	cuments\IDOT Offices\District 3\Projects\D36	FBRXXXXIData\8366F8 <u>4-sht-details</u> .dgn	REVISED	STATE OF ILLINOIS	LOCATION DETAILS	57	•	••	23	20	ċ
		PLOT SCALE = 40.0000 '/ in.	CHECKED	REVISED	DEPARTMENT OF TRANSPORTATION				CONTRACT	T NO.	66F8	4
Def	ault	PLOT DATE = 10/21/2016	DATE	REVISED		SCALE: SHEET OF SHEETS STA TO STA		ILLINOIS FED. AI	D PROJECT			_





SOUTHEAST US 52 INTERCHANGE

INDIVIDUAL TREES ARE MARKED IN THE FIELD

• 2017-1 TREE REMOVAL EAB CONTROL

•• FORD, IROQUOIS & KANKAKEE

FILE NAME =	USER NAME = carpenterd;	DESIGNED	REVISED			F.A.I. RTF	SECTION	COUNTY TOTAL SHEET
pw:\\ILØ84EBIDINTEG.:ll:nois.gov:PWIDOT\Do	cuments\IDOT Offices\District 3\Projects\D36	FBRXIMNData\9366F84-sht-details.dgn	REVISED	STATE OF ILLINOIS	LOCATION DETAILS	57	•	•• 23 21
	PLOT SCALE = 40.0000 '/ in.	CHECKED	REVISED	DEPARTMENT OF TRANSPORTATION				CONTRACT NO. 66F84
Default	PLOT DATE = 10/21/2016	DATE	REVISED		SCALE: SHEET OF SHEETS STA TO STA	_	ILLINOIS FED. A	D PROJECT



NORTHWEST US 52 INTERCHANGE

INDIVIDUAL TREES ARE MARKED IN THE FIELD

- 2017-1 TREE REMOVAL EAB CONTROL
- •• FORD, IROQUOIS & KANKAKEE

FILE NAME =	USER NAME = carpenterdj	DESIGNED	REVISED			F.A.I.	SECTION	COUNTY	TOTAL	SHEET
pw:\\ILØ84EBIDINTEG.:ll:no:s.gov:PWIDOT\Do	cuments\IDOT Offices\District 3\Projects\D36	6F BRXXWN Data\8366F8 <u>4-sht-details</u> .dgn	REVISED	STATE OF ILLINOIS	LOCATION DETAILS	57	•		23	22
	PLOT SCALE = 40.0000 '/ in.	CHECKED	REVISED	DEPARTMENT OF TRANSPORTATION				CONTRACT	T NO. 66	6F84
Default	PLOT DATE = 10/21/2016	DATE	REVISED		SCALE: SHEET OF SHEETS STA TO STA		ILLINOIS FED. A			





INDIVIDUAL TREES ARE MARKED IN THE FIELD





NTERCHANGE

• 2017-1 TREE REMOVAL EAB CONTROL
•• FORD, IROQUOIS & KANKAKEE

FLE NAME : OPEN NA