01-20-2017 LETTING ITEM 127

INDEX OF SHEETS

- COVER SHEET
- GENERAL NOTES AND COMMITMENTS
- SUMMARY OF QUANTITIES
- TYPICAL SECTIONS SCHEDULES
- LAYOUT MAP
- DETAILS

LIST OF ILLINOIS DOT HIGHWAY STANDARDS

TYPICAL APPLICATIONS RAISED REFLECTIVE PAVEMENT MARKERS

000001-06	STANDARD SYMBOLS, ABBREVIATIONS AND PATTERNS
001006	DECIMAL OF AN INCH AND OF A FOOT
701101-05	OFF-ROAD OPERATIONS MULTILANE, 15' (4.5 m) TO 24" (600 mm) FROM
	PAVEMENT EDGE
701106-02	OFF-ROAD OPERATIONS, MULTILANE, MORE THAN 15' (4.5 m) AWAY
701401-10	LANE CLOSURE, FREEWAY/EXPRESSWAY
701426-09	LANE CLOSURE, MULTILANE INTERMITTENT OR MOVING OPERATION.
	FOR SPEEDS ≥ 45 MPH
701901-06	TRAFFIC CONTROL DEVICES
780001-05	TYPICAL PAVEMENT MARKINGS

STATE OF ILLINOIS

DEPARTMENT OF TRANSPORTATION

PROPOSED HIGHWAY PLANS

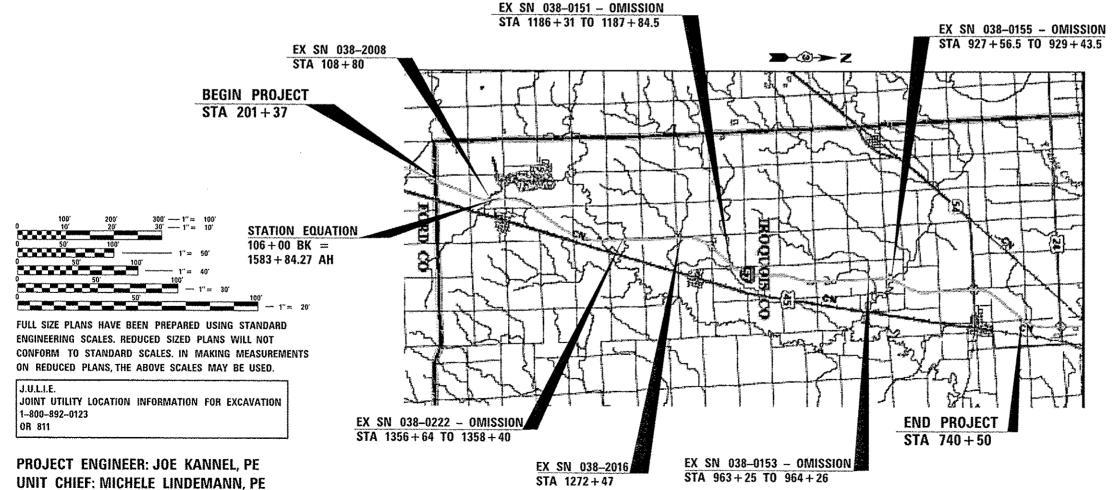
FAI ROUTE 57 (I-57) SECTION (38-5,6,7,8,9)I-3

MICROSURFACING CENTERLINE (SB ONLY) **IROQUOIS COUNTY**

C-93-104-16

GROSS LENGTH = 93871.27 FT. = 17.779 MILE

NET LENGTH = 93253.77 FT. = 17.662 MILE




SECTION (38-5.6.7.8,9)1-3 IROQUOIS 8 1 ILLINOIS CONTRACT NO. 66F64

D-93-055-16



FUNCTIONAL CLASSIFICATION - INTERSTATE 2015 ADT = 15.100 P.V. = 64.23%S.U. = 4.64%M.U. = 31.13%



PRINTED BY THE AUTHORITY OF THE STATE OF ILLINOIS

DISTRICT 3 NO. (815) 434-6131

CONTRACT NO. 66F64

COMMITMENTS

GENERAL NOTES

THE ENGINEER WILL BE THE SOLE JUDGE CONCERNING CURING TIME FOR THE MICRO-SURFACING AND WHEN THE ROADWAY WILL BE OPENED TO TRAFFIC.

ANY REFERENCE TO A STANDARD IN THESE PLANS SHALL BE INTERPRETED TO MEAN THE EDITION AS INDICATED BY THE SUBNUMBER SHOWN IN THE LIST OF STANDARDS OR THE COPY INCLUDED IN THESE PLANS.

THE AGGREGATES FOR THE SURFACE LIFT OF MICRO-SURFACING SHALL MEET THE FRICTION AGGREGATE REQUIREMENTS FOR MIXTURE D IN ARTICLE 1004.03(a).

THE FOLLOWING RATES OF APPLICATION HAVE BEEN USED IN CALCULATING PLAN QUANTITIES:

MIX FOR CRACKS, JTS & FLGWYS	0.0003	TONS / SO YO
MICRO-SURFACING, SINGLE PASS	20	LBS / SO YD

ONLY THE PASSING LANE IS TO BE CLOSED FOR THE CENTERLINE WORK.

THE TEMPORARY PAVEMENT MARKING SHALL BE PLACED 3' OFF THE CENTERLINE IN DRIVING LANE PRIOR TO REMOVING EXISTING LINE.

THE CONTRACTOR SHALL CONTACT JULIE AT LEAST 48 HOURS PRIOR TO EXCAVATION TO DETERMINE WHICH UTILITIES ARE IN THE AREA.

> STATE OF ILLINOIS DEPARTMENT OF TRANSPORTATION DISTRICT THREE AS BUILT INFORMATION

Pare Browisk DEA DISTRICT STUDIES & PLANS ENGINEER SUPERVISING CONSTRUCTION FIELD ENGINEER PREPARED BY: RESIDENT ENGINEER / TECHNICIAN 10/13/2016 DATE: OF CONSTRUCTION: EXAMINED BY: INSPECTORS:

STATE OF ILLINOIS
DEPARTMENT OF TRANSPORTATION

DISTRICT THREE

FILE NAME :	USER NAME 1 JULIANSA	DESIGNED -	REVISED -							F.A.J. RTE.	SECTION	COUNTY	TOTAL SHEET
c:\pm_work\pm;dot\jul;onso\d0478629\D36	FG4-sht-details.dgn	DRAWN -	REVISED -	STATE OF ILLINOIS			GENE	RAL NOTES		57	(38-5,6,7,8,9)1-3		8 2
	PLOT SCALE = 100,0000 1/ In.	CHECKED -	REVISED -	DEPARTMENT OF TRANSPORTATION						~		CONTRACT	T NO. 66F64
#MODELNAME#	PLOT 04fE = 10/12/2018	DATE -	REVISED -		SCALE:	SHEET	QF .	SHEETS STA.	TO STA.		ILLINOIS FED. A	IO PROJECT	

START & END DATES

100% STATE

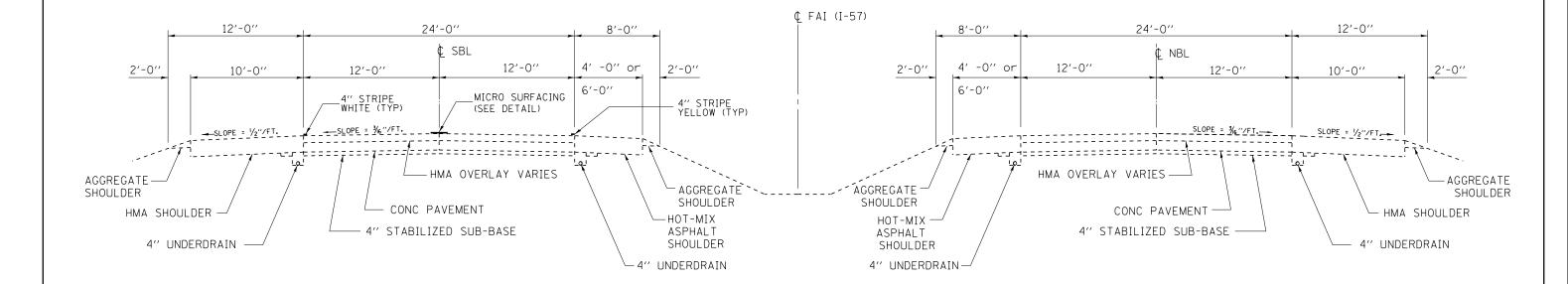
CONSTR. CODE

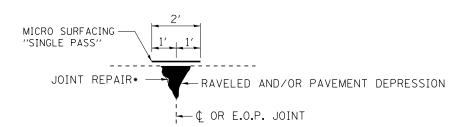
CODE		**************************************	TOTAL	ROADWAY
NO.	ITEM	UNIT	QUANTITY	RURAL
		and		.,0,101
40600290	BITUMINOUS MATERIALS (TACK COAT)	POUND	4662	4662
40600400	MIXTURE FOR CRACKS, JOINTS, AND FLANGEWAYS	TON	6. 2	6, 2
57100100	HODA: IZATION	1 5 1 1 1		#
67100100	MOBILIZATION	LSUM	1	1
70300240	TEMPORARY PAVEMENT MARKING - LINE 6"	FOOT	23313	23313
78008210	POLYUREA PAVEMENT MARKING TYPE I - LINE 4"	FOOT	187743	187743
78008230	POLYUREA PAVEMENT MARKING TYPE I - LINE 6"	FOOT	23467	23467
78100100	RAISED REFLECTIVE PAVEMENT MARKER	EACH	2332	2332
78300200	RAISED REFLECTIVE PAVEMENT MARKER REMOVAL	EACH	2332	2332
X0326218	FIBER-MODIFIED ASPHALT CRACK SEALING	FOOT	93255	93255
X0327980	PAVEMENT MARKING REMOVAL - WATER BLASTING	SO FT	23313	23313
X7010410	SPEED DISPLAY TRAILER	CAL MO	1	1
X7010805	TRAFFIC CONTROL AND PROTECTION, STANDARD 701401 (SPECIAL)	LSUM	1	1
Z0030850	TEMPORARY INFORMATION SIGNING	SO FT	42	42
Z0063804	MICRO-SURFACING, SINGLE PASS, TYPE II, MIXTURE D	SO YD	20723	20723

△ SPECIALTY ITEM

IROQUOIS 8 3
CONTRACT NO. 66F64
AID PROJECT
 5.

WORK ONLY ON SOUTHBOUND LANES





MICRO-SURFACING DETAIL

* FIBER-MODIFIED ASPHALT CRACK SEALING

NOTES

- 1) MICRO-SURFACING SHALL BE LOCATED AT THE CENTERLINE OF PAVEMENT JOINT. ACTUAL LOCATIONS SHALL BE FIELD DETERMINED BY THE ENGINEER PRIOR TO THE CONTRACTOR BEGINNING HIS/HER CONSTRUCTION OPERATIONS.
- 2) THE TEMPORARY STRIPING SHALL BE OFFSET 3' FROM THE CENTERLINE, IN THE DRIVING LANE.
- 3) OFFSET OF THE PERMANENT CENTERLINE PAVEMENT STRIPING SHALL BE FIELD DETERMINED BY THE ENGINEER.

TYPICAL SECTION F. A. I. 57

STA 201+37 TO STA 740+50

OMISSION:
SN 038-0222
STA 1356+64 TO STA 1358+40
SN 038-0151
STA 1186+31 TO 1187+84.5
SN 038-0153
STA 963+25 TO 964+26
SN 038-0155
STA 927+56.5 TO 929+43.5

STATION EQUATIONS: 106+00 BK = 1583+84.27 AH

FILE NAME =	USER NAME = corcoranlm	DESIGNED -	REVISED -								F.A.I.	SECTION	COUNTY	TOTAL SHEET SHEET NO.
pw:\\ILØ84EBIDINTEG.:ll:nois.gov:PWIDOT\Do	cuments\IDOT Offices\District 3\Projects\D36	F64\CADData\D366F64-sht-details.dgn	REVISED -	STATE OF ILLINOIS			TYPICA	L SECTI			57	(38-5.6.7.8.9)1-3	IROQUOIS	8 4
	PLOT SCALE = 100.00000 '/ in.	CHECKED -	REVISED -	DEPARTMENT OF TRANSPORTATION									CONTRAC	T NO. 66F64
	DLOT DATE - 10/12/2010	DATE	DEVISED		CCALE.	CHEET	OΕ	CHEFTE	CTA	TO CTA			110 000 1507	

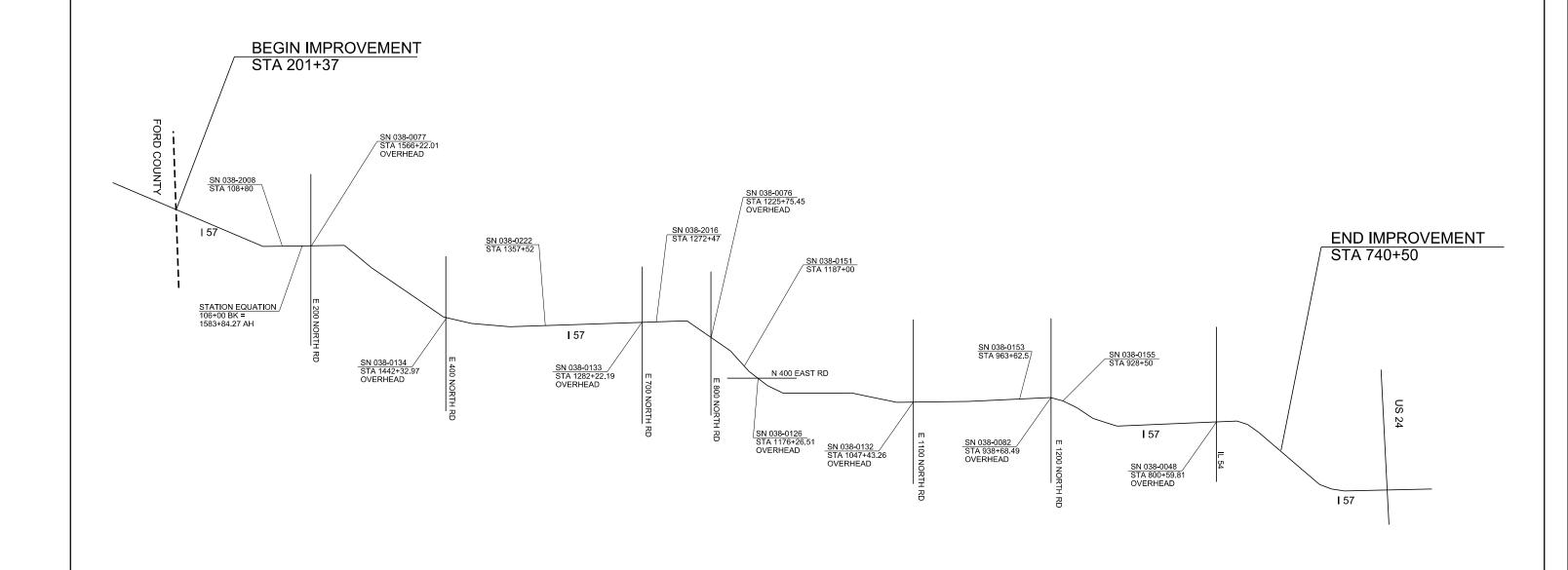
							MAINLINE						
			TEMP	POLY	'UREA	POLYUREA	PVMT	MICRO-	MIX FOR	FIBER MOD.	BITUMINOUS	RAISED	RAISED
LOCATION	DESCRIPTION	LENGTH	PVMT	P۱	MT	PVMT	MARKING	SURFACING	CRACKS,	ASPHALT	MATERIALS	REFLECTIVE	REFL PVMT
			MARKING	MARK -	LINE 4''	MARK - LINE 6"	REMOVAL	SINGLE PASS	JOINTS, &	CRACK	(TACK COAT)	PVMT	MARKER
			LINE 6"	WHITE	YELLOW	WHITE	WATERBLASTING	TYPE II MIX D	FLANGEWAYS	SEALING		MARKER	REMOVAL
		FOOT	FOOT	FOOT	FOOT	FOOT	SQ FT	SQ YD	TON	FOOT	POUND	EACH	EACH
SOUTHBOUND:													
740+50 TO 927+56.5		18706.5	4677	18706.5	18706.5	4677	4677	4157	1.25	18707	935	468	468
927+56.5 TO 929+43.5	OMIT SN 038-0155	187		187	187	47							
929+43.5 TO 963+25		3381.5	845	3381.5	3381.5	845	845	751.4	0.23	3382	169	85	85
963+25 TO 964+26	OMIT SN 038-0153	101		101	101	25							
964+26 TO 1186+31		22205	5551	22205	22205	5551	5551	4934.4	1.48	22205	1110	555	555
1186+31 TO 1187+84.5	OMIT SN 038-0151	153 . 5		153.5	153.5	38							
1187+84.5 TO 1356+64		16879.5	4220	16879.5	16879.5	4220	4220	3751	1.13	16880	844	422	422
1356+64 TO 1358+40	OMIT SN 038-0222	176		176	176	44							
1358+40 TO 1583+84.27		22544.27	5636	22544.3	22544.3	5636	5636	5009.8	1.50	22544	1127	564	564
106+00 BK = 1583+84.27 AH	STA EQN												
106+00 TO 201+37		9537	2384	9537	9537	2384	2384	2119.3	0.64	9537	477	238	238
S	UBTOTAL			93871.3	93871.3								
	TOTAL		23313		7743	23467	23313	20722.9	6.23	93255	4662	2332	2332

NOTE: THIS INCLUDES EDGE LINE REPLACEMENT FOR THE ENTIRE LENGTH OF THE JOB.

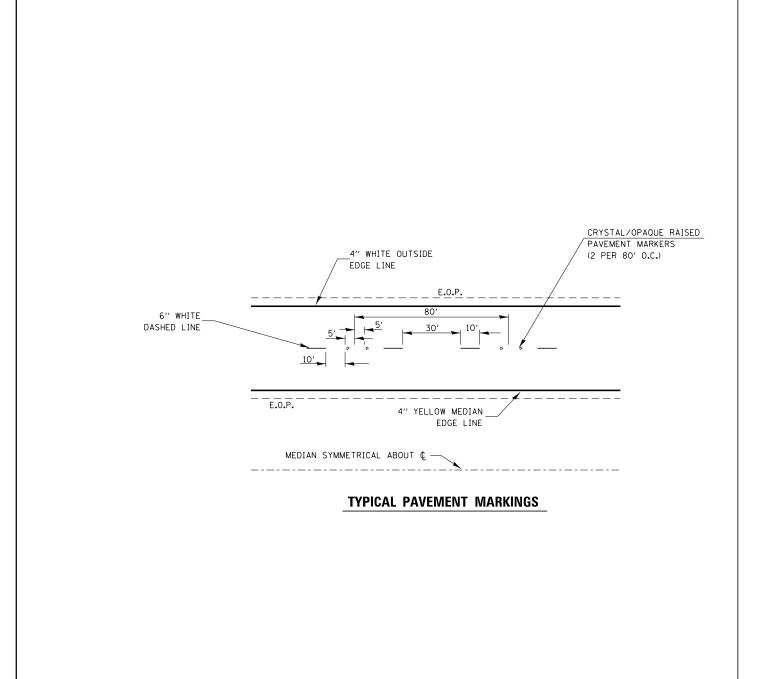
FILE NAME =	USER NAME = corcoranim	DESIGNED -	REVISED -
pw:\\ILØ84EBIDINTEG.:llinois.gov:PWIDOT\Do	cuments\IDOT Offices\District 3\Projects\D36	F64\CADData\D366F64-sht-details.dgn	REVISED -
	PLOT SCALE = 100.0000 '/ in.	CHECKED -	REVISED -
	PLOT DATE = 10/12/2016	DATE -	REVISED -

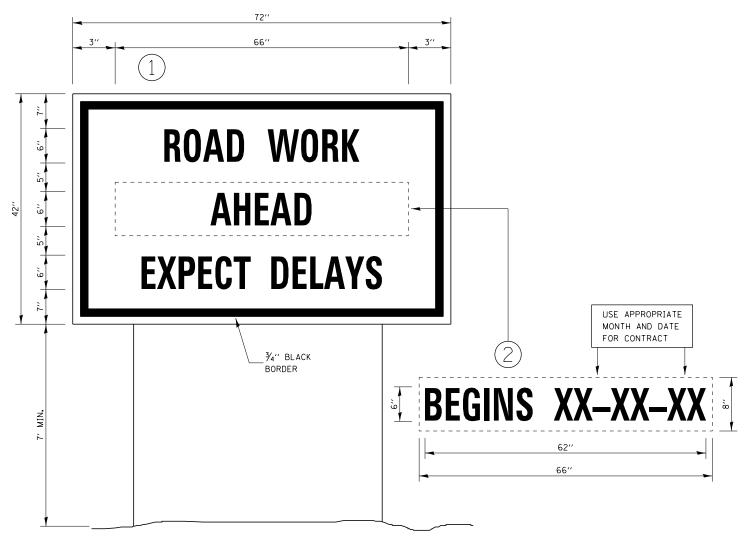
				_		F.A.I. RTE.	SECTION	COUNTY	TOTAL SHEETS	SHEET NO.
		S	CHEDULE	S		57	(38-5,6,7,8,9)I-3	IROQUOIS	8	5
								CONTRACT	NO.	66F64
SCALE:	SHEET NO.	OF	SHEETS	STA.	TO STA.		ILLINOIS FED. AI	D PROJECT		





FILE NAME =	USER NAME = corcoranim	DESIGNED -	REVISED -								F.A.I. RTE.	SECTION	COUNTY	TOTAL SHEETS	. ЭПЕЕ!
pw:\\ILØ84EBIDINTEG.:ll:no:s.gov:PWIDOT\De	ocuments\IDOT Offices\District 3\Projects\	D36F64\CADData\D366F64-sht-details.dgn	REVISED -	STATE OF ILLINOIS			PRO.	JECT LA	YOUT		57	(38-5,6,7,8,9)1-3	IROQUOIS	8	6
	PLOT SCALE = 100.0000 '/ in.	CHECKED -	REVISED -	DEPARTMENT OF TRANSPORTATION									CONTRAC	T NO.	66F64
	PLOT DATE = 10/12/2016	DATE -	REVISED -		SCALE:	SHEET	OF	SHEETS	S STA.	TO STA.		ILLINOIS FED.			





TEMPORARY INFORMATION SIGNING

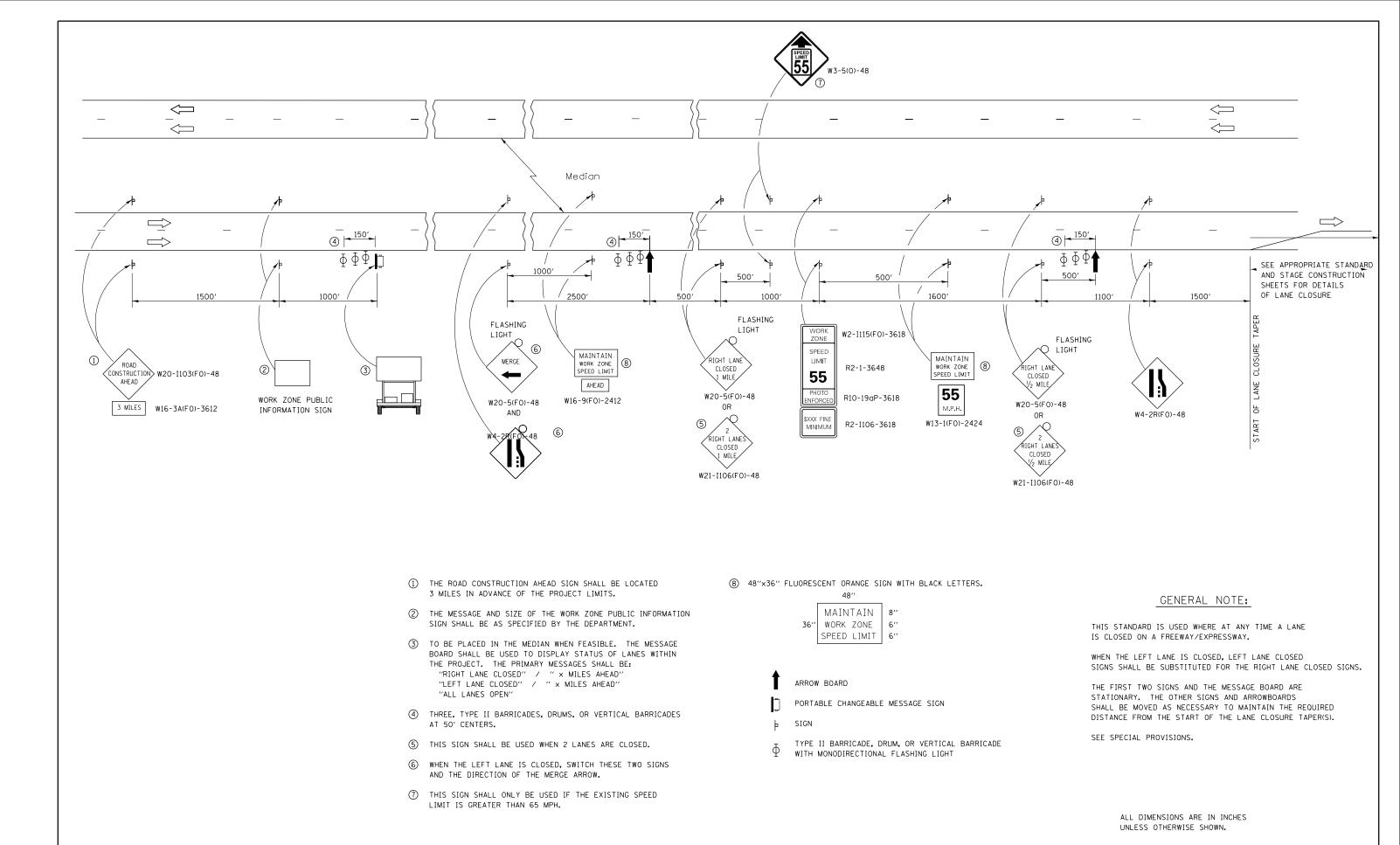
NOTES:

- 1. USE 6" D BLACK LETTERING ON FLOURESENT ORANGE BACKGROUND.
- ERECT SIGNS AT LOCATIONS IN ADVANCE OF THE "ROAD CONSTRUCTION AHEAD" SIGNS AS DIRECTED BY THE ENGINEER.
- 3. ERECT SIGN \hfill with installed panel \hfill a minimum of one week prior to the start of the lane closure.
- 4. REMOVE PANEL ② ON THAT DATE.
- 5. SEE SPECIAL PROVISION "TEMPORARY INFORMATION SIGNING" FOR ADDITIONAL INFORMATION.
- 6. WILL BE PAID FOR PER SO FT AS "TEMPORARY INFORMATION SIGNING".
 EACH SIGN = 21 SO FT AND THE DATE PANEL ② WILL NOT BE MEASURED SEPARATELY FOR PAYMENT.

FILE NAME =	USER NAME = corcoranlm	DESIGNED -	REVISED -	
pw:\\IL084EBIDINTEG.:1ll:nois.gov:PWIDOT\Do	cuments\IDOT Offices\District 3\Projects\D36	F64\CADData\D366F64-sht-details.dgn	REVISED -	
	PLOT SCALE = 100.0000 ' / in.	CHECKED -	REVISED -	
	PLOT DATE = 10/12/2016	DATE -	REVISED -	

STATE OI	F ILLINOIS
DEPARTMENT OF	TRANSPORTATION

DETAILS						F.A.I. RTE.	SECTION	COUNTY	TOTAL SHEETS	SHEET NO.
						57	(38-5,6,7,8,9)I-3	IROQUOIS	8	7
								CONTRACT	NO. 6	6F64
SCALE:	SHEET NO.	OF	SHEETS	STA.	TO STA.		ILLINOIS FED. A	ID PROJECT		



COUNTY TOTAL SHEET NO.

IROQUOIS 8 8 FILE NAME = DESIGNED -REVISED USER NAME = corcoranlm SECTION STANDARD 701400 (SPECIAL) STATE OF ILLINOIS ow:\\[L084EBIDINTEG.:|ll:nois.gov:PWIDOT\Documents\IDOT Offices\District 3\Projects\D366F64\CADData\D366F64-sht-details.dor REVISED 57 (38-5,6,7,8,9)[-3 CHECKED REVISED **DEPARTMENT OF TRANSPORTATION** CONTRACT NO. 66F64 SCALE: SHEET OF SHEETS STA. TO STA. PLOT DATE = 10/12/2016 DATE REVISED