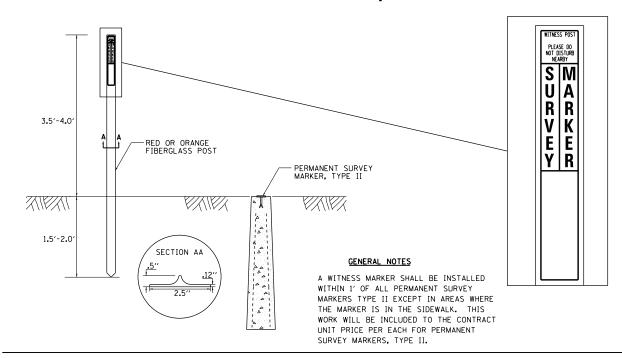
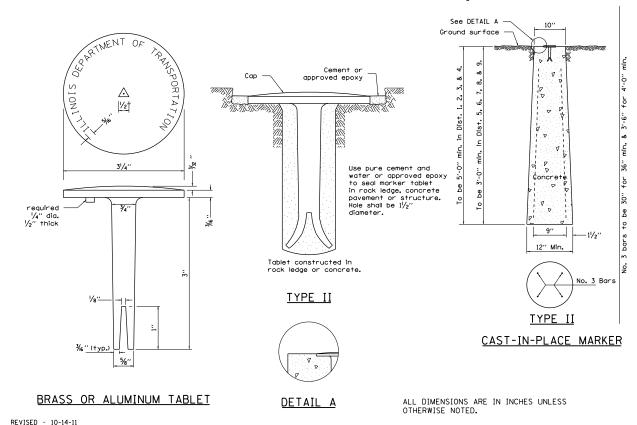
WITNESS MARKER FOR PERMANENT SURVEY MARKERS, TYPE II

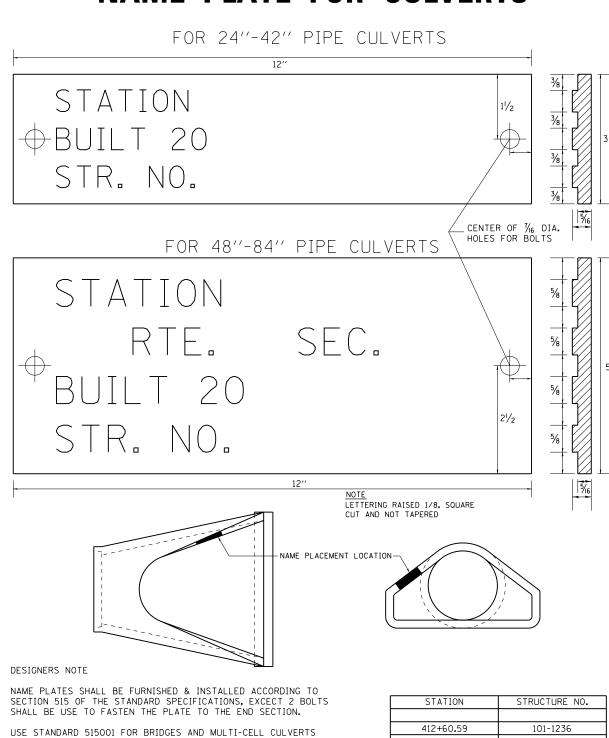


PERMANENT SURVEY MARKERS, TYPE II



WITNESS MARKER & PERMANENT SURVEY MARKERS, TYPE II 66.2

NAME PLATE FOR CULVERTS



USE STANDARD 515001 FOR BRIDGES AND MULTI-CELL CULVERTS WITH SPANS OF 20' OR MORE MEASURED ALONG THE CENTERLINE AT THE HIGHWAY.

USE THIS DETAIL FOR ALL OTHER PIPE CULVERTS & BOX CULVERTS WITH STRUCTURE NUMBERS. INCLUDE THE INFORMATION TO FILL OUT THE NAME PLATE FOR EACH CULVERT.

IN BOTH CASES INCLUDE A PAY ITEM FOR NAME PLATES.

REVISED - 5-27-09

STATION	STRUCTURE NO.							
412+60.59	101-1236							

88.2

NAME PLATE FOR CULVERTS

FILE NAME =	USER NAME = ditzlersa	DESIGNED -	REVISED -	<u> </u>	REGION 2 / DISTRICT 2 STANDARD						F.A.P.	SECTION	COUNTY	TOTAL SHEET SHEETS NO.
c:\pw_work\pwidot\ditzlersa\d0277441\D20	6911-sht-cover.dgn	DRAWN -	REVISED -	STATE OF ILLINOIS							505	(W-15D)T-2	WINNEBAGO	41 34
	PLOT SCALE = 100.0000 ' / in.	CHECKED -	REVISED -	DEPARTMENT OF TRANSPORTATION										T NO. 64HO4
Default	PLOT DATE = Wed Oct 02 08:55:35 2013	DATE -	REVISED -		SCALE:	SHEET	OF	SHEETS	STA.	TO STA.		ILLINOIS FED. A	AID PROJECT	