03-04-2016 LETTING ITEM 003

STATE STANDARDS

420701-02 424001-08 542301-03

602301-04

604001-04 604051-04 606001-06 701901-04

780001-05

STATE OF ILLINOIS

**DEPARTMENT OF TRANSPORTATION** 

**DIVISION OF HIGHWAYS** 

## I.D.O.T./I.H.P.A. STATEWIDE BLACK HAWK STATE HISTORICAL SITE SECTION PARK ROADS 2016-01

INDEX OF SHEETS

1 COVER SHEET

2 SUMMARY OF QUANTITIES

3 SUMMARY OF QUANTITIES (CONTINUED) & GENERAL NOTES

4 SCHEDULE OF QUANTITIES

5 EXISTING SITE AND DEMOLITION PLAN (SINGING BIRD LOT)

6 EXISTING SITE AND DEMOLITION PLAN (SAUK FOX LOT)

7 EXISTING SITE AND DEMOLITION PLAN (MUSEUM WEST LOT)

8 EXISTING SITE AND DEMOLITION PLAN (STAFF & MUSEUM EAST LOT)

9 EXISTING SITE AND DEMOLITION PLAN (ROCK RIVER LOT)

10 GEOMETRIC/SITE AND GRADING PLAN (SINGING BIRD LOT)

11 GEOMETRIC/SITE PLAN (SAUK FOX LOT)

12 GEOMETRIC/SITE AND GRADING PLAN (MUSEUM WEST LOT)

13 PAVEMENT MARKING AND SIDEWALK DETAIL (MUSEUM WEST LOT)


14 GEOMETRIC/SITE AND GRADING PLAN (STAFF & MUSEUM EAST LOT)

15 GEOMETRIC/SITE PLAN (ROCK RIVER LOT)

16 TYPICAL SECTIONS AND SITE DETAILS

17 SITE DETAILS (CONTINUED)

18 DISTRICT 2 STANDARDS



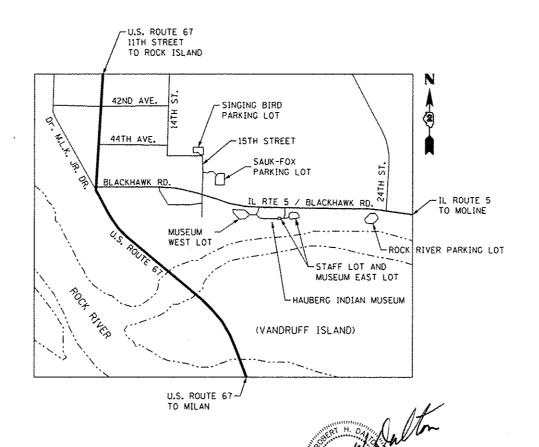
FULL SIZE PLANS HAVE BEEN PREPARED USING STANDARD ENGINEERING SCALES. REDUCED SIZED PLANS WILL NOT CONFORM TO STANDARD SCALES. IN MAKING MEASUREMENTS ON REDUCED PLANS, THE ABOVE SCALES MAY BE USED.

J.U.L.I.E

JOINT UTILITY LOCATION INFORMATION FOR EXCAVATION 1-800-892-0123 OR 811

PROJECT ENGINEER: VINCE MADONIA (217) 782-4074

PARKING LOT IMPROVEMENTS
ROCK ISLAND COUNTY
I.D.O.T. PROJECT No. P-30-001-14
C-30-007-16






SECTION

PARK ROADS 2016-01 ROCK ISLAND 18 1

CONTRACT NO. 46398



PRINTED BY THE AUTHORITY OF THE STATE OF ILLINOIS

CONTRACT NO. 46398

CODE NO.	ITEM	UNIT	TOTAL QUANTITY	NONE 0005 S.N.
20100110	TREE REMOVAL (6 TO 15 UNITS DIAMETER)	UNIT	7	7
20800150	TRENCH BACKFILL	CU YD	3.2	3.2
21101600	TOPSOIL FURNISH AND PLACE, VARIABLE DEPTH	SQ YD	30.5	30.5
28000510	INLET FILTERS	EACH	2	2
31101200	SUBBASE GRANULAR MATERIAL, TYPE B 4"	\$Q YD	191.2	191.2
35101600	AGGREGATE BASE COURSE, TYPE B 4"	SQ YD	298.8	298.8
35101800	AGGREGATE BASE COURSE, TYPE B 6"	SQ YD	166.1	166.1
40800050	INCIDENTAL HOT-MIX ASPHALT SURFACING	TON	37.2	37.2
42000100	PORTLAND CEMENT CONCRETE PAVEMENT 6"	SQ YD	291.1	291.1
42000300	PORTLAND CEMENT CONCRETE PAVEMENT 8"	SQ YD	7.7	7.7
44213100	PAVEMENT FABRIC	SQYD	7.7	7.7
42400200	PORTLAND CEMENT CONCRETE SIDEWALK 5 INCH	SQFT	1720.8	1720.8
12400800	DETECTABLE WARNINGS	SQFT	413.7	413.7
44000100	PAVEMENT REMOVAL	SQYD	300.7	300.7

				100% STATE
CODE			TOTAL	NONE 0005
NO.	STEM			
NO.	ITEM	UNIT	QUANTITY	S.N.
44000500	COMBINATION CURB AND GUTTER REMOVAL	FOOT	153.8	153.8
44000600	SIDEWALK REMOVAL	SQ FT	1413.8	1413.8
45100200	CRACK FILLING	POUND	8283	8283
54213447	END SECTIONS 12"	EACH	1	1
550B0050	STORM SEWERS, CLASS B, TYPE 1 12"	FOOT	90.4	90.4
60218400	MANHOLES, TYPE A, 4'-DIAMETER, TYPE 1 FRAME, CLOSED LID	EACH	1	1
60608572	COMBINATION CONCRETE CURB AND GUTTER, TYPE M-4.18	FOOT	56.6	56.6
60608582	COMBINATION CONCRETE CURB AND GUTTER, TYPE M-4.24	FOOT	153.8	153.8
67100100	MOBILIZATION	LSUM	4**	1
78001100	PAINT PAVEMENT MARKING - LETTERS AND SYMBOLS	SQFT	172	172
78001110	PAINT PAVEMENT MARKING - LINE 4"	FOOT	9558	9558
78001130	PAINT PAVEMENT MARKING - LINE 6"	FOOT	2328.5	2328.5
34200804	REMOVAL OF POLE FOUNDATION	EACH	1	1
X0300019	REMOVE AND REINSTALL PARKING BLOCKS	EACH	54	54

<sup>.</sup> SPECIALTY ITEMS

FILE NAME =	USER NAME = StoveK	DESIGNED		R.H.D./D.R.C.	REVISED	-	
SiNCAD Drawings/CAD Brawings/CAD Drawin	412581258-141-C Black Howk1C-COVR.dgn	DRAWN	~	D.R.C.	REVISED	-	
	PLOT SCALE = 48.8888 '/ in.	CHECKED	-	R.H.D.	REVISED	-	
Sefault	PLOT DATE = 12/21/2015	DATE	-	DEC. 18. 2015	REVISED	-	

	SUR	AMARY OF O	UANTITIES	
	BLACK HA	WK STATE	HISTORICAL SITE	
SCALE: N/A	SHEET 2	OF 18 SHEET	S STA, N/A	TO STA. N/A

	F.A. SECTION	COUNTY	TOTAL SHEETS	SHEET NO.
	PARK ROADS 2016-01	ROCK ISLAND	18	2
.,		CONTRACT	NO. 4	6398
	HLINOIS FEO. A	ID PROJECT		

		<u> </u>	<sub></sub>	100% STATE
CODE NO.	ITEM	UNIT	TOTAL QUANTITY	0005 S.N.
V0004 490	PRECAST CONCRETE PARKING BLOCK	EACH	12	12
X0301430	PRECAST CONORETE PARRING BEGOR			
X0322329	TIMBER CURB REMOVAL	FOOT	153.7	153.7
X0327308	PARKING LOT SEAL COAT	GALLON	3148	3148
X2020410	EARTH EXCAVATION (SPECIAL)	CU YD	87,4	87.4
X4402400	CURB REMOVAL (SPECIAL)	FOOT	63.9	63.9
X6024242	INLETS, SPECIAL, NO. 1	EACH	1	· terr
X6024244	INLETS, SPECIAL, NO. 2	EACH	1	1
X6340205	GUARD POSTS REMOVAL	EACH	6	6
X7010216	TRAFFIC CONTROL AND PROTECTION, (SPECIAL)	LSUM	1	1
X7240600	REMOVE AND RE-ERECT EXISTING SIGN	EACH	10	10
Z0007430	TEMPORARY SIDEWALK	SQFT	168.2	168.2
			1	1

## . SPECIALTY ITEMS

## **GENERAL NOTES**

- SPECIFICATIONS SHALL BE THE "STANDARD SPECIFICATIONS FOR ROAD AND BRIDGE CONSTRUCTION" ADOPTED JAN. 1, 2012.
- 2 ALL ELEVATIONS ARE REFERENCED TO ELEVATIONS ESTABLISHED BY VASCONCELLES ENGINEERING CORP.
- 3 EXCESS DIRT FROM CONSTRUCTION OPERATIONS OR UNSUITABLE FILL MATERIAL MUST BE STORED ON SITE AT A LOCATION TO BE DETERMINED BY THE SITE PERSONEL. MEETING THE REQUIREMENTS OF ART. 202.03.
- THE CONTRACTOR SHALL ASSUME COMPLETE RESPONSIBLITY FOR JOB SITE CONDITIONS DURING THE COURSE OF CONSTRUCTION INCLUDING SAFETY OF ALL PERSONS AND PROPERTY. THAT THIS REQUIREMENT SHALL APPLY CONTINUOUSLY AND NOT BE LIMITED TO NORMAL WORKING HOURS, AND THAT THE CONTRACTOR SHALL DEFEND, IDEMNIFY, AND HOLD THE OWNER AND THE ENGINEER HARMLESS FROM ANY AND ALL LIABILITY, REAL OR ALLEGED, IN CONNECTION WITH THE PERFORMANCE OF WORK ON THIS PROJECT, EXCEPTING FOR LIABILITY ARISING FROM THE SOLE NEGLIGENCE OF THE OWNER OR THE ENGINEER.
- 5 WHERE SECTIONS STONES OR PROPERTY MARKERS ARE ENCOUNTERED. THE ENGINEER SHALL BE NOTIFIED BEFORE SUCH STONES OR MARKERS ARE REMOVED. THE CONTRACTOR SHALL PROTECT AND PRESERVE ALL PROPERTY MARKERS UNTIL AN OWNER OR AUTHORIZED SURVEYOR HAS WITNESSED OR REFERENCED THEIR LOCATION.
- 6 ALL CONSTRUCTION LAYOUT SHALL BE THE RESPONSIBILITY OF THE CONTRACTOR.
- THE FINAL TOP FOUR INCHES OF SOIL IN ANY RIGHT-OF-WAY AREA DISTURBED BY THE CONTRACTOR MUST BE CAPABLE OF SUPPORTING VEGETATION. THE SOIL MUST BE FROM THE A HORIZON (ZERO TO 2' DEEP) OF SOIL PROFILES OF LOCAL SOILS. THE COST OF THIS WORK SHALL BE INCLUDED IN THE UNIT PRICES BID AND NO ADDITIONAL COMPENSATION WILL BE ALLOWED.
- 8 ALL BORROW/WASTE/USE SITES MUST BE APPROVED BY THE DEPARTMENT PRIOR TO REMOVING ANY MATERIAL FROM THE PROJECT OR INITIATING ANY EARTHMOVING ACTIVITIES, INCLUDING TEMPORARY STOCKPILING OUTSIDE THE LIMITS OF CONSTRUCTION.
- 9 THE CONTRACTOR SHALL SEED ALL DISTURBED AREAS WITHIN THE PROJECT LIMITS. SEEDING CLASS 4 OR 2A SHALL BE USED. EXCEPT IN FRONT OF PROPERTIES WHERE THE GRASS WILL BE MOWED, THEN USE SEEDING CLASS 1. CLASS 2A SHALL BE USED ON FRONT SLOPES AND DITCH BOTTOMS. CLASS 4 SHALL BE USED BEHIND TYPE A GUTTER. ON ALL BACKSLOPES ABD AREAS BEHIND THE BACKSLOPE, AND BEYOND THE TOE OF FRONT SLOPE ON FILL SECTIONS WITHOUT DITCHES. THIS WORK WILL BE INCLUDED IN THE CONTRACT UNIT PRICE PER CUBIC YARD FOR "EARTH EXCAVATION (SPECIAL)."
- 10 FERTILIZER SHALL BE APPLIED TO ALL DISTURBED AREAS AND INCORPORATED INTO THE SEEDBED PRIOR TO SEEDING OR PLACEMENT OF SOD AT THE RATE SPECIFIED IN SECTIONS 250 AND 252 OF THE STANDARD SPECIFICATIONS. THIS WORK SHALL BE INCLUDED IN THE COST OF "EARTH EXCAVATION (SPECIAL)."
- MULCH METHOD II SHALL BE APPLIED OVER ALL SEEDED AREAS.

  THIS SHALL BE INCLUDED IN THE COST OF THE "EARTH EXCAVATION (SPECIAL)."

	USER NAME « Qontole 1\258\258-141-C Block Hork\C-COVA.dgn	DESIGNED -	R.H.D./D.R.C. D.R.C.	REVISED -	 STATE OF ILLINOIS	SUMM	ARY OF QU Black		
	PLDT SCALE = 40,0000 '/ in.	CHECKED -	R,H,D,	REVISED -	 DEPARTMENT OF TRANSPORTATION	SCALE: N/A	SHEET 3	0F	18 51
Oefault	PLOT DATE > 12/22/2816	DATE -	DEC. 18. 2015	REVISEO -					

				TOTAL	SHEET
IARY OF QUANTITIES (CONTINUED) & GENERAL NOTES	RTE.	SECTION	COUNTY	TOTAL	NO.
		PARK ROADS 2016-01	ROCK ISLAND	18	3
BLACK HAWK STATE HISTORICAL SITE			CONTRACT	NO.	16398
SHEET 3 OF 18 SHEETS STA. N/A TO STA. N/A		ILLINOIS FED. A	D PROJECT		

					PA'	VING SCHEDULE								
	SUBBASE	AGGREGATE	AGGREGATE	INCIDENTAL	PC CONC	PC CONC		PC CONC			COMB	COMB	PARKING LOT	EARTH
	GRANULAR	BASE CRSE	BASE CRSE	H.M.A.	PAVEMENT	PAVEMENT	PAVEMENT	SIDEWALK	DETECTABLE	CRACK	CURB & GUTR	CURB & GUTR	SEAL	EXCAVATION
LOCATION	TYPE B 4"	TY. B, 4"	TY. B, 6"	SURFACING	6"	8"	FABRIC	5 INCH	WARNINGS	FILLING	TY M-4.18	TY M-4.24	COAT	(SPECIAL)
	SQ YD	SQ YD	SQ YD	TON	SQ YD	SQ YD	SQ YD	SQ FT	SQ FT	POUND	FOOT	FOOT	GALLON	CUYD
SINGING BIRD LOT										1433			601	
SAUK FOX LOT										1739			654	
MUSEUM WEST LOT										2505			887	
MUSEUM EAST LOT										1142			416	
ROCK RIVER LOT										1464			590	
2+92.53, 64.74' RT to 2+93.75, 100.72' RT									72.1					
2+96.08, 127.94 to 2+95.48, 132.90' RT									9.4					
2+97.53, 64.53' RT to 3+07.37, 134.82' RT	54.5							490.1						13.6
20+72.08, 51.16' RT to 22+39.15, 41.65' RT	136.7							1230.7						
20+89.40, 36.33' RT to 22+39.35, 25.42' RT												153.8		
21+17.39, 39.47' RT to 22+34.41, 34.82' RT									229.3					
21+25.05, 60.68' LT to 21+69.64, 39.77' LT			166.1	37.2										68.6
21+90.01, 45.55' RT to 22+30.54, 45.93' RT														5.2
30+16.26, 0.0' RT to 30+91.11, 0.0' RT		291.1			291.1									
30+19.02, 15.08' LT to 30+30.28, 19.98' LT		7.7				7.7	7.7							
30+31.63, 13.34' LT to 30+71.31, 31.77' LT											56.6			
40+74.76, 25.35' RT to 41+26.19, 25.35' RT									102.9					
TOTA	L= 191.2	298.8	166.1	37.2	291.1	7.7	7.7	1720.8	413.7	8283	56.6	153.8	3148	87.4

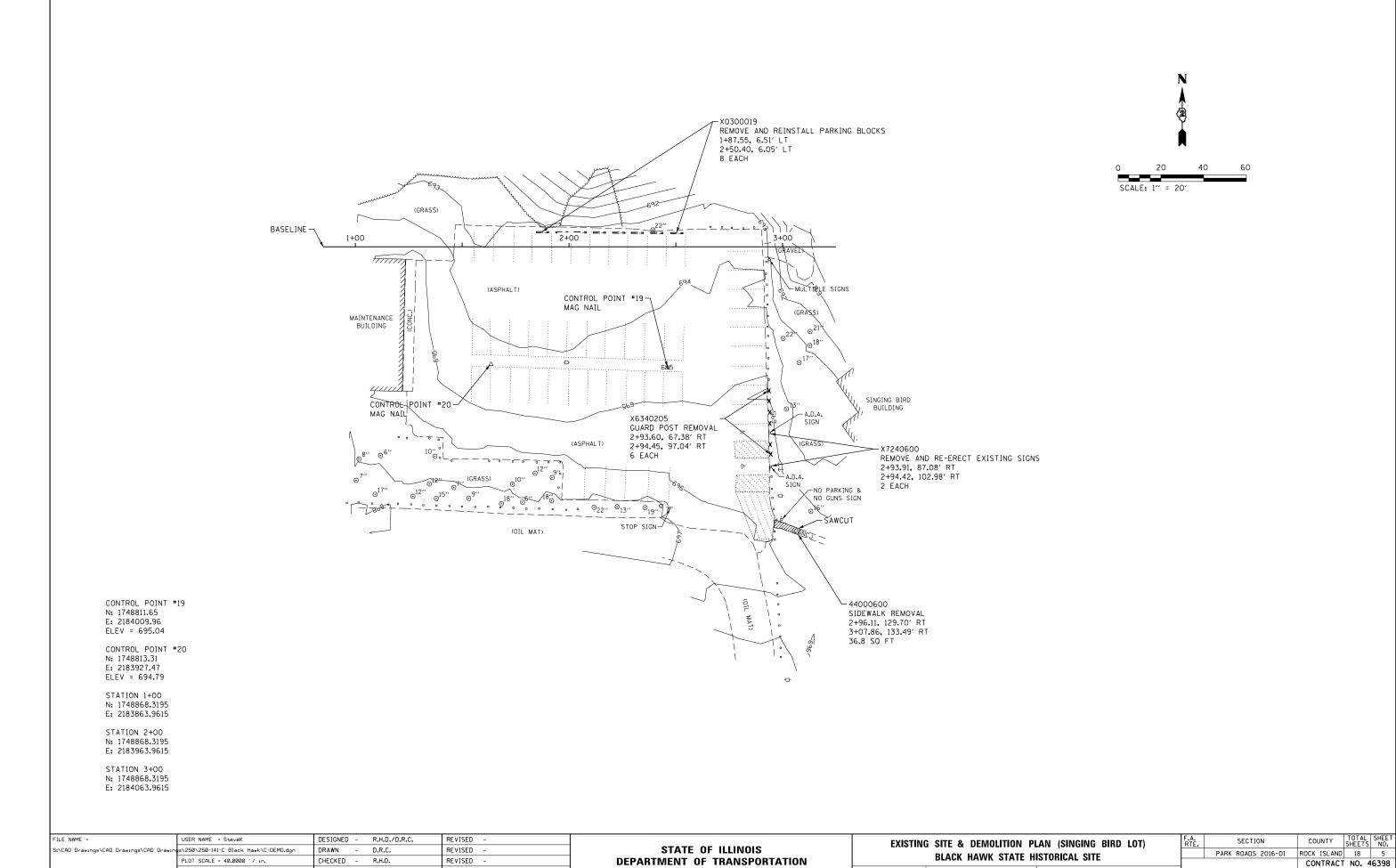
					MISCELLANE	OUS ITEMS							
		TOPSOIL		END	STRM SEWR	MH, TY. A		PRECAST	INLETS	INLETS	TRAF CNTRL		
	TRENCH	FURNISH	INLET	SECTIONS	CLASS B	4' DIA., TY 1 F		CONC.	SPECIAL	SPECIAL	& PROTECTN	TEMPORARY	CONSTRUCTION
LOCATION	BACKFILL	& PLACE	FILTERS	12"	TY 1, 12"	CLOSED LID	MOBILIZATION	P. BLOCKS	No. 1	No. 2	(SPECIAL)	SIDEWALK	LAYOUT
	CU YD	SQ YD	EACH	EACH	FOOT	EACH	LSUM	EACH	EACH	EACH	LSUM	SQ FT	LSUM
ENTIRE SITE							1				1		1
1+51.20, 7.23' LT to 2+68.18, 5.00' LT								5					
2+01.57, 115.66' RT to 2+37.59, 116.34' RT								5					
2+89.91, 69.32' RT to 2+90.47, 87.31' RT								2					
20+55.71, 28.45' RT to 20+75.51, 19.41' RT		11.8											
21+90.01, 45.55' RT to 22+30.54, 45.93' RT		18.7										168.2	
22+17.48, 38.27' RT			1						1				
22+17.48, 38.27' RT to 22+38.97, 36.86' RT	3.0												
22+17.48, 38.27' RT to 22+42.42, 36.63' RT					22.0								
22+38.45, 29.34' RT			1							1			
22+38.45, 29.34' RT to 22+39.94, 32.08' RT	0.2												
22+38.45, 29.34' RT to 22+42.42, 36.63' RT					5.3								
22+42.42, 36.63' RT						1							
22+42.42, 36.63' RT to 23+07.42, 32.36' RT	-		-		63.1								
23+07.42, 32.36' RT				1									
TOTAL =	3.2	30.5	2	1	90.4	1	1	12	1	1	1	168.2	1

				REMO	OVAL SCHEDUL	E			×		
				COMB.		REMOVAL	REMOVE &	TIMBER	CURB	GUARD	REMOVE &
		TREE	PAVEMENT	CURB & GUTR	SIDEWALK	POLE	REINSTALL	CURB	REMOVAL	POST	RE-ERECT
LOCATION	R	REMOVAL	REMOVAL	REMOVAL	REMOVAL	FOUNDATION	P. BLOCKS	REMOVAL	(SPECIAL)	REMOVAL	EXIST. SIGNS
		UNITS	SQ YD	FOOT	SQ FT	EACH	EACH	FOOT	FOOT	EACH	EACH
1+87.55, 6.51' LT to 2+50.40, 6.05' LT							8				
2+93.60, 67.38' RT to 2+94.45, 97.04' RT										6	
2+93.91, 87.08' RT to 2+94.42, 102.98' RT											2
2+96.11, 129.70' RT to 3+07.86, 133.49' RT					36.8						
10+93.29, 39.78' LT to 11+09.22, 40.40' LT											2
11+87.46, 22.43' RT											1
20+49.88, 22.82' LT to 20+58.67, 7.65' LT											2
20+55.71, 28.45' RT to 20+75.51, 19.41' RT					106.2						
20+68.03, 8.20' RT											1
20+73.51, 56.42' RT to 22+35.30, 44.32' RT					1270.8						
20+89.40, 36.33' RT to 22+41.32, 26.66' RT				153.8							
21+25.05, 60.68' LT to 21+69.64, 39.77' LT								153.7			
21+56.44, 51.95' LT		7									
22+32.49, 69.28' LT						1					
30+16.26, 0.0' RT to 30+91.11, 0.0' RT			300.7								
30+26.59, 9.89' LT to 30+70.82, 33.57' LT									63.9		
40+59.59, 71.96' LT to 41+21.07, 84.45' LT							7				
41+08.17, 24.85' RT to 41+53.10, 23.03' RT							5				
41+66.59, 61.21' LT to 41+88.02, 5.29' RT							8				
51+04.91, 47.13' RT to 51+93.58, 38.50' RT							10				
51+11.99, 88.82' RT to 51+91.38, 85.77' RT							8				
51+12.69, 90.83' RT											1
51+18.05, 25.56' RT to 51+90.08, 24.78' RT							8				
51+67.95, 27.18' LT					•						1
	TOTAL =	7	300.7	153.8	1413.8	1	54	153.7	63.9	6	10

PAVEMENT MAR	KING SCHEDULE		
	PNT PVMT	PNT PVMT	PNT PVMT
	MARKING	MARKING	MARKING
LOCATION	LTRS & SYMB	LINE 4"	LINE 6"
	SQ FT	FOOT	FOOT
SINGING BIRD LOT		1799.8	270.6
SAUK FOX LOT	·	1334.1	394.7
MUSEUM WEST LOT		3381.8	829.0
STAFF PARKING LOT		74.0	
MUSEUM EAST LOT		1443.2	379.6
ROCK RIVER LOT		1525.1	454.6
HANDICAPPED SYMBOLS (SINGING BIRD LOT)	6.2		
HANDICAPPED SYMBOLS (SAUK FOX LOT)	9.3		
HANDICAPPED SYMBOLS (MUSEUM WEST LOT)	12.4		
HANDICAPPED SYMBOLS (MUSEUM EAST LOT)	6.2		
HANDICAPPED SYMBOLS (ROCK RIVER LOT)	6.2		
THROUGH ARROW (MUSEUM WEST LOT)	71.5		
THROUGH ARROW (MUSEUM EAST LOT)	45.5		
2 ARROW COMBINATION (MUSEUM WEST LOT)	14.7		
TOTAL	= 172.0	9558.0	2328.5

FILE NAME =	USER NAME = SteveK	DESIGNED	-	R.H.D./D.R.C.	REVISED -
S:\CAD Drawings\CAD Drawings\CAD Drawings\250\250-141-C Black Hawk\C-COVR.dgn			-	D.R.C.	REVISED -
	PLOT SCALE = 40.0000 '/ in.	CHECKED	-	R.H.D.	REVISED -
Default	PLOT DATE = 12/21/2015	DATE	-	DEC. 18, 2015	REVISED -

I	SCHEDULE OF QUANTITIES	F.A. RTE.	SECTION	COUNTY	TOTAL SHEE	
ı	BLACK HAWK STATE HISTORICAL SITE		PARK ROADS 2016-01	ROCK ISLAND	18	4
I	DEAGN HAVIN STATE HISTORICAL SITE			CONTRACT	NO. 4	16398
ı	SCALE: N/A   SHEET 4 OF 18 SHEETS   STA. N/A TO STA. N/A		ILLINOIS FED. A	D PROJECT		



DATE

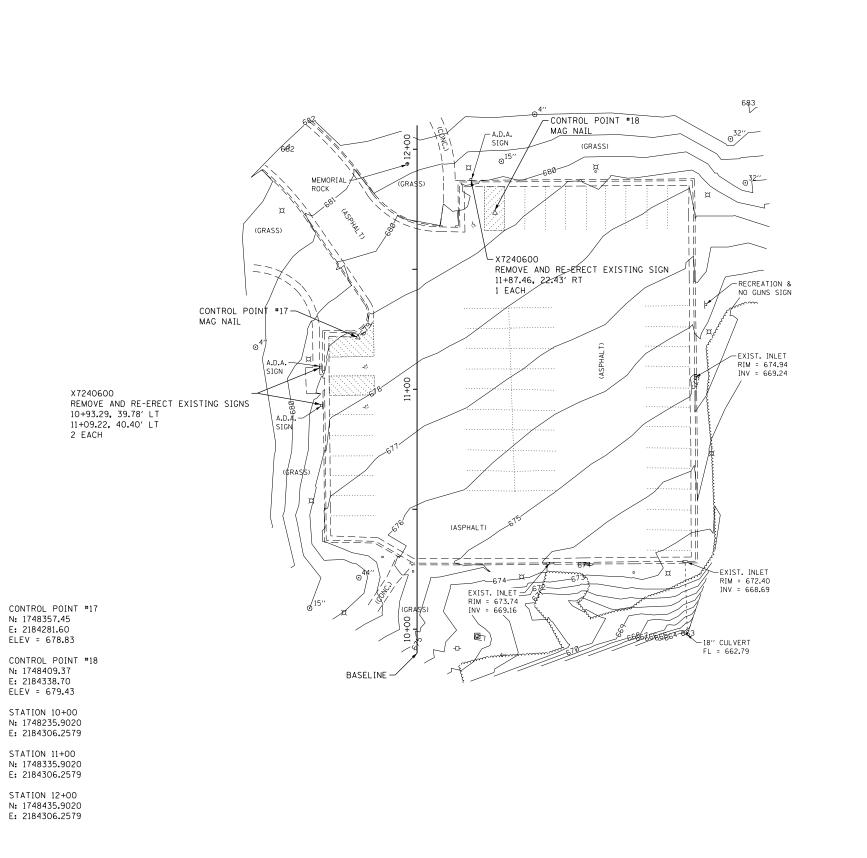
PLOT DATE = 12/21/2015

- DEC. 18, 2015

REVISED

SCALE: 1" = 20' SHEET 5 OF 18 SHEETS STA. N/A

TO STA. N/A



DESIGNED - R.H.D./D.R.C.

R.H.D.

DEC. 18, 2015

DRAWN - D.R.C.

CHECKED -

DATE

USER NAME = SteveK

PLOT DATE = 12/21/2015

S:\CAD Drawings\CAD Drawings\CAD Drawings\250\250-141-C Black Hawk\C-DEMO.dgn

REVISED

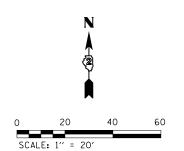
REVISED

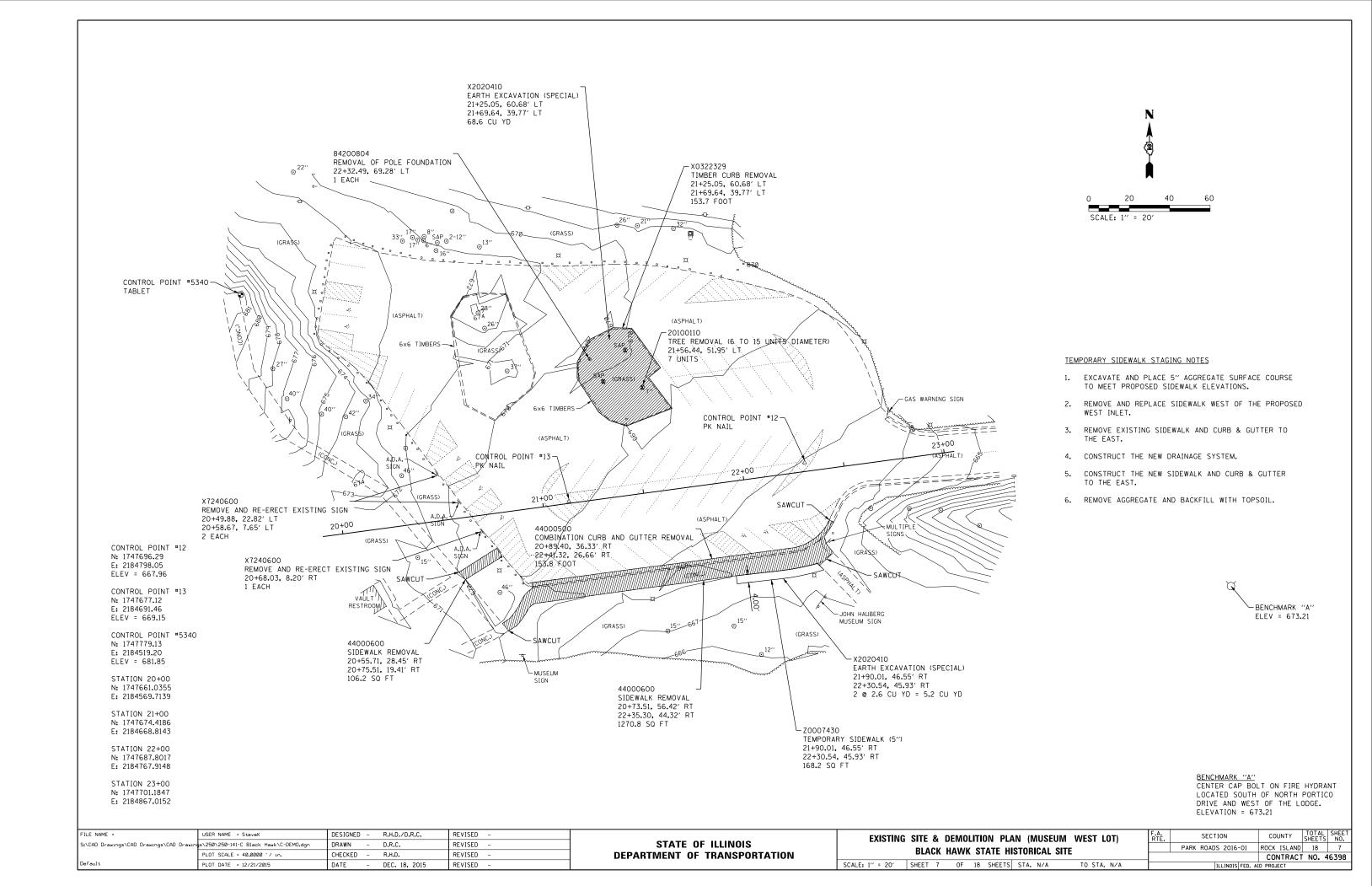
REVISED

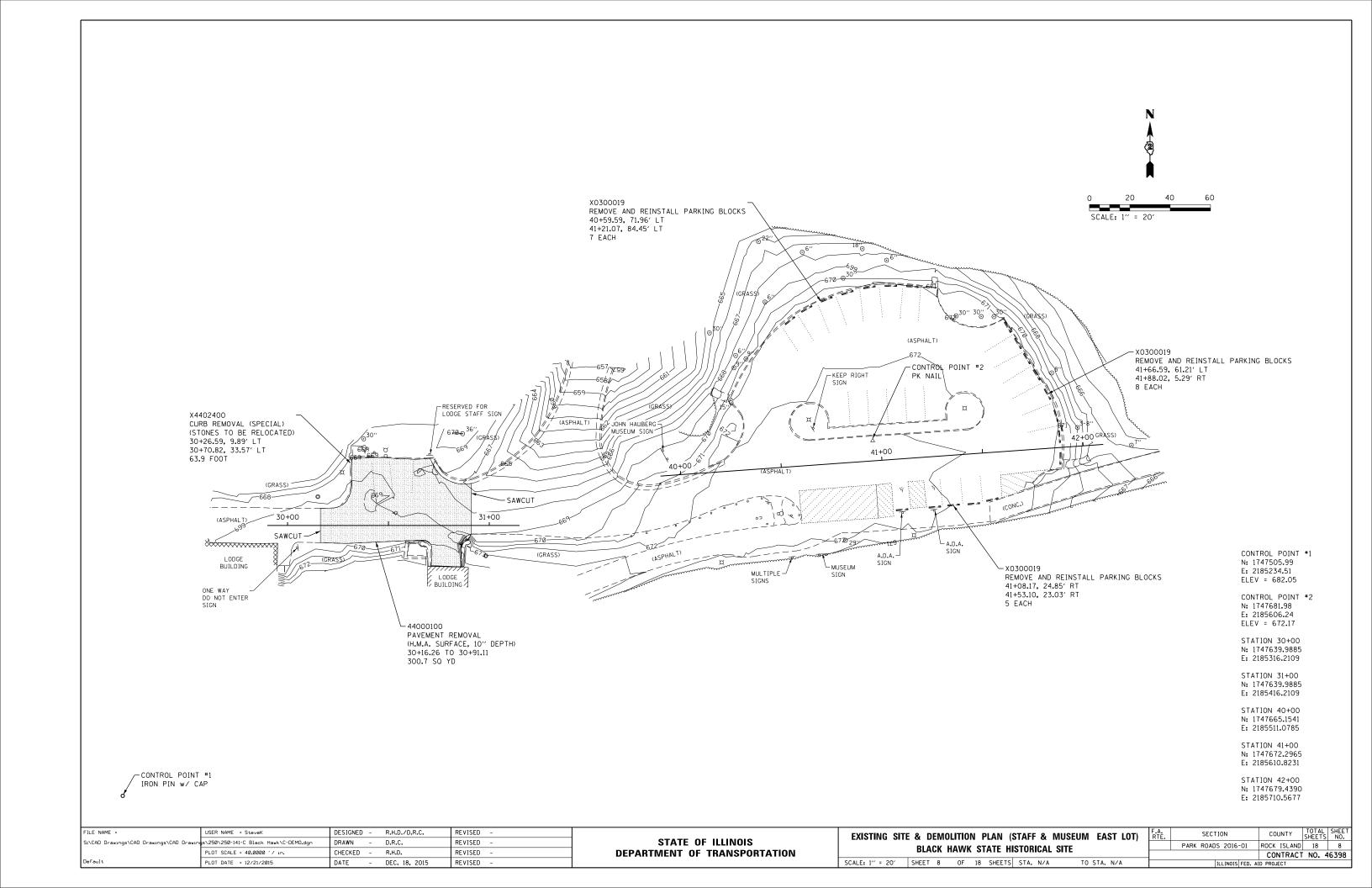
REVISED

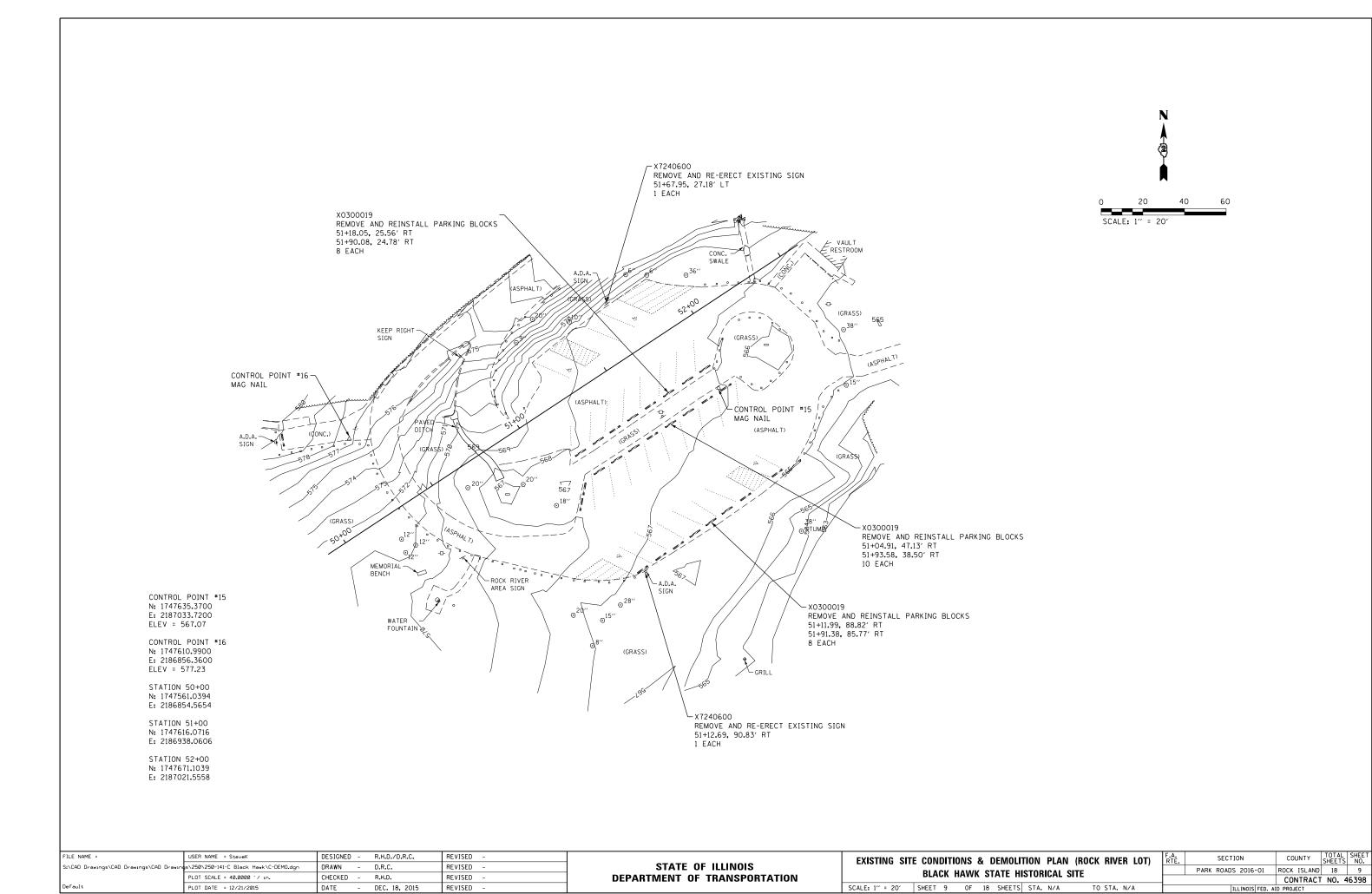
STATE OF ILLINOIS

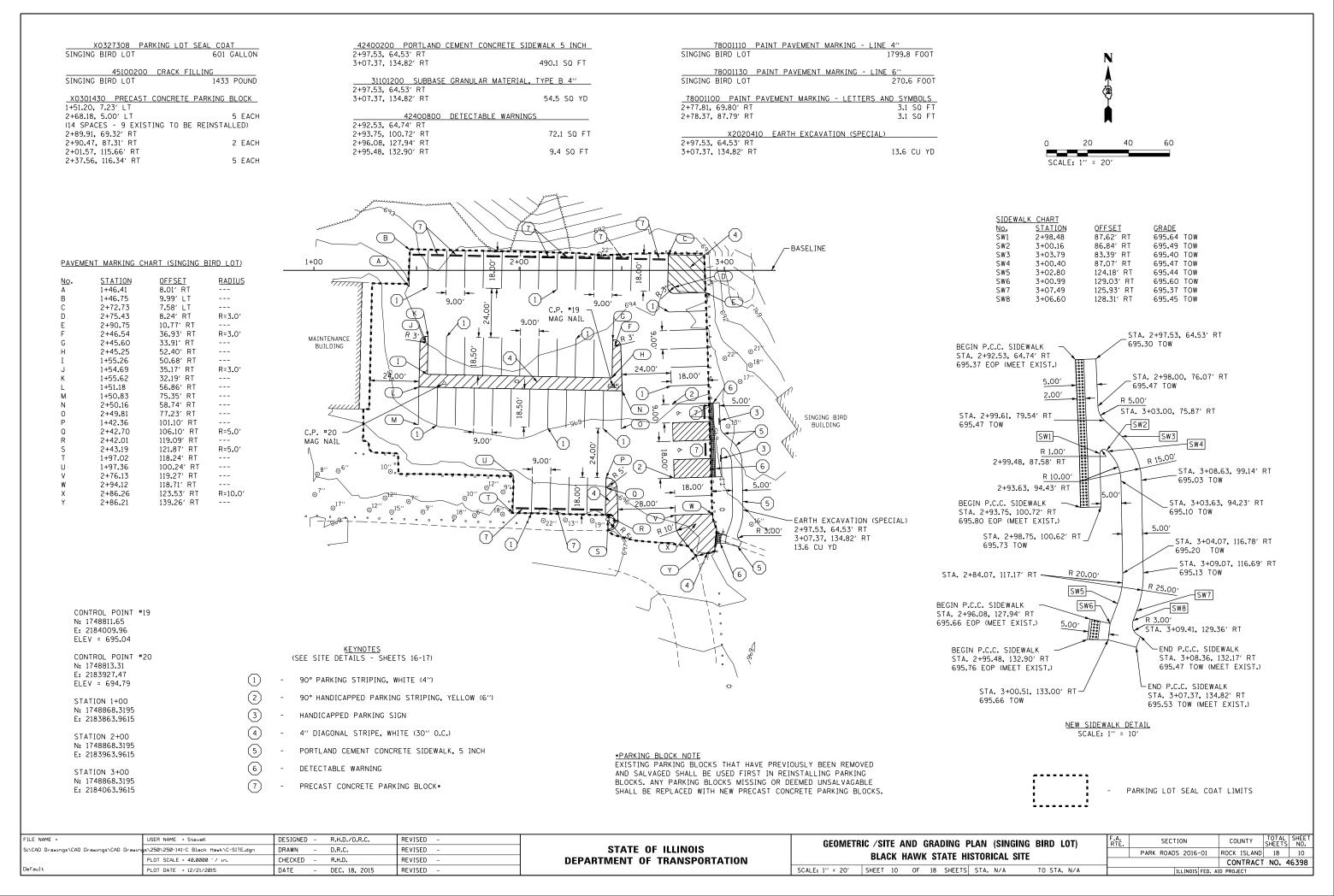
**DEPARTMENT OF TRANSPORTATION** 











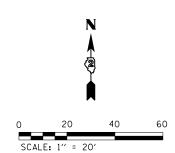
X0327308 PARKING LOT SEAL COAT
SAUK FOX LOT 654 GALLON

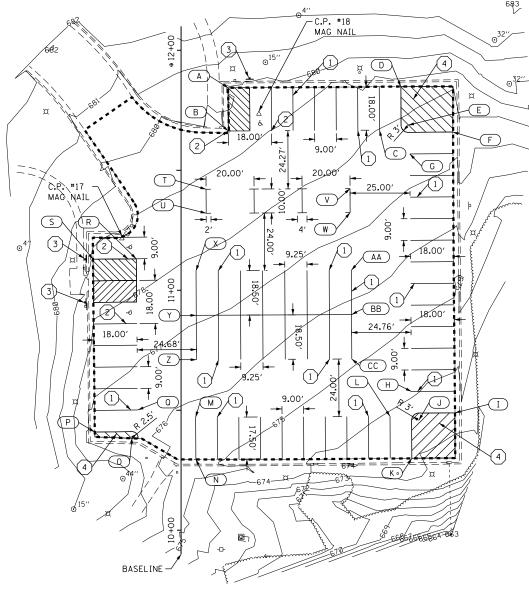
A5100200 CRACK FILLING
SAUK FOX LOT 1739 POUND

78001110 PAINT PAVEMENT MARKING - LINE 4"
SAUK FOX LOT 1334.1 FOOT

78001130 PAINT PAVEMENT MARKING - LINE 6"
SAUK FOX LOT 394.7 FOOT

78001100 PAINT PAVEMENT MARKING - LETTERS AND SYMBOLS
10+90.65, 21.26' LT
11+17.94, 21.17' LT
11+69.32, 32.90' RT
3.1 SO FT





PAVEMENT MARKING CHART (ROCK RIVER LOT)

NO. A B C D E F G H I J K L M N O P O R S T U V W X Y Z A A B B B C D B B B C D B B B B B B B B B B	STATION 11+84.36 11+66.36 11+66.74 11+84.80 11+65.93 11+55.80 10+57.80 10+45.82 10+45.82 10+45.82 10+29.98 10+47.06 10+29.56 10+38.59 10+40.93 10+50.11 11+13.11 11+12.93 11+42.08 11+32.08 11+32.36 11+08.06 10+89.57 10+71.07 11+08.07	OFFSET 19.57' RT 19.68' RT 82.68' RT 91.57' RT 94.67' RT 113.24' RT 95.31' RT 96.04' RT 114.10' RT 99.08' RT 87.07' RT 6.16' RT 20.43' LT 35.96' LT 18.67' LT 18.67' LT 10.42' RT 10.42' RT 70.42' RT 70.46' RT 6.22' RT 6.31' RT 6.39' RT 70.97' RT 71.06' RT	RADIUS R=3' R=3' R=2.5'
CC	10+71.37	71 <b>.</b> 14′ RT	

CONTROL POINT \*17 N: 1748357.45 E: 2184281.60 ELEV = 678.83

CONTROL POINT #18 N: 1748409.37 E: 2184338.70 ELEV = 679.43

STATION 10+00 N: 1748235.9020 E: 2184306.2579

STATION 11+00 N: 1748335.9020 E: 2184306.2579

STATION 12+00 N: 1748435.9020 E: 2184306.2579 KEYNOTES
(SEE SITE DETAILS - SHEETS 16-17)

1) - 90° PARKING STRIPING, WHITE (4")

(2) - 90° HANDICAPPED PARKING STRIPING, YELLOW (6")

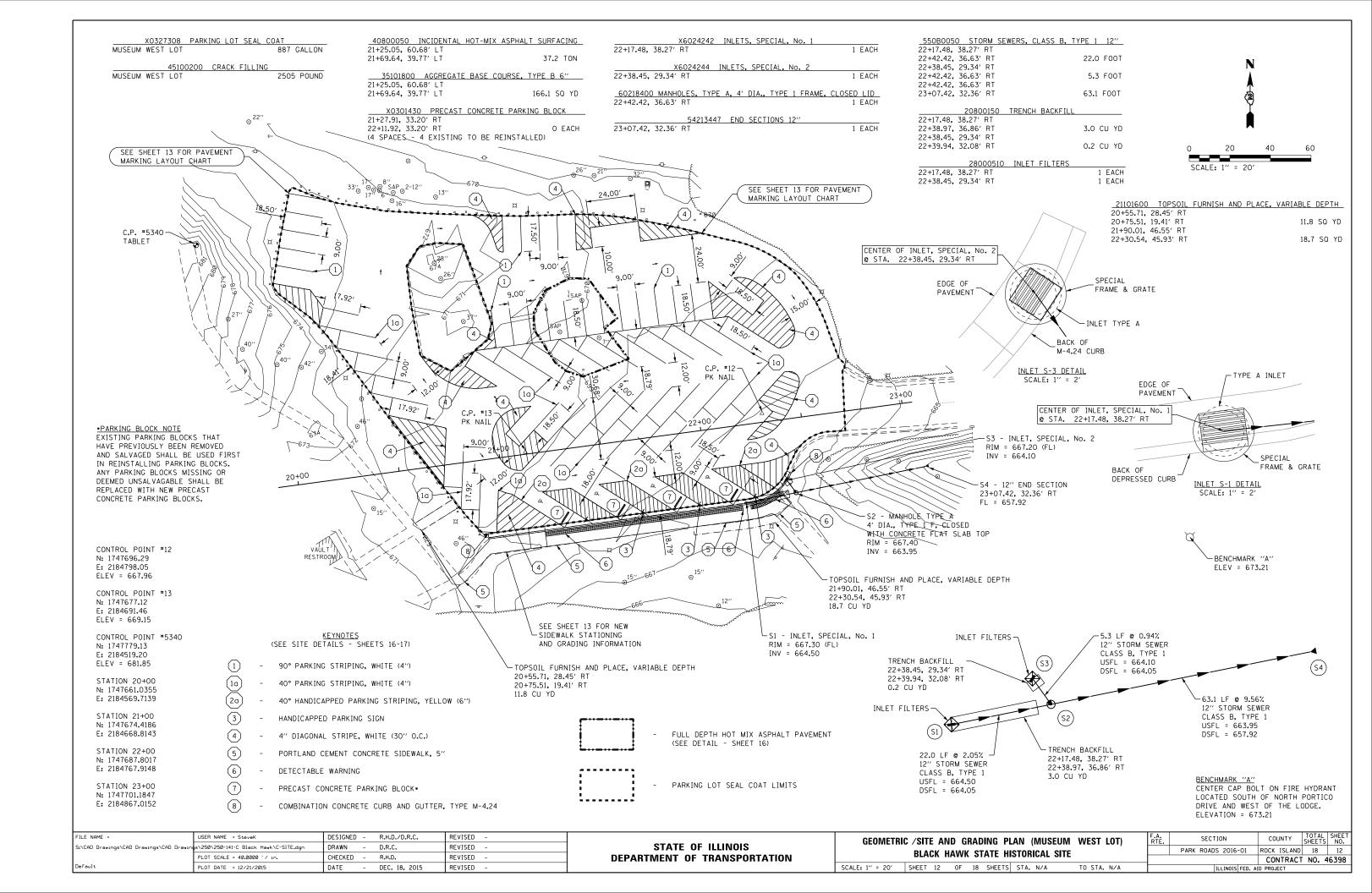
(3) - HANDICAPPED PARKING SIGN

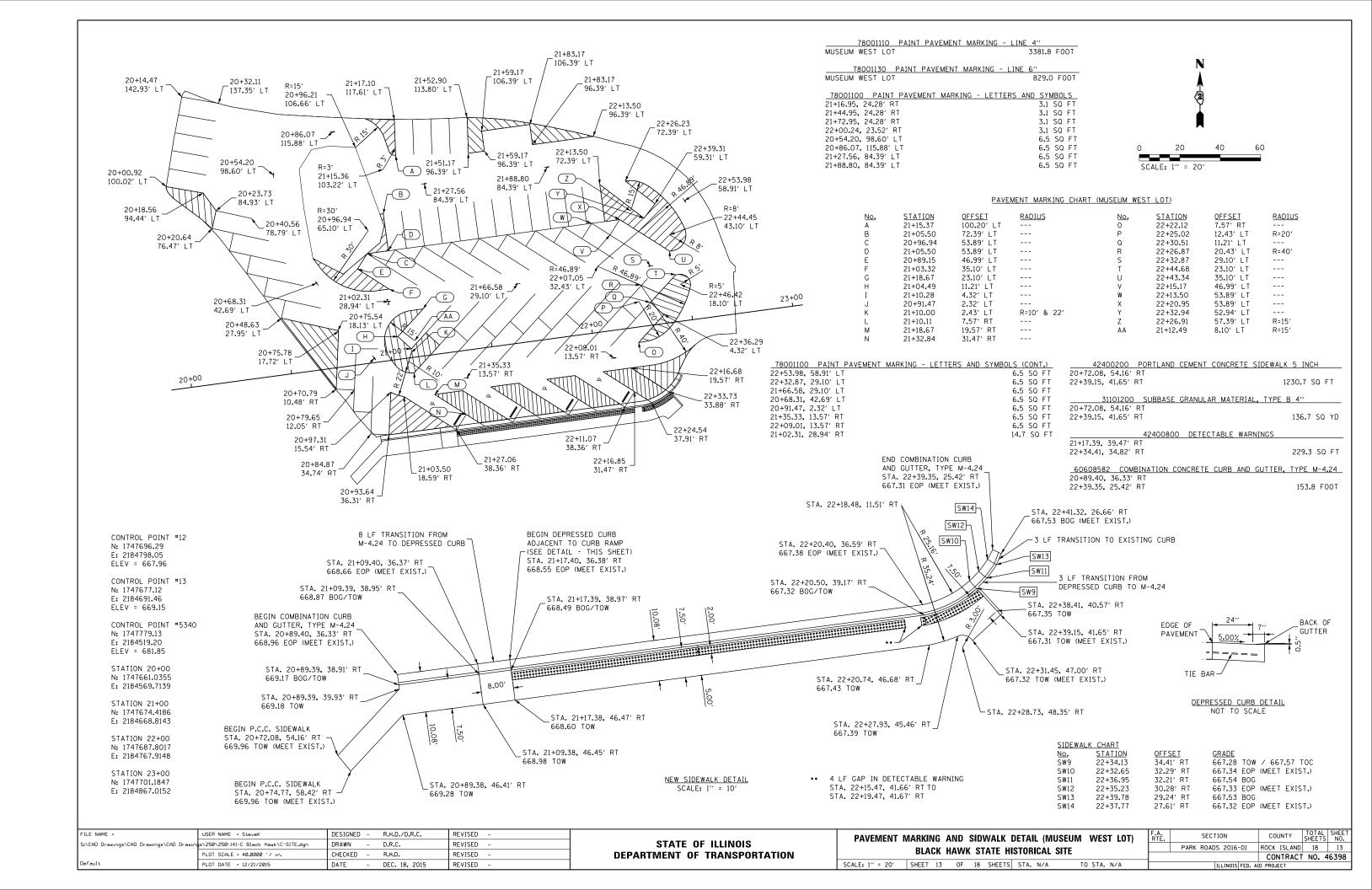
4" DIAGONAL STRIPE, WHITE (30" O.C.)

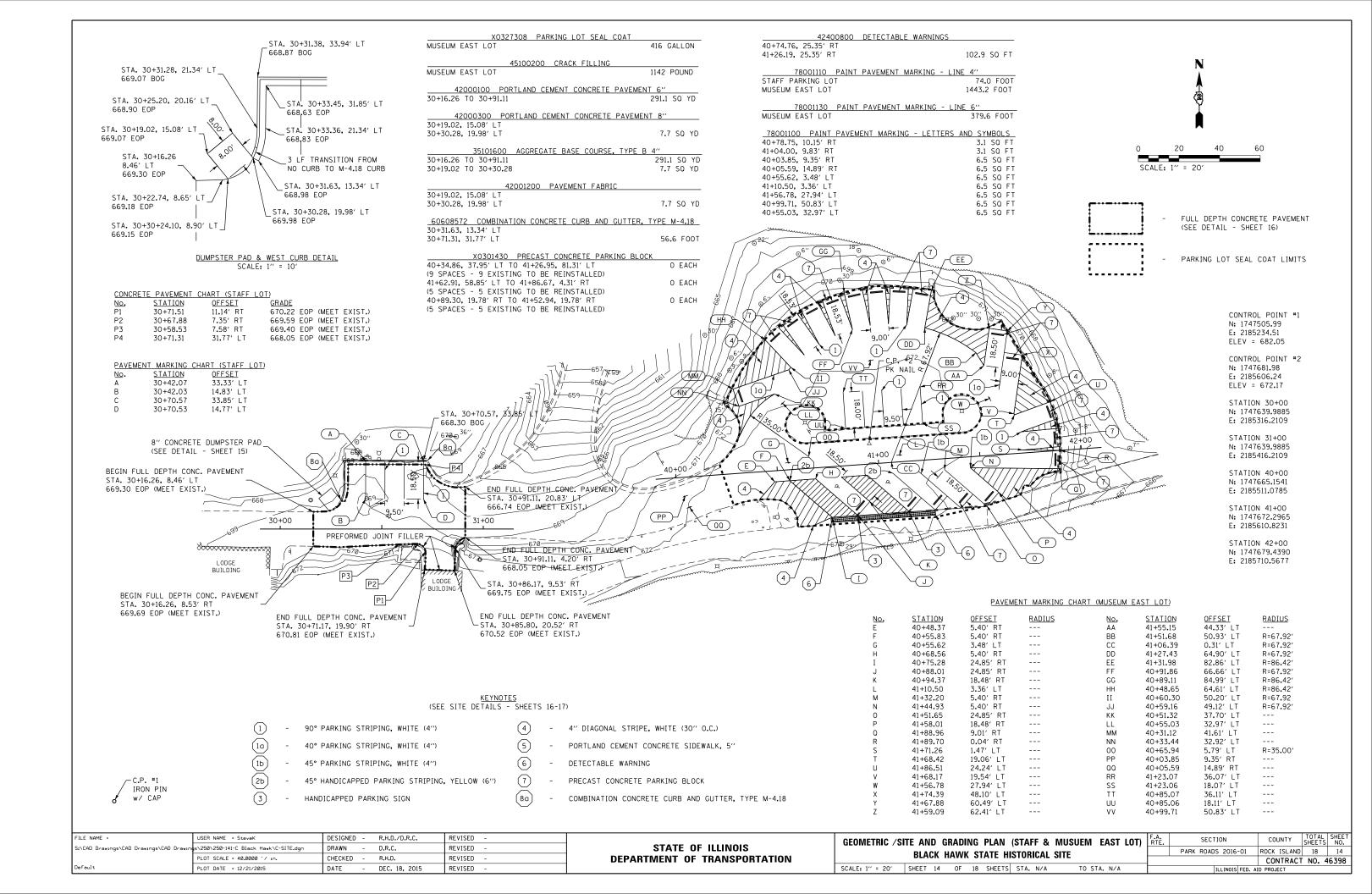


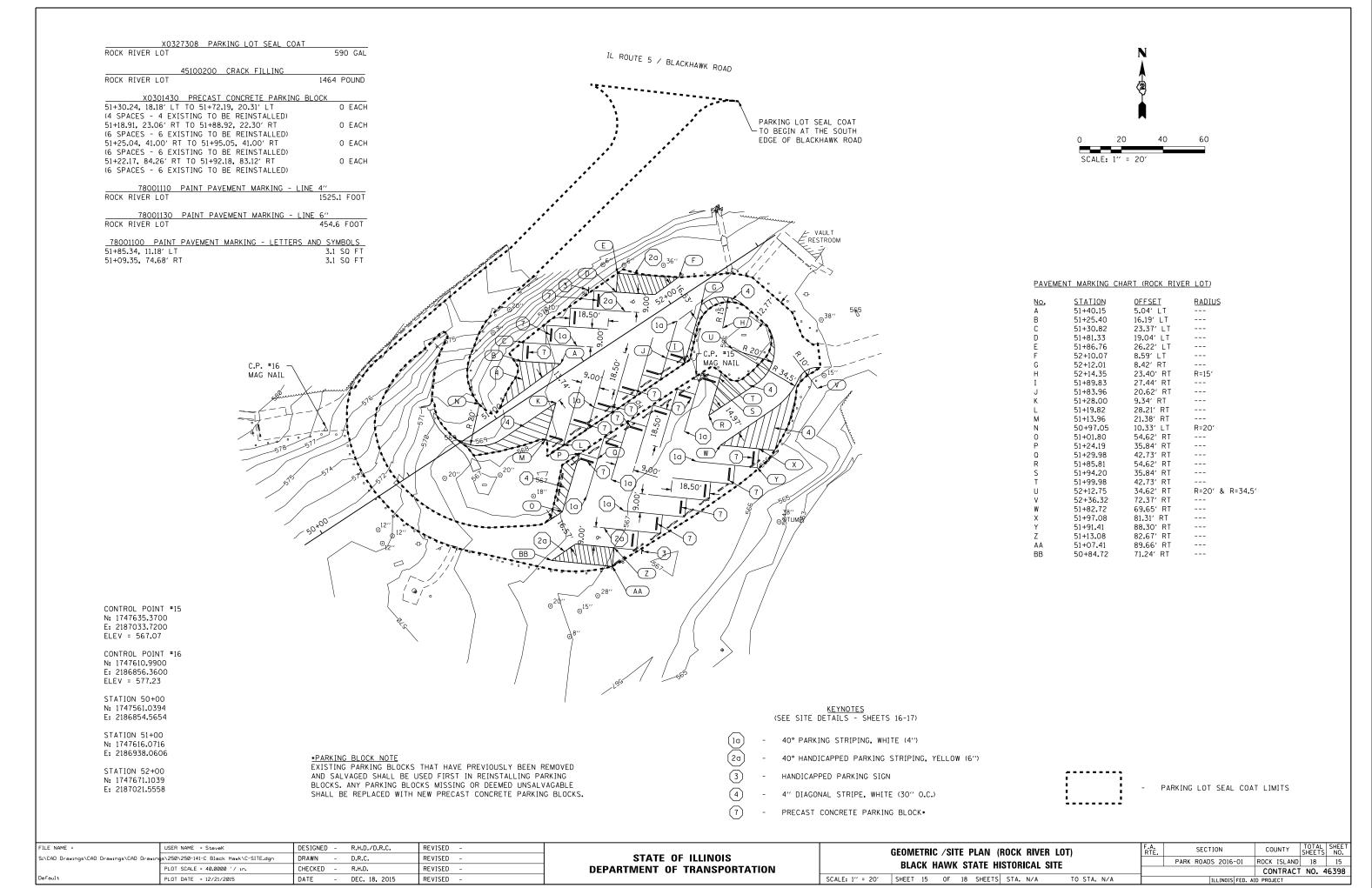
- PARKING LOT SEAL COAT LIMITS

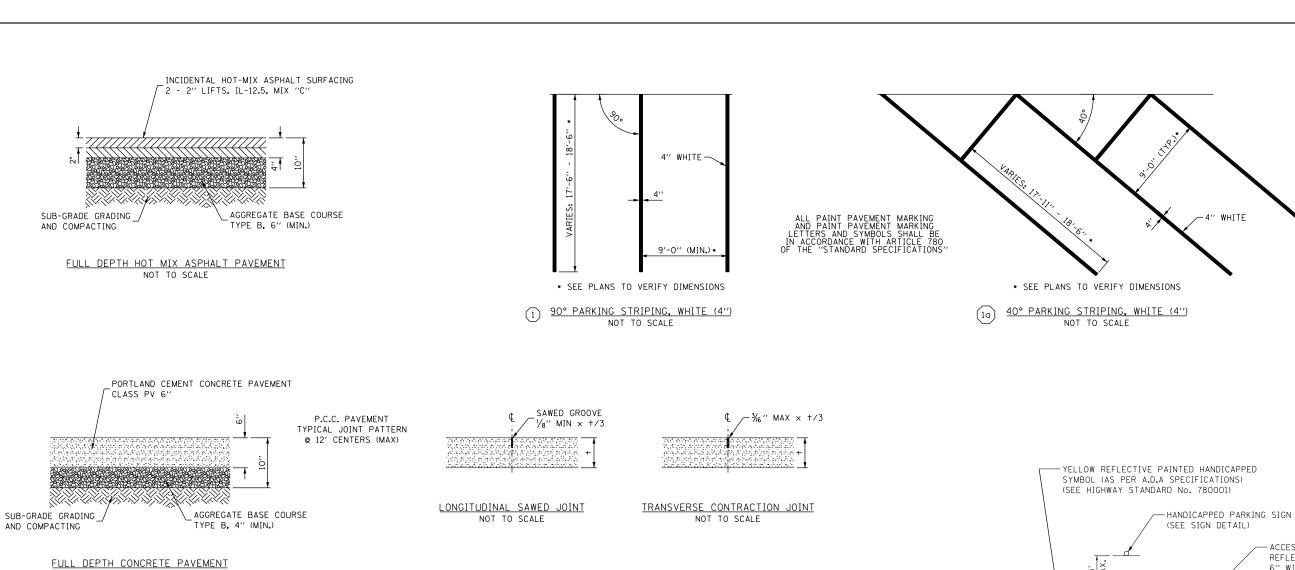
FI	LE NAME =	USER NAME = SteveK	DESIGNED - R.H.D./D.R.C.	REVISED -		GEOMETRIC /SITE PLAN (SAUK FOX LOT)	F.A. SECTION	COUNTY TOTAL SHEET
S:	\CAD Drawings\CAD Drawings\CAD Drawin	s\250\250-141-C Black Hawk\C-SITE.dgn	DRAWN - D.R.C.	REVISED -	STATE OF ILLINOIS	BLACK HAWK STATE HISTORICAL SITE	PARK ROADS 2016-01	ROCK ISLAND 18 11
		PLOT SCALE = 40.0000 ' / in.	CHECKED - R.H.D.	REVISED -	DEPARTMENT OF TRANSPORTATION	DEACH HAWN STATE HISTORICAL SITE		CONTRACT NO. 46398
De	efault	PLOT DATE = 12/21/2015	DATE - DEC. 18, 2015	REVISED -		SCALE: 1" = 20' SHEET 11 OF 18 SHEETS STA. N/A TO STA. N/A	ILLINOIS FED. AID	D PROJECT











NOT TO SCALE

PAVEMENT FABRIC-

SUB-GRADE GRADING

AND COMPACTING

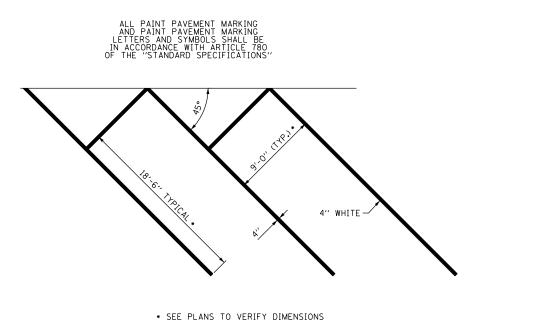
PORTLAND CEMENT CONCRETE PAVEMENT

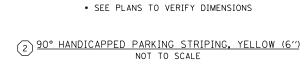
AGGREGATE BASE COURSE TYPE B, 4" (MIN.)

CLASS PV 8"

8" CONCRETE DUMPSTER PAD

NOT TO SCALE





18'-0" TYP. \*

9'-0" TYP.\*

-9'-0" TYP.\*

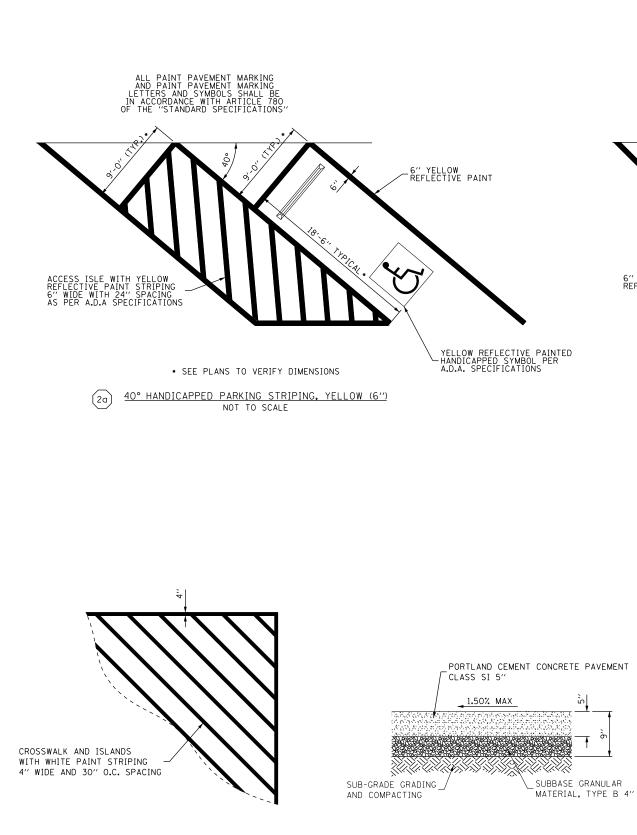
4" WHITE

-ACCESS ISLE WITH YELLOW REFLECTIVE PAINT STRIPING 6" WIDE WITH 24" SPACING

FILE NAME =	USER NAME = SteveK	DESIGNED - R.H.D./D.R.C.	REVISED -			TYPICAL SECTIONS AND SITE DETAILS	F.A.	SECTION	COUNTY TO	OTAL SHEET
S:\CAD Drawings\CAD Drawings\CAD Drawin	s\250\250-141-C Black Hawk\C-COVR.dgn	DRAWN - D.R.C.	REVISED -	STATE OF ILLINOIS	BLACK HAWK STATE HISTORICAL SITE			PARK ROADS 2016-01	ROCK ISLAND 1	18 16
	PLOT SCALE = 40.0000 '/ in.	CHECKED - R.H.D.	REVISED -	DEPARTMENT OF TRANSPORTATION					CONTRACT NO	10. 46398
Default	PLOT DATE = 12/21/2015	DATE - DEC. 18, 2015	REVISED -		SCALE: N/A SHEET 16 OF 18 SHEETS STA. N/A TO STA. N/A			ILLINOIS FED. A	ID PROJECT	

45° PARKING STRIPING, WHITE (4")

NOT TO SCALE

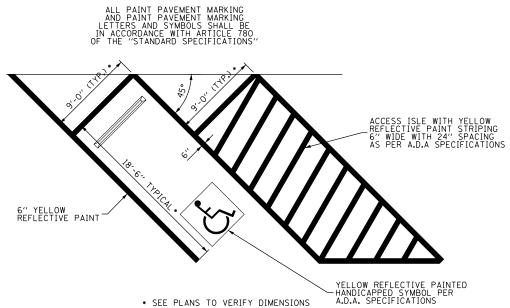


5 PORTLAND CEMENT CONCRETE SIDEWALK, 5"

NOT TO SCALE

4" DIAGONAL STRIPE, WHITE (30" O.C.)

NOT TO SCALE



45° HANDICAPPED PARKING STRIPING, YELLOW (6")

SEE DISTRICT 2 STANDARD No. 44.2 (SHEET No. 17)

3 HANDICAPPED PARKING SIGNS NOT TO SCALE

SEE DISTRICT 2 STANDARD No. 31.4 (SHEET No. 17)

SEE HIGHWAY STANDARD No. 606001-06

PLAN SYMBOL -

COMBINATION CONCRETE CURB AND GUTTER, TYPE M-4.24 NOT TO SCALE

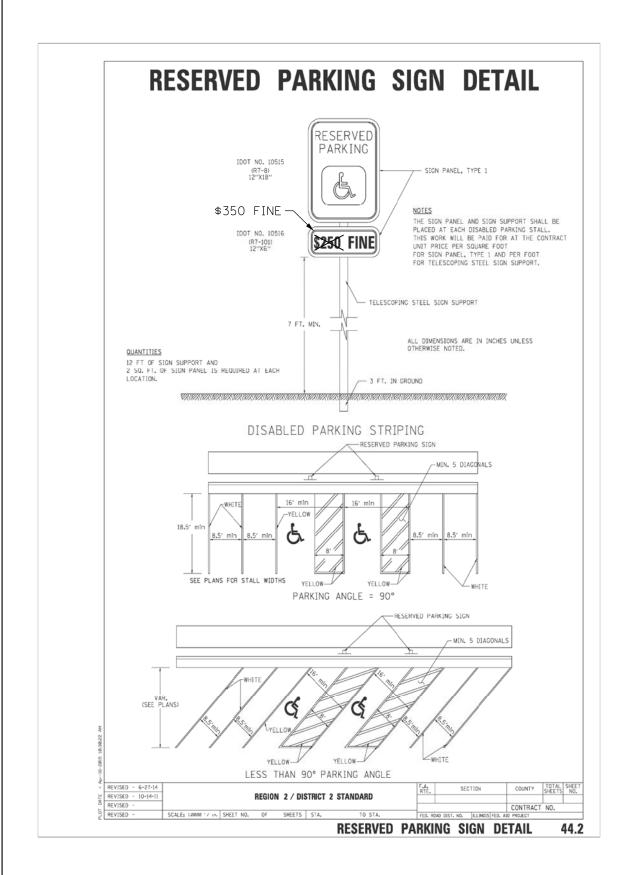
COMBINATION CONCRETE

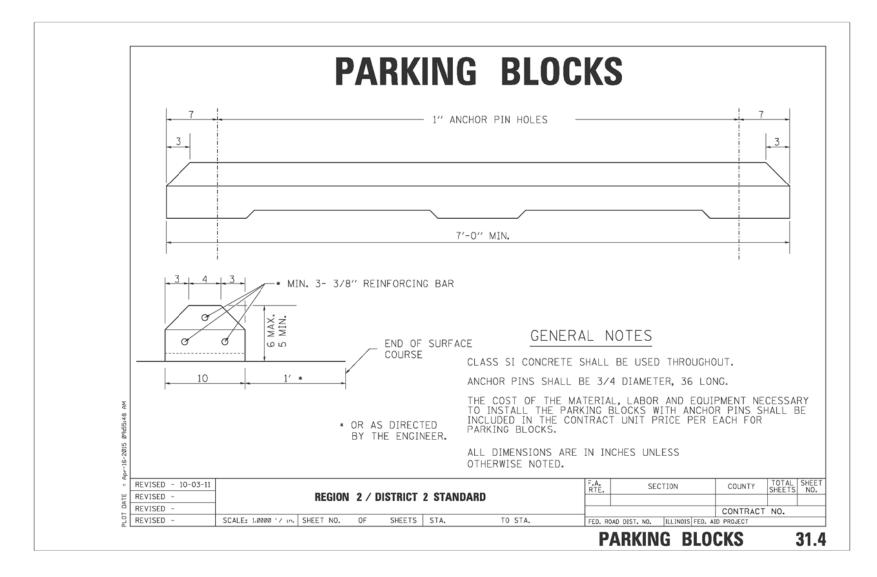
7 PRECAST CONCRETE PARKING BLOCK 6 DETECTABLE WARNING NOT TO SCALE NOT TO SCALE

CURB AND GUTTER, TYPE M-4.18 NOT TO SCALE

FILE NAME =	USER NAME = SteveK	DESIGNED - R.H.D./D.R.C.	REVISED -			SITE DETAILS (CONTINUED)	F.A.	SECTION	COUNTY TOTAL SHEET
S:\CAD Drawings\CAD Drawings\CAD Drawin	s\250\250-141-C Black Hawk\C-COVR.dgn	DRAWN - D.R.C.	REVISED -	STATE OF ILLINOIS	· · ·			PARK ROADS 2016-01	ROCK ISLAND 18 17
	PLOT SCALE = 40.0000 '/ in.	CHECKED - R.H.D.	REVISED -	DEPARTMENT OF TRANSPORTATION	BLACK HAWK STATE HISTORICAL SITE				CONTRACT NO. 46398
Default	PLOT DATE = 12/21/2015	DATE - DEC. 18, 2015	REVISED -		SCALE: N/A	SHEET 17 OF 18 SHEETS STA. N/A TO STA. N/A		ILLINOIS FED. A	AID PROJECT

SEE SPECIAL PROVISIONS





SECTION

TO STA. N/A

COUNTY

CONTRACT NO. 46398

PARK ROADS 2016-01 ROCK ISLAND 18 18