### 03-04-2016 LETTING ITEM 034

### INDEX OF SHEETS

1	COVER	₹ S	SHEET
~			

- GENERAL NOTES 2 SUMMARY OF QUANTITIES 3
- 4-6 WEED SPRAY SCHEDULES
- 7-8 GPS COORDINATES FOR WEEDS

FOR SPEEDS ≥ 45 MPH

701901-04 TRAFFIC CONTROL DEVICES

9-11 DETAILED LOCATION MAPS

### LIST OF ILLINOIS DOT HIGHWAY STANDARDS

701101-04	OFF-ROAD OPERATIONS MULTILANE, 15' (4.5 m) TO 24" (600 mm) FROM	
	PAVEMENT EDGE	
701106-02	OFF-ROAD OPERATIONS, MULTILANE, MORE THAN 15' (4.5 m) AWAY	
701426-07	LANE CLOSURE, MULTILANE INTERMITTENT OR MOVING OPERATION.	

**PROPOSED** 

# **HIGHWAY PLANS**

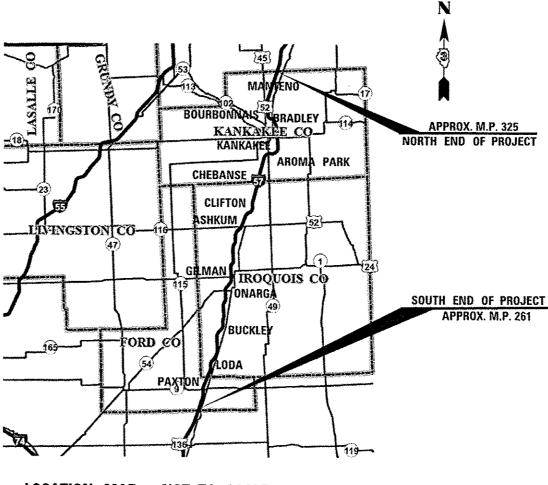
**STATE OF ILLINOIS** 

**DEPARTMENT OF TRANSPORTATION** 

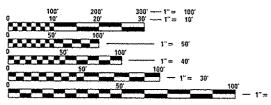
**DIVISION OF HIGHWAYS** 

FAI 57 (I-57) SECTION: 2016-2 WEED SPRAY **VARIOUS COUNTIES** 

C-93-022-16



LOCATION MAP - NOT TO SCALE



FULL SIZE PLANS HAVE BEEN PREPARED USING STANDARD ENGINEERING SCALES. REDUCED SIZED PLANS WILL NOT CONFORM TO STANDARD SCALES. IN MAKING MEASUREMENTS ON REDUCED PLANS, THE ABOVE SCALES MAY BE USED.

J.U.L.I.E. JOINT UTILITY LOCATION INFORMATION FOR EXCAVATION 1-800-892-0123 OR 811

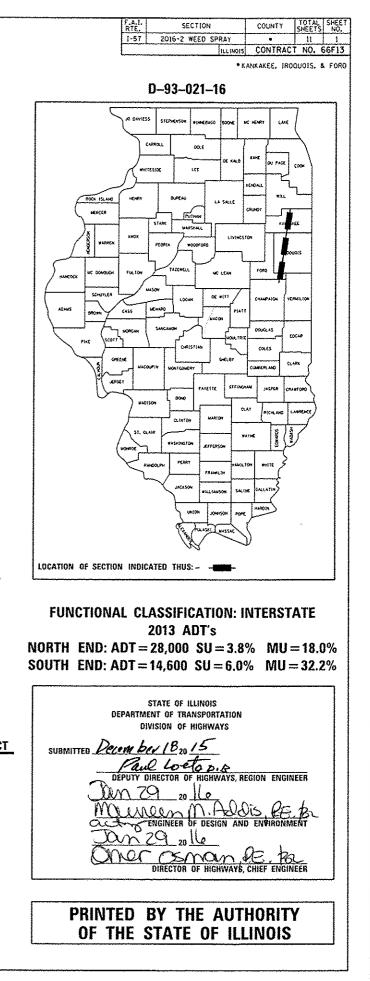
DISTRICT 3 (815) 434-6131 **PROJECT ENGINEER: DAVE ALEXANDER, P.E.** UNIT CHIEF: DUANE LUKKARI, P.E. **TOWNSHIPS: VARIOUS** CONTRACT NO. 66F13

0

0

0

 $\bigcirc$ 



### **GENERAL NOTES**

ANY REFERENCE TO A STANDARD IN THESE PLANS SHALL BE INTERPRETED TO MEAN THE EDITION AS INDICATED BY THE SUBNUMBER SHOWN IN THE LIST OF STANDARDS OR THE COPY INCLUDED IN THESE PLANS.

THE FOLLOWING RATES OF APPLICATION HAVE BEEN USED IN CALCULATING PLAN QUANTITIES:

<b>HERBICIDE / INGREDIENTS</b>		APPLICATION RATE	PAY ITEM
MILESTONE	7	OUNCES / ACRE	WEED CONTROL, BROADLEAF IN TURF
RODEO	6	PINTS / ACRE (OR 96 OUNCES / ACRE)	WEED CONTROL, AQUATIC
ARSENAL	4	PINTS / ACRE (OR 64 OUNCES / ACRE)	WEED CONTROL, AQUATIC
IMPROVED SURFACTANT	1	QUART / 100 GALLONS OF WATER	N/A
WATER	20	GALLONS MINIMUM / ACRE	N/A

COMMITMENTS: NONE

STATE OF ILLINOIS DEPARTMENT OF TRANSPORTATION DISTRICT THREE AS BUILT INFORMATION

SUPERVISING CONSTRUCTION FIELD ENGINEER

RESIDENT ENGINEER / TECHNICIAN

START & END DATES OF CONSTRUCTION:

INSPECTORS: -

1	FILE NOME *	USER NAME + Schwankang	DESIGNED -	REVISED -					
	ci\pw.work\pwidot\schwankerg\d8464807\0	366F13sht-cover and general notes.dgs	DRAWN -	REVISED -	STATE OF ILLINOIS			GENE	RAL NOTES
		PLOT SCALE > 100.0000 1 / 10.	CHECKED -	REVISED -	DEPARTMENT OF TRANSPORTATION			<b>L</b> i in 1 <b>3 L</b> i <b>1</b>	
		PLOT 04TE : 12/17/2015	DATE -	REVISED -		SCALE:	SHEET	OF	SHEETS STA.

STATE OF ILLINOIS DEPARTMENT OF TRANSPORTATION DISTRICT THREE Acan PREPARED BY: DISTRICT STUDIES & PLANS ENGINEER December 18,2015 DATE: EXAMINED BY: CONSTRUCTION ENGINEER DISTRICT MATERIALS ENGINEER -DISPBICT STRICT OPERATIONS ENGINEER \*KANKAKEE, IROQUOIS, & FORD COUNTY TOTAL SHEETS SHEETS NO. 11 2 CONTRACT NO. 66F13 AD 200 CCY F.A.I. SECTION RTE. 2016-2 WEED SPRAY SECTION OTES

ILLINOIS NON FED. AID PROJECT

TO STA.

	SUMMARY OF QUANTITIES		
CODE NO.	ITEM	UNIT	TO QUAN
67100100	MOBILIZATION	LSUM	
КОО29618	WEED CONTROL, BROADLEAF IN TURF	GALLON	· 8
K0029614	WEED CONTROL, AQUATIC	GALLON	1

3

FILE NAME =	USER NAME = lukkaridp	DESIGNED -	REVISED -					
p+1\\12864EBIDINTEG.111shose.gov/PKICOT\Co	oumente/1887 Officee/Dietrict 3/Projecte/838	STORAWDData\2366F13-sht-SUC.dgn	REVISED -	STATE OF ILLINOIS				
	PLOT SCALE = 181.2718 17 14.	CHECKED -	REVISED -	DEPARTMENT OF TRANSPORTATION		S	UMMAR	Y OF QUANT
Defesit	PLOT DATE = 12/18/2815	DATE ~	REVISED -		SCALE:	SHEET	OF	SHEETS STA.
					· · · · · · · · · · · · · · · · · · ·			

	CONSTRUCTION CODE
	100% STATE
<b>.</b>	ROADWAY
OTAL ANTITY	0031
1	1
83	83
19	19

	F.A.J. RTE.	SECTION	COUNTY	TOTAL SHEETS	SHEET NO.
NTITIES	1~57	2016-2 WEED SPRAY	×	n	3
			CONTRACT	NO. E	66F13
A. TO STA.		ILLINOIS FED. A	D PROJECT		

\* LANKAKEE, IRODUDIS, & FORD COUNTIES

FIRST APPLICATION (MILESTONE)	) WEED SF	PRAY ON	I-57
LOCATION	MILES	AREA	MILESTONE
		ACRES	GALLONS
KANKAKEE COUNTY			
NORTH END - APPROX. MP 325 TO MANTENO INTERCHANGE	3.50	70	3.80
MP 322 - MANTENO INTERCHANGE (CH 9)	-	25	1.37
MANTENO INTERCHANGE TO BRADLEY INTERCHANGE	6.50	113	6.20
MP 315 - BRADLEY INTERCHANGE (IL 50)	-	25	1.37
BRADLEY INTERCHANGE TO KANKAKEE INTERCHANGE	3,50	53	2.88
MP 312 - KANKAKEE INTERCHANGE (IL 17)	-	25	1.37
KANKAKEE INTERCHANGE TO US 45/52 INTERCHANGE	4.50	55	2.98
MP 308 - US 45/52 INTERCHANGE	-	25	1.37
US 45/52 INTERCHANGE TO CHEBANSE INTERCHANGE	5.00	90	4.94
KANKAKEE COUNTY TOTALS	23	480	26.3
		100	2010
IROQUOIS COUNTY			
MP 302 - CHEBANSE INTERCHANGE (CH 37)	_	25	1.37
DO NOT SPRAY AREA BETWEEN CHEBANSE INTERCHANGE		23	1.51
AND CLIFTON INTERCHANGE			
MP 297 - CLIFTON INTERCHANGE (CH 4)		25	1.37
DO NOT SPRAY AREA BETWEEN CLIFTON INTERCHANGE		23	1.51
AND ASHKUM INTERCHANGE			
MP 293 - ASHKUM INTERCHANGE (IL 116)	-	25	1.37
ASHKUM INTERCHANGE TO GILMAN INTERCHANGE	10.00	199	10.87
MP 283 - GILMAN INTERCHANGE (US 24)	-	25	1.37
GILMAN INTERCHANGE TO ONARGA INTERCHANGE	3.00	81	4.45
MP 280 - ONARGA INTERCHANGE (IL 54)	-	25	1.37
ONARGA INTERCHANGE TO BUCKLEY INTERCHANGE	9.00	207	11.34
MP 272 - BUCKLEY INTERCHANGE (CH 9)	-	25	1.37
BUCKLEY INTERCHANGE TO MP 263	8.00	199	10.87
IROQUOIS COUNTY TOTALS	30	836	45.7
FORD COUNTY			
MP 263 TO PAXTON INTERCHANGE	2.50	73	3.98
MP 261 - PAXTON INTERCHANGE (IL 9)	-	25	1.37
PAXTON INTERCHANGE TO SOUTH END - APPROX. MP 257	4.00	102	5.57
FORD COUNTY TOTALS	7	200	10.9
GRAND TOTALS	60	1516	83

### NOTES:

DO NOT SPRAY IN CONSTRUCTION ZONES DO NOT SPRAY WHERE BARRIER WALL STARTS AT MP 319.5 TO MP 317.7 (6000 N.)

### APPLICATION RATES:

MILESTONE = 7 OUNCES / ACRE NON-IONIC SURFACTANT = 1 PINT / 100 GALLONS WATER WATER = 20 GALLONS MINIMUM / ACRE

PAY ITEM FOR THIS PAGE = 83 GALLONS OF WEED CONTROL, BROADLEAF IN TURF

FILE NAME =	USER NAME = lukkarıdp	DESIGNED -	REVISED -							F.A.I.	SECTION	COUNTY	TOTAL SHEET
pw:\\IL084EBIDINTEG.1llinois.gov:PWIDOT\Do	cuments\IDOT_Offices\District_3\Projects\D36	FDRAWDData\0366F13-sht-schedule and-gp	₅d—ganEVISED –	STATE OF ILLINOIS				SCHEDULE		I-57	2016-2 WEED SPRAY	•	11 4
	PLOT SCALE = 101.7686 ' / in.	CHECKED -	REVISED -	DEPARTMENT OF TRANSPORTATION				SUNEDULE		_		CONTRAC	CT NO. 66F13
Default	PLOT DATE = 12/18/2015	DATE –	REVISED -		•	SHEET	OF	SHEETS STA.	TO STA.		ILLINOIS FED. A	ID PROJECT	

SECOND APPLICATION (RODEC	) & ARSENAL	_) WEED	SPRAY ON I-	-57		
			NUMBER			
LOCATION	LENGTH	WIDTH	OF	AREA	RODEO	ARSENA
LOCATION						
	FEET	FEET	LOCATIONS	ACRES	GALLONS	GALLON
I-57 NORTHBOUND - REFER TO SCHEDULE OF GPS LOCAT	IONS ON SHE	ET 7				
FORD COUNTY - STARTING AT APPROX. MP 257						
SIXTEEN LOCATIONS ON I-57 NB	20	20	16	0.147	0.11	0.07
IROQUOIS COUNTY						
STRETCH ALONG I-57 NB: INBOUND RAMPS TO NB MAIN LINE STATION REST AREA	300	10	1	0.069	0.05	0.03
STRETCH ALONG I-57 NB: DITCH LINE IN FRONT OF NB MAIN LINE STATION REST AREA	300	10	1	0.069	0.05	0.03
STRETCH ALONG I-57 NB: DITCH LINE AND OFF RAMP AT NB MAIN LINE STATION REST AREA	300	10	1	0.069	0.05	0.03
STRETCH ALONG I-57 N.B	1862	10	1	0.427	0.32	0.21
STRETCH ALONG I-57 N.B	2435	10	1	0.559	0.42	0.28
LOCATION ON I-57 NB	20	20	1	0.009	0.01	0.00
LOCATION ON I-57 N.B - SPRAY AT MP 269 ONE PATCH OF PHRAGMITES	20	20	1	0.009	0.01	0.00
TWO LOCATIONS ON I-57 NB	20	20	2	0.018	0.01	0.01
STRETCH ALONG I-57 NB - AT CULVERT	20	20	1	0.009	0.01	0.00
STRETCH ALONG I-57 NB: - SPRAY TO MP 272 BUCKLEY EXIT RAMP	4124	10	1	0.947	0.71	0.47
STRETCH ALONG I-57 NB - INFIELD NE QUADRANT OF INTERCHANGE NEAR EXIT 272	300	10	1	0.069	0.05	0.03
STRETCH ALONG I-57 NB - INFIELD NE OUADRANT OF INTERCHANGE NEAR EXIT 272 STRETCH ALONG I-57 NB: NEAR CREEK AND S.N0151	2547	10	1	0.585	0.05	0.03
STRETCH ALONG I-57 NB: NEAR CREEK AND S.N0151	1783	10	1	0.409	0.31	0.29
THREE LOCATIONS ON I-57 NB	20	20	3	0.028	0.02	0.01
STRETCH ALONG I-57 NB - NEAR MP 276	2575	10	5	0.591	0.44	0.01
LOCATION ON I-57 NB	20	20	1	0.009	0.01	0.00
STRETCH ALONG I-57 NB - NEAR MP 277	2284	10	1	0.524	0.39	0.26
STRETCH ALONG I-57 NB - NEAR MI 277	150	25	1	0.086	0.06	0.04
STRETCH ALONG I 57 NB; FATCH OF THIRAGMITES	456	10	1	0.105	0.08	0.04
STRETCH ALONG I-57 NB	1784	10	1	0.410	0.31	0.03
		10	-		0.01	0120
STRETCH ALONG I-57 NB: ONARGA, RIGHT SIDE OF RAMP MP 280 TO THE STOP SIGN	573	10	1	0.132	0.10	0.07
STRETCH ALONG I-57 NB: NE QUADRANT MP 280 ON RAMP TO JUST N. OF OVERPASS	8258	10	1	1.896	1.42	0.95
LOCATION ON I-57 NB	20	20	1	0.009	0.01	0.00
STRETCH ALONG I-57 NB: INFIELD AT EXIT 297 NE QUADRANT	312	10	1	0.072	0.05	0.04
THREE LOCATIONS ON I-57 NB: ON RAMP AT MP 297 (NE QUADRANT)	20	20	3	0.028	0.02	0.01
KANKAKEE COUNTY						
STRETCH ALONG I-57 NB: NEAR GAS EXIT 308 SIGN	5451	10	1	1.251	0.94	0.63
STRETCH ALONG I-57 NB: SHOULD INCLUDE MP 308-309	4125	10	1	0.947	0.71	0.47
NORTHBOUND TOTALS				9.48	7.1	4.7

PAY ITEM FOR THIS PAGE = (7.1+4.7) = 11.8 GALLONS OF WEED CONTROL, AQUATIC

FILE NAME =	USER NAME = lukkarıdp	DESIGNED -	REVISED -					
pw:\\ILØ84EBIDINTEG.1llinois.gov:PWIDOT\Do	cuments\IDOT Offices\District 3\Projects\D36	6FDRACWOData\0366F13-sht-schedule and-gps	d§nEVISED –	STATE OF ILLINOIS				0005000
	PLOT SCALE = 101.7686 ' / in.	CHECKED -	REVISED -	DEPARTMENT OF TRANSPORTATION				SCHEDUL
Default	PLOT DATE = 12/18/2015	DATE –	REVISED -		•	SHEET	OF	SHEETS S

		F.A.I. RTE.	SECTION	COUNTY	TOTAL SHEETS	SHEET NO.		
DULE			2016-2 WEED SPRAY	•	11	5		
				CONTRACT	T NO. 6	6F13		
STA.	TO STA.		ILLINOIS FED. AID PROJECT					

			NUMBER			
LOCATION	LENGTH	WIDTH	OF	AREA	RODEO	ARSENAL
	FEET	FEET	LOCATIONS	ACRES	GALLONS	GALLONS
SOUTHBOUND - REFER TO SCHEDULE OF GPS LOCATIONS ON						
KANKAKEE COUNTY - STARTING AT APPROX. MP 310						
EIGHT LOCATIONS ON I-57 SB	20	20	8	0.073	0.06	0.04
STRETCH NEAR MM 304 ON I-57 SB	1644	10	1	0.377	0.28	0.19
TWO LOCATIONS ON I-57 SB	20	20	2	0.018	0.01	0.01
IROQUOIS COUNTY	0.67	10		0.100		0.10
STRETCH IN INFIELD NEAR RAMP: I-57 SB	867	10	17	0.199	0.15	0.10
THIRTEEN LOCATIONS ON SB I-57 STRETCH ALONG I-57 SB	20 9119	20 10	13	0.119 2.093	0.09	0.06
TWO LOCATIONS ON 157 SB	20	20	2	0.018	0.01	0.01
STRETCH ALONG I-57 SB	2478	10	1	0.569	0.43	0.01
STRETCH ALONG I-57 SB	6773	10	1	1.555	1.17	0.78
STRETCH ALONG I-57 SB	1071	10	1	0.246	0.18	0.12
I-57 SB: RAMP TO MAINLINE STATION REST AREA / ENTIRE RAMP INBOUND TO REST AREA	300	10	1	0.069	0.05	0.03
KANKAKEE COUNTY						<u> </u>
I-57 SB: OFF RAMP NEAR MM 261	300	10	1	0.069	0.05	0.03
I-57 SB: ON RAMP NEAR MM 261	300	10	1	0.069	0.05	0.03
LOCATION ON I-57 SB	20	20	1	0.009	0.01	0.00
STRETCH ALONG I-57 SB	1154	10	1	0.265	0.20	0.13
SOUTHBOUND TOTALS				5.75	4.3	2.9

APPLICATION RATES: RODEO = 6 PINTS (96 OUNCES) / ACRE ARSENAL = 4 PINTS (64 OUNCES) / ACRE NON-IONIC SURFACTANT = 1 PINT / 100 GALLONS WATER WATER = 20 GALLONS MINIMUM / ACRE

PAY ITEM FOR THIS PAGE = (4.3+2.9) = 7.2 GALLONS OF WEED CONTROL, AQUATIC

PROJECT TOTALS = (11.4 + 7.6) = 19.0 GALLONS OF WEED CONTROL, AQUATIC

FILE NAME =	USER NAME = lukkarıdp	DESIGNED -	REVISED -						
pw:\\ILØ84EBIDINTEG.1111no1s.gov:PWIDOT\Do	cuments\1D0T_Offices\District_3\Projects\D36	FDRAWDData\D366F13-sht-schedule and-gps.	angan Evised –	STATE OF ILLINOIS				001151	
	PLOT SCALE = 101.7686 ' / in.	CHECKED -	REVISED -	DEPARTMENT OF TRANSPORTATION				SCHEI	JU
Default	PLOT DATE = 12/18/2015	DATE –	REVISED -		•	SHEET	OF	SHEETS	

			F.A.I. RTE.	SE	CTION		COUNTY	TOTAL SHEETS	SHEET NO.
DULE		I-57	I-57 2016-2 WEED SPRA		AY	•	11	6	
						CONTRACT	NO. 6	66F13	
;	STA.	TO STA.		ILLINOIS FED. AID PROJEC					

## I-57 Northbound- GPS Coordinates for Phragmites and Cattails

pw://IL084EBIDINTEG.illinois.gov:PWIDOT/Documents/IDOT_Offices/District_3/	Projects\D36FD <b>3AKWD</b> ata\D366F13-sht-schedule and-gps.d <b>9</b> EVIS CHECKED – REVISI		STATE OF ILLINOIS	GPS COORDINATES -
FILE NAME = USER NAME = lukkeridp	DESIGNED - REVISE			
N40°34.726'	W088°03.615'	N40°42.886'	W088°01.540'	
N40°34.595'	W088°03.614' (Culvert)	Stretch along I-57 NB: Onarg N40°42.807'	a, Right side of ramp MP 280 to the stop sign W088°01.611'	
Spray @ MP 269	one patch of Phragmites	Stratch along 157 ND. Oraci	a Dight side of rome MD 200 to the story size	
Stretch along I-57 NB		N40°41.193'	W088°01.818'	
		N40°40.943'	W088°02.016'	
N40°34.493'	W088°03.612'	Stretch along I-57 NB		
N40 34.057	W088°03.604'	N40°40.851'	W088°02.069'	
N40°33.656' N40°34.057'	W088°03.597'	N40°40.781'	W088°02.097'	2. IVIF
Stretch along I-57 NB		Stretch along I-57 NB: Near (		2. MF
<b>.</b> . <b>.</b>		<b>.</b> . <b>.</b>		Notes: 1. Sp
N40°33.520'	W088°03.595'	N40°40.670'	W088°02.127'	<b></b>
N40°33.215'	W088°03.631'	Stretch along I-57 NB: Patch	of Phragmites appx 25ft wide x 150ft long	
Stretch along I-57 NB				
1140 33.100	W000 05.050	N40 39.848 N40°40.224'	W088 02.114 W088°02.128'	
1-57 NB: Ditch line and off rar N40°33.160'	W088°03.630'	N40°39.848'	W088°02.114'	N41°0 N41°0
I-57 NB: Ditch line and off rat	mp at NB Mainline Station Rest Area	Stretch along I-57 NB: Near I	MP 277	N41°0
N40°32.987'	W088°03.685'	40°39.501'	W088°02.101'	Stretch along I-57
	NB Mainline Station Rest Area			N41°0
		N40°39.382'	W088°02.097'	N41°0
N40°32.945'	W088°03.701'	N40°38.964'	W088°02.082'	Stretch along I-57
I-57 NB: Inbound Ramp to NE	3 Mainline Station Rest Area	Stretch along I-57 NB: Near I		
1110 201100	11000 001220			
N40 28.401 N40°28.458'	W088 06.281 W088°06.228	N40 37.403 N40°37.812'	W088 02.302 W088°02.308	N41°0
N40°28.322' N40°28.401'	W088°06.308' W088°06.261	N40 37.299 N40°37.405'	W088°02.319' W088°02.302'	N40 3 N41°0
N40°28.249'	W088°06.350	N40°37.299'	W/088°02 218'	N40°5
N40°28.208'	W088°06.374'	N40°37.127'	W088°02.380'	Points along I-57 N
N40°27.498'	W088°06.719'	N40°36.873'	W088°02.573'	N40°5
N40°26.980	W088°06.722	Stretch along I-57 NB: Near of		N40°5
N40°26.759'	W088°06.720	40°36.728'	W088°02.751'	Stretch along I-57
N40°26.308'	W088°06.751'	40°36.424'	W088°03.130'	
N40°26.222'	W088°06.772'	Stretch along I-57 NB: Near of	creek and SN: 0151	N40°4
N40°26.150'	W088°06.791'	40°36.352'	W088°03.177'	
N40°25.074'	W088°07.248'		NE Quadrant of Interchange near exit 272	N40°4
N40°25.029'	W088°07.267'	N40°36.198'	W088°03.330'	N40°4
N40°24.946'	W088°07.305	N40°35.608'	W088°03.631'	Stretch along I-57
N40 24.567 N40°24.644'	W088 07.471 W088°07.436'	Stretch along I-57 NB: Spray		Latitu
		Latituda	Longitudo	
Latitude N40°24.567'	Longitude W088°07.471'	Latitude	Longitude	

۰Do	cuments\IDDT_Offices\District_3\Projects\D36	FDRACWINData\B366F13-sht-schedule and-gps	d—BynEVISED –	STATE OF ILLINOIS		
	PLOT SCALE = 103.1059 ' / in.	CHECKED -	REVISED -	DEPARTMENT OF TRANSPORTATION		
	PLOT DATE = 12/18/2015	DATE –	REVISED -		•	SHEET

efault

tude Longitude 57 NB: NE Quadrant MP 280 on ramp to just N. of overpass W088°01.644' )°43.021' )°44.094' W088°00.656' )°45.670' W088°00.392 57 NB: Infield @ exit 297 NE Quadrant )°55.798' W087°55.671' )°55.833' W087°55.627' 7 NB: On Ramp @ MP 297 (NE Quadrant) )°55.785' W087°55.567' W087°54.299' °00.141' L°00.599' W087°54.298'

57 NB: Near Gas Exit 308 Sign l°03.014' W087°53.386' L°03.876' W087°53.055'

57 NB: Should include MP 308-309 l°04.611' W087°51.958' 1°04.634' W087°51.059'

Spray each culvert where there is a stand of cattails

MP 293-302 is not included/excluding some ramps

PS COORDINATES – NB				F.A.I. RTE.	SECTION	COUNTY	TOTAL SHEETS	SHEET NO.	
				I-57	2016-2 WEED SPRAY	•	11	7	
						CONTRACT	F NO. 6	56F13	
OF	SHEETS	STA.	TO STA.	ILLINOIS FED. AID PROJECT					

# I-57 Southbound- GPS Coordinates for Phragmites and Cattails

Default	PLOT SCALE = 104.0306 '/ ar PLOT DATE = 12/18/2015	D. CHECKED - DATE -	REVISED - REVISED -	DEPARTMENT OF TRANSPORT	TATION	· SHEET	OF SHEETS STA. TO STA.	ILLINOIS FED. /	CONTRACT NO. 66F13 AID PROJECT
pw:\\IL084EBIDINTEG.1llinois.gov:PWIDOT\D	Documents\IDOT Offices\District	t 3\Projects\D366F <b>DB%&amp;WD</b> ata\B366F1	13-sht-schedule and-gpsd母EVISED -	STATE OF ILLINOIS			GPS COORDINATES – SB	I-57 2016-2 WEED SPRAY	• 11 8
FILE NAME =	USER NAME = lukkarıdp	DESIGNED -	REVISED -					F.A.I. SECTION	COUNTY TOTAL SHEET SHEETS NO.
		1140 33.403	W000 U2.130						
		N40°40.046' N40°39.489'	W088°02.149' W088°02.130'						
		N40°40.776'	W088°02.128'						
S S		N40°42.198'	W088°01.680						
		N40°42.563'	W088°01.697'						
		N40°42.749'	W088°01.706'						
		N40°42.858'	W088°01.711'			2. MP 293-302 is not i	ncluded/excluding some ramps		
		N40°43.377'	W088°01.537						
		N40°43.495'	W088°01.400'		Notes:	1. Spray each culvert	where there is a stand of cattails		
		N40°43.559'	W088°01.325'						
		N40°43.580'	W088°01.300'						
		N40°43.603'	W088°01.273'						
		N40°44.108'	W088°00.679'						
		N40°44.172'	W088°00.615'						
		N40°45.562	W088°00.418' (Near exit 283 Gilman, I	L)		N40°25.025'	W088°07.301'		
		N40°46.687	W088°00.447'			N40°25.201'	W088°07.224'		
		N40°51.138	W087°59.398'		Stretch alo	ng I-57 SB			
		11+U J2.3U3	WUO/ JO.IO/			N40°26.151'	W088°06.820		
		N40 53.017 N40°52.903'	W087 58.081 W087°58.187'			N40°26 151	W088°06 820		
3		N40°53.017'	W087°58.081'			N40°27.173'	W088°06.776'		
	Stretch Infield near	ramp: I-57 SB			1-57 SB: OI	n Ramp near MM 261	W099°06 776'		
	Rieds diorig the hig	griway between MP 25	93-302 are not included/excluding some r	amps		Domp noor NANA OC1			
	Aroas along the hig	thway botwoon MP 20	22 202 are not included (evoluting same r	amps		N40°27.486'	W088°06.767'		
		N41°00.875'	W087°54.233'		I-57 SB: O	ff Ramp near MM 261			
		N41°01.248'	W087°54.090 (Near MM 303)			•• -			
						N40°33.783'	W088°03.645'		
					I-57 SB: Ra		Rest Area/Entire Ramp Inbound to Rest A	Area	
		N41°01.704'	W087°53.915'						
		N41°01.950'	W087°53.824'			N40°34.446'	W088°03.638'		
S	Stretch near MM 3					N40°34.588'	W088°03.642'		
					Stretch alo	ong I-57 SB			
		N41°02.565'	W087°53.572'						
		N41°03.758'	W087°53.123'			N40°36.343'	W088°03.277'		
		N41°03.997'	W087°53.035'			N40°37.036'	W088°02.465'		
		N41°04.517'	W087°52.455'		Stretch alo	ong I-57 SB			
		N41°04.633	W087°51.729'						
		N41°04.632'	W087°51.643'			N40°39.000'	W088°02.113'		
		N41°04.686'	W087°50.899'			N40°39.408'	W088°02.128'		
		N41°04.783'	W087°50.647'		Stretch alo		Longitude		
		Latitude	Longitude			Latitude	Longitude		
1									I

