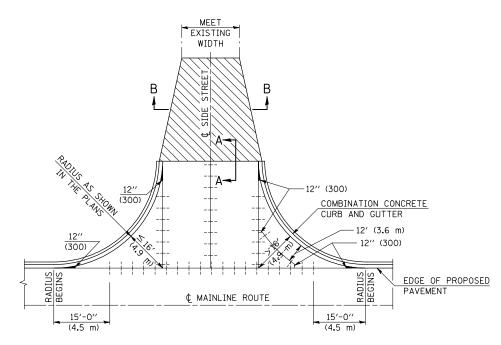
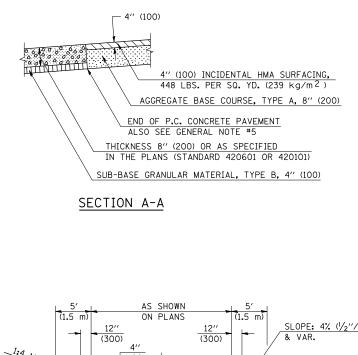
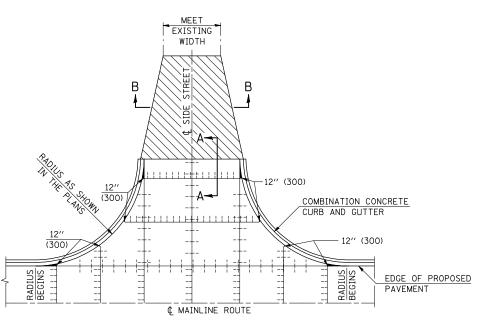
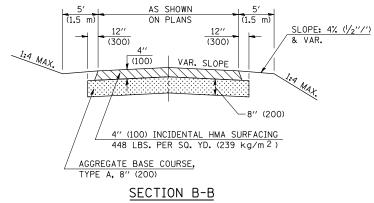
NEW CONSTRUCTION ("3 R" IMPROVEMENTS)

(ADJACENT TO RESURFACING OR WIDENING AND RESURFACING)









GENERAL NOTES

- 1. ALL INTERSECTING SIDE STREETS SHALL BE CONSTRUCTED IN ACCORDANCE WITH THIS DETAIL EXCEPT THOSE NOTED IN THE PLANS.
- 2. SAWED LONGITUDINAL JOINTS WITH TIE BARS WILL BE ALLOWED ALONG THE CENTERLINE ONLY WHEN THE STREET RETURN IS POURED FULL WIDTH. OTHER LONGITUDINAL JOINTS SHALL BE ACCORDING TO STANDARD 420001.
- 3. THE MATERIAL WITHIN THE WIDTH TRANSITION AREA MAY BE DIFFERENT THAN SHOWN ABOVE. THE WIDTH TRANSITION MAY NOT BE REQUIRED AT ALL LOCATIONS.
- 4. SHADED AREAS SHALL BE POURED MONOLITHIC WITH ADJACENT COMBINATION CONCRETE CURB AND GUTTER. THIS WORK WILL BE MEASURED AND INCLUDED IN THE CONTRACT UNIT PRICE PER SQUARE YARD (m²) FOR PORTLAND CEMENT CONCRETE PAVEMENT (JOINTED) OF THE TYPE AND THICKNESS SPECIFIED IN THE PLANS.
- 5. SAWED CONTRACTION JOINTS, AS SHOWN IN STANDARD 420001, SHALL BE REQUIRED AT 12' (3.6 m) TO 18' (5.5 m) SPACING FOR JOINTED PCC PAVEMENT AND AT AT 40' (12.2 m) (MIN. SPACING 20' (6.1 m)) WHEN THE LENGTH OF THE RETURN EXCEEDS 40' (12.2 m).
- 6. JOINT SPACING, MONOLITHIC POURS AND OTHER FEATURES MAY BE MODIFIED TO MAINTAIN ALIGNMENT OF JOINTS BETWEEN ADJACENT PANELS. SEE PAVEMENT JOINT PLANS.
- 7. PLACEMENT OF PAVEMENT FABRIC SHALL BE AS SHOWN ON THE STANDARDS INCLUDED WITH THIS IMPROVEMENT

	New Construction OR 3R (Existing Width Less Than 20 ft)			3R (Existing Width 20 ft or Greater) OR 3P			SMART or Contract Maintenance			
DESIGN ELEMENT	min.	des.	max.	min.	des.	max.	min.	des.	max.	
SURFACE WIDTH (FT); (measured at end of radius or row line; greatest distance from edge of traveled way)	30 f-f	30 f-f	Coordinate with Geometrics	completion	of radius r	figuration to aturn or row				
RADIUS (FT)	30	30	Engineer			from edge				
ENTRANCE GRADE (%)	1	1 to 4	4			r sideroads				
BREAKOVER (%)	0	5	10			"butt joints" he entrance		oviation as	formation	
INTERSECTION ANGLE	60	75 to 90				ideroads (<		existing con completion	-	
						eatheredge		dge rundow		
				rundown" as shown in district cadd detail 406AAAAA			sideroads as shown in district cadd detail 406AAAAA			
SURFACE TYPE										
INCIDENTAL HMA	4			taper fro	m 2 1/4" to	1 1/2" or				
SURFACING (INCH)				featheredge			taper from 1 1/2" to featheredge			
AGGREGATE BASE	8	4		if applicable use item: 35800100						
COURSE, TYPE A (INCH)				Preparation of Base						
PCC		8								
PAVEMENT (INCH)										

WITH THIS IMPROVEMENT.								DISTR	DISTRICT 5 DETAIL NO. 4200030A			
FILE NAME =	USER NAME = bucklesjj	DESIGNED -	REVISED - 11/06 TJB							SECTION	COUNTY	TOTAL SHEET
c:\pw_work\pw1dot\bucklesjj\d0170848\D57	0507-sht-details.dgn	DRAWN -	REVISED - 09/07 KAG	STATE OF ILLINOIS	INTERSECTING SIDE STREETS (URBAN)				315	*	McLean	115 68
	PLOT SCALE = 40.0000 ' / IN.	CHECKED -	REVISED -	DEPARTMENT OF TRANSPORTATION					*(101.102X.	RS-2 & 55RS-PRK LN		
F	PLOT DATE = 12/9/2009	DATE -	REVISED -		SCALE:	SHEET NO. OF SHEET	S STA.	TO STA.	FED. ROAD DI	ST. NO. ILLINOIS FED.		

(ADJACENT TO JOINTED P.C.C. PAVEMENT)

LEGEND



LONGITUDINAL JOINT WITH TIE BARS (STANDARD 420001) INCIDENTAL HMA SURFACING OVER AGGREGATE BASE COURSE (SEE SECTION A-A) (SEE NOTE #5) **LILIE SAWED CONTRACTION JOINT WITH** TIE BARS (STANDARD 420001)

> Note: All dimensions are in INCHES (millimeters) unless otherwise shown.