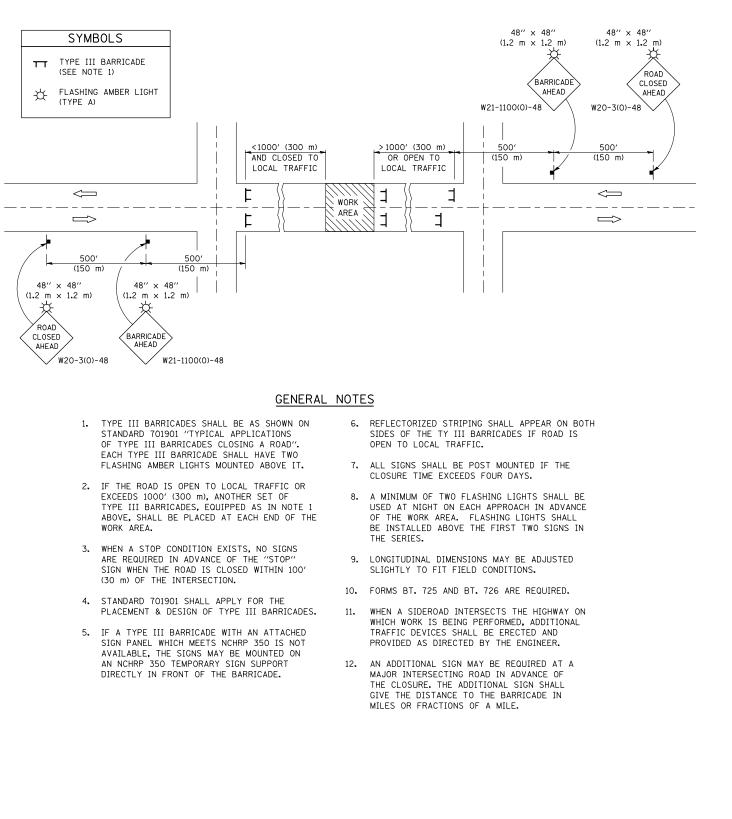
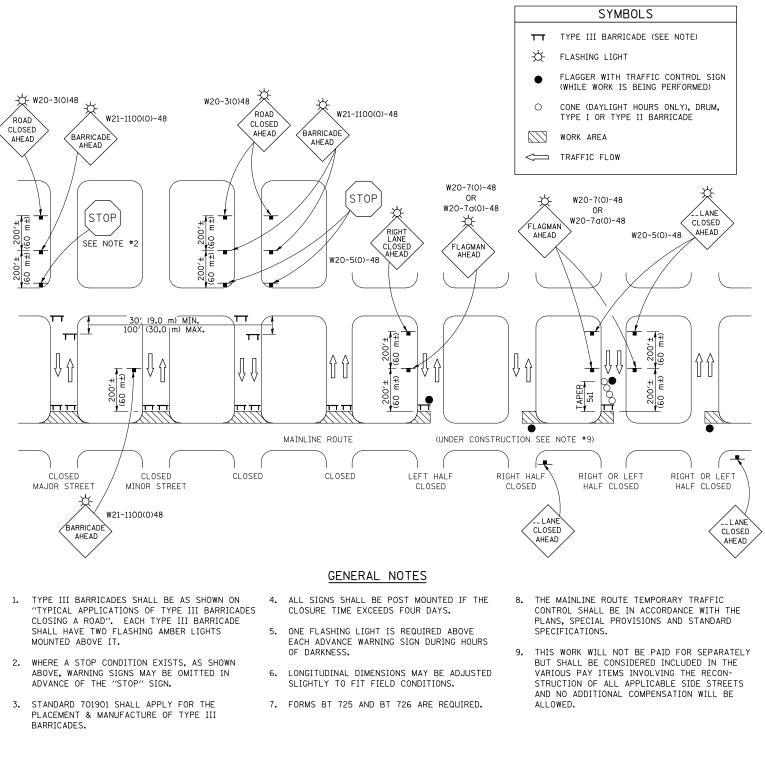
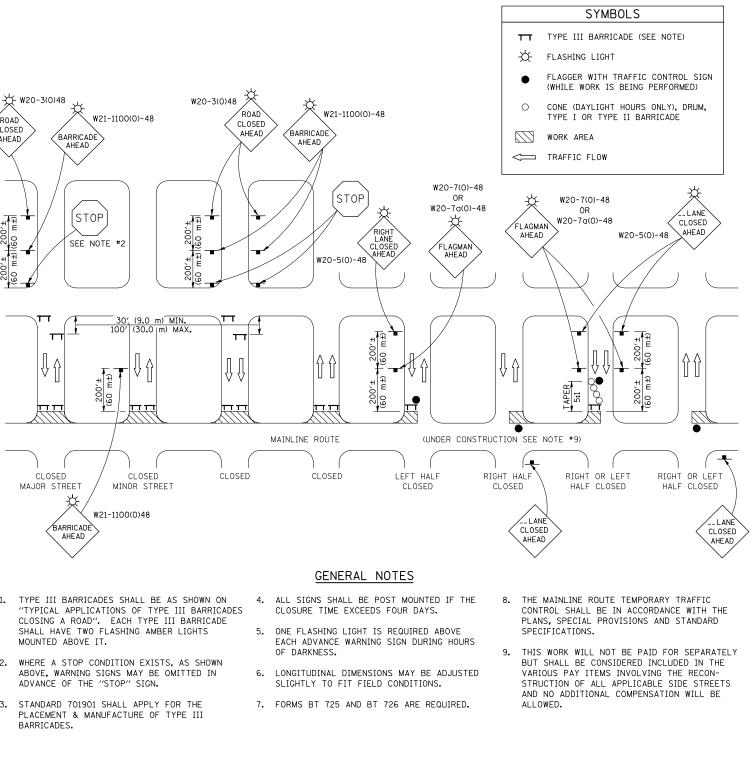
ROAD CLOSURE







BARRICADE AHEAD		
0-3(0)-48 W21-1100(0)-48		
GENERA	L NOTES	
 TYPE III BARRICADES SHALL BE AS SHOWN ON STANDARD 701901 "TYPICAL APPLICATIONS OF TYPE III BARRICADES CLOSING A ROAD". EACH TYPE III BARRICADE SHALL HAVE TWO 	6. REFLECTORIZED STRIPING SHALL APPEAR ON BOTH SIDES OF THE TY III BARRICADES IF ROAD IS OPEN TO LOCAL TRAFFIC.	
FLASHING AMBER LIGHTS MOUNTED ABOVE IT.	 ALL SIGNS SHALL BE POST MOUNTED IF THE CLOSURE TIME EXCEEDS FOUR DAYS. 	
 IF THE ROAD IS OPEN TO LOCAL TRAFFIC OR EXCEEDS 1000' (300 m), ANOTHER SET OF TYPE III BARRICADES, EQUIPPED AS IN NOTE 1 ABOVE, SHALL BE PLACED AT EACH END OF THE WORK AREA. 	8. A MINIMUM OF TWO FLASHING LIGHTS SHALL BE USED AT NIGHT ON EACH APPROACH IN ADVANCE OF THE WORK AREA. FLASHING LIGHTS SHALL BE INSTALLED ABOVE THE FIRST TWO SIGNS IN	MAJOR STREET MINOR STREET W21-1100(0)48 BARRICADE

						DISTRICT 5 DETAIL NO. 70200000	
FILE NAME =	USER NAME = bucklesjj	DESIGNED -	REVISED - 11/06			TRAFFIC CONTROL & PROTECTION DEVICES	F.A.P. SECTION COUNTY TOTAL SHEET
c:\pw_work\pwidot\bucklesjj\d0170848\D5	70507-sht-details.dgn	DRAWN -	REVISED - 12/07	STATE OF ILLINOIS	(ROAD & SIDEROAD/STREET CLOSURES) (ROAD & SIDEROAD/STREET CLOSURES)		315 * McLean 115 72
	PLOT SCALE = 40.0000 '/ IN.	CHECKED -	REVISED -	DEPARTMENT OF TRANSPORTATION			
	PLOT DATE = 12/9/2009	DATE -	REVISED -		SCALE:	SHEET NO. OF SHEETS STA. TO STA.	FED. ROAD DIST. NO. ILLINOIS FED. AID PROJECT

SIDEROAD / STREET CLOSURE

Note: All dimensions are in INCHES (millimeters) unless otherwise shown.