3-05-2021 LETTING ITEM 112

 \bigcirc

 \bigcirc

 \bigcirc

 \bigcirc

FOR INDEX OF SHEETS, SEE SHEET NO. 2

ADT (2020) = 9,700 (US 45, ILL 121) ADT (2020) = 9,150 (ILL 16)

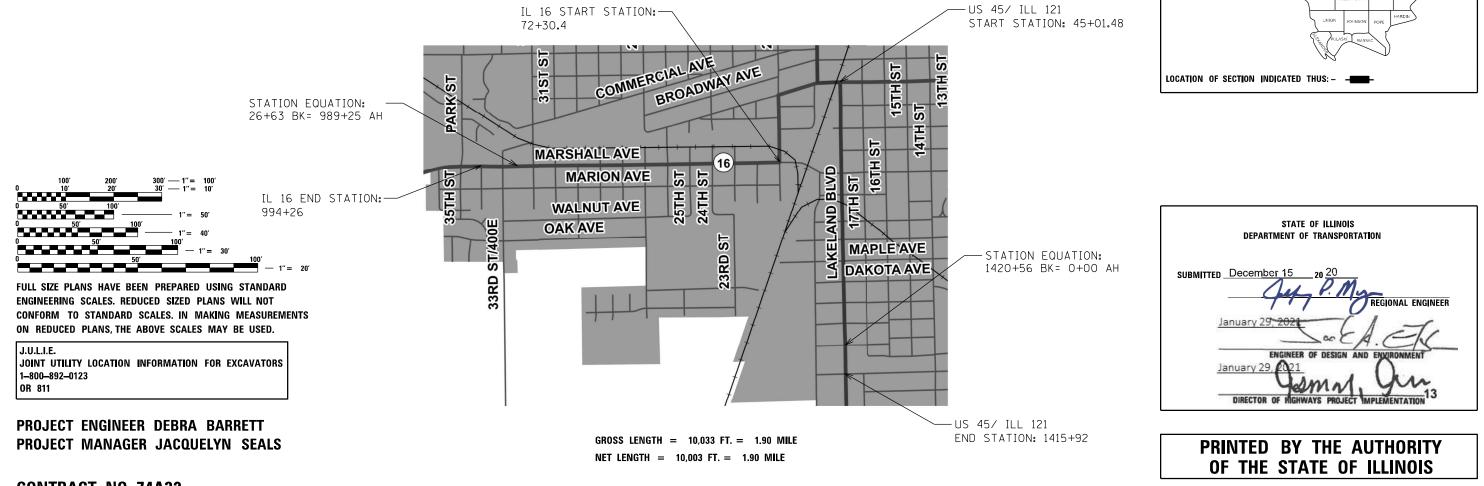
STATE OF ILLINOIS DEPARTMENT OF TRANSPORTATION

PROPOSED HIGHWAY PLANS

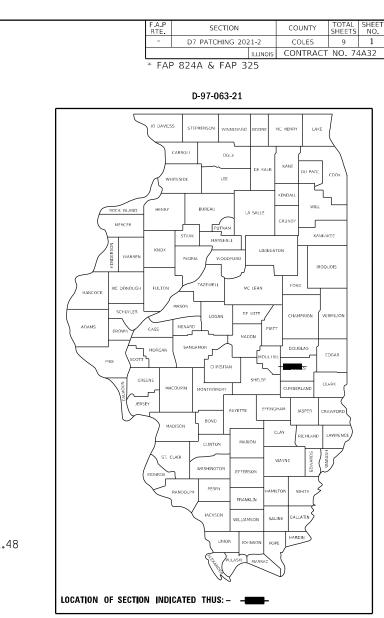
FAP ROUTE 824A, 325 (US 45, ILL 121, ILL 16) SECTION D7 PATCHING 2021–2

PAVEMENT PATCHING COLES COUNTY

C-97-116-21



CONTRACT NO. 74A32



GENERAL NOTES

THIS PROJECT IS LOCATED ON ILL 16 AND US 45/ ILL 121 IN THE CITY OF MATTOON IN COLES COUNTY. THE PROJECT IS LOCATED FROM 34TH ST TO 21ST ST ON ILL 16 & FROM IL 16 TO RUDY AVE ON US 45/ ILL 121. THE WORK INCLUDED IN SECTION D7 PATCHING 2021-2 CONSISTS OF CLASS B PAVEMENT PATCHING, PARTIAL DEPTH PATCHING, MANHOLE ADJUSTMENT, TRAFFIC CONTROL, AND ANY OTHER WORK NECESSARY TO COMPLETE THE SECTION.

THE ACTUAL LOCATIONS OF PAVEMENT PATCHING AND FINAL QUANTITIES SHALL BE DETERMINED BY THE ENGINEER IN THE FIELD.

PARTIAL DEPTH PATCHING LANE WIDTH IN THE DRIVING LANE INCLUDES TO THE FACE OF THE PCC GUTTER. HOT-MIX ASPHALT REMOVAL IN THE PCC GUTTER IS TO BE REMOVED BY METHODS THAT WILL NOT DAMAGE THE PCC GUTTER AND IS INCLUDED IN THE COST OF PARTIAL DEPTH REMOVAL, TYPE I-IV, VARIABLE DEPTH.

THE COST OF RAISED REFLECTIVE PAVEMENT MARKER REMOVAL IS INCLUDED IN THE COST OF PARTIAL DEPTH REMOVAL, TYPE I-IV, VARIABLE DEPTH.

DETECTOR LOOPS REMOVED DUE TO PATCHING WILL BE REPLACED IN KIND AND PAID FOR AS DETECTOR LOOP, TYPE I.

VIBRATORY ROLLERS IN DYNAMIC MODE WILL NOT BE PERMITTED WITHIN CITY LIMITS. DENSITY REQUIREMENTS MUST STILL BE MET.

THE MANHOLE WITHIN PATCH 38 ON US 45/ ILL 121, STATION 27+37, WILL BE ADJUSTED TO BETTER MATCH THE HEIGHT OF THE ROADWAY.

SHEET NO.	ITEM
1	COVER SHEET
2	GENERAL NOTES, INDEX OF SHEETS & LIS
3	SUMMARY OF QUANTITIES
4-7	PATCHING SCHEDULES
8-9	DISTRICT 7 DETAIL

THE FOLLOWING STANDARDS ARE A PART OF THESE PLANS AND ARE INCLUDED AFTER SHEET NO. $9\colon$

STD. NO.	DESCRIPTION
001001-02	AREAS OF REINFORCEMENT BARS
001006	DECIMAL OF AN INCH AND OF A FOOT
420001-09	PAVEMENT JOINTS
420701-03	PAVEMENT WELDED WIRE REINFORCEMEN
442101-09	CLASS B PATCHES
701101-05	OFF-ROAD OPERATIONS, MULTILANE, 15' (
701106-02	OFF-ROAD OPERATIONS, MULTILANE, 15' (
701502-09	OFF-ROAD OPERATIONS, MULTILANE, 15' URBAN LANE CLOSURE, 2L, 2W, BI-DIRECT
701602-10	URBAN LANE CLOSURE, MULTILANE, 2W W
701701-10	URBAN LANE CLOSURE, MULTILANE INTER
701801-06	SIDEWALK, CORNER, OR CROSSWALK CLO
701901-08	TRAFFIC CONTROL DEVICES

MIXTURE_REQUIREMENTS

THE FOLLOWING MIXTURE REQUIREMENTS APPLY TO THIS PROJECT.

APPLICATION

HMA PARTIAL DEPTH PATCHING (TOP LIFT)

HMA PARTIAL DEPTH PATCHING (BOTTOM LIFT)

USER NAME = steffenmk	DESIGNED -	REVISED -			INDEX	OF SHEE	а 2 т:	ENERAL N	OTES	F.A.P BTE	SECTION	COUNTY	TOTAL SHEETS	SHEET
	DRAWN -	REVISED -	STATE OF ILLINOIS		MDEA				UTE0	*	D7 PATCHING 2021-02	COLES	9	2
PLOT SCALE = 100.0000 * / in.	CHECKED	REVISED -	DEPARTMENT OF TRANSPORTATION							1		CONTRAC	T NO. 74	4A32
PLOT DATE = 12/15/2020	DATE	REVISED +		SCALE:	SHEET	OF	SHEETS	STA.	TO STA.		ILLINOIS FED. AI	D PROJECT		

IST OF STANDARDS

NT

(4.5M) TO 24" (600MM) FROM PAVEMENT EDGE DRE THAN 15' (4.5M) AWAY CTIONAL LEFT TURN LANE WITH BI-DIRECTIONAL LEFT TURN LANE RESECTION .OSURE

		DESIGN AIR	MIXTURE	FRICTION	QUALITY
	AC/PG	VOIDS	COMPOSITION	AGGREGATE	MANAGEMENT
	PG 64-22	4.0% @ N=90	IL - 9.5	MIXTURE D	QC/QA
	PG 64-22	4.0% @ N=90	IL - 19.0	N/A	QC/QA
])					

REV. - MS

			100%								100% STATE		
			STATE	CONS	TRUCTION TYPE CODE						STATE	C0N5	STRUCTION TYPE COD
	SUMMARY OF QUANTITIES			0006			SUMMAR	Y OF	QUANTITIES			0006	
CODE NO	ITEM	UNIT	TOTAL QUANTITIES	URBAN		CODE NO		ITEM		UNIT	TOTAL OUANTITIES	URBAN	<u> </u>
44200050	WELDED WIRE REINFORCEMENT	SQ YD	141.3	141.3		70102632	TRAFFIC CONTE	ROL AND PRO	TECTION, STANDARD	L SUM	1	1	
							701602						
44201007	CLASS B PATCHES, TYPE II, 13 INCH	SQ YD	104.1	104.1									
44201011	CLASS B PATCHES, TYPE III, 13 INCH	SQ YD	42.6	42.6		70102635	TRAFFIC CONTR	ROL AND PRO	DTECTION, STANDARD	L SUM	1	1	
44201013	CLASS B PATCHES, TYPE IV, 13 INCH	SQ YD	26.7	26.7		70102640			TECTION, STANDARD	L SUM	1	1	
44201013	CLASS D FAICHES, FIFE IV, IS INCH	30 10	20.7	20.1		10102840	701801		JECTION, STANDARD			1	
44201031	CLASS B PATCHES, TYPE II, 15 INCH	SQ YD	355	355									
						70107025	CHANGEABLE ME	ESSAGE SIGN	l	CAL DA	56	56	
44201035	CLASS B PATCHES, TYPE III, 15 INCH	SO YD	19.6	19.6		88600600	DETECTOR LOOF	P, TYPE I		FOOT	192	192	
44201037	CLASS B PATCHES, TYPE IV, 15 INCH	SQ YD	52.4	52.4									
						X4406010	PARTIAL DEPTH	H REMOVAL,	TYPE I, VARIABLE DEPI	TH SO YD	7.9	7.9	
44201299	DOWEL BARS 1 1/2"	EACH	1100	1100		X4406210	PARTIAL DEPTH	H REMOVAL	TYPE II, VARIABLE	SQ YD	347.6	347.6	
44213200	SAW CUTS	FOOT	2765	2765			DEPTH						
44213204	TIE BARS 3/4"	EACH	18	18		X4406410	PARTIAL DEPTH	H REMOVAL,	TYPE III, VARIABLE	SQ YD	654.5	654.5	
60255500	MANHOLES TO BE ADJUSTED	EACH	1	1									
						X4406610	PARTIAL DEPTH	H REMOVAL,	TYPE IV, VARIABLE	SQ YD	1526	1526	
67100100	MOBILIZATION	L SUM	1	1			DEPTH						
70102622	TRAFFIC CONTROL AND PROTECTION, STANDARD	L SUM	1	1		X4421000	PARTIAL DEPTH	H PATCHING		TON	852	852	
	701502												
		I			I		1				1	* FAP 824A, F	
	USER NAME = steffenmk DESIGNED -		REVISED -									F A P RTE SECT	

USER NAME = steffenmk	DESIGNED -	REVISED -			S		Y OF QUANTITIES		F.A.P RTE	SECTION	COUNTY	TOTAL SHEETS	SHEET
	DRAWN -	REVISED -	STATE OF ILLINOIS		•				*	D7 PATCHING 2021-2	COLES	9	3
PLOT SCALE = 100.0000 / in.	CHECKED -	REVISED -	DEPARTMENT OF TRANSPORTATION								CONTRAC	CT NO. 74	4A32
PLOT DATE = 12/15/2020	DATE -	REVISED -		SCALE:	SHEET	OF	SHEETS STA.	TO STA.		ILLINOIS FED. A	ID PROJECT		
												-	

Adjacent							Plan	44201007	44201011	44201013	44213204	44200050	44213200	44201299
Patch		Patch		Station	Length	Width	Depth	B, Type II, 13"	B, Type III, 13"	B, Type IV, 13"	Tie Bars 3/4"	WWR	Saw Cuts	Dowel Bars
Y or blank	Route	Number	Lane		(FT)	(FT)	(INCHES)	(SQ YD)	(SQ YD)	(SQ YD)	(EACH)	(SQ YD)	(FT)	1 1/2" (EA)
	IL 16	1	EB	65+31	6.0	12.0	13.0	8.0					48.0	20
	IL 16	2	EB	64+89	6.0	12.0	13.0	8.0					48.0	20
	IL 16	3	EB	63+48	6.0	12.0	13.0	8.0					48.0	20
	IL 16	4	EB	55+87	8.0	12.0	13.0	10.7					52.0	20
	IL 16	5	EB	54+94	20.0	12.0	13.0			26.7	6	26.7	76.0	20
	IL 16	6	EB	50+57	6.0	12.0	13.0	8.0					48.0	20
	IL 16	7	EB	47+82	8.0	12.0	13.0	10.7					52.0	20
	IL 16	8	EB	46+46	16.0	12.0	13.0		21.3			21.3	68.0	20
	IL 16	9	EB	44+76	6.0	12.0	13.0	8.0					48.0	20
	IL 16	10	EB	39+28	6.0	12.0	13.0	8.0					48.0	20
	IL 16	11	EB	33+89	6.0	12.0	13.0	8.0					48.0	20
	IL 16	12	EB	32+24	8.0	12.0	13.0	10.7					52.0	20
	IL 16	13	EB	990+30	16.0	12.0	13.0		21.3			21.3	68.0	20
	IL 16	14	WB	993+34	6.0	12.0	13.0	8.0					48.0	20
	IL 16	15	WB	53+71	6.0	12.0	13.0	8.0					48.0	20
							TOTAL:	104.1	42.6	26.7	6	69.3	800.0	300

USER NAME = steffenmk	DESIGNED -	REVISED -			CLAS	SS B P/	ATCHING	SCHEDULI	F	F.A.P BTE	SECTION	COUNTY	TOTAL	SHEET
	DRAWN -	REVISED -	STATE OF ILLINOIS		ULA		II 10	UUNEDUE		*	D7 PATCHING 2021-2	COLES	9	4
PLOT SCALE = 100.0000 / in.	CHECKED -	REVISED -	DEPARTMENT OF TRANSPORTATION				IL IO					CONTRA	CT NO. 7	74A32
PLOT DATE = 12/15/2020	DATE -	REVISED -		SCALE:	SHEET	OF	SHEETS	STA.	TO STA.		ILLINOIS F	D. AID PROJECT		

Adjacent							Plan	44201031	44201035	44201037	44213204	44200050	44213200	44201299
Patch		Patch		Station	Length	Width	Depth	B, Type II, 15"	B, Type III, 15"	B, Type IV, 15"	Tie Bars 3/4"	WWR	Saw Cuts	Dowel Bars
Y or blank		Number	Lane		(FT)	(FT)	(INCHES)	(SQ YD)	(SQ YD)	(SQ YD)	(EACH)	(SQ YD)	(FT)	1 1/2" (EA)
	US 45/ IL 121	16	SBPL	1419+17	20.0	12.0	15.0			26.7	6	26.7	76.0	20
	US 45/IL 121	17	SBPL	1419+40	6.0	12.0	15.0	8.0					48.0	20
Y	US 45/IL 121	18	SBDL	1420+03	6.0	12.0	15.0	8.0					45.0	20
у	US 45/IL 121	19	SBPL	1420+03	6.0	12.0	15.0	8.0					45.0	20
	US 45/IL 121	20	SBDL	2+09	7.0	11.0	15.0	8.6					47.0	20
	US 45/IL 121	21	SBDL	4+16	6.0	11.0	15.0	7.3					45.0	20
Y	US 45/IL 121	22	SBDL	8+53	8.0	11.0	15.0	9.8					45.0	20
Y	US 45/IL 121	23	SBPL	8+53	8.0	11.0	15.0	9.8					45.0	20
	US 45/IL 121	24	SBDL	11+06	9.0	11.0	15.0	11.0					51.0	20
Y	US 45/IL 121	25	SBDL	19+85	12.0	11.0	15.0	14.7					51.0	20
Y	US 45/IL 121	26	SBPL	19+85	12.0	11.0	15.0	14.7					51.0	20
	US 45/IL 121	27	SBDL	41+35	8.0	16.0	15.0	14.2					64.0	20
	US 45/IL 121	28	SBDL	41+56	8.0	16.0	15.0	14.2					64.0	20
Y	US 45/IL 121	29	NBDL	41+35	8.0	11.0	15.0	9.8					45.0	20
Y	US 45/IL 121	30	NBPL	41+35	8.0	11.0	15.0	9.8					45.0	20
	US 45/IL 121	31	NBPL	38+99	8.0	11.0	15.0	9.8					49.0	20
	US 45/IL 121	32	NBPL	35+40	6.0	11.0	15.0	7.3					45.0	20
	US 45/IL 121	33	NBPL	35+13	8.0	11.0	15.0	9.8					49.0	20
Y	US 45/IL 121	34	NBDL	31+70	6.0	11.0	15.0	7.3					42.0	20
Y	US 45/IL 121	35	NBPL	31+70	6.0	11.0	15.0	7.3					42.0	20
Y	US 45/IL 121	36	NBDL	27+77	6.0	11.0	15.0	7.3					42.0	20
Y	US 45/IL 121	37	NBPL		6.0	11.0	15.0	7.3					42.0	20
	US 45/IL			27+77				1.5	10.6			19.6		
	121 US 45/IL	38	NBDL	27+37	16.0	11.0	15.0		19.6	25.7	C C		65.0	20
	121 US 45/IL	39	NBDL	26+64	21.0	11.0	15.0	147		25.7	6	25.7	75.0	20
Y	121 US 45/IL	40	NBDL	19+85	12.0	11.0	15.0	14.7					51.0	20
Y	121 US 45/IL	41	NBPL	19+85	12.0	11.0	15.0	14.7					51.0	20
Y	121 US 45/IL	42	NBDL	19+20	6.0	11.0	15.0	7.3					42.0	20
Y	121 US 45/IL	43	NBPL	19+20	6.0	11.0	15.0	7.3					42.0	20
Y	121	44	NBDL	16+82	6.0	11.0	15.0	7.3					42.0	20

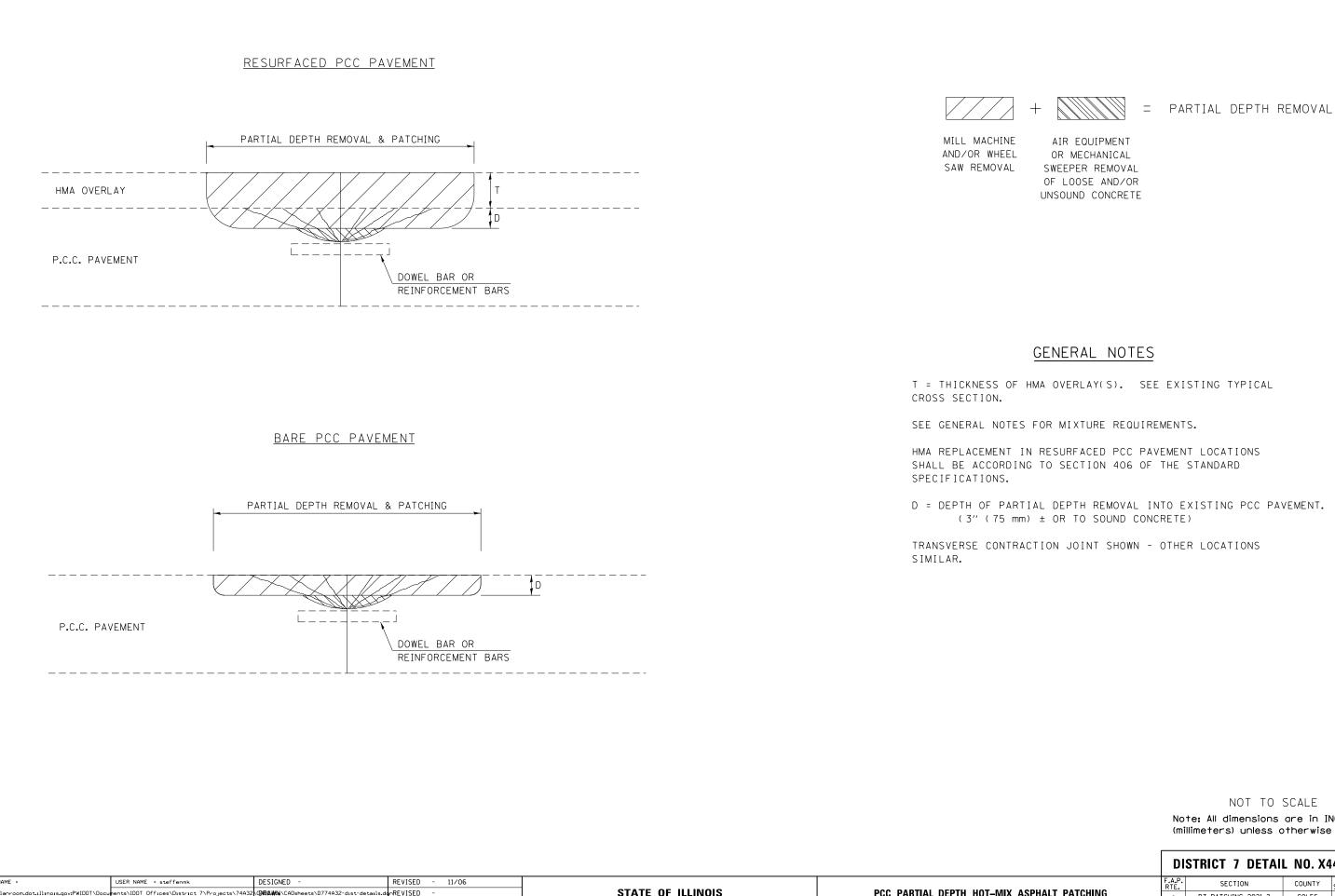
USER NAME = steffenmk	DESIGNED -	REVISED -			CLA	SS B P	ATCHING SCHED	OULE	F.A.P RTE	SECTION	COUNTY	SHEETS	SHEET NO.
	DRAWN -	REVISED -	STATE OF ILLINOIS				45 /IL 121		*	D7 PATCHING 2021-2	COLES	9	5
PLOT SCALE = 100.0000 / in	CHECKED -	REVISED -	DEPARTMENT OF TRANSPORTATION			03	4J / IL 121				CONTRAC [®]	F NO. 7/	4A32
PLOT DATE = 12/15/2020	DATE -	REVISED -		SCALE:	SHEET	OF	SHEETS STA.	TO STA.		ILLINOIS FED. A	ID PROJECT		

Adjacent							Plan	44201031	44201035	44201037	44213204	44200050	44213200	44201299
Patch		Patch		Station	Length	Width	Depth	B, Type II, 15"	B, Type III, 15"	B, Type IV, 15"	Tie Bars 3/4"	WWR	Saw Cuts	Dowel Bars
Y or blank	Route	Number	Lane		(FT)	(FT)	(INCHES)	(SQ YD)	(SQ YD)	(SQ YD)	(EACH)	(SQ YD)	(FT)	1 1/2" (EA)
	US 45/IL													
Y	121	45	NBPL	16+82	6.0	11.0	15.0	7.3					42.0	20
	US 45/IL 121	46	NBPL	14+57	10.0	11.0	15.0	12.2					53.0	20
	US 45/IL	-10	NDIL	14157	10.0	11.0	15.0	12.2					55.0	20
	121	47	NBPL	12+66	6.0	11.0	15.0	7.3					45.0	20
	US 45/IL													
	121	48	NBPL	10+90	6.0	11.0	15.0	7.3					45.0	20
Y	US 45/IL 121	49	NBDL	8+53	8.0	11.0	15.0	9.8					45.0	20
	US 45/IL	-15	NODE	0135	0.0	11.0	15.0	5.0					13.0	20
Y	121	50	NBPL	8+53	12.0	11.0	15.0	14.7					51.0	20
	US 45/IL 121	51	NBDL	4+40	6.0	11.0	15.0	7.3					45.0	20
	US 45/IL 121	52	NBPL	2+71	8.0	11.0	15.0	9.8					49.0	20
	US 45/IL 121	53	NBPL	1420+06	6.0	12.0	15.0	8.0					48.0	20
	US 45/IL 121	54	NBPL	1419+64	6.0	12.0	15.0	8.0					48.0	20
	US 45/IL 121	55	NBPL	1419+25	6.0	12.0	15.0	8.0					48.0	20
							TOTAL:	355.0	19.6	52.4	12.0	72.0	1965.0	800.0

USER NAME = steffenmk	DESIGNED -	REVISED -			CLASS B PATCHING SCHEDULE		F.A.P RTE	SECTION	COUNTY	TOTAL S	SHEET NO.		
	DRAWN -	REVISED -	STATE OF ILLINOIS		•=-			-	*	D7 PATCHING 2021-2	COLES	9	6
PLOT SCALE = 100.0000 ' / in.	CHECKED -	REVISED -	DEPARTMENT OF TRANSPORTATION		US 45 /IL 121						CONTRACT	T NO. 744	A32
PLOT DATE = 12/15/2020	DATE -	REVISED -		SCALE:	SHEET	OF	SHEETS STA.	TO STA.		ILLINOIS FED. A	ID PROJECT		

	Patch		Start	End	Length	Width	Average Plan Depth	X4406010 PD Removal Type I	X4406210 PD Removal Type II	X4406410 PD Removal Type III	X4406610 PD Removal Type IV	X442100 Partial Depth Patching
Route	Number	Lane	Station	Station	(FT)	(FT)	(INCHES)	(SQ YD)	(SQ YD)	(SQ YD)	(SQ YD)	(TON)
IL 16	1	EB	71+81	71+39	42.0	13.0	6.0			60.7		20.4
IL 16	2	EB	70+15	70+04	11.0	13.0	6.0		15.9			5.3
IL 16	3	EB	70+04	69+50	54.0	6.5	6.0		39.0			13.1
IL 16	4	EB	69+50	69+14	36.0	13.0	6.0			52.0		17.5
IL 16	5	EB	68+29	61+56	673.0	6.5	6.0				486.1	163.3
IL 16	6	EB	60+38	59+93	45.0	13.0	6.0			65.0		21.8
IL 16	7	EB	59+72	59+63	9.0	13.0	6.0		13.0			4.4
IL 16	8	EB	57+38	57+03	35.0	13.0	6.0			50.6		17.0
IL 16	9	EB	52+49	51+47	102.0	13.0	6.0				147.3	49.5
IL 16	10	EB	49+83	49+74	9.0	13.0	6.0		13.0			4.4
IL 16	11	EB	47+37	46+15	122.0	13.0	6.0				176.2	59.2
IL 16	12	EB	45+12	44+31	81.0	6.5	6.0			58.5		19.7
IL 16	13	EB	43+74	42+59	115.0	6.5	6.0			83.1		27.9
IL 16	14	EB	41+77	39+32	245.0	6.5	6.0				176.9	59.5
IL 16	15	EB	39+00	38+73	27.0	6.5	6.0		19.5			6.6
IL 16	16	EB	37+45	37+32	13.0	13.0	6.0		18.8			6.3
IL 16	17	EB	35+97	35+75	22.0	6.5	6.0		15.9			5.3
IL 16	18	EB	33+00	32+89	11.0	13.0	6.0		15.9			5.3
IL 16	19	EB	32+16	31+91	25.0	13.0	6.0		36.1			12.1
IL 16	20	EB	28+76	28+66	10.0	13.0	6.0		14.4			4.9
IL 16	21	EB	27+82	27+22	60.0	13.0	6.0			86.7		29.1
IL 16	22	EB	989+34	990+24	90.0	13.0	6.0				130.0	43.7
IL 16	23	EB	990+39	990+91	52.0	13.0	6.0			75.1		25.2
IL 16	24	EB	992+18	992+30	12.0	13.0	6.0		17.3			5.8
IL 16	25	EB	992+69	993+47	78.0	13.0	6.0				112.7	37.9
IL 16	26	WB	27+36	27+44	8.0	13.0	6.0		11.6			3.9
IL 16	27	WB	33+68	33+76	8.0	13.0	6.0		11.6			3.9
IL 16	28	WB	35+67	35+78	11.0	6.5	6.0	7.9				2.7
IL 16	29	WB	37+67	37+84	17.0	13.0	6.0		24.6			8.3
IL 16	30	WB	38+98	39+22	24.0	13.0	6.0		34.7			11.6
IL 16	31	WB	42+97	43+06	9.0	13.0	6.0		13.0			4.4
IL 16	32	WB	46+86	47+35	49.0	13.0	6.0			70.8		23.8
IL 16	33	WB	57+35	57+50	15.0	13.0	6.0		21.7			7.3
IL 16	34	WB	57+93	58+29	36.0	13.0	6.0			52.0		17.5
IL 16	35	WB	64+96	65+04	8.0	13.0	6.0		11.6			3.9
IL 16	36	WB	69+26	68+54	72.0	13.0	6.0				104.0	34.9
IL 16	37	WB	68+54	71+21	267.0	6.5	6.0				192.8	64.8
10							TOTAL:	7.9	347.6	654.5	1526.0	852.0

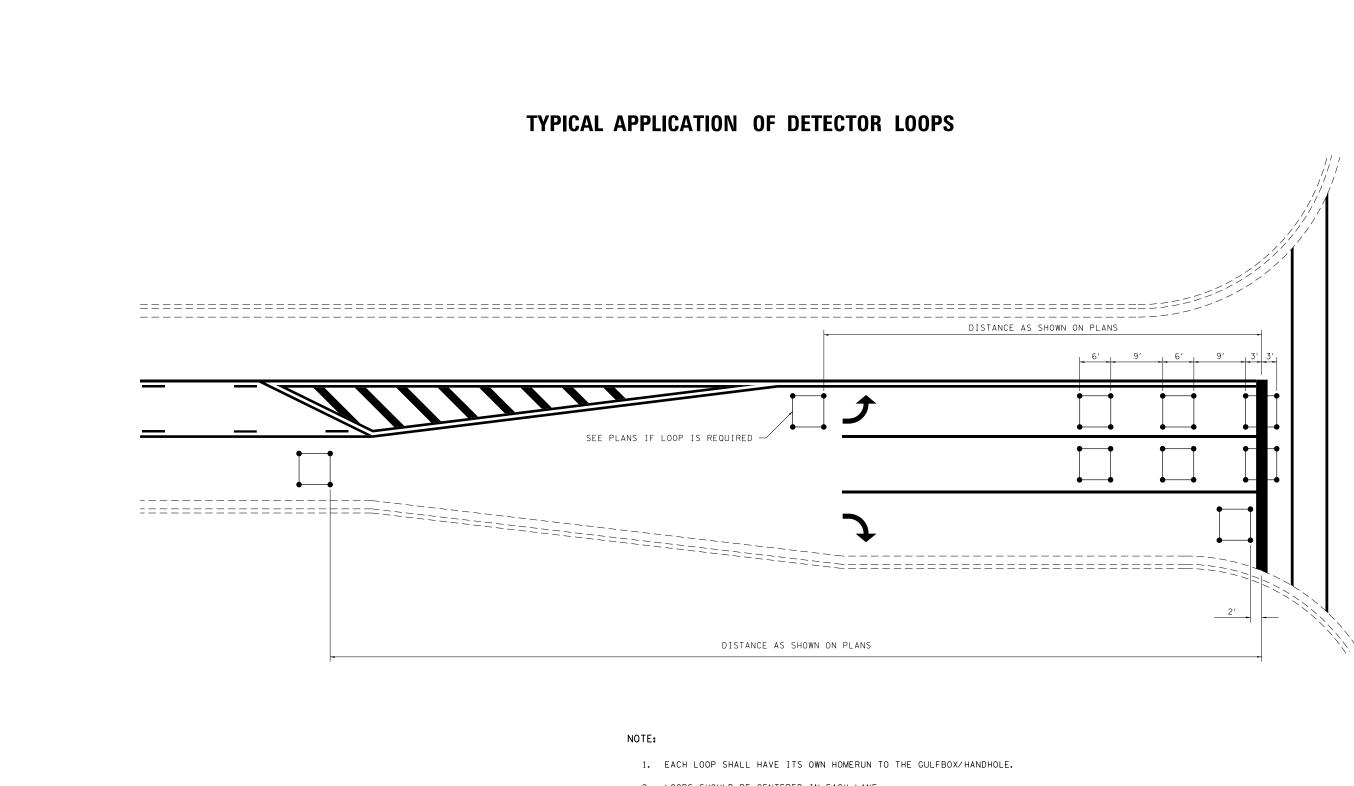
USER NAME = steffenmk	DESIGNED -	REVISED -			PARTIA		ТН РА	ATCHING	SCHEDULI	F	F.A.P BTE	SECTION	1	COUNTY	TOTAL SHEET SHEETS NO.
	DRAWN -	REVISED -	STATE OF ILLINOIS					40	CONLECT	-	*	D7 PATCHING	2021-2	COLES	9 7
PLOT SCALE = 100.0000 ' / in.	CHECKED -	REVISED -	DEPARTMENT OF TRANSPORTATION	IL 10								CONTRAC	T NO. 74A32		
PLOT DATE = 12/15/2020	DATE -	REVISED -		SCALE:	SHEET	OF	SH	HEETS STA	.	TO STA.		ILU	NOIS FED. AI	D PROJECT	



											DIST	RICT 7	DETAII	L NO. X4	421000	
FILE NAME =	USER NAME = steffenmk	DESIGNED -	REVISED - 11/06								F.A.P.	SECTI	ion	COUNTY	TOTAL SHEET	
p#;\\planroom.dot.illinois.gov:PWIDOT\Documents\IDOT Offices\District 7\Projects\74A32 DBA#W \CADsheets\D774A32-dist-details.de			nREVISED -	STATE OF ILLINOIS	PCC PARTIAL DEPTH HOT-MIX ASPHALT PATCHING							D7 PATCHING	G 2021-2	COLES	9 8	
	PLOT SCALE = 1200.0000 '/ in.	CHECKED -	REVISED -	DEPARTMENT OF TRANSPORTATION					ī			CONTRACT NO. 74A32				
	PLOT DATE = 12/15/2020	DATE -	REVISED -		SCALE:	SHEET NO.	OF	SHEETS	STA.	TO STA.	FED. ROAD D	JIST. NO. I	ILLINOIS FED. AI	D PROJECT		
											* FAP 82	24A, FAP 32	25			

NOT TO SCALE

Note: All dimensions are in INCHES (millimeters) unless otherwise shown.



- 2. LOOPS SHOULD BE CENTERED IN EACH LANE.
- 3. USE 6' BY 6' LOOPS FOR LANE WIDTHS OF 11' OR GREATER.
- 4. USE 5' BY 5' LOOPS IF LANE WIDTH IS LESS THAN 11'.

							DISTRICT 7 DETAIL NO. 88600100
FILE NAME =	USER NAME = steffenmk	DESIGNED -	REVISED - MKS 4-08				F.A.P. SECTION COUNTY TOTAL SHEET RTE. SECTION COUNTY SHEETS NO.
pw://planroom.dot.illinois.gov:PWIDOT/Docu	pwi/\planroom.dot.illinois.gov:PWIDOT\Docu <mark>p</mark> ents\IDOT Offices\District 7\Projects\74A32 \DBAWA \CADsheets\D774A32-dist-details.c			STATE OF ILLINOIS		TYPICAL APPLICATIONS OF DETECTOR LOOPS	D7 PATCHING 2021-2 COLES 9 9
	PLOT SCALE = 1200.0000 '/ in.	CHECKED -	REVISED -	DEPARTMENT OF TRANSPORTATION			CONTRACT NO. 74A32
	PLOT DATE = 12/15/2020	DATE -	REVISED -		SCALE:	SHEET NO. OF SHEETS STA. TO STA.	FED. ROAD DIST. NO. ILLINOIS FED. AID PROJECT
							* FAP 824A, FAP 325

NOT TO SCALE