

D-97-026-20

INDEX OF SHEETS

SHEET NO.

1	COVER SHEET
2	INDEX OF SHEETS AND GENERAL NOTES
3	SUMMARY OF QUANTITIES
4 - 5	TYPICAL SECTIONS
6	SCHEDULES OF QUANTITIES
7-10	PAVEMENT MARKING DETAILS

ITEM

THE FOLLOWING STANDARDS ARE A PART OF THESE PLANS AND ARE INCLUDED AFTER SHEET NO. 10:

DESCRIPTION STD. NO. 000001-07 STANDARD SYMBOLS, ABBREVIATIONS AND PATTERNS DECIMAL OF AN INCH AND OF A FOOT 001006 OFF-ROAD OPERATIONS, 2L, 2W, MORE THAT 15' AWAY 701001-02 OFF-RD OPERATIONS, 2L, 2W, 15' TO 24" FROM PAVEMENT EDGE 701006-05 701301-04 LANE CLOSURE, 2L, 2W, SHORT TIME OPERATIONS LANE CLOSURE, 2L, 2W, SLOW MOVING OPERATIONS DAY ONLY, FOR 701306-04 SPEEDS >= 45 MPH 701311-03 LANE CLOSURE 2L, 2W, MOVING OPERATIONS - DAY ONLY 701901-08 TRAFFIC CONTROL DEVICES

TYPICAL APPLICATION RAISED REFLECTIVE PAVEMENT MARKERS 781001-04

GENERAL NOTES

THE PROPOSED WORK IS LOCATED ON ILLINOIS ROUTE 32 FROM US ROUTE 36 TO WEST OF NORTH ALLEN AVENUE IN LOVINGTON IN MOULTRIE COUNTY.

THE WORK INCLUDED IN THIS SECTION CONSISTS OF APPLYING A CAPE SEAL. PAVEMENT MARKING, TRAFFIC CONTROL, AND ANY OTHER WORK NECESSARY TO COMPLETE THE SECTION.

FOR THE CAPE SEAL, TYPE II, THE AGGREGATE GRADATION FOR THE A-1 BITUMINOUS SURFACE TREATMENT SHALL BE CRUSHED STONE.

ADDITIONAL COMPENSATION WILL BE ALLOWED.

DAYS.

USER NAME = steffenmk	DESIGNED -	REVISED -			INDEX OF SHEETS		F.A.P. BTF	SECTION	COUNTY	TOTAL SHEET SHEETS NO.
	DRAWN -	REVISED -	STATE OF ILLINOIS		AND GENERAL NOTES		758	(141,142,3,4,5)PVMT PRSV	MOULTRIE	10 2
PLOT SCALE = 100.0000 / in.	CHECKED -	REVISED -	DEPARTMENT OF TRANSPORTATION		AND GENERAL NUTES				CONTRACT	NO 74950
PLOT DATE = 12/11/2019	DATE -	REVISED -		SCALE:	SHEET 1 OF 1 SHEETS STA.	TO STA.		ILLINOIS FED. AI	ID PROJECT	

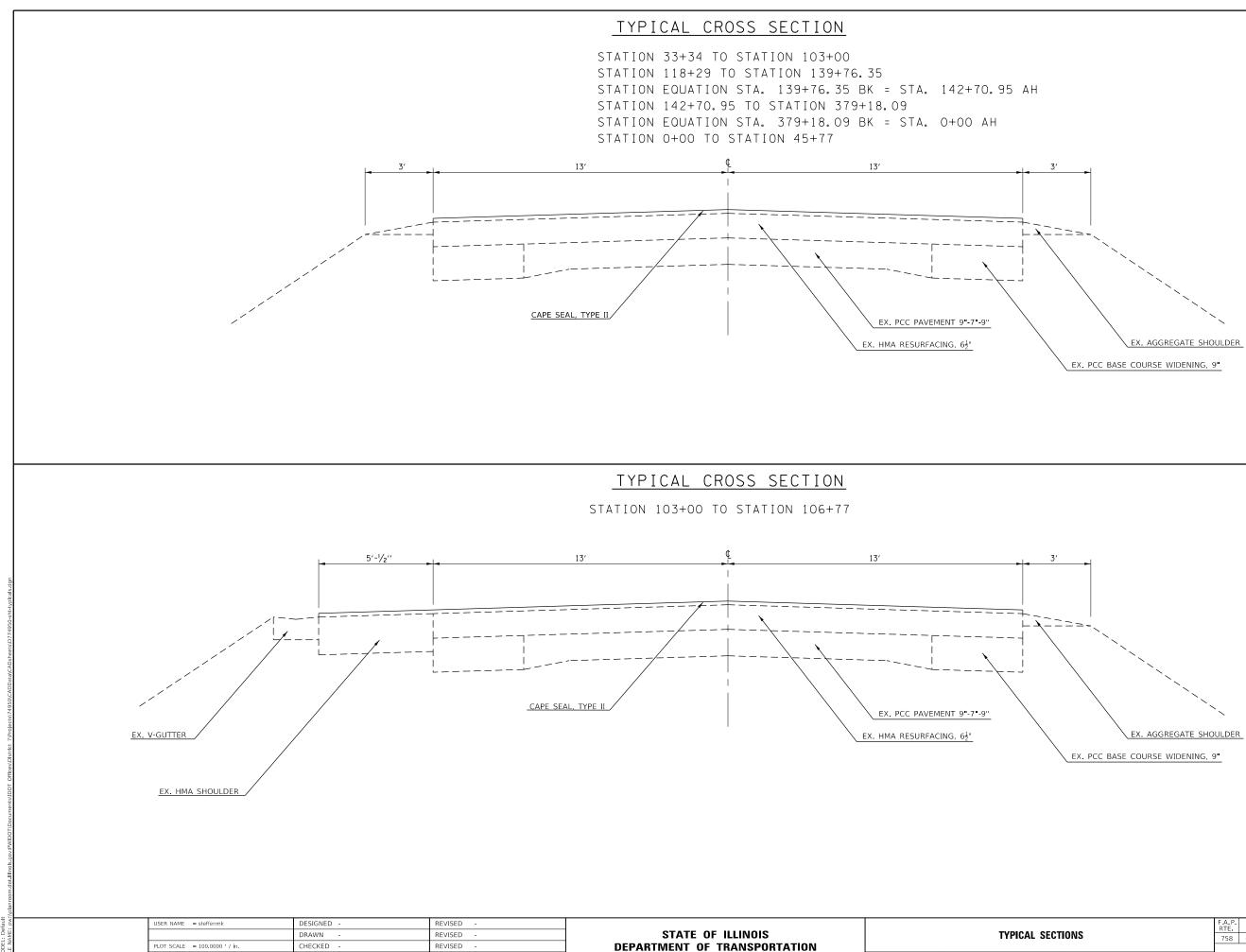
IN ADDITION TO THE REQUIREMENTS OF ARTICLE 405.09(d)(4) EXISTING SURVEY MONUMENTS SHALL BE TEMPORARILY COVERED PRIOR TO APPLICATION OF THE CAPE SEAL TREATMENT TO PREVENT THE MATERIAL FROM BEING APPLIED TO THE SURVEY MONUMENTS. THE COST OF SUPPLYING, APPLYING, AND REMOVING THE TEMPORARY TAPE IS INCLUDED WITH THE SURFACE TREATMENT SPECIFIED AND NO

PAVEMENT MARKING SHALL BE APPLIED IN ACCORDANCE WITH SECTION 780 OF THE STANDARD SPECIFICATIONS. SHORT-TERM PAVEMENT MARKING SHALL BE APPLIED TO THE A-1 SURFACE TREATMENT AND THE MICROSURFACE. THE CENTERLINE FOR SHORT TERM PAVEMENT MARKING SHALL BE PAINT AND CONSIST OF 10 FOOT LONG SKIPS AT 40 FOOT CENTERS. THE TEMPORARY PAVEMENT MARKING SHALL BE APPLIED DIRECTLY OVER THE SHORT-TERM PAVEMENT MARKING. PAINT PAVEMENT MARKING LINE-4" SHALL BE PLACED AFTER A CURE TIME OF 30

			80% FED 20% STATE					
			2070 STATE	CONST	RUCTION TYPE CODE			
	SUMMARY OF QUANTITIES		TOTAL	0005				
CODE NO	ITEM	UNIT	TOTAL QUANTITIES					
040002	O BUMP REMOVAL	ЕАСН	210	210				
040005	0 MICRO-SURFACING RUT FILLING	FOOT	4408	4408				
104000.								
			41011	41211				
050000	01 FIBER-MODIFIED ASPHALT CRACK SEALING	FOOT	41211	41211				
050006	51 CAPE SEAL, TYPE II	SQ YD	112688	112688				
5710010	00 MOBILIZATION	L SUM	1	1				
010046		L SUM	1	1				
	701306							
010702	25 CHANGEABLE MESSAGE SIGN	CAL DA	28	28				
030010	OO SHORT TERM PAVEMENT MARKING	FOOT	19433	19433				
030022	TEMPORARY PAVEMENT MARKING - LINE 4"	FOOT	89369	89369				
800111	O PAINT PAVEMENT MARKING - LINE 4"	FOOT	89369	89369				
810010	0 RAISED REFLECTIVE PAVEMENT MARKER	EACH	580	580				
830020	0 RAISED REFLECTIVE PAVEMENT MARKER REMOVAL	EACH	580	580				
ECIAL	ΤΥ ΙΤΕΜ							
	REVISED - STATE OF	פוטאו			SUMMARY OF QUANTITIES	F.A.P. RTE.	SECTION	
	REVISED - STATE OF T		ΔΤΙΟΝ		SOMMART OF UDANTITIES	758	(141,142,3,4,5)PVMT PRSV	+

*

USER NAME = steffenmk	DESIGNED -	REVISED -						
	DRAWN -	REVISED -	STATE OF ILLINOIS			MMARY	OF QU	AN
PLOT SCALE = 100.0000 ' / in.	CHECKED -	REVISED -	DEPARTMENT OF TRANSPORTATION					
PLOT DATE = 12/11/2019	DATE -	REVISED -		SCALE:	SHEET 1	OF 1	SHEETS	S



SCALE:

PLOT DATE = 12/11/2019

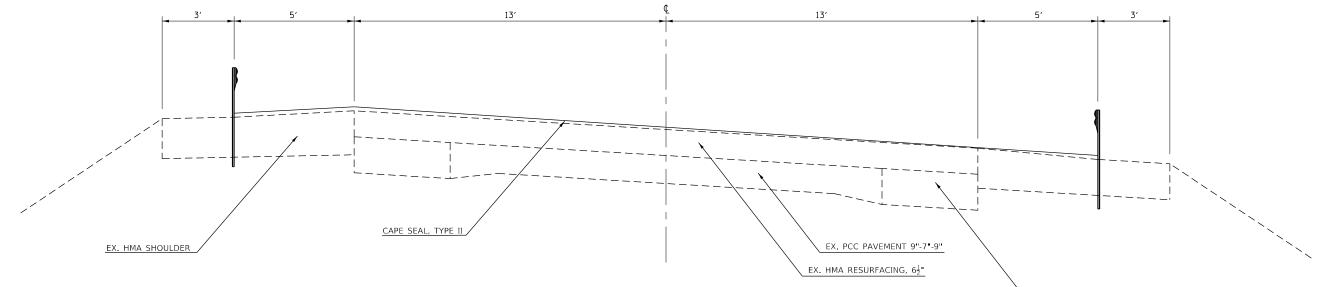
DATE

REVISED

	TYPICAL SECTIONS					SECTION	COUNTY	TOTAL SHEETS		
	TYPICA	AL SECT	IONS		758	(141,142,3,4,5)PVMT PRSV	MOULTRIE	10	4	
							CONTRACT	NO. 74	4950	
SHEET 1	OF 2	SHEETS	STA.	TO STA.		ILLINOIS FED. A	ID PROJECT			

TYPICAL CROSS SECTION

STATION 106+77 TO STATION 111+26 STATION 111+26 TO STATION 113+97 BRIDGE OMISSION STATION 113+97 TO STATION 118+29



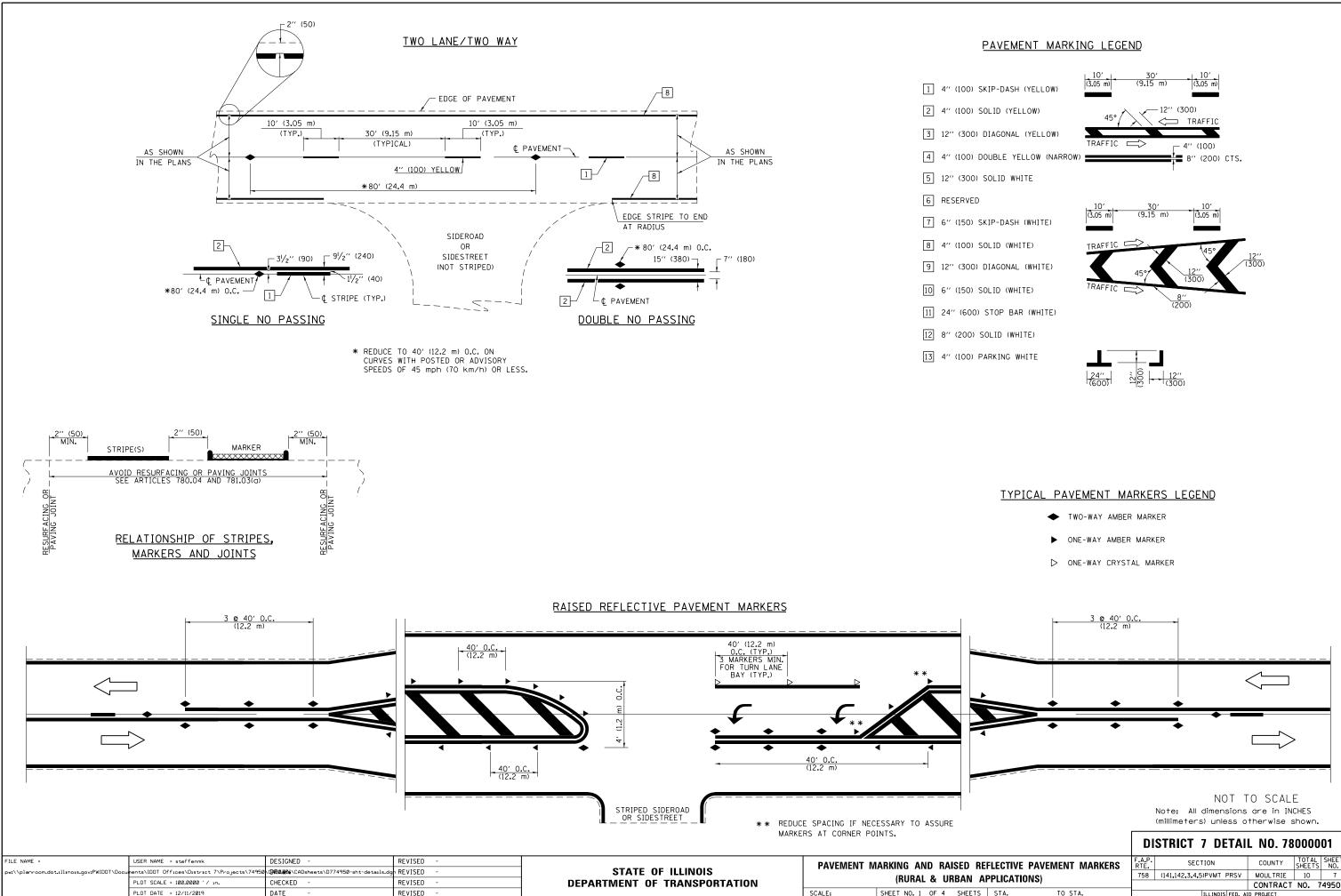
USER NAME = steffenmk	DESIGNED -	REVISED -	STATE OF HUNDLE				F.A.P. RTE	SECTION	COUNTY	TOTAL SHEET SHEETS NO.			
	DRAWN -	REVISED -	STATE OF ILLINOIS			TYPIC	CAL SECT	TIONS		758 ((141,142,3,4,5)PVMT PRS	V MOULTRIE	10 5
PLOT SCALE = 100.0000 ' / in.	CHECKED -	REVISED -	DEPARTMENT OF TRANSPORTATION									CONTRACT	T NO. 74950
PLOT DATE = 12/11/2019	DATE -	REVISED -		SCALE:	SHEET 2	OF 2	SHEETS	STA.	TO STA.		ILLINOIS FE	AID PROJECT	

EX. PCC BASE COURSE WIDENING, 9"

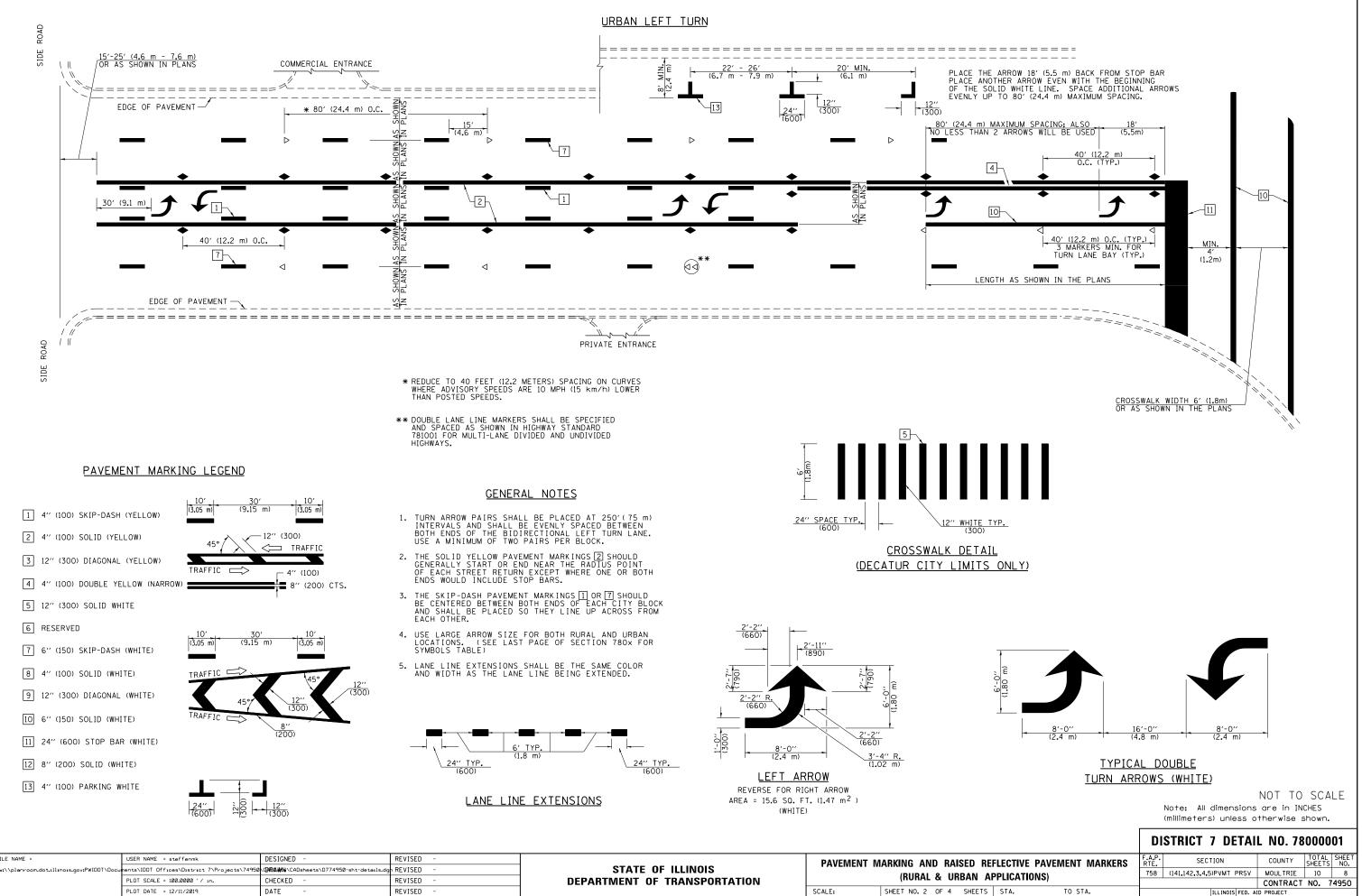
	MENT SCHED	MARKING OULE	LENGTH	SHORT-TERM PAVEMENT MARKING	TEMPORARY PAVEMENT MARKING-LINE 4" (WHITE)	TEMPORARY PAVEMENT MARKING-LINE 4" (YELLOW)	PAINT PAVEMENT MARKING - LINE 4" (WHITE)	PAINT PAVEMENT MARKING - LINE 4" (YELLOW)	RAISED REFLECTIVE PAVEMENT MARKER REMOVAL	RAISED REFLECTIVE PAVEMENT MARKERS
STATION	то	STATION	FOOT	FOOT	FOOT	FOOT	FOOT	FOOT	EACH	EACH
33+34	то	44+16	1082.00	541	1999	271	1999	271	14	14
44+16	то	73+72	2956.00	1478	5413	739	5413	739	37	37
73+72	то	103+00	2928.00	1464	5856	2012	5856	2012	59	59
103+00	то	106+77	377.00	189	754	754	754	754	5	5
106+77	то	108+40	163.00	82	326	326	326	326	6	6
108+40	то	111+26	286.00	143	572	550	572	550	12	12
111+26	то	113+97	271.00	136	542	413	542	413	10	10
113+97	то	116+80	283.00	142	566	354	566	354	12	12
116+80	то	118+29	149.00	75	298	186	298	186	5	5
118+29	то	139+76.35	2147.35	1074	4295	1108	4295	1108	29	29
139+76	5.35 BK = 1	42+70.95 AH	STATION EQUA	TION						
142+70.95	то	379+18.09	23647.14	11824	45826	5912	45826	5912	336	336
379	<u>+18.09 BK</u>	= 0+00 AH	STATION EQUA	TION	1	1	т	1	T	1
0+00	то	45+77	4577	2289	9154	1144	9154	1144	57	57
	PROJECT T	OTALS		19433	75601	13768	75601	13768	580	580

CAPE SE	AL SO	CHEDULE			YPE II
			LENGTH	MIDTH	CAPE SEAL, TYPE II
STATION	то	STATION	FOOT	FOOT	SQ YD
33+34	то	44+16	1082.00	26	3,126
44+16	то	73+72	2956.00	26	8,540
73+72	то	103+00	2928.00	26	8,459
103+00	то	106+77	377.00	31	1,300
106+77	то	108+40	163.00	36	652
108+40	то	111+26	286.00	36	1144
111+26	то	113+97	271.00	BRIDGE C	MISSION
113+97	то	116+80	283.00	36	1,132
116+80	то	118+29	149.00	36	596
118+29	то	139+76.35	2147.35	26	6,203
139+76.35	<u>BK = 142</u>	2+70.95 AH		STATION E	QUATION
142+70.95	то	379+18.09	23647.14	26	68,314
379+18.	09 BK =	0+00 AH		STATION E	QUATION
0+00	то	45+77	4577	26	13,222
PRC	JECT TOT	TALS	38,866		112,688

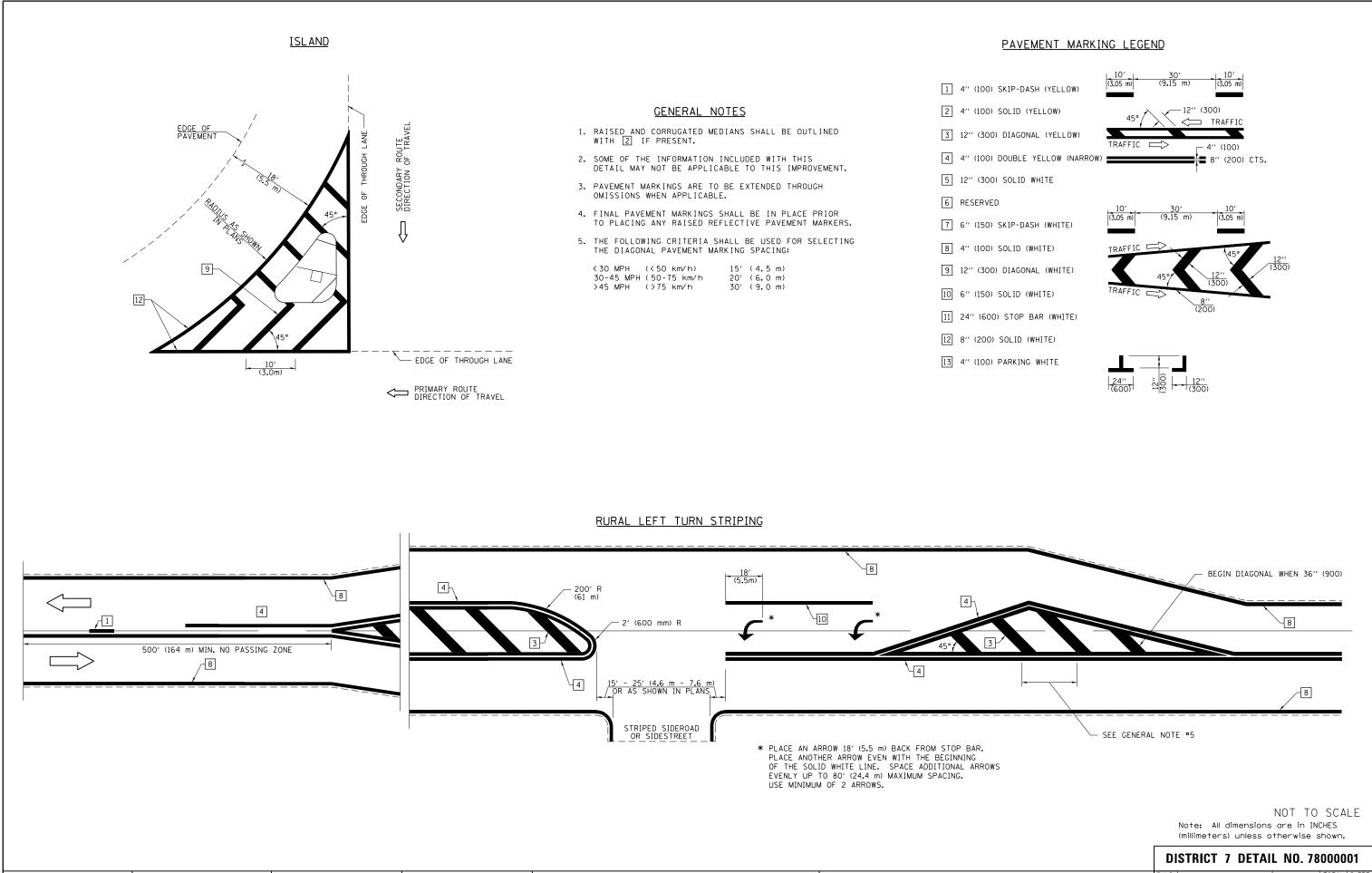
USER NAME = steffenmk	DESIGNED -	REVISED -	STATE OF ILLINOIS		F F				COUNTY	TOTAL SHEET SHEETS NO.
	DRAWN -	REVISED -			SCHEDULE OF QUANTITIES		758	(141,142,3,4,5)PVMT PRSV	MOULTRIE	10 6
PLOT SCALE = 100.0000 ' / in.	CHECKED -	REVISED -	DEPARTMENT OF TRANSPORTATION						CONTRACT	NO. 74950
PLOT DATE = 12/11/2019	DATE -	REVISED -		SCALE:	SHEET 1 OF 1 SHEETS STA.	TO STA.		ILLINOIS FED.	AID PROJECT	



					1
		NOT T Note: All dimensions (millimeters) unless o		- CHES	
	DI	STRICT 7 DETAI	L NO. 78	0000	01
EFLECTIVE PAVEMENT MARKERS	F.A.P. RTE.	SECTION	COUNTY	TOTAL SHEETS	SHEET NO.
APPLICATIONS)	758	(141,142,3,4,5)PVMT PRSV	MOULTRIE	10	7
,			CONTRACT	NO. 7	74950
STA. TO STA.		ILLINOIS FED. AI	D PROJECT		

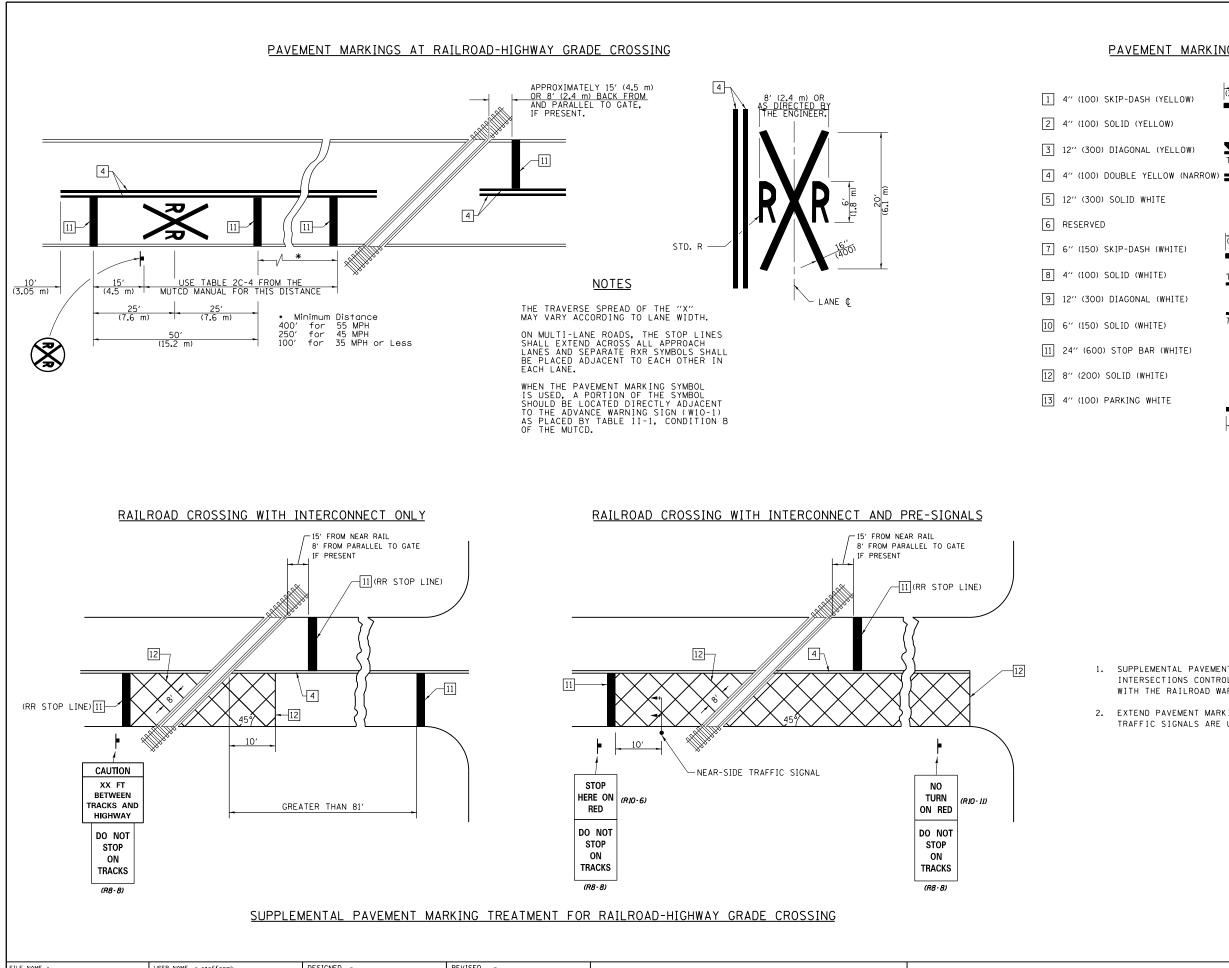


FILE NAME = pw:\\planroom.dot.illinois.gov:PWIDOT\Docu	USER NAME = steffenmk ments\IDOT Offices\District 7\Projects\74950 PLOT SCALE = 100.0000 '/ in.	DESIGNED - መዋል₩₩\CADsheets\D774950-sht-details.dg CHECKED -	REVISED - REVISED - REVISED -	STATE OF ILLINOIS DEPARTMENT OF TRANSPORTATION	PAVEMENT M	IARKING AND RAISED REF (RURAL & URBAN AP
	PLOT DATE = 12/11/2019	DATE -	REVISED -		SCALE:	SHEET NO. 2 OF 4 SHEETS



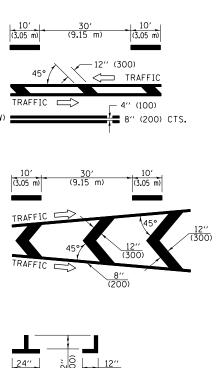
pwi\\planroom.dot.illinois.gov/PWIDDT\Documents\IDDT Offices\District 7\Projects\74950 @B@&WN\CADsheets\D774950-sht-detail.dgh REVISED - STATE OF ILLINOI PLOT SCALE = 100.0000 '/ in. CHECKED - REVISED - DEPARTMENT OF TRANSP		
PLOT DATE = 12/11/2019 DATE - REVISED -	SCALE: SHEET NO. 3 OF 4 SHEETS	. :

				DISTRICT 7 DETAIL NO. 78000001					
EFLECTIVE PAVEMENT MARKERS APPLICATIONS)			F.A.P. RTE.	SECTION	COUNTY	TOTAL SHEETS	SHEET NO.		
			758	(141,142,3,4,5)PVMT PRSV	MOULTRIE	10	9		
~"					CONTRACT	NO. 7	4950		
;	STA.	TO STA.	ILLINOIS FED. AID PROJECT						



FILE NAME =	USER NAME = steffenmk	DESIGNED -	REVISED -		PAVEMENT MARKING AND RAISED REF				
pw://planroom.dot.illinois.gov:PWIDOT/Docu	ments\IDOT Offices\District 7\Projects\74950	CARANNI\CADsheets\D774950-sht-details.dg	REVISED -	STATE OF ILLINOIS DEPARTMENT OF TRANSPORTATION					
	PLOT SCALE = 100.0000 '/ in.	CHECKED -	REVISED -		(RURAL & URBAN A				
	PLOT DATE = 12/11/2019	DATE -	REVISED -		SCALE:	SHEET NO. 4 OF 4	SHEETS	PP	

PAVEMENT MARKING LEGEND



GENERAL NOTES

1. SUPPLEMENTAL PAVEMENT MARKINGS TO BE INSTALLED ONLY ON APPROACHES TO INTERSECTIONS CONTROLLED BY TRAFFIC SIGNALS WHICH ARE INTERCONNECTED WITH THE RAILROAD WARNING SIGNALS.

2. EXTEND PAVEMENT MARKINGS TO THE INTERSECTION ONLY WHERE NEAR-SIDE TRAFFIC SIGNALS ARE USED.

		NOT TO SCALE Note: All dimensions are in INCHES (millimeters) unless otherwise shown.					
	DI	STRICT 7 DETAI	L NO. 78	0000	01		
REFLECTIVE PAVEMENT MARKERS APPLICATIONS)		SECTION	COUNTY	TOTAL SHEETS	SHEET NO.		
		(141,142,3,4,5)PVMT PRSV	MOULTRIE	10	10		
			CONTRACT	NO. 7	4950		
ETS STA. TO STA.		ILLINOIS FED. AI	D PROJECT				